

REFERENCE GUIDE FOR THE 2011 SURFACE TRANSPORTATION BOARD CARLOAD WAYBILL SAMPLE



Business Services Division

October 8, 2012

This publication is produced under contract to the Surface Transportation Board Contract DFTR 53-10-C-00001

TABLE OF CONTENTS

SECTION 1	Summary of 2011 Waybill Processing	1
Waybills of US	Canadian & Mexican Origin	4
	adian Origin	
	xican Origin	
SECTION 2	Error Analysis and Corrective Action	24
2011 Reporting	Railroads	
	nt Types for the 2011 Carload Waybill Sample	
	Data Exceptions	
	Correction Process	
	Corrections	
Contract Rate F	lag	37
TTX Train Assi	gnments	37
SECTION 4	2011 Waybill Record Layouts and Waybill References	38
900-Byte STB	Vaybill File Record Layout	
	Vaybill Data Element Descriptions	
Surface Transpo	ortation Board (STB) Codes	79
Surface Transpo	ortation Codes (BEA County Listing)	81
2011 Surface Tr	ansportation Board Public Use Waybill 247-Byte Record Layout	99
2011 Surface Tr	ansportation Board Public Use Waybill 247-Byte Record Data Element Descriptions	101
STCC Headers.		112
Surface Transpo	ortation Board Car Types	164
Umler Field De	scriptions—Data Layout Detail	165
AAR Equipmer	t Type Code	169
CS54 Group Co	des	172
Appendix A	173	
The Carload Wa	ybill Statistics: Usefulness For Economic Analysis	173

LIST OF TABLES AND FIGURES



Table 1-14. Mexican Origin 2011 Waybill Sample (Carloads, Revenue, and Tonnage by STCC Code)	19
Table 1-15. Mexican Origin Carload 3-Year History from Waybill Samples (by STCC Code)	20
Table 1-16. Mexican Origin Revenue 3-Year History from Waybill Samples (by STCC Code)	21
Table 1-17. Mexican Origin Tonnage 3-Year History from Waybill Samples (by STCC Code)	22
Figure 1-4. Mexican Origin Top Six Commodity Groups and All Others (3-Year History by Carloads, Revenu	e, and
Tonnage)	
Table 2-1. Umler Error Codes and Messages	25
Table 2-2. Proxy Equipment Types—2011 Carload Waybill Sample	
Table 4-1. 900-Byte STB Waybill File Record Layout	39
Table 4-2. 900-Byte Waybill File Record Data Element Descriptions	44
Table 4-3. Revised Intermodal Service Plan Code Reporting	45
Table 4-4. STB BEA Codes	79
Table 4-5. Surface Transportation Codes (BEA County Listing)	81
Table 4-6. 247-Byte STB Public Use Waybill File Record Layout	
Table 4-7. 247-Byte STB Public Use Waybill Data Element Descriptions	
Table 4-8. Revised Intermodal Service Plan Code Reporting	
Table 4-9. STB Car Types	
Table 4-10. Umler Field Descriptions–Data Layout Detail	165
Figure 4-1. U.S. Census Bureau Regions	
Figure 4-2. U.S. Census Bureau Region Map	



SECTION 1 SUMMARY OF 2011 WAYBILL PROCESSING

Railinc has collected and processed 599,588 waybills for inclusion in the 2011 Carload Waybill Sample. Of this total, 599,588 (100 percent) were submitted electronically. This 2011 figure is 18,660 waybills higher than 2010 levels.

As of the April 1, 2011 cutoff date for processing the 2011 Sample, there were no late reporting roads.

*Table 1-2 provides a detailed breakdown of the total 2011 Waybill Statistics by two-digit Standard Transportation Commodity Code (STCC). Both raw and factored-to-population data for carloads, tonnage, and line-haul revenue are provided, in addition to a count of the number of waybills from which the data was derived.

Table 1-3 provides a Three Year (2009–2011) **Carload** History from Waybill Statistics by twodigit Standard Transportation Commodity Code (STCC).US, Canadian and Mexican Origins.

*Table 1-4 provides a Three Year (2009–2011) **Revenue** History from Waybill Statistics by twodigit Standard Transportation Commodity Code (STCC).US, Canadian and Mexican Origins.

Table 1-5 provides a Three Year (2009–2011) **Tonnage** History from Waybill Statistics by twodigit Standard Transportation Commodity Code (STCC).US, Canadian and Mexican Origins.Figure 1-1 provides graphical views of the three-year history of the top six commodity groups and all others. Trending per STCC can be seen across those years.

*Table 1-6 provides a breakdown similar to that of Table 1-2, for 2011 Waybills with United States origins only. U.S. origins accounted for 573,002 originated waybills (95.5 percent of those sampled).

Table 1-7 provides a Three Year (2009–2011) **Carload** History from Waybill Statistics by twodigit Standard Transportation Commodity Code (STCC). US Origins Only.

*Table 1-8 provides a Three Year (2009–2011) **Revenue** History from Waybill Statistics by twodigit Standard Transportation Commodity Code (STCC). US Origins Only.

Table 1-9 provides a Three Year (2009–2011) **Tonnage** History from Waybill Statistics by twodigit Standard Transportation Commodity Code (STCC). US Origins Only.

Figure 1-2 provides graphical views of the three-year history of the top six commodity groups and all others. US origins only. Trending per STCC can be seen across those years.

*Table 1-10 provides a breakdown similar to that of Table 1-2, for 2011 Waybill traffic for Canadian originations only. Canadian originations were a smaller percent of the total sample than in 2010, accounting for 25,402 originated waybills, 4.2% of the total sample.

Table 1-11 provides a Three Year (2009–2011) **Carload** History from Waybill Statistics by twodigit Standard Transportation Commodity Code (STCC). Canadian Origins Only.

*Table 1-12 provides a Three Year (2009–2011) **Revenue** History from Waybill Statistics by two-digit Standard Transportation Commodity Code (STCC). Canadian Origins Only.



1

Table 1-13 provides a Three Year (2009–2011) **Tonnage** History from Waybill Statistics by twodigit Standard Transportation Commodity Code (STCC). Canadian Origins Only.

Figure 1-3 provides graphical views of the three-year history of the top six commodity groups and all others. Canadian origins only. Trending per STCC can be seen across those years.

*Table 1-14 provides a breakdown similar to that of Table 1-2, for 2011 Waybill traffic for Mexican originations only. Mexican originations were a slightly larger percent of the total sample than in 2010, accounting for 1,186 originated waybills, 0.019% of the total sample.

Table 1-15 provides a Three Year (2009–2011) **Carload** History from Waybill Statistics by twodigit Standard Transportation Commodity Code (STCC). Mexican Origins Only.

*Table 1-16 provides a Three Year (2009–2011) **Revenue** History from Waybill Statistics by two-digit Standard Transportation Commodity Code (STCC). Mexican Origins Only.

Table 1-17 provides a Three Year (2009–2011) **Tonnage** History from Waybill Statistics by twodigit Standard Transportation Commodity Code (STCC). Mexican Origins Only.

Figure 1-4 provides graphical views of the three-year history of the top six commodity groups and all others. Mexican Origins Only. Trending per STCC can be seen across those years.

*Railroads are permitted to "mask" contract revenue with a calculated figure. Because these figures may not represent actual revenue, use of this revenue data in any type of comparison may lead to wrong or misleading results.



GROUP	DESCRIPTION
01	Farm Products
08	Forest Products
09	Fresh Fish or Other Marine Products
10	Metallic Ores
11	Coal
13	Crude Petroleum, Natural Gas or Gasoline
14	Nonmetallic Minerals; except Fuels
19	Ordnance or Accessories
20	Food or Kindred Products
21	Tobacco Products; except Insecticides—see Major Industry Group 28
22	Textile Mill Products
23	Apparel, or Other Finished Textile Products or Knit Apparel
24	Lumber or Wood Products; except Furniture—see Major Industry Group 25
25	Furniture or Fixtures
26	Pulp, Paper or Allied Products
27	Printed Matter
28	Chemicals or Allied Products
29	Petroleum or Coal Products
30	Rubber or Miscellaneous Plastics Products
31	Leather or Leather Products
32	Clay, Concrete, Glass or Stone Products
33	Primary Metal Products, including Galvanized; except Coating or other Allied Processing—see
	Major Industry Group 34
34	Fabricated Metal Products; except Ordnance—see Major Industry Groups 19, 35, 36 or 37
35	Machinery; except Electrical—see Major Industry Group 36
36	Electrical Machinery, Equipment or Supplies
37	Transportation Equipment
38	Instruments, Photographic Goods, Optical Goods, Watches or Clocks
39	Miscellaneous Products of Manufacturing
40	Waste or Scrap Materials Not Identified by Producing Industry
41	Miscellaneous Freight Shipments
42	Containers, Carriers or Devices, Shipping, Returned Empty
43	Mail, Express or Other Contract Traffic
44	Freight Forwarder Traffic
45	Shipper Association or Similar Traffic
46	Miscellaneous Mixed Shipments
47	Small Packaged Freight Shipments
48	Hazardous Wastes
49	Hazardous Materials
50	Bulk Commodity Shipments in Boxcars

Table 1-1. Standard Transportation Commodity Code Major Industry Group Numbers



Waybills of US, Canadian & Mexican Origin

 Table 1-2. 2011 Waybill Sample—US, Canada & Mexico (Carloads, Revenue, and Tonnage by STCC Code)

	2011 Estimates for Total Population									
2-Digit STCC	Waybills Sampled	Total Carloads	Percent of Population	Total Revenue	Percent of Population	Total Tonnage	Percent of Population			
1	19,779	1,812,754	5.4%	6,026,963,753	7.3%	165,149,534	7.7%			
8	62	2,480	0.0%	10,041,760	0.0%	111,280	0.0%			
9	95	3,800	0.0%	6,825,920	0.0%	81,080	0.09			
10	4,060	866,664	2.6%	701,552,005	0.9%	72,470,647	3.49			
11	30,639	7,511,846	22.2%	19,879,003,571	24.2%	896,909,527	42.0%			
13	86	4,252	0.0%	16,415,487	0.0%	385,310	0.09			
14	14,053	1,336,025	3.9%	2,603,025,257	3.2%	129,374,249	6.19			
19	76	3,864	0.0%	29,294,336	0.0%	163,380	0.09			
20	41,588	1,851,056	5.5%	6,194,955,857	7.5%	128,183,445	6.09			
21	3	120	0.0%	137,320	0.0%	760	0.09			
22	582	23,280	0.1%	27,915,680	0.0%	373,120	0.09			
23	7,553	302,120	0.9%	432,005,640	0.5%	3,645,680	0.29			
24	11,388	467,892	1.4%	1,874,419,080	2.3%	36,476,704	1.79			
25	2,469	98,760	0.3%	156,325,640	0.2%	1,009,320	0.09			
26	21,599	864,576	2.6%	3,078,404,032	3.7%	44,982,452	2.19			
27	817	32,680	0.1%	46,139,400	0.1%	533,560	0.09			
28	36,647	1,699,921	5.0%	7,445,571,270	9.1%	150,855,339	7.19			
29	5,978	349,618	1.0%	1,212,678,271	1.5%	28,015,384	1.39			
30	4,508	180,320	0.5%	272,398,000	0.3%	2,400,400	0.19			
31	78	3,120	0.0%	9,816,920	0.0%	32,520	0.09			
32	10,903	506,274	1.5%	1,954,657,644	2.4%	51,892,497	2.49			
33	15,729	678,367	2.0%	2,942,261,576	3.6%	57,622,124	2.79			
34	2,657	106,460	0.3%	210,502,044	0.3%	1,446,508	0.19			
35	1,565	65,738	0.2%	254,158,407	0.3%	1,475,803	0.19			
36	3,560	142,412	0.4%	273,521,548	0.3%	1,658,964	0.19			
37	50,338	2,074,960	6.1%	6,460,049,445	7.9%	42,235,788	2.09			
38	299	11,960	0.0%	17,675,200	0.0%	145,760	0.09			
39	1,400	56,000	0.2%	87,259,400	0.1%	650,160	0.09			
40	15,141	681,432	2.0%	1,607,353,964	2.0%	64,386,732	3.09			
41	3,447	148,739	0.4%	214,510,821	0.3%	1,654,310	0.19			
42	38,290	1,531,628	4.5%	877,051,584	1.1%	10,440,432	0.59			
43	257	10,280	0.0%	9,849,000	0.0%	108,400	0.09			
44	323	12,920	0.0%	10,683,160	0.0%	184,440	0.0			
45	22	880	0.0%	1,438,920	0.0%	15,640	0.0			
46	212,541	8,501,732	25.1%	9,883,142,280	12.0%	116,588,976	5.59			
47	3,127	125,080	0.4%	275,090,800	0.3%	1,323,880	0.19			
48	469	25,134	0.1%	136,270,006	0.2%	2,068,524	0.19			
49	37,435	1,749,179	5.2%	6,886,384,660	8.4%	122,097,041	5.79			
50	25	1,000	0.0%	1,517,840	0.0%	15,560	0.09			
TOTALS	599,588	33,845,323	100.0%	\$82,127,267,498	100.0%	2,137,165,230	100.09			

Carload Estimates for Total Population									
	201	1	2010)	2009				
2-Digit STCC	Total Carloads	Percent of Population	Total Carloads	Percent of Population	Total Carloads	Percent of Population			
1	1,812,754	5.4%	1,989,267	6.0%	1,849,157	6.1%			
8	2,480	0.0%	3,200	0.0%	2,200	0.0%			
9	3,800	0.0%	2,680	0.0%	1,960	0.0%			
10	866,664	2.6%	854,022	2.6%	604,468	2.0%			
11	7,511,846	22.2%	7,644,486	22.9%	7,554,711	25.0%			
13	4,252	0.0%	1,004	0.0%	1,224	0.0%			
14	1,336,025	3.9%	1,299,283	3.9%	1,140,379	3.8%			
19	3,864	0.0%	6,168	0.0%	4,888	0.0%			
20	1,851,056	5.5%	1,895,485	5.7%	1,759,413	5.8%			
21	120	0.0%	40	0.0%	80	0.0%			
22	23,280	0.1%	38,040	0.1%	24,680	0.1%			
23	302,120	0.9%	225,880	0.7%	154,760	0.5%			
24	467,892	1.4%	463,996	1.4%	436,736	1.4%			
25	98,760	0.3%	89,880	0.3%	81,760	0.3%			
26	864,576	2.6%	821,000	2.5%	721,280	2.4%			
27	32,680	0.1%	27,840	0.1%	22,800	0.1%			
28	1,699,921	5.0%	1,583,290	4.8%	1,284,484	4.2%			
29	349,618	1.0%	333,483	1.0%	290,088	1.0%			
30	180,320	0.5%	162,036	0.5%	135,320	0.4%			
31	3,120	0.0%	3,120	0.0%	2,960	0.0%			
32	506,274	1.5%	488,325	1.5%	462,897	1.5%			
33	678,367	2.0%	626,756	1.9%	466,103	1.5%			
34	106,460	0.3%	98,765	0.3%	69,804	0.2%			
35	65,738	0.2%	55,086	0.2%	43,881	0.1%			
36	142,412	0.4%	143,748	0.4%	128,644	0.4%			
37	2,074,960	6.1%	1,889,520	5.7%	1,542,889	5.1%			
38	11,960	0.0%	12,040	0.0%	11,240	0.0%			
39	56,000	0.2%	64,360	0.2%	55,520	0.2%			
40	681,432	2.0%	641,801	1.9%	605,292	2.0%			
41	148,739	0.4%	165,226	0.5%	139,039	0.5%			
42	1,531,628	4.5%	1,598,232	4.8%	1,193,868	3.9%			
43	10,280	0.0%	12,240	0.0%	32,320	0.1%			
44	12,920	0.0%	7,640	0.0%	2,032	0.0%			
45	880	0.0%	1,240	0.0%	760	0.0%			
46	8,501,732	25.1%	8,134,352	24.4%	7,512,444	24.8%			
47	125,080	0.4%	110,240	0.3%	106,360	0.4%			
48	25,134	0.1%	18,813	0.1%	17,416	0.1%			
49	1,749,179	5.2%	1,815,269	5.4%	1,789,573	5.9%			
50	1,000	0.0%	520	0.0%	280	0.0%			
TOTALS	33,845,323	100.0%	33,328,373	100.0%	30,253,710	100.0%			

Table 1-3. Carload 3-Year History from Waybill Samples—US, Canada & Mexico (by STCC Code)



Revenue Estimates for Total Population									
	2011	2009							
2-Digit STCC	Total Revenue	Percent of Population	Total Revenue	Percent of Population	Total Revenue	Percent of Population			
01	6,026,963,753	7.3%	6,188,191,832	8.4%	5,488,580,581	8.9%			
08	10,041,760	0.0%	8,767,040	0.0%	7,630,760	0.0%			
09	6,825,920	0.0%	6,224,920	0.0%	3,824,200	0.0%			
10	701,552,005	0.9%	621,142,950	0.8%	453,445,693	0.7%			
11	19,879,003,571	24.2%	17,317,954,181	23.6%	15,065,294,257	24.4%			
13	16,415,487	0.0%	2,672,468	0.0%	4,718,340	0.0%			
14	2,603,025,257	3.2%	2,046,352,264	2.8%	1,476,525,009	2.4%			
19	29,294,336	0.0%	35,231,728	0.0%	43,720,172	0.1%			
20	6,194,955,857	7.5%	5,820,438,810	7.9%	5,219,347,698	8.5%			
21	137,320	0.0%	44,440	0.0%	79,960	0.0%			
22	27,915,680	0.0%	39,686,760	0.1%	28,789,440	0.0%			
23	432,005,640	0.5%	311,414,280	0.4%	174,015,160	0.3%			
24	1,874,419,080	2.3%	1,792,467,064	2.4%	1,604,823,622	2.6%			
25	156,325,640	0.2%	131,842,120	0.2%	104,124,200	0.2%			
26	3,078,404,032	3.7%	2,767,835,472	3.8%	2,431,739,484	3.9%			
27	46,139,400	0.1%	33,999,360	0.0%	24,602,040	0.0%			
28	7,445,571,270	9.1%	6,568,111,448	8.9%	4,953,044,370	8.0%			
29	1,212,678,271	1.5%	1,051,051,498	1.4%	842,526,873	1.4%			
30	272,398,000	0.3%	211,675,300	0.3%	161,800,920	0.3%			
31	9,816,920	0.0%	7,033,800	0.0%	6,851,600	0.0%			
32	1,954,657,644	2.4%	1,714,862,341	2.3%	1,559,471,459	2.5%			
33	2,942,261,576	3.6%	2,477,989,360	3.4%	1,784,319,069	2.9%			
34	210,502,044	0.3%	161,324,664	0.2%	113,943,036	0.2%			
35	254,158,407	0.3%	197,738,278	0.3%	155,752,141	0.3%			
36	273,521,548	0.3%	297,867,388	0.4%	206,636,348	0.3%			
37	6,460,049,445	7.9%	5,610,271,816	7.6%	3,915,034,845	6.3%			
38	17,675,200	0.0%	17,303,840	0.0%	12,707,120	0.0%			
39	87,259,400	0.1%	87,708,880	0.1%	65,862,880	0.1%			
40	1,607,353,964	2.0%	1,403,807,876	1.9%	1,238,392,504	2.0%			
41	214,510,821	0.3%	252,479,192	0.3%	254,757,917	0.4%			
42	877,051,584	1.1%	851,390,592	1.2%	593,850,672	1.0%			
43	9,849,000	0.0%	10,566,640	0.0%	29,960,000	0.0%			
44	10,683,160	0.0%	6,934,440	0.0%	4,463,532	0.0%			
45	1,438,920	0.0%	2,137,520	0.0%	1,416,320	0.0%			
46	9,883,142,280	12.0%	8,580,013,332	11.7%	7,222,876,168	11.7%			
47	275,090,800	0.3%	211,627,760	0.3%	172,396,560	0.3%			
48	136,270,006	0.2%	100,527,971	0.1%	112,465,364	0.2%			
49	6,886,384,660	8.4%	6,465,372,841	8.8%	6,164,190,220	10.0%			
50	1,517,840	0.0%	1,062,440	0.0%	402,400	0.0%			
TOTALS	82,127,267,498	100.0%	\$73,413,124,906	100.0%	\$61,704,382,934	100.0%			

Table 1-4. Revenue 3-Year History from Waybill Samples—US, Canada & Mexico (by STCC Code)



Tonnage Estimates for Total Population									
	201 ⁻		2009						
2-Digit STCC	Total Tonnage	Percent of Population	Total Tonnage	Percent of Population	Total Tonnage	Percent of Population			
01	165,149,534	7.7%	180,571,623	8.7%	171,448,323	8.8%			
08	111,280	0.0%	133,200	0.0%	127,160	0.0%			
09	81,080	0.0%	65,800	0.0%	48,400	0.0%			
10	72,470,647	3.4%	72,428,059	3.5%	50,547,712	2.6%			
11	896,909,527	42.0%	879,645,450	42.2%	866,350,228	44.6%			
13	385,310	0.0%	69,640	0.0%	106,432	0.0%			
14	129,374,249	6.1%	128,497,591	6.2%	112,035,290	5.8%			
19	163,380	0.0%	218,752	0.0%	266,624	0.0%			
20	128,183,445	6.0%	130,752,745	6.3%	123,271,992	6.3%			
21	760	0.0%	600	0.0%	1,280	0.0%			
22	373,120	0.0%	502,600	0.0%	332,400	0.0%			
23	3,645,680	0.2%	2,711,160	0.1%	1,906,800	0.1%			
24	36,476,704	1.7%	36,195,992	1.7%	34,074,706	1.8%			
25	1,009,320	0.0%	893,520	0.0%	807,800	0.0%			
26	44,982,452	2.1%	43,462,840	2.1%	40,814,680	2.1%			
27	533,560	0.0%	456,840	0.0%	382,280	0.0%			
28	150,855,339	7.1%	140,544,942	6.7%	113,322,040	5.8%			
29	28,015,384	1.3%	26,736,132	1.3%	23,518,557	1.2%			
30	2,400,400	0.1%	2,222,564	0.1%	1,839,280	0.1%			
31	32,520	0.0%	37,600	0.0%	33,880	0.0%			
32	51,892,497	2.4%	45,785,860	2.2%	44,041,976	2.3%			
33	57,622,124	2.7%	53,301,271	2.6%	39,460,868	2.0%			
34	1,446,508	0.1%	1,199,795	0.1%	932,020	0.0%			
35	1,475,803	0.1%	1,349,114	0.1%	1,049,048	0.1%			
36	1,658,964	0.1%	1,830,376	0.1%	1,591,908	0.1%			
37	42,235,788	2.0%	38,927,484	1.9%	31,474,482	1.6%			
38	145,760	0.0%	175,840	0.0%	152,040	0.0%			
39	650,160	0.0%	755,040	0.0%	706,400	0.0%			
40	64,386,732	3.0%	41,455,342	2.0%	38,599,352	2.0%			
41	1,654,310	0.1%	2,032,672	0.1%	1,939,603	0.1%			
42	10,440,432	0.5%	10,515,984	0.5%	8,290,884	0.4%			
43	108,400	0.0%	128,680	0.0%	364,920	0.0%			
44	184,440	0.0%	115,560	0.0%	33,480	0.0%			
45	15,640	0.0%	24,600	0.0%	16,160	0.0%			
46	116,588,976	5.5%	110,698,132	5.3%	103,921,208	5.4%			
47	1,323,880	0.1%	1,200,680	0.1%	1,073,000	0.1%			
48	2,068,524	0.1%	1,510,230	0.1%	1,261,436	0.1%			
49	122,097,041	5.7%	126,542,298	6.1%	125,150,417	6.4%			
50	15,560	0.0%	10,400	0.0%	6,960	0.0%			
TOTALS	2,137,165,230	100.0%	2,083,707,008	100.0%	1,941,302,026	100.0%			

Table 1-5. Tonnage 3-Year History from Waybill Samples—US, Canada & Mexico (by STCC Code)



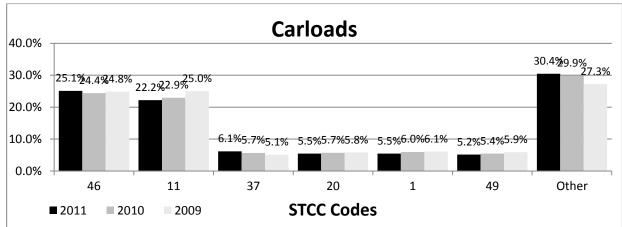
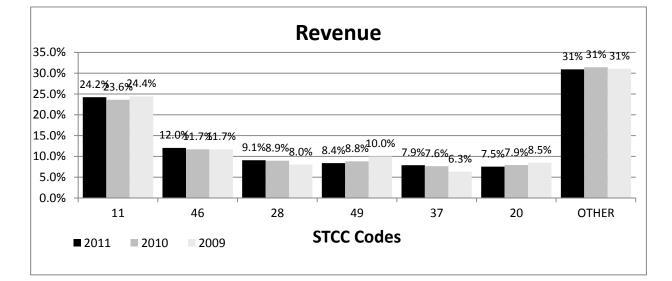
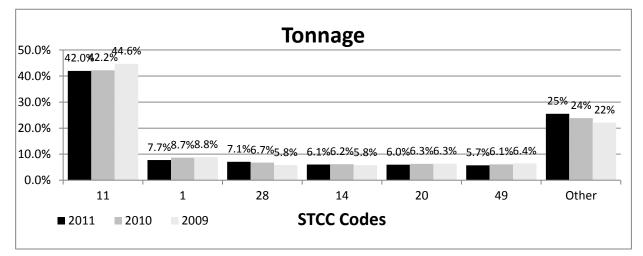


Figure 1-1. Top Six Commodity Groups and All Others—for US, Canada, & Mexico (3-Year History by Carloads, Revenue, and Tonnage)







			2	011			
	Waybills			Estimates for Total	Population		
2-Digit STCC	Sampled	Total Carloads	Percent of Population	Total Revenue	Percent of Population	Total Tonnage	Percent of Population
01	18,943	1,772,365	5.4%	5,851,710,714	7.6%	161,523,937	7.8%
08	57	2,280	0.0%	9,491,000	0.0%	107,000	0.0%
09	94	3,760	0.0%	6,794,360	0.0%	80,240	0.0%
10	4,035	865,664	2.6%	693,051,085	0.9%	72,370,407	3.5%
11	30,606	7,504,001	22.9%	19,845,372,015	25.6%	895,986,410	43.3%
13	81	4,052	0.0%	15,459,407	0.0%	366,790	0.0%
14	13,840	1,327,505	4.1%	2,556,173,337	3.3%	128,710,889	6.2%
19	74	3,784	0.0%	29,123,256	0.0%	162,660	0.0%
20	40,195	1,788,666	5.5%	5,867,876,543	7.6%	122,829,699	5.9%
21	3	120	0.0%	137,320	0.0%	760	0.0%
22	562	22,480	0.1%	24,340,560	0.0%	333,080	0.0%
23	7,541	301,640	0.9%	431,381,280	0.6%	3,638,440	0.29
24	9,148	378,252	1.2%	1,224,297,440	1.6%	28,529,944	1.49
25	2,437	97,480	0.3%	155,368,240	0.2%	993,600	0.09
26	19,340	774,216	2.4%	2,459,273,352	3.2%	37,647,292	1.89
27	817	32,680	0.1%	46,139,400	0.1%	533,560	0.09
28	33,270	1,531,694	4.7%	6,557,383,014	8.5%	134,133,577	6.5%
29	5,546	332,198	1.0%	1,115,382,791	1.4%	26,642,904	1.39
30	4,363	174,520	0.5%	261,736,440	0.3%	2,316,760	0.19
31	78	3,120	0.0%	9,816,920	0.0%	32,520	0.09
32	10,374	484,914	1.5%	1,865,918,048	2.4%	49,955,393	2.49
33	14,476	628,251	1.9%	2,598,043,400	3.4%	53,190,660	2.69
34	2,573	103,100	0.3%	200,227,684	0.3%	1,408,788	0.19
35	1,438	60,658	0.2%	240,687,607	0.3%	1,415,483	0.19
36	3,181	127,252	0.4%	206,323,668	0.3%	1,432,364	0.19
37	48,101	1,985,484	6.1%	6,242,603,357	8.1%	40,427,852	2.09
38	295	11,800	0.0%	17,557,720	0.0%	144,760	0.00
39	1,380	55,200	0.2%	86,420,920	0.1%	642,240	0.09
40	14,587	659,024	2.0%	1,544,717,296	2.0%	62,866,704	3.09
41	3,447	148,739	0.5%	214,510,821	0.3%	1,654,310	0.19
42	38,085	1,523,428	4.7%	871,144,984	1.1%	10,376,032	0.59
43	257	10,280	0.0%	9,849,000	0.0%	108,400	0.09
44	323	12,920	0.0%	10,683,160	0.0%	184,440	0.09
45	22	880	0.0%	1,438,920	0.0%	15,640	0.09
46	206,100	8,244,092	25.2%	9,635,710,720	12.4%	113,024,016	5.59
47	3,127	125,080	0.4%	275,090,800	0.4%	1,323,880	0.19
48	368	21,094	0.1%	118,651,446	0.2%	1,828,324	0.19
49	33,811	1,603,707	4.9%	6,193,874,056	8.0%	110,579,441	5.39
50	25	1,003,707	0.0%	1,517,840	0.0%	15,560	0.09
TOTALS	573,000	32,727,380	100.0%	\$ 77,495,279,921	100.0%	2,067,534,756	100.09

Waybills of US Origin Table 1-6. US Origin 2011Waybill Sample—Carloads, Revenue, and Tonnage (by STCC Code)



		Carload E	Stimates for Total	Population		
	201 <i>°</i>	1	0	2009		
2-Digit STCC	Total Carloads	Percent of Population	Total Carloads	Percent of Population	Total Carloads	Percent of Population
01	1,772,365	5.4%	1,944,720	6.0%	1,791,291	6.1%
08	2,280	0.0%	3,200	0.0%	2,200	0.0%
09	3,760	0.0%	2,640	0.0%	1,960	0.0%
10	865,664	2.6%	853,222	2.6%	602,720	2.1%
11	7,504,001	22.9%	7,640,765	23.7%	7,552,325	25.8%
13	4,052	0.0%	964	0.0%	1,224	0.0%
14	1,327,505	4.1%	1,295,163	4.0%	1,138,219	3.9%
19	3,784	0.0%	6,168	0.0%	4,888	0.0%
20	1,788,666	5.5%	1,847,413	5.7%	1,705,997	5.8%
21	120	0.0%	40	0.0%	80	0.0%
22	22,480	0.1%	37,440	0.1%	23,960	0.1%
23	301,640	0.9%	225,680	0.7%	154,720	0.5%
24	378,252	1.2%	369,044	1.1%	345,044	1.2%
25	97,480	0.3%	88,560	0.3%	80,880	0.3%
26	774,216	2.4%	729,720	2.3%	630,884	2.2%
27	32,680	0.1%	27,760	0.1%	22,760	0.1%
28	1,531,694	4.7%	1,427,317	4.4%	1,172,951	4.0%
29	332,198	1.0%	315,039	1.0%	278,464	0.9%
30	174,520	0.5%	157,076	0.5%	130,080	0.4%
31	3,120	0.0%	3,120	0.0%	2,920	0.0%
32	484,914	1.5%	466,877	1.4%	444,185	1.5%
33	628,251	1.9%	573,396	1.8%	420,743	1.4%
34	103,100	0.3%	96,485	0.3%	68,644	0.2%
35	60,658	0.2%	51,146	0.2%	42,801	0.1%
36	127,252	0.4%	135,712	0.4%	124,644	0.4%
37	1,985,484	6.1%	1,786,212	5.5%	1,471,897	5.0%
38	11,800	0.0%	12,000	0.0%	11,200	0.0%
39	55,200	0.2%	63,520	0.2%	55,000	0.2%
40	659,024	2.0%	621,085	1.9%	586,112	2.0%
41	148,739	0.5%	164,866	0.5%	138,519	0.5%
42	1,523,428	4.7%	1,588,792	4.9%	1,188,268	4.1%
43	10,280	0.0%	12,240	0.0%	32,320	0.1%
44	12,920	0.0%	7,640	0.0%	2,032	0.0%
45	880	0.0%	1,240	0.0%	760	0.0%
46	8,244,092	25.2%	7,890,552	24.5%	7,330,164	25.0%
47	125,080	0.4%	110,240	0.3%	106,360	0.4%
48	21,094	0.1%	15,133	0.0%	13,616	0.0%
49	1,603,707	4.9%	1,664,213	5.2%	1,632,852	5.6%
50	1,000	0.0%	520	0.0%	280	0.0%
TOTALS	32,727,380	100.0%	32,236,920	100.0%	29,313,964	100.0%

Table 1-7. US Origin Carload 3-Year History from Waybill Samples (by STCC Code)



Revenue Estimates for Total Population									
	2011		2010		2009				
2-Digit STCC	Total Revenue	Percent of Population	Total Revenue	Percent of Population	Total Revenue	Percent of Population			
01	5,851,710,714	7.6%	5,993,428,884	8.7%	5,252,993,415	9.19			
08	9,491,000	0.0%	8,767,040	0.0%	7,630,760	0.0%			
09	6,794,360	0.0%	6,195,760	0.0%	3,824,200	0.09			
10	693,051,085	0.9%	616,859,910	0.9%	446,622,153	0.89			
11	19,845,372,015	25.6%	17,303,058,489	25.1%	15,054,161,377	26.09			
13	15,459,407	0.0%	2,612,268	0.0%	4,718,340	0.09			
14	2,556,173,337	3.3%	2,026,101,424	2.9%	1,465,799,209	2.59			
19	29,123,256	0.0%	35,231,728	0.1%	43,720,172	0.19			
20	5,867,876,543	7.6%	5,570,237,110	8.1%	4,960,785,378	8.69			
21	137,320	0.0%	44,440	0.0%	76,690	0.09			
22	24,340,560	0.0%	38,347,600	0.1%	25,194,280	0.09			
23	431,381,280	0.6%	311,167,320	0.5%	173,927,480	0.39			
24	1,224,297,440	1.6%	1,132,040,488	1.6%	990,488,976	1.79			
25	155,368,240	0.2%	129,993,120	0.2%	102,960,080	0.29			
26	2,459,273,352	3.2%	2,177,050,152	3.2%	1,891,561,328	3.39			
27	46,139,400	0.1%	33,953,360	0.0%	24,571,800	0.0			
28	6,557,383,014	8.5%	5,786,612,904	8.4%	4,405,688,919	7.6			
29	1,115,382,791	1.4%	963,919,298	1.4%	784,085,317	1.49			
30	261,736,440	0.3%	202,289,220	0.3%	151,894,040	0.39			
31	9,816,920	0.0%	7,033,800	0.0%	6,777,200	0.0			
32	1,865,918,048	2.4%	1,637,217,225	2.4%	1,491,406,567	2.6			
33	2,598,043,400	3.4%	2,152,396,800	3.1%	1,525,246,309	2.6			
34	200,227,684	0.3%	156,955,984	0.2%	106,937,916	0.2			
35	240,687,607	0.3%	161,127,662	0.2%	153,017,821	0.3			
36	206,323,668	0.3%	262,221,312	0.4%	190,555,468	0.39			
37	6,242,603,357	8.1%	5,354,534,744	7.8%	3,741,629,013	6.59			
38	17,557,720	0.0%	17,293,400	0.0%	12,676,920	0.0			
39	86,420,920	0.1%	86,750,600	0.1%	64,990,040	0.19			
40	1,544,717,296	2.0%	1,346,615,864	1.9%	1,188,317,404	2.1			
41	214,510,821	0.3%	252,040,672	0.4%	251,261,037	0.4			
42	871,144,984	1.1%	845,242,432	1.2%	590,780,392	1.0			
43	9,849,000	0.0%	10,566,640	0.0%	29,960,000	0.1			
44	10,683,160	0.0%	6,934,440	0.0%	4,463,532	0.0			
45	1,438,920	0.0%	2,137,520	0.0%	1,416,320	0.0			
46	9,635,710,720	12.4%	8,361,992,572	12.1%	7,062,794,368	12.2			
47	275,090,800	0.4%	211,627,760	0.3%	172,396,560	0.3			
48	118,651,446	0.2%	84,982,651	0.1%	95,900,684	0.2			
49	6,193,874,056	8.0%	5,769,337,653	8.4%	5,481,824,199	9.5			
50	1,517,840	0.0%	1,062,440	0.0%	402,400	0.0			
TOTALS	\$77,495,279,921	100.0%	\$69,065,982,686	100.0%	\$ 57,963,458,064	100.0			

Table 1-8. US Origin Revenue 3-Year History from Waybill Samples (by STCC Code)



Tonnage Estimates for Total Population										
0.01.11.0700	2011		2010	-	2009					
2-Digit STCC	Total Tonnage	Percent of Population	Total Tonnage	Percent of Population	Total Tonnage	Percent of Population				
01	161,523,937	7.8%	176,524,913	8.8%	166,191,781	8.89				
08	107,000	0.0%	133,200	0.0%	127,160	0.0				
09	80,240	0.0%	64,760	0.0%	48,400	0.0				
10	72,370,407	3.5%	72,353,339	3.6%	50,377,624	2.79				
11	895,986,410	43.3%	879,276,327	43.6%	866,108,808	46.1				
13	366,790	0.0%	68,800	0.0%	106,432	0.0				
14	128,710,889	6.2%	128,191,991	6.4%	111,876,530	6.0				
19	162,660	0.0%	218,752	0.0%	266,624	0.0				
20	122,829,699	5.9%	126,776,561	6.3%	118,813,140	6.3				
21	760	0.0%	600	0.0%	1,280	0.0				
22	333,080	0.0%	483,320	0.0%	302,800	0.0				
23	3,638,440	0.2%	2,707,960	0.1%	1,906,360	0.1				
24	28,529,944	1.4%	27,762,156	1.4%	25,865,284	1.4				
25	993,600	0.0%	875,240	0.0%	798,480	0.0				
26	37,647,292	1.8%	36,155,600	1.8%	33,356,348	1.8				
27	533,560	0.0%	454,560	0.0%	381,600	0.0				
28	134,133,577	6.5%	125,124,511	6.2%	102,431,430	5.5				
29	26,642,904	1.3%	25,303,504	1.3%	22,573,757	1.2				
30	2,316,760	0.1%	2,144,964	0.1%	1,749,120	0.1				
31	32,520	0.0%	37,600	0.0%	33,560	0.0				
32	49,955,393	2.4%	43,858,308	2.2%	42,270,768	2.2				
33	53,190,660	2.6%	48,650,911	2.4%	35,416,388	1.9				
34	1,408,788	0.1%	1,171,875	0.1%	900,180	0.0				
35	1,415,483	0.1%	1,259,430	0.1%	1,032,488	0.1				
36	1,432,364	0.1%	1,691,532	0.1%	1,521,828	0.1				
37	40,427,852	2.0%	36,677,856	1.8%	29,926,950	1.6				
38	144,760	0.0%	175,120	0.0%	152,000	0.0				
39	642,240	0.0%	744,720	0.0%	697,280	0.0				
40	62,866,704	3.0%	39,984,138	2.0%	37,240,240	2.0				
41	1,654,310	0.1%	2,028,352	0.1%	1,928,443	0.1				
42	10,376,032	0.5%	10,445,704	0.5%	8,262,444	0.4				
43	108,400	0.0%	128,680	0.0%	364,920	0.0				
44	184,440	0.0%	115,560	0.0%	33,480	0.0				
45	15,640	0.0%	24,600	0.0%	16,160	0.0				
46	113,024,016	5.5%	107,359,692	5.3%	101,492,968	5.4				
47	1,323,880	0.1%	1,200,680	0.1%	1,073,000	0.1				
48	1,828,324	0.1%	1,271,590	0.1%	1,113,796	0.1				
49	110,579,441	5.3%	114,466,042	5.7%	112,701,176	6.0				
50	15,560	0.0%	10,400	0.0%	6,960	0.0				
TOTALS	2,067,534,756	100.0%	2,015,923,848	100.0%	1,879,467,987	100.0				

Table 1-9. US Origin Tonnage 3-Year History from Waybill Samples (by STCC Code)



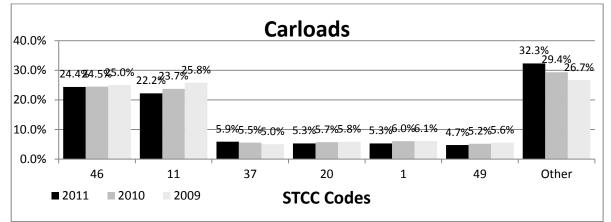
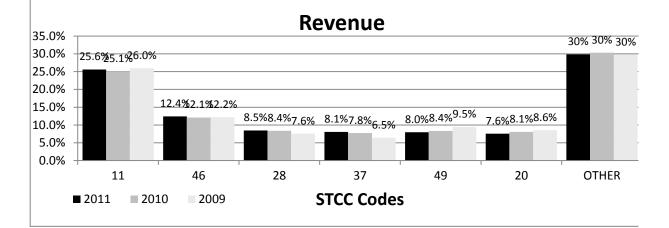
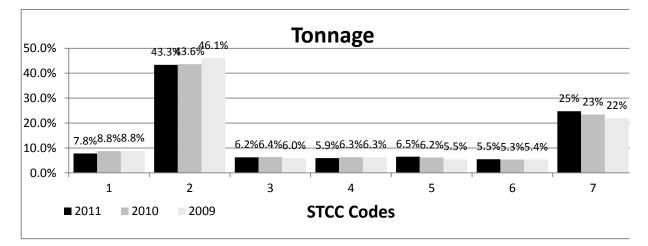


Figure 1-2. US Origin Top Six Commodity Groups and All Others (3-Year History by Carloads, Revenue, and Tonnage)







Waybills of Canadian Origin

			20	11						
	Waybills	Estimates for Total Population								
2-Digit STCC	Sampled	Total Carloads	Percent of Population	Total Revenue	Percent of Population	Total Tonnage	Percent of Population			
01	834	40309	3.8%	174,311,919	3.9%	3,619,437	5.3%			
08	5	200	0.0%	550,760	0.0%	4,280	0.0%			
09	1	40	0.0%	31,560	0.0%	840	0.0%			
10	25	1000	0.1%	8,500,920	0.2%	100,240	0.1%			
11	33	7845	0.7%	33,631,556	0.8%	923,117	1.4%			
13	5	200	0.0%	956,080	0.0%	18,520	0.0%			
14	199	7960	0.7%	43,186,600	1.0%	613,040	0.9%			
19	2	80	0.0%	171,080	0.0%	720	0.0%			
20	1312	59150	5.5%	310,113,954	7.0%	5,150,346	7.5%			
21	0	0	0.0%	0	0.0%	0	0.0%			
22	20	800	0.1%	3,575,120	0.1%	40,040	0.1%			
23	8	320	0.0%	320,400	0.0%	4,680	0.0%			
24	2240	89640	8.4%	650,121,640	14.6%	7,946,760	11.6%			
25	31	1240	0.1%	935,040	0.0%	15,000	0.0%			
26	2259	90360	8.4%	619,130,680	13.9%	7,335,160	10.7%			
27	0	0	0.0%	0	0.0%	0	0.0%			
28	3319	165907	15.5%	865,702,016	19.5%	16,535,082	24.2%			
29	408	16460	1.5%	94,115,320	2.1%	1,321,120	1.9%			
30	135	5400	0.5%	9,833,400	0.2%	78,560	0.1%			
31	0	0	0.0%	0	0.0%	0	0.0%			
32	440	17800	1.7%	77,019,236	1.7%	1,802,584	2.6%			
33	1224	48956	4.6%	332,614,936	7.5%	4,350,344	6.4%			
34	13	520	0.0%	3,370,920	0.1%	15,080	0.0%			
35	17	680	0.1%	892,280	0.0%	8,120	0.0%			
36	26	1040	0.1%	10,211,200	0.2%	21,200	0.0%			
37	1988	79516	7.4%	187,995,968	4.2%	1,562,776	2.3%			
38	4	160	0.0%	117,480	0.0%	1,000	0.0%			
39	20	800	0.1%	838,480	0.0%	7,920	0.0%			
40	533	21568	2.0%	58,319,548	1.3%	1,469,028	2.2%			
41	0	0	0.0%	0	0.0%	0	0.0%			
42	170	6800	0.6%	4,834,880	0.1%	58,680	0.1%			
44	0	0	0.0%	0	0.0%	0	0.0%			
45	0	0	0.0%	0	0.0%	0	0.0%			
46	6424	256960	24.0%	246,149,880	5.5%	3,557,520	5.2%			
47	0	0	0.0%	0	0.0%	0	0.0%			
48	101	4040	0.4%	17,618,560	0.4%	240,200	0.4%			
49	3606	144752	13.5%	686,177,884	15.4%	11,456,680	16.8%			
50	0	0	0.0%	0	0.0%	0	0.0%			
TOTALS	25,402	1,070,503	100.0%	\$ 4,441,349,297	100.0%	68,258,074	100.0%			

Table 1-10. Canadian Origin 2011 Waybill Sample (Carloads, Revenue, and Tonnage by STCC Code)



Carload Estimates for Total Population						
	201		201	-	2009	
2-Digit STCC	Total Carloads	Percent of Population	Total Carloads	Percent of Population	Total Carloads	Percent of Population
01	40309	3.8%	44,427	4.2%	65,869	5.19
08	200	0.0%	0	0.0%	0	0.09
09	40	0.0%	40	0.0%	0	0.09
10	1000	0.1%	800	0.1%	3,520	0.39
11	7845	0.7%	3,721	0.4%	5,392	0.49
13	200	0.0%	0	0.0%	0	0.09
14	7960	0.7%	40	0.0%	4,000	0.39
19	80	0.0%	0	0.0%	0	
20	59150	5.5%	3,880	0.4%	53,364	4.29
21	0	0.0%	46,192	4.4%	0	0.09
22	800	0.1%	0	0.0%	1,040	0.19
23	320	0.0%	520	0.0%	480	0.09
24	89640	8.4%	200	0.0%	205,572	16.09
25	1240	0.1%	94,952	9.0%	2,160	0.29
26	90360	8.4%	1,080	0.1%	134,724	10.59
27	0	0.0%	91,280	8.6%	240	0.00
28	165907	15.5%	80	0.0%	162,738	12.79
20	16460	1.5%	154,173	14.6%	8,576	0.79
30	5400	0.5%	17,164	1.6%	5,760	0.49
31	0	0.0%	4,840	0.5%	0	0.09
32	17800	1.7%	18,568	1.8%	27,820	2.29
33	48956	4.6%	51,920	4.9%	58,400	4.69
33	520	0.0%	760	0.1%	1,740	0.19
35	680	0.1%	740	0.1%	960	0.1
36	1040	0.1%	596	0.1%	1,280	0.19
37	79516	7.4%	94,868	9.0%	145,926	11.49
38	160	0.0%	40	0.0%	40	0.09
39	800	0.0%	760	0.0%	680	0.0
40	21568	2.0%	20,180	1.9%	25,972	2.09
40	0					
41 42	6800	0.0%	280 6,840	0.0%	320 8,720	0.09
42		0.6%	6,840	0.6%	8,720	
	0	0.0%	-	0.0%	-	0.09
45	0	0.0%	0	0.0%	0	0.0
46	256960	24.0%	243,640	23.1%	177,200	13.8
47	0	0.0%	0	0.0%	0	0.0
48	4040	0.4%	3,680	0.3%	1,320	0.19
49	144752	13.5%	150,216	14.2%	177,939	13.99
50	0	0.0%	0	0.0%	0	0.09
TOTALS	1,070,503	100.0%	1,056,477	100.0%	1,281,752	100.09

 Table 1-11. Canadian Origin Carload 3-Year History from Waybill Samples (by STCC Code)



		Revenue	Estimates for Total	•			
	2011		201	0	2009		
2-Digit STCC	Total Revenue	Percent of Population	Total Revenue	Percent of Population	Total Revenue	Percent of Population	
01	174,311,919	3.9%	194,105,588	4.6%	233,983,446	6.4%	
08	550,760	0.0%	0	0.0%	0	0.0%	
9	31,560	0.0%	29,160	0.0%	0	0.0%	
10	8,500,920	0.2%	4,283,040	0.1%	0	0.0%	
11	33,631,556	0.8%	14,895,692	0.4%	6,823,540	0.29	
13	956,080	0.0%	60,200	0.0%	11,132,880	0.3%	
14	43,186,600	1.0%	18,591,120	0.4%	8,478,960	0.29	
19	171,080	0.0%	0	0.0%	0	0.0%	
20	310,113,954	7.0%	239,431,620	5.7%	251,271,520	6.9%	
21	0	0.0%	0	0.0%	0	0.0%	
22	3,575,120	0.1%	1,052,200	0.0%	3,595,160	0.19	
23	320,400	0.0%	246,960	0.0%	87,680	0.09	
24	650,121,640	14.6%	660,426,576	15.7%	614,334,646	16.89	
25	935,040	0.0%	1,156,840	0.0%	1,106,920	0.09	
26	619,130,680	13.9%	590,785,320	14.1%	539,600,356	14.89	
27	0	0.0%	46,000	0.0%	30,240	0.09	
28	865,702,016	19.5%	766,143,984	18.2%	532,290,811	14.69	
29	94,115,320	2.1%	82,961,840	2.0%	55,664,676	1.59	
30	9,833,400	0.2%	8,958,440	0.2%	9,161,080	0.39	
31	0	0.0%	0	0.0%	0	0.09	
32	77,019,236	1.7%	69,589,556	1.7%	61,584,412	1.79	
33	332,614,936	7.5%	314,345,360	7.5%	254,093,560	7.09	
34	3,370,920	0.1%	1,214,880	0.0%	6,824,360	0.29	
35	892,280	0.0%	16,035,856	0.4%	1,711,320	0.0%	
36	10,211,200	0.2%	3,087,956	0.1%	436,120	0.09	
37	187,995,968	4.2%	231,320,472	5.5%	149,603,432	4.19	
38	117,480	0.0%	10,440	0.0%	30,200	0.09	
39	838,480	0.0%	794,120	0.0%	872,840	0.09	
40	58,319,548	1.3%	53,982,608	1.3%	49,326,500	1.49	
41	0	0.0%	180,480	0.0%	3,372,080	0.19	
42	4,834,880	0.1%	5,178,400	0.1%	2,830,720	0.19	
44	0	0.0%	0	0.0%	0	0.09	
45	0	0.0%	0	0.0%	0	0.09	
46	246,149,880	5.5%	217,796,120	5.2%	159,364,080	4.49	
47	0	0.0%	0	0.0%	0	0.0%	
48	17,618,560	0.4%	15,545,320	0.4%	16,564,680	0.5%	
49	686,177,884	15.4%	690,412,108	16.4%	678,488,541	18.69	
50	0	0.0%	0	0.0%	0/0,400,041	0.0%	
TOTALS	\$ 4,441,349,297	100.0%	\$4,202,668,256	100.0%	\$ 3,652,664,760	100.09	

Table 1-12. Canadian Origin Revenue 3-Year History from Waybill Samples (by STCC Code)



			Estimates for Total			
	201		2010	-	200	-
2-Digit STCC	Total Tonnage	Percent of Population	Total Tonnage	Percent of Population	Total Tonnage	Percent of Population
01	3,619,437	5.3%	4,037,470	6.1%	5,244,222	8.6%
08	4,280	0.0%	0	0.0%	0	0.0%
9	840	0.0%	1,040	0.0%	0	0.0%
10	100,240	0.1%	74,720	0.1%	0	0.0%
11	923,117	1.4%	369,123	0.6%	170,088	0.3%
13	18,520	0.0%	840	0.0%	241,420	0.4%
14	613,040	0.9%	287,280	0.4%	120,760	0.2%
19	720	0.0%	0	0.0%	0	0.0%
20	5,150,346	7.5%	3,858,144	5.8%	4,367,012	7.2%
21	0	0.0%	0	0.0%	0	0.0%
22	40,040	0.1%	18,000	0.0%	29,600	0.0%
23	4,680	0.0%	3,200	0.0%	440	0.0%
24	7,946,760	11.6%	8,433,836	12.6%	8,209,422	13.5%
25	15,000	0.0%	16,040	0.0%	8,960	0.0%
26	7,335,160	10.7%	7,307,240	11.0%	7,450,532	12.2%
27	0	0.0%	2,280	0.0%	680	0.09
28	16,535,082	24.2%	15,268,071	22.9%	10,707,650	17.69
29	1,321,120	1.9%	1,373,868	2.1%	878,720	1.49
30	78,560	0.1%	75,760	0.1%	86,400	0.19
31	0	0.0%	0	0.0%	0	0.09
32	1,802,584	2.6%	1,827,752	2.7%	1,691,928	2.89
33	4,350,344	6.4%	4,533,800	6.8%	3,976,480	6.5%
34	15,080	0.0%	14,680	0.0%	30,520	0.19
35	8,120	0.0%	31,484	0.0%	11,080	0.09
36	21,200	0.0%	13,884	0.0%	4,160	0.09
37	1,562,776	2.3%	2,033,148	3.0%	1,420,132	2.39
38	1,000	0.0%	720	0.0%	40	0.09
39	7,920	0.0%	8,760	0.0%	9,120	0.09
40	1,469,028	2.2%	1,433,880	2.2%	1,349,272	2.29
41	0	0.0%	2,920	0.0%	10,360	0.09
42	58,680	0.1%	59,280	0.1%	26,360	0.09
44	0	0.0%	0	0.0%	0	0.09
45	0	0.0%	0	0.0%	0	0.09
46	3,557,520	5.2%	3,334,920	5.0%	2,419,200	4.09
47	0	0.0%	0	0.0%	0	0.09
48	240,200	0.4%	238,640	0.4%	147,640	0.29
49	11,456,680	16.8%	12,011,136	18.0%	12,387,961	20.39
50	0	0.0%	0	0.0%	0	0.0%
TOTALS	68,258,074	100.0%	66,671,916	100.0%	61,000,159	100.09

 Table 1-13. Canadian Origin Tonnage 3-Year History from Waybill Samples (by STCC Code)



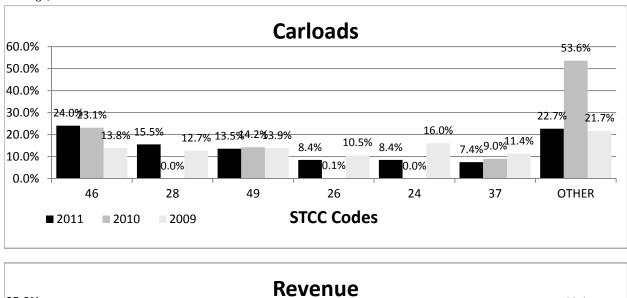
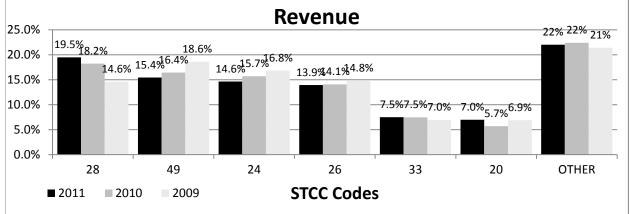
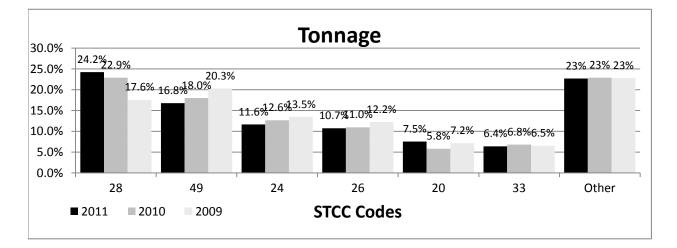


Figure 1-3. Canadian Origin Top Six Commodity Groups and All Others (3-Year History by Carloads, Revenue, and Tonnage)





Waybills of Mexican Origin

			20	11			
Birth STCC Waybills Estimates for Total Population							
2-Digit STCC	Sampled	Total Carloads	Percent of Population	Total Revenue	Percent of Population	Total Tonnage	Percent of Population
01	2	80	0.2%	941,120	0.5%	6,160	0.4%
10	0	0	0.0%	0	0.0%	0	0.0%
14	14	560	1.2%	3,665,320	1.9%	50,320	3.7%
20	81	3240	6.8%	16,965,360	8.9%	203,400	14.8%
22	0	0	0.0%	0	0.0%	0	0.0%
23	4	160	0.3%	303,960	0.2%	2,560	0.2%
24	0	0	0.0%	0	0.0%	0	0.0%
25	1	40	0.1%	22,360	0.0%	720	0.1%
26	0	0	0.0%	0	0.0%	0	0.0%
27	0	0	0.0%	0	0.0%	0	0.0%
28	58	2320	4.9%	22,486,240	11.8%	186,680	13.6%
29	24	960	2.0%	3,180,160	1.7%	51,360	3.7%
30	10	400	0.8%	828,160	0.4%	5,080	0.4%
32	89	3560	7.5%	11,720,360	6.1%	134,520	9.8%
33	29	1160	2.4%	11,603,240	6.1%	81,120	5.9%
34	71	2840	6.0%	6,903,440	3.6%	22,640	1.6%
35	110	4400	9.3%	12,578,520	6.6%	52,200	3.8%
36	353	14120	29.8%	56,986,680	29.9%	205,400	15.0%
37	249	9960	21.0%	29,450,120	15.4%	245,160	17.9%
39	0	0	0.0%	0	0.0%	0	0.0%
40	21	840	1.8%	4,317,120	2.3%	51,000	3.7%
41	0	0	0.0%	0	0.0%	0	0.0%
42	35	1400	3.0%	1,071,720	0.6%	5,720	0.4%
43	0	0	0.0%	0	0.0%	0	0.0%
46	17	680	1.4%	1,281,680	0.7%	7,440	0.5%
49	18	720	1.5%	6,332,720	3.3%	60,920	4.4%
TOTALS	1,186	47,440	100.0%	\$190,638,280	100.0%	1,372,400	100.0%

 Table 1-14. Mexican Origin 2011 Waybill Sample (Carloads, Revenue, and Tonnage by STCC Code)



	Carload Estimates for Total Population							
	201	1	201	10	2009			
2-Digit STCC	Total Carloads	Percent of Population	Total Carloads	Percent of Population	Total Carloads	Percent of Population		
01	80	0.2%	120	0.3%	160	0.8%		
10	0	0.0%	0	0.0%	-	0.0%		
14	560	1.2%	240	0.7%	440	2.1%		
20	3240	6.8%	1880	5.4%	1,520	7.4%		
22	0	0.0%	80	0.2%	-	0.0%		
23	160	0.3%	0	0.0%	-	0.0%		
24	0	0.0%	0	0.0%	-	0.0%		
25	40	0.1%	240	0.7%	80	0.4%		
26	0	0.0%	0	0.0%	120	0.6%		
27	0	0.0%	0	0.0%	-	0.0%		
28	2320	4.9%	1800	5.1%	2,560	12.5%		
29	960	2.0%	1280	3.7%	880	4.3%		
30	400	0.8%	120	0.3%	280	1.4%		
32	3560	7.5%	2880	8.2%	1,440	7.0%		
33	1160	2.4%	1440	4.1%	920	4.5%		
34	2840	6.0%	1520	4.3%	120	0.6%		
35	4400	9.3%	3200	9.1%	480	2.3%		
36	14120	29.8%	7440	21.3%	3,680	18.0%		
37	9960	21.0%	8440	24.1%	5,840	28.5%		
39	0	0.0%	80	0.2%	-	0.0%		
40	840	1.8%	536	1.5%	240	1.2%		
41	0	0.0%	80	0.2%	40	0.2%		
42	1400	3.0%	2600	7.4%	520	2.5%		
43	0	0.0%	0	0.0%	-	0.0%		
46	680	1.4%	160	0.5%	440	2.1%		
49	720	1.5%	840	2.4%	720	3.5%		
TOTALS	47,440	100.0%	34,976	100.0%	20,480	100.0%		

Table 1-15. Mexican Origin Carload 3-Year History from Waybill Samples (by STCC Code)



Revenue Estimates for Total Population								
	201	11	201	0	2009			
2-Digit STCC	Total Revenue	Percent of Population	Total Revenue	Percent of Population	Total Revenue	Percent of Population		
01	941,120	0.5%	657,360	0.5%	1,603,720	1.8%		
10	0	0.0%	0	0.0%	0	0.0%		
14	3,665,320	1.9%	1,659,720	1.1%	2,246,840	2.5%		
20	16,965,360	8.9%	10,770,080	7.5%	7,290,800	8.3%		
22	0	0.0%	286,960	0.2%	0	0.0%		
23	303,960	0.2%	0	0.0%	0	0.0%		
24	0	0.0%	0	0.0%	0	0.0%		
25	22,360	0.0%	692,160	0.5%	57,200	0.1%		
26	0	0.0%	0	0.0%	577,800	0.7%		
27	0	0.0%	0	0.0%	0	0.0%		
28	22,486,240	11.8%	15,354,560	10.6%	15,064,640	17.1%		
29	3,180,160	1.7%	4,170,360	0.0%	2,776,880	0.0%		
30	828,160	0.4%	427,640	0.3%	745,800	0.8%		
32	11,720,360	6.1%	8,055,560	5.6%	6,480,480	7.3%		
33	11,603,240	6.1%	11,247,200	7.8%	4,979,200	5.6%		
34	6,903,440	3.6%	3,153,800	2.2%	180,760	0.2%		
35	12,578,520	6.6%	20,574,760	14.2%	1,023,000	1.2%		
36	56,986,680	29.9%	32,558,120	22.5%	15,644,760	17.7%		
37	29,450,120	15.4%	24,416,600	16.9%	23,802,400	27.0%		
39	0	0.0%	164,160	0.1%	0	0.0%		
40	4,317,120	2.3%	3,209,404	2.2%	748,600	0.8%		
41	0	0.0%	258,040	0.2%	124,800	0.1%		
42	1,071,720	0.6%	969,760	0.7%	239,560	0.3%		
43	0	0.0%	0	0.0%	0	0.0%		
46	1,281,680	0.7%	224,640	0.2%	717,720	0.8%		
49	6,332,720	3.3%	5,623,080	3.9%	3,877,480	4.4%		
TOTALS	\$190,638,280	100.0%	\$ 144,473,964	97.1%	\$ 88,182,440	100.0%		

Table 1-16. Mexican Origin Revenue 3-Year History from Waybill Samples (by STCC Code)



	Revenue Estimates for Total Population							
	201	1	201	0	2009			
2-Digit STCC	Total Revenue	Percent of Population	Total Revenue	Percent of Population	Total Revenue	Percent of Population		
1	6,160	0.4%	9,240	0.8%	12,320	1.5%		
10	0	0.0%	0	0.0%	0	0.0%		
14	50,320	3.7%	18,320	1.6%	38,000	4.6%		
20	203,400	14.8%	118,040	10.6%	91,840	11.0%		
22	0	0.0%	1,280	0.1%	0	0.0%		
23	2,560	0.2%	0	0.0%	0	0.0%		
24	0	0.0%	0	0.0%	0	0.0%		
25	720	0.1%	2,240	0.2%	360	0.0%		
26	0	0.0%	0	0.0%	7,800	0.9%		
27	0	0.0%	0	0.0%	0	0.0%		
28	186,680	13.6%	152,360	13.7%	182,960	21.9%		
29	51,360	3.7%	58,760	5.3%	66,080	7.9%		
30	5,080	0.4%	1,840	0.2%	3,760	0.5%		
32	134,520	9.8%	99,800	9.0%	79,280	9.5%		
33	81,120	5.9%	116,560	10.5%	68,000	8.2%		
34	22,640	1.6%	13,240	1.2%	1,320	0.2%		
35	52,200	3.8%	58,200	5.2%	5,480	0.7%		
36	205,400	15.0%	124,960	11.2%	65,920	7.9%		
37	245,160	17.9%	216,480	19.5%	127,400	15.3%		
39	0	0.0%	1,560	0.1%	0	0.0%		
40	51,000	3.7%	37,324	3.4%	9,840	1.2%		
41	0	0.0%	1,400	0.1%	800	0.1%		
42	5,720	0.4%	11,000	1.0%	2,080	0.2%		
43	0	0.0%	0	0.0%	0	0.0%		
46	7,440	0.5%	3,520	0.3%	9,040	1.1%		
49	60,920	4.4%	65,120	5.9%	61,280	7.4%		
TOTALS	1,372,400	100.0%	1,111,244	100.0%	833,560	100.0%		

Table 1-17. Mexican Origin Tonnage 3-Year History from Waybill Samples (by STCC Code)



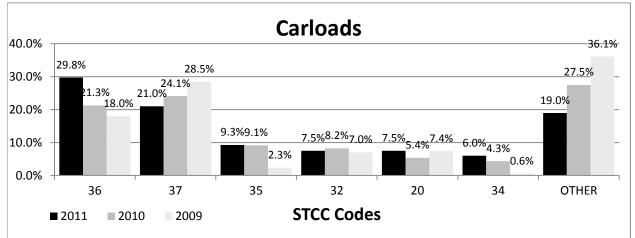
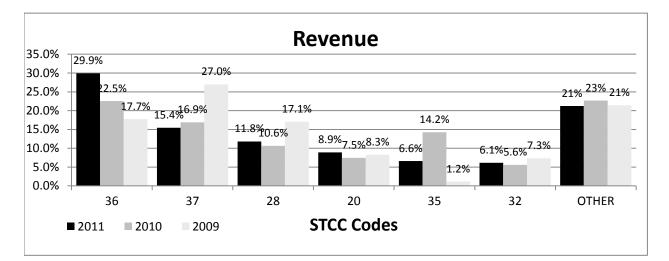
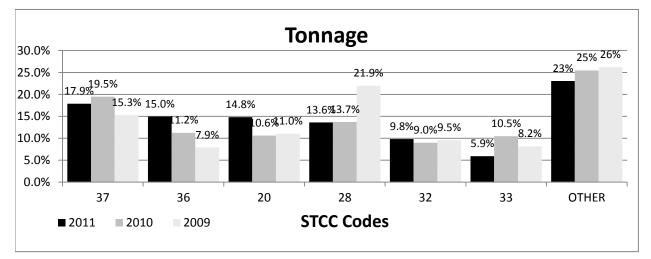


Figure 1-4. Mexican Origin Top Six Commodity Groups and All Others (3-Year History by Carloads, Revenue, and Tonnage)







SECTION 2 ERROR ANALYSIS AND CORRECTIVE ACTION

During final editing stage, all data fields of the waybill are evaluated. In the case of missing or illogical data one of 71 error flags may be placed at the end of the waybill record to alert the data user to data exceptions. In addition, any data fields with a value beyond the normal range seen in the industry (e.g., cars loaded with excessively heavy weights or waybills with excessively high revenues per car), or those depicting out-of-the-ordinary movements (e.g., the movements of COFC containers in non-intermodal units), will also be flagged. These error flags are used to mainly identify missing data and to alert the person costing the waybill to abnormalities not usually taken into account by default values in Rail Form A or UCRS costing.

Table 2-2 lists Proxy Equipment Types for the 2011 Carload Waybill Sample

Listed below are the types of errors found in the 2011 data. In each case, these "errors" are concerned with equipment registration in the Umler file.

Error Code(s)	Explanation and Corrective Action to be Taken.
08 / 13	These errors are due to the fact that not all intermodal equipment (error code 13) and not all rail cars (error code 08) are listed in Umler.
	In order to provide more complete data, Railinc has flagged privately owned intermodal units since 1994 thus accounting for the large increase in intermodal error. While there has been an increase in reporting of private intermodal units, many of these units are still not reported in Umler.
	As the gross ton-mile is a dominant factor in rail costing, the type (and weight) of the car should be known. These equipment identification "errors" accounted for 100.0% of all primary waybill errors.
	Using the loading patterns exhibited in the 2005 data, the Surface Transportation Board has allowed Railinc/ALK processing team to use proxy container or trailer types when the reported unit type is unknown or not registered in Umler.



Code	Message
01	WAYBILL ID IS INVALID
	The waybill ID must be '1' if MRI, and 'blank' if Hardcopy. During each edit, the AAR/Railinc will calculate the proper waybill ID, based on the sampled waybill's stratum number. If the stratum number is 1, 2, 3, 4 or 5, the waybill is MRI and the ID should be '1'. If the stratum number is 6, 7 or 8, the waybill is hardcopy and the ID should be 'blank'. (See item 28)
	Note: The Waybill ID, wherever referenced, applies only to the record format of the 'raw' sampled waybill, and not to that of the final master file waybill.
02	INVALID WAYBILL NUMBER
	The waybill number must be numeric.
03	INVALID WAYBILL DATE
	The waybill date must fall before December 31, 1999. The waybill was not processed for the current waybill year if the date was out of bounds.
04	INVALID ACCOUNTING PERIOD
	The accounting period date must be numeric. The month must be greater than '0' and less than '17'.
	Note: Accounting period months 13, 14, 15 and 16 are valid if the road submits quarterly (13 = First Quarter, 14 = Second Quarter, etc.).
05	INVALID CARLOAD FIELD
	The carload field must be numeric and greater than zero.
06	INVALID CAR INITIAL
	The car initial cannot be blank or numeric.
07	INVALID CAR NUMBER
	The car number must be numeric.
08	Umler RECORD NOT FOUND
	The car initial and number combination was not found in the Umler File.
09	INVALID TOFC/COFC SERVICE CODE
	The TOFC/COFC Service Code (STB Alternate Code) specified is not a valid code.



Code	Message
10	INVALID TOFC/COFC LOAD COUNT
	If a TOFC/COFC move is indicated, the number of TOFC/COFC units (load count) must be numeric, and either (1) less than the sum of waybill carloads multiplied by three, or (2) identified as a valid stack train movement.
11	INVALID INTERMODAL CAR INITIAL
	If a TOFC/COFC move is indicated, the intermodal car initial cannot be blank or numeric.
12	INVALID INTERMODAL CAR NUMBER
	If a TOFC/COFC move is indicated, the intermodal car number must be numeric.
13	NO TOFC/COFC Umler RECORD FOUND
	The TOFC/COFC unit initial and number combination could not be found in the Umler File.
14	Umler EQUIPMENT TYPE NOT P, Q OR S
	The car initial and number combination is not assigned to an intermodal flat car. If the car carrying a trailer or container is not a flat car of any type, flag 55 is placed in the error field.
15	INVALID STCC NUMBER
	The STCC number could not be found in the STCC Master file.
16	BILLED WEIGHT STCC
	The billed weight ton equivalent, divided by the number of waybill carloads, cannot be less than or greater than the range specified in the table look-up (by two-digit STCC). The range represents positive values plus and minus 4 standard deviations from the mean.
17	INVALID ACTUAL WEIGHT
	If the actual weight field is not blank, it must be numeric.
18	INVALID FREIGHT REVENUE
	The freight revenue must be numeric. If the freight revenue amount is zero, the transit code must be either '1' or '9'. The freight revenue amount, divided by the number of waybill carloads, cannot be less than 1 or greater than the table look-up value (by two-digit STCC). The range represents positive values plus and minus 4 standard deviations from the mean.



Code	Message
19	INVALID TRANSIT CHARGE
	If the transit charge field is not blank, it must be numeric.
20	INVALID MISC CHARGE
	If the miscellaneous charge field is not blank, it must be numeric.
21	INVALID TRANSIT CODE
	The transit code must be either '0', '1' or '9'.
22	INVALID INTERMODAL CODE
	The intermodal code must be either '1', '2' or '9'.
23	INVALID TYPE-MOVE CODE
	The type-move code must be either '0', '1', '2', '3' or '9'.
24	INVALID TYPE-MOVE-BY-WATER
	The type-move-by-water code must be either '0', '1', '2', '3', '4' or '5'.
25	INVALID TRUCK-FOR-RAIL CODE
	The truck-for-rail code must be either '0', '1' or '9'.
27	INVALID REBILL CODE (MRI and Manual)
	The rebill code must be either '0', '1', '2' or '3'.



Code	Message
28	INVALID STRATUM ID
	If the waybill was submitted by MRI means (i.e., the waybill ID is 1), the Stratum ID will be calculated based on the number of carloads on the waybill. If the MRI waybill has:
	 1-2 carloads, the stratum ID is 1. 3-15 carloads, the stratum ID is 2. 16-60 carloads, the stratum ID is 3. 61-100 carloads, the stratum ID is 4. 101-9999 carloads, the stratum ID is 5.
	If the Hardcopy waybill (i.e. the waybill ID is blank) has:
	 1-5 carloads, the stratum ID is 6. 6-25 carloads, the stratum ID is 7. 26-9999 carloads, the stratum ID is 8.
	These calculations are made each time the sample is edited. Please note that the 'Waybill ID' is only applicable to the record format for the 'raw' sampled waybill.
29	INVALID SUBSAMPLE ID (MRI only)
	The subsample ID must be either '1', '2', '3' or '4'. At this stage in processing this field is blank for Hardcopy waybills. During final processing, ALK will calculate subsample codes for Hardcopy waybills.
31	INVALID REPORTING 260 NUMBER
	The reporting 260 number was not found in the Railroad Register file.
32	ORIGIN FSAC NOT VALID
	The Origin FSAC and 260 number combination could not be found in the CSM file.
33	INVALID ORIGIN 260 NUMBER
	The Rule 260 number for the origin railroad could not be found in the Railroad Register file.
34	1ST RULE 260 ABBREV IS INVALID
	The Rule 260 junction abbreviation could not be found in the Reload Location file.
35	1ST 260 NUMBER IS INVALID
	The Rule 260 number for the 1st bridge railroad could not be found in the Railroad Register file.



Code	Message
36	2ND RULE 260 ABBREV IS INVALID
	The Rule 260 junction abbreviation could not be found in the Reload Location file.
37	2ND 260 NUMBER IS INVALID
	The Rule 260 number for the 2nd bridge railroad could not be found in the Railroad Register file.
38	3RD RULE 260 ABBREV IS INVALID
	The Rule 260 junction abbreviation could not be found in the Reload Location file.
39	3RD 260 NUMBER IS INVALID
	The Rule 260 number for the 3rd bridge railroad could not be found in the Railroad Register file.
40	4TH RULE 260 ABBREV IS INVALID
	The Rule 260 junction abbreviation could not be found in the Reload Location file.
41	4TH 260 NUMBER IS INVALID
	The Rule 260 number for the 4th bridge railroad could not be found in the Railroad Register file.
42	5TH RULE 260 ABBREV IS INVALID
	The Rule 260 junction abbreviation could not be found in the Reload Location file.
43	5TH 260 NUMBER IS INVALID
	The Rule 260 number for the 5th bridge railroad could not be found in the Railroad Register file.
44	6TH RULE 260 ABBREV IS INVALID
	The Rule 260 junction abbreviation could not be found in the Reload Location file.
45	6TH 260 NUMBER IS INVALID
	The Rule 260 number for the 6th bridge railroad could not be found in the Railroad Register file.
46	7TH RULE 260 ABBREV IS INVALID
	The Rule 260 junction abbreviation could not be found in the Reload Location file.



Code	Message
47	7TH 260 NUMBER IS INVALID
	The Rule 260 number for the 7th bridge railroad could not be found in the Railroad Register file.
48	8TH RULE 260 ABBREV IS INVALID
	The Rule 260 junction abbreviation could not be found in the Reload Location file.
49	8TH 260 NUMBER IS INVALID
	The Rule 260 number for the 8th bridge railroad could not be found in the Railroad Register file.
50	9TH RULE 260 ABBREV IS INVALID
	The Rule 260 junction abbreviation could not be found in the Reload Location file.
51	INVALID TERMINATION 260 NUMBER
	The Rule 260 number for the termination railroad could not be found in the Railroad Register file.
52	TERM FSAC NOT VALID
	The termination FSAC and Rule 260 railroad number combination could not be found in the CSM file.
53	INVALID INTER-INTRA STATE CODE
	If the origin state, destination state, and all states in the routing information are the same, the code must be '2'. If the states are different, the code must be '1'. This is calculated each time the waybill sample is edited.
54	REVENUE AMOUNT IS ZERO
	If the revenue amount is zero, the transit code must be '1' or '9'.
55	TC Umler REC IS NOT A FLAT CAR
	The car carrying the TOFC/COFC unit is not a flat car of any type (i.e., Q, P, S or F). (Refer to error flag 14)
56	REVENUE PER TONMILE
	The revenue per ton mile is not in the range established for the 2-digit STCC.



Code	Message
57	BILLED WEIGHT CAPACITY
	Billed weight is greater than load limit.
58	TRANSBORDER
	Transborder code must be '0', '1', or '2'.
59	CONTRACT
	Contract code must be '0' or '1'.
60–63	NOT USED
64	INVALID NO OF WAYBILLS
	The number of waybills field must be numeric.
65	INVALID REPORTING FREQUENCY
	The reporting frequency must be either '1' or '2'.
66	INVALID SERIAL NUMBER
	The serial number must be numeric.
67	SAMPLE DENSITY CHECK
	The population count for each stratum is included in the JCL for each waybill sample edit. The AAR/Railinc checks the validity of the sample by comparing the expected sample density with the actual density.
	Note: This is not an error flag. If there is a discrepancy between the expected and actual sample densities, an error message is printed on the edit program output.
68	SAMPLE SIZE CHECK
	The reported sample size for each stratum is included in the JCL for each waybill sample edit. The AAR/Railinc checks the validity of the sample by comparing the expected sample size with the actual sample size.
	Note: This is not an error flag. If there is a discrepancy between the expected and actual sample sizes, an error message is printed on the edit program output.
69	FIRST RULE INTERCHANGE IS MISSING
	Although an interline shipment is indicated, no first junction information has been provided.



Code	Message
70	SECOND RULE INTERCHANGE IS MISSING
	Although an interline shipment is indicated, no second junction information has been provided.
71	THIRD RULE INTERCHANGE IS MISSING
	Although an interline shipment is indicated, no third junction information has been provided.



2011 Reporting Railroads

Apache Railway (APA-011) Arkansas and Missouri Railroad (AM-906) Arkansas, Louisiana & Mississippi (ALM-016) Bay Line (BAYL-088) Buffalo & Pittsburgh Railroad (BPRR-154) **BNSF** Railway Company (BNSF-777) Birmingham Southern (BS-065) C P Rail System (CPRS-105) Cedar Rapids & Iowa City Railway (CIC-111) Chattahoochee Industrial Railroad (CIRR-222) Chicago South Shore & South Bend (CSS-168) Columbia & Cowlitz Railway (CLC-163) Columbus & Greenville Railway (CAGY-177) CSX Transportation Corp. (CSXT-712) Dakota, Minnesota & Eastern Railroad (DME-912) D&I Railroad Company (DAIR-211) DeQueen & Eastern (DQE-200) Elgin, Joliet & Eastern Railroad (EJE-238) Escanaba & Lake Superior (ELS-241) Florida East Coast Railway (FEC-263) Georgia Central Railway (GC-395) Illinois Midland Railroad (IMRR-361) Indiana Rail Road Company (INRD-780) Iowa Interstate Railroad (IAIS-316) Iowa Chicago and Eastern Railroad (ICE-342) Kansas City Southern Lines (KCS-400) Lake Superior & Ishpeming Railroad (LSI-425) Lake State Railway (LSRC-408) Louisville & Indiana Railroad (LIRC-434) M & B Railroad (MNBR-480) Maryland Midland Railway (MMID-495) Mississippi Export Railroad (MSE-506)

Montana Rail Link (MRL-871) Montreal, Maine and Atlantic (MMA-334) New England Central (NECR-496) New York & Atlantic (NYA-501) New York, Susquehanna & Western (NYSW-546) Norfolk Southern Railway System (NS-555) Paducah & Louisville Railway, Inc. (PAL-907) Providence & Worcester Railroad (PW-631) Rochester & Southern (RSR-941) Rockdale, Sandow & Southern (RSS-675) Sand Springs Railway (SS-707) ST. Marys Railroad (SM-682) ST Rail System (ST-746) Toledo, Peoria & Western (TPW-769) Transkentucky Transportation (TTIS-773) Trona Railway (TRC-779) Twin Cities & Western Railroad (TCWR-768) Union Pacific System (UP-802) Vermont Railway (VTR-817) Wheeling & Lake Erie (WE-856) Wisconsin & Southern (WSOR-879)



Proxy Equipment Types for the 2011 Carload Waybill Sample

The proxy equipment type codes type codes are used to fill in waybill records with missing car type values. The car type fields are AAR Equipment Type Codes (columns 298-301 in 432-byte file; 286-289 in 900-byte file) and Mechanical Designation (columns 302-305 in the 432-byte file; 290-293 in 900byte file).

The proxy equipment type code for a 5-digit STCC code is the most popular car type for that STCC code in the current year waybill sample. If all waybills for that STCC are missing the car types in that year, the one from previous year's sample is chosen. If the STCC does not occur in the previous year's sample, the most popular equipment type code for the closest STCC code is selected.

Table 2-2. Proxy Eq	uipment Types—201				
0113110C113L0	2037315R660RP	2421446P435FC	2871236C113LO	3352910F126FMS	4904210T389T
0113210C113LO	2037361R660RP	2429110P435FC	2899113B314XM	3423927P435FC	4904350P435FC
0113215C113LO	2041110C614LO	2432158A403XP	2899885T106T	3429912P435FC	4904540P435FC
0113230C113LO	2041210C113LO	2439120F483FBC	2899980C713LO	3519952A603XP	4904587P435FC
0113310C113LO	2041953C114LO	2499110A606XP	2911791T106T	3534155P435FC	4905419T389T
0113655C114LO	2041983A302XP	2499238F483FBC	2952190P435FC	3633130A603XP	4905421T389T
0113710C113LO	2042175C114LO	2499610A606XP	2991314H351HT	3711120V411FA	4905709P435FC
0113930C114LO	2042179C113LO	2499615A403XP	2991315C113LO	3711215V971FA	4905716P435FC
0114110B314XM	2044310C313LO	2519990P435FC	2991425H350HT	3714720P435FC	4905752T389T
0114410C113LO	2046115T104T	2611135A302XP	3011110P435FC	3714920P435FC	4910185P435FC
0115110P435FC	2061930C113LO	2611137A432XL	3011115P435FC	3714995P435FC	4910242T389T
0115925P435FC	2062110C314LO	2621115A405XP	3021110P435FC	3729940F126FMS	4910280P435FC
0115970A302XP	2071110P435FC	2621216A405XP	3071145P435FC	3741110D113D	4910432P435FC
0115991P435FC	2082110R600RB	2621345A405XP	3071643P435FC	3742210R660RP	4912271P435FC
0119510R470RPL	2084120P435FC	2621912P435FC	3241110C112LO	3742213C214LO	4914205T105T
0134190C113LO	2085945C114LO	2631117A302XP	3241115C112LO	3742214C113LO	4917473T106T
0139990P435FC	2087150P435FC	2647110P435FC	3274110C113LO	3742217C214LO	4918689C113LO
1011310K180HMA	2092110T107T	2649990P435FC	3295231C113LO	3742239C214LO	4925202T375T
1011320K280HMA	2092314C114LO	2651157P435FC	3295232C113LO	3742263C214LO	4925212T106T
1121210J311GT	2093939C114LO	2731190P435FC	3295234C614LO	3742293T105T	4929119E534GBS
1121290J311GT	2099515P435FC	2741120P435FC	3295950C112LO	3742294H350HT	4930040T054T
1421930H350HT	2099520P435FC	2812190P435FC	3295956T104T	3742297H351HT	4930207P435FC
1421965K340HTS	2099991P435FC	2812358C112LO	3295960C113LO	3742298A806XP	4930216P435FC
1421990H340HM	2279940P435FC	2812518T104T	3311115E530GBS	3742299M110MWB	4930228T055T
1441190H340HM	2399989P435FC	2812534C113LO	3311116E530GBS	3914160P435FC	4931320T097T
1441230K380HMA	2399990P435FC	2812552C113LO	3312120E530GBS	4011208C112LO	4935225P435FC
1441290K344HTS	2411110F241FB	2812567C113LO	3312135E241GBSR	4021125E530GBS	4935230T104T
1441310C112LO	2411115F241FB	2812632T104T	3312140F411FMS	4022174P435FC	4935240T104T
1471110C612LO	2411165F472FL	2818170C113LO	3312150E531GBS	4024115A302XP	4935254P435FC
1471411K304HKS	2411210M190MWM	2818668T107T	3312253F443FB	4024150B314XM	4935601P435FC
1471510C113LO	2411410F241FB	2818671C414LO	3312265E231GBS	4029154E500GTS	4935640T107T
1491110C113LO	2411411F241FB	2818990T105T	3312332E241GBSR	4029173S101FC	4936015P435FC
1491415C113LO	2411515K340HTS	2819155C113LO	3312420E735GBS	4111190P435FC	4936344P435FC
1491820P435FC	2411570E500GTS	2821139C214LO	3312445E530GBS	4211299A806XP	4936540P435FC
2012910R470RPL	2411580E500GTS	2821140C214LO	3312468E730GBS	4221125P435FC	4936556P435FC
2012911P435FC	2411701E500GTS	2821144C214LO	3312528F443FB	4221130P435FC	4941104T105T
2016110R470RPL	2411923E507GTS	2821156C214LO	3312627E735GBS	4611110P435FC	4950130P435FC
2023325R410RBL	2421170F483FBC	2821163C214LO	3312653E530GBS	4621110P435FC	4950150P435FC
2033110P435FC	2421184F483FBC	2841915P435FC	3321120F126FMS	4711110P435FC	4960133P435FC
2033615B314XM	2421190F483FBC	2841990P435FC	3333115B314XM	4875648C113LO	4966110C114LO
2034220P435FC	2421195F483FBC	2871235C113LO	3333140A636XL	4903520P435FC	4966325H340HM





SECTION 3 DATA EXCEPTIONS

Overall, there were no major deviations in waybill data quality from specifications given by the Surface Transportation Board. The following tables detail all known data exceptions and sampling deviations in the 2011 Carload Waybill Sample. Efforts to correct these problems have already been made

As of December 31, 2005, all electronic waybill submitters whom Railinc was providing pre edit corrections have addressed their data quality. It is important to note that the high level of cooperation between the railroads and Railinc has resulted in the 2011 Waybill Sample being free of all but equipment registration related errors.

Railinc Waybill Correction Process

Due to the railroads ability to correct errors (or make program modifications), Railinc no longer makes these corrections for the submitting carriers. Other errors are individually validated, and all errors are thoroughly documented and returned to the carrier for correction and/or verification. The entire corrected file is then returned to Railinc for re-processing. If no errors are found the file is clean and the 432 byte file can be created. If errors are still in the file they are sent back to the carrier for correcting. Again the carrier will send back the entire file.



Railroad-Wide Corrections

- 1. Valid, Umler-registered intermodal flat car initials and numbers are used to replace 'dummy' flat car initials and numbers on intermodal shipment waybills.
- 2. Specific rail-owned, Umler-registered trailers and containers unit initials and numbers are used to replace 'dummy' TOFC/COFC unit initials and numbers on intermodal shipment waybills.
- 3. TOFC Plan code 'X' is placed on any intermodal shipment waybill whose TOFC Plan code is a blank or zero.
- 4. Junction abbreviation spellings are adjusted to comply with Accounting Rule 260 abbreviations.
- 5. Freight Station Accounting Codes (FSAC) are validated for accuracy against Railinc Business Services Division master files and the Waybill Section's database.
- 6. Standard Transportation Commodity Codes (STCC) are identified and adjusted to comply with Industry Reference Files.
- 7. Waybills which list very high or low billed weights are individually verified (e.g., heavy load capacity cars, or intermodal shipments with weights below one ton); if the weight is valid for the waybill, the billed weight error flag is removed after the final edit procedure.
- 8. Waybills which list high freight revenues are verified individually (e.g., trans-continental movements of hazardous materials); if the revenue is valid for the waybill, the revenue error flag is removed after the final edit procedure.
- 9. Intermodal waybills which were processed after October 1, 2010 used the dummy car initial number 'AARX 999999'



Contract Rate Flag

Since the implementation of the Staggers Act in 1980, partial rail deregulation has allowed railroads and shippers to enter into contracts. Revenue-related information regarding these contracts is considered highly sensitive, and is often subject to confidentiality clauses within the contracts. As a result, it's apparent that, despite increases in the number of contracts (which in actuality reduced railroad revenues), data from the Waybill Sample indicated that the opposite had occurred. This was due to the reporting of 'normal' tariff rates instead of the lower contract rates in the Waybill Sample.

Recognizing this deficiency and the confidentiality concern put forth by a major Class I railroad, the ICC in 1986 instituted a pilot program whereby that road could report calculated or factored revenues in place of actual contract revenues. Although the railroad could report a tariff value in place of the contract rate, accurate estimation of the actual contract rate would still be required, as the relationship between the reported tariff rate and actual contract rate (at the three-digit STCC level) must be made available to the Surface Transportation Board for use in internal analysis.

These calculated revenues are constructed at the three-digit STCC level and are indicated by the use of one of the following numeric values in the Contract Rate Flag field of the sampled waybill record:

- (0) = Not specifically a contract rate.
- (1) = The freight revenue is a calculated figure which has been derived either from existing tariffs or from appropriate values if no tariff is in place (at the 3-digit STCC level).

TTX Train Assignments

The TTX Company assigns Car Initials and Equipment Type Code by the Car Number and, based upon need, frequently and repeatedly reassigns series of Car Numbers to different initials and equipment types. Due to the confusion that could be caused by this method, Railinc's Umler database maintains only the most recent car initial/number/type assignments for TTX equipment. While the initial car initial/number assignment usually referred to intermodal flatcars, subsequent assignment may be related to flatcars.

This impacted upon the Waybill Sample during Railinc's final edit procedures as the Umler file locates the flat car by comparing the car number with its assigned car initial and equpiment type. The car initial and car type code currently assigned to the particular car number are written onto the edited waybill record, and error flag '14' is appended to the record if the equipment type code is no longer 'P', 'Q' or 'S'. However, at the time of the waybill movement, the car number was most likely assigned to a different car initial, and equipment type code 'P', 'Q' or 'S'.

To prevent this situation from resulting in a large number of waybill errors (Error Code 14 - INTERMODAL MOVEMENT NOT ON A FLATCAR), the standard dummy intermodal flatcar initial/number combination AARX 999999 (effective October 1, 2010) was inserted in instances of traditional TOFC/COFC movements.



SECTION 4 2011 WAYBILL RECORD LAYOUTS AND WAYBILL REFERENCES

The following documentation is included in this section:

I. 2011 SURFACE TRANSPORTATION BOARD CARLOAD WAYBILL SAMPLE

- A. 900-byte STB Waybill File Record Layout
- B. 900-byte STB Waybill Data Element Descriptions

II. DEPARTMENT OF COMMERCE

- A. Business Economic Area (BEA) Codes (Revised 2006)
- B. Business Economic Area (BEA) Codes by County Listing
- III. 2011 SURFACE TRANSPORTATION BOARD PUBLIC USE WAYBILL
 - A. 247-byte Record Layout
 - B. 247-byte Data Element Descriptions
- IV. WAYBILL REFERENCES
 - A. STCC[©] Headers
 - B. Surface Transportation Board Car Type Code
 - C. Umler[©] Field Descriptions
 - D. AAR Equipment Type Code (Umler[©])
 - E. US Census Regions
 - F. CS54 Group Codes



900-Byte STB Waybill File Record Layout

Field	Data Description	Number of Positions	Form	Columns	
1	Unique Serial Number	Ν	1–6		
2	Waybill Number	6	N 7–12		
3	Waybill Date (mmddccyy)	8	N 13–20		
4	Accounting Period (mmccyy)	6	Ν	21–26	
5	Number of Carloads	4	Ν	27-30	
6	Car Initial	4	Α	31–34	
7	Car Number	6	Ν	35–40	
8	Intermodal TOFC/COFC Service Code	3	A/N	41–43	
9	Number of TOFC/COFCs	4	Ν	44–47	
10	TOFC/COFC Initial	4	Α	48–51	
11	TOFC/COFC Number	6	Ν	52-57	
12	Commodity Code (STCC)	7	Ν	58–64	
13	Billed Weight	9	Ν	65–73	
14	Actual Weight	9	Ν	74–82	
15	Freight Revenue	9	Ν	83–91	
16	Transit Charges	9	Ν	92-100	
17	Miscellaneous Charges	9	Ν	101-109	
18	Inter/Intra State Code	1	Ν	110	
19	Transit Code	1	Ν	111	
20	All Rail/Intermodal Code	1	Ν	112	
21	Type Move (import/export)	1	Ν	113	
22	Type Move Via Water	1	Ν	114	
23	Substituted Truck for Rail	1	Ν	115	
24	Shortline Miles	4	Ν	116–119	
25	Rebill Code	1	Ν	120	
26	Stratum Identification	1	Ν	121	
27	Subsample Code	1	Ν	122	
28	Intermodal Equipment Flag	1	Ν	123	
29	Calculated Rate Flag	1	Ν	124	
30	Waybill Identifier (MRI only)	25	A/N	125–149	
31	Reporting Railroad	3	Ν	150-152	
32	Origin FSAC	5	Ν	153–157	
33	Origin Railroad	3	Ν	158–160	
34	Interchange #1 Rule 260	5	Α	161–165	
35	First Bridge RR	3	Ν	166–168	
36	Interchange #2 Rule 260	5	Α	169–173	
37	Second Bridge RR	3	Ν	174–176	
38	Interchange #3 Rule 260	5	A 177–181		
39	Third Bridge RR	3	Ν	182–184	
40	Interchange #4 Rule 260	5	А	185–189	
41	Fourth Bridge RR	3	Ν	190–192	
42	Interchange #5 Rule 260	5	А	193–197	
43	Fifth Bridge RR	3	N	198–200	
44	Interchange #6 Rule 260	5	Α	201-205	

Table 4-1. 900-Byte STB Waybill File Record Layout



Field	Data Description	Number of Positions	Form	Columns	
45	Sixth Bridge RR	Ν	206–208		
46	Interchange #7 Rule 260	5	A 209–213		
51	Termination Railroad	3	Ν	214–216	
52	Termination FSAC	5	Ν	217-221	
53	Population Count	8	Ν	222–229	
54	Stratum Count	6	Ν	230–235	
55	Reporting Period Length	1	Ν	236	
56	Car Owner's Mark	4	Α	237-240	
57	Car Lessee's Mark	4	Α	241-244	
58	Car Capacity	5	Ν	245-249	
59	Nominal Car Capacity - Expired	3	Ν	250-252	
60	Tare Weight of Car	4	Ν	253–256	
61	Outside Length	5	Ν	257–261	
62	Outside Width	4	N	262-265	
63	Outside Height	4	N	266–269	
64	Extreme Outside Height	4	Ν	270-273	
65	Type of Wheel Bearings and Brakes	1	Α	274	
66	Number of Axles	1	A/N	275	
67	Draft Gear	2	N	276–277	
68	Number of Articulated Units	1	N	278	
69	Pool Code Number	7	N	279–285	
70	AAR Equipment Type	4	A/N	286–289	
71	Mechanical Designation Code	4	Α	290–293	
72	Licensing State (TOFC)	2	Α	294–295	
73	Maximum Weight on Rail	3	Ν	296–298	
74	Origin SPLC	6	Ν	299–304	
75	Destination SPLC	6	Ν	305-310	
76	STCC w/o Hazardous (49) Codes	7	Ν	311–317	
77	Origin Railroad Alpha	4	Α	318-321	
78	First Interchange RR Alpha	4	Α	322-325	
79	Second Interchange RR Alpha	4	Α	326-329	
80	Third Interchange RR Alpha	4	Α	330–333	
81	Fourth Interchange RR Alpha	4	Α	334–337	
82	Fifth Interchange RR Alpha	4	Α	338–341	
83	Sixth Interchange RR Alpha	4	Α	342-345	
86	Termination Railroad Alpha	4	А	346–349	
87	Junction Frequency	1	N	350	
88	Theoretical Expansion Factor	3	N 351–353		
89	Routing Error Flag	1	A 354		
90	STB Car Type			355–356	
92	AAR/RAILINC Error Codes	6	N 357–362		
93	Car Ownership Category	1			
94	AAR Trailer/Container Equipment Type Code	4	A/N	364–367	
95	Deregulation Date (ccyymmdd)	8	N	368–375	
96	Deregulation Flag	1	A	376	
97	Service Type	1	N	377	
98	Expanded Carloads	6	N	378–383	



Field	Data Description	Number of Positions	Form	Columns
99	Billed Weight in Tons	7	N	384–390
100	Expanded Tons	8	Ν	391–398
101	Expanded Trailer/Container Count	6	Ν	399–404
102	Expanded Total Revenue	10	Ν	405–414
103	Origin Railroad Split Revenue	10	Ν	415–424
104	First Interchange RR Split Revenue	10	Ν	425–434
105	Second Interchange RR Split Revenue	10	Ν	435–444
106	Third Interchange RR Split Revenue	10	Ν	445–454
107	Fourth Interchange RR Split Revenue	10	Ν	455–464
108	Fifth Interchange RR Split Revenue	10	Ν	465–474
109	Sixth Interchange RR Split Revenue	10	Ν	475–484
112	Termination Railroad Split Revenue	10	Ν	485–494
113	First Railroad Distance	5	Ν	495–499
114	Second Railroad Distance	5	Ν	500-504
115	Third Railroad Distance	5	Ν	505-509
116	Fourth Railroad Distance	5	Ν	510-514
117	Fifth Railroad Distance	5	Ν	515-519
118	Sixth Railroad Distance	5	N	520-524
119	Seventh Railroad Distance	5	N	525-529
122	Termination Railroad Distance	5	N	530-534
123	Total Distance	5	N	535-539
124	Origin State Alpha	2	Α	540-541
125	First Junction State Alpha	2	Α	542-543
126	Second Junction State Alpha	2	Α	544–545
127	Third Junction State Alpha	2	Α	546–547
128	Fourth Junction State Alpha	2	Α	548–549
129	Fifth Junction State Alpha	2	Α	550-551
130	Sixth Junction State Alpha	2	Α	552-553
131	Seventh Junction State Alpha	2	Α	554–555
134	Termination State Alpha	2	Α	556–557
135	Origin BEA Area	3	N	558-560
136	Termination BEA Area	3	N	561-563
137	Origin FIPS Code	5	N	564–568
138	Termination FIPS Code	5	N	569–573
139	Origin Freight Area	2	N	574–575
140	Termination Freight Area	2	N	576–577
141	Origin Freight Territory	1	N	578
142	Termination Freight Territory	1	N	579
143	Origin SMSA	4	N	580-583
144	Termination SMSA	4	N	584–587
145	Origin NET3 Number	5	N	588–592
146	First Junction NET3 Number	5	N	593-597
147	Second Junction NET3 Number	5	N	598-602
148	Third Junction NET3 Number	5	N	603-607
149	Fourth Junction NET3 Number	5	N	608-612
150	Fifth Junction NET3 Number	5	N	613–617
150	Sixth Junction NET3 Number	5	N	618–622



Field	Data Description	Number of Positions	Form	Columns
152	Seventh Junction NET3 Number	5	Ν	623–627
155	Termination NET3 Number	5	Ν	628–632
156	State Through Indicators (1 = State Used in Waybill Routing)	52	Ν	633–684
	Alabama	1	Ν	633
	Arizona	1	Ν	634
	Arkansas	1	Ν	635
	California	1	N	636
	Colorado	1	N	637
	Connecticut	1	N	638
	Delaware	1	N	639
	District of Columbia	1	N	640
	Florida	1	N	641
	Georgia	1	N	642
	Idaho	1	N	643
	Illinois	1	N	644
	Indiana	1	N	645
	Iowa	1	N	646
	Kansas	1	N	647
	Kentucky	1	N	648
	Louisiana	1	N	649
	Maine	1	N	650
	Maryland	1	N	651
	Massachusetts	1	N	652
	Michigan	1	N	653
	Minnesota	1	N	654
	Mississippi	1	N	655
	Missouri	1	N	656
	Montana		N	657
		1	-	
	Nebraska		N	658
	Nevada	1	N	659
	New Hampshire	1	N	660
	New Jersey	1	N	661
	New Mexico	1	N	662
	New York	1	N	663
	North Carolina	1	N	664
	North Dakota	1	N	665
	Ohio	1	N	666
	Oklahoma	1	N	667
	Oregon	1	N	668
	Pennsylvania	1	N	669
	Rhode Island	1	Ν	670
	South Carolina	1	Ν	671



Field	Data Description	Number of Positions	Form	Columns
	South Dakota	1	N	672
	Tennessee	1	Ν	673
	Texas	1	Ν	674
	Utah	1	N	675
	Vermont	1	N	676
	Virginia	1	N	677
	Washington	1	N	678
	West Virginia	1	N	679
	Wisconsin	1	N	680
	Wyoming	1	N	681
	Canada	1	N	682
	Mexico			
		1	N	683
	All Other	1	N	684
157	International Harmonized Code	12	A	685–696
158	Standard Industrial Classification	4	A	697-700
159	International S. I. C.	4	A	701-704
160	Dominion of Canada Code	3 2	A	705-707
161 162	CS54 Group Code	4	A	708-709
162	Origin Freight Station Type	4 4	A	710-713
163	Destination Freight Station Type Origin Freight Station Rating ZIP	9	A N	714–717 718–726
165	Dest. Freight Station Rating ZIP	9	N	718-720
165	Origin Rate Base SPLC	9	A	736–744
167	Destination Rate Base SPLC	9	A	745–753
168	Origin Switch Limit SPLC	9	A	754–762
169	Destination Switch Limit SPLC	9	A	763-771
170	Origin Customs Flag	1	A	772
171	Destination Customs Flag	1	A	773
172	Origin Grain Flag	1	A	774
173	Destination Grain Flag	1	A	775
174	Origin Automobile Ramp Facility Code	1	A	776
175	Dest. Automobile Ramp Facility Code	1	A	777
176	Origin Intermodal Flag	1	А	778
177	Destination Intermodal Flag	1	Α	779
193	Transborder Flag	1	N	780
194	Origin Railroad Country Code	2	Α	781-782
195	First Interchange Railroad Country Code	2	Α	783-784
196	Second Interchange Railroad Country Code	2	Α	785-786
197	Third Interchange Railroad Country Code	2	Α	787-788
198	Fourth Interchange Railroad Country Code	2	A	789-790
199	Fifth Interchange Railroad Country Code	2	A	791-792
200	Sixth Interchange Railroad Country Code	2	A	793-794
200		2		795-794
	Termination Railroad Country Code		A	
202	Fuel Surcharge	9	N A (N	797-805
179	Blank (Space reserved for future changes)	13	A/N	806-818



Field	Data Description	Number of Positions	Form	Columns
180	Origin Census Region	4	Α	819-822
181	Termination Census Region	4	Α	823-826
182	Exact Expansion Factor	7	Ν	827-833
183	Total Variable Cost	8	Ν	834-841
185	Railroad 1 Variable Cost	8	Ν	842-849
186	Railroad 2 Variable Cost	8	Ν	850-857
187	Railroad 3 Variable Cost	8	Ν	858-865
188	Railroad 4 Variable Cost	7	Ν	866-872
189	Railroad 5 Variable Cost	7	Ν	873-879
190	Railroad 6 Variable Cost	7	Ν	880-886
191	Railroad 7 Variable Cost	7	Ν	887–893
192	Railroad 8 Variable Cost	7	N	894–900

900-byte STB Waybill Data Element Descriptions

For fields 1 through 179 the following list describes the proper coding and interpretation of the Carload Waybill Statistics at the conclusion of processing by the AAR/Railinc and ALK Associates (hereafter referred to as ALK) for the Sample. Fields 180 through 192 are added to each record by the STB.

Table 4-2. 900-Byte Waybill File Record Data Element Descriptions

Field	Description
1	Unique Serial Number (6-digit numeric)
	To allow for unique identification of waybills, the AAR/Railinc assigns a six-digit number to all waybills processed. Hardcopy waybills are assigned serial numbers in the 100,000 to 199,999 range. MRI waybills are assigned serial numbers in the 200,000 to 999,999 range and 000,000 to 099,999 ⁵ .
2	Waybill Number (6-digit numeric)
	The waybill number is the number an originating railroad assigns to each waybill document ¹ .
3	Waybill Date (6-digit numeric)
	The waybill date is the date on which the originating railroad prepares the waybill (mmddccyy) where, mm = month, dd = day, $cc = century$, $yy = year^{1}$.



Field	Description
4	Accounting Period (Month, Year) (4-digit numeric)
	The accounting period is the month and year during which the study waybill is entered into the railroad's revenue accounting system. This information is subsequently reflected in the net income statement of the company for the specified account month (mmccyy) where, mm = month, $cc = century$, $yy = year^1$.
5	Number of Carloads (4-digit numeric)
	The total number of carloads on the sampled waybill ¹ .
6	Car Initials (4-character alpha)
	The car initials are the identification of car ownership as recorded in The Official Railway Equipment Register, issued by the Association of American Railroads. If the waybill covers a multiple car movement, the initials of the first car are entered ¹ .
7	Car Number (6-digit numeric)
	The car number is assigned by the owner and, when combined with the owner's car initial code, uniquely identifies the freight car used in the move. If the waybill covers a multiple car movement, the number of the first car is entered ¹ .
8	TOFC/COFC Service Code (3-digit alphanumeric, space fill)
	The code for the Intermodal Service Code (ISC) must be entered in the first position of the field. If possible, when different ISCs are used during the course of the sampled waybill movement, enter the code for the applicable ISC at origination in the first position of the field, and the code for the applicable ISC at termination in the second position of the field. For example, 'B C' indicates that the TOFC movement started on ISC 20 and terminated on ISC 22.
	Note: Three blanks in this field indicates the movement is not intermodal in nature. 'Unknown' ISCs are indicated by 'X' ¹ .

Intermodal Service Code	Unit Owner	Service Provided by Carrier	Determination of Charges	STB Alternate Coding
15	Motor/Rail	R-R, Ramp to Ramp	Agreed between Trucker & Rail	Α
20	Rail	T-R-T, Door to Door	Truck Competitive Rates	В
22	Rail	T-R, Door to Destination Ramp	Truck Competitive Rates	С
25	Rail	R-R, Ramp to Ramp	Special Mode of Code 20 Rates	D
27	Rail	R-T, Origin Ramp to Door	Truck Competitive Rates	Е

Table 4-3. Revised Intermodal Service Plan Code Reporting



Intermodal Service Code	Unit Owner	Service Provided by Carrier	Determination of Charges	STB Alternate Coding
40	Steamship/ Stack Operator	T-R-T, Door to Door	Domestic Container Movements Without Prior or Subsequent Waterborne Movement. Applies to U.S./Canada/Mexican Traffic. Equipment Supplied by Stack Operator or Steamship Line.	F
42	Steamship/ Stack Operator	T-R, Door to Destination Ramp	Domestic Container Movements Without Prior or Subsequent Waterborne Movement. Applies to U.S./Canada/Mexican Traffic. Equipment Supplied by Stack Operator or Steamship Line.	G
45	Steamship /Stack Operator	R-R, Ramp to Ramp	Domestic Container Movements Without Prior or Subsequent Waterborne Movement. Applies to U.S./Canada/Mexican Traffic. Equipment Supplied by Stack Operator or Steamship Line.	Н
47	Steamship/ Stack Operator	R-T, Origin Ramp to Door	Domestic Container Movements Without Prior or Subsequent Waterborne Movement. Applies to U.S./Canada/Mexican Traffic. Equipment Supplied by Stack Operator or Steamship Line.	I
60	Patron	T-R-T, Door to Door	Patron Supplied Equipment	К
62	Patron	T-R, Door to Destination Ramp	Patron Supplied Equipment	L
65	Patron	R-R, Ramp to Ramp	Patron Supplied Equipment	М
67	Patron	R-T, Origin Ramp to Door	Patron Supplied Equipment	N
80	Steamship/ Stack Operator	T-R-T, Door to Door	International Shipments With Prior or Subsequent Waterborne Movement. Includes Alaska, Hawaii, Puerto Rico. Equipment Supplied by Stack Operator or Steamship Line.	0
82	Steamship/ Stack Operator	T-R, Door to Destination Ramp	International Shipments With Prior or Subsequent Waterborne Movement. Includes Alaska, Hawaii, Puerto Rico. Equipment Supplied by Stack Operator or Steamship Line.	Р
85	Steamship/ Stack Operator	R-R, Ramp to Ramp	International Shipments With Prior or Subsequent Waterborne Movement. Includes Alaska, Hawaii, Puerto Rico. Equipment Supplied by Stack Operator or Steamship Line.	Q
87	Steamship/ Stack Operator	R-T, Origin Ramp to Door	International Shipments With Prior or Subsequent Waterborne Movement. Includes Alaska, Hawaii, Puerto Rico. Equipment Supplied by Stack Operator or Steamship Line.	R
Unknown	Unknown	Unknown	Unknown	X

Field Description

	-
9	Number of TOFC/COFCs (4-digit numeric) The total number of TOFC/COFC units on the sample waybill ¹ .
10	Trailer or Container Initials (4-character alpha)
	The ownership of the trailer/container on flat car must be identified as recorded in the AAR/Railinc MARK file. If the waybill covers a multiple TOFC/COFC unit movement, the initials of the first trailer/container are entered ¹ .
11	Trailer or Container Number (6-digit numeric)
	The trailer/container number is assigned by the owner and, when combined with the owner's trailer/container initials, uniquely identifies the trailer/container used in the move. If the waybill covers a multiple TOFC/COFC unit movement, the number of the first trailer/container is entered ¹ .



Field	Description
12	Commodity Code (STCC-HAZMAT) (7-digit numeric)
	The Standard Transportation Commodity Code (STCC) identifies the product designation for the commodity being transported. For hazardous materials only, the 49 series HAZMAT Code is used in lieu of the regular STCC. STCC 48 (hazardous waste) is part of the regular STCC code. The 50 series STCC is used for bulk commodities transported in box cars ¹ .
13	Billed Weight (CWT) (9-digit numeric)
	The total billed weight (in hundredweight) is the weight of the commodity being transported ¹ .
14	Actual Weight of Lading (CWT) (9-digit numeric)
	The total actual weight of lading (in hundredweight), if provided, is recorded for the commodity being transported ¹ .
15	Freight Revenue (\$) (9-digit numeric)
	The total freight line-haul revenue, from origin to destination, is shown in dollars ¹ .
16	Transit Charges (\$) (9-digit numeric)
	Transit charges, where applicable, shown in dollars ¹ .
17	Miscellaneous Charges (\$) (9-digit numeric)
	The total of all miscellaneous charges, excluding transit and freight revenue charges, shown in dollars ¹ .
18	Interstate/Intrastate Code (inferred) (1-digit numeric)
	Normally, an Intrastate routing is inferred if the origin and destination states are the same. However, an Interstate routing is inferred for routings where the origin and destination stations are within a state but the customary routing exits and re-enters the state. Interstate movements should also include import, export, ex-lake and lake cargo movements.
	 (1) Interstate (2) Intrastate (9) Unknown¹



Field	Description				
19	Transit Code (1-digit numeric)				
	 (0) Not a transit movement (1) Transit - indicates that the shipment is the outbound movement from a transit point, where some service has been performed, to the destination point (which can be another transit point). (9) Unknown¹ 				
20	All Rail/Intermodal Code (1-digit numeric)				
	 All Rail Intermodal - a continuous movement involving at least one railroad and another mode. Unknown¹ 				
21	Type of Move (inferred) (1-digit numeric)				
	 (0) Neither import nor export (1) Imported commodity (2) Exported commodity (3) Commodity imported and exported, e.g., land bridge traffic (9) Unknown¹ 				
22	Type of Move Via Water (inferred) (1-digit numeric)				
	 (0) Not a water movement (1) Ex-Lake (from Great Lakes to reporting railroad) (2) Lake Cargo (Rail to Great Lakes) (3) Intercoastal - a continuous movement by U.S. rail which is part of an Atlantic Ocean (or Gulf) and Pacific Ocean movement, in either direction. (4) Coastwise - a continuous movement involving rail at either end of a coastwise movement between ports on the East Coast (including Gulf) or between ports on the West Coast. (5) Inland Waterways - a rail movement in combination with a barge movement on rivers and canals (other than the Great Lakes) that is not considered a part of the rail movement, e.g., rail car ferry. (9) Unknown¹ 				
23	Substituted Truck-for-Rail Service (1-digit numeric)				
	 (0) Not substituted truck-for-rail service (1) Study movement involves substituted truck-for-rail service (for example, a rail carrier may be authorized by the STB to institute truck for rail service when rail service is abandoned or a track is closed for various reasons). (9) Unknown¹ 				



Field Description 24 Shortline Miles (4-digit numeric) Shortline miles comprise the shortest rail route over which carload traffic can be moved without transfer of lading. For a complete explanation, see Docket No. 28300⁶.

25

26

27

Rebill Code (MRI and Hardcopy) (1-digit numeric)

- (0) Local Shipment
- (1) Originated Delivered
- (2) Received Delivered
- (3) Received Terminated

		Carloads per Waybill	Sampling Rate
(1)	MRI	1–2	1 of 40
(2)	MRI	3–15	1 of 12
(3)	MRI	16-60	1 of 4
(4)	MRI	61–100	1 of 3
(5)	MRI	Over 100	1 of 2
(6)	Hardcopy	1–5	1 of 100
(7)	Hardcopy	6–25	1 of 10
(8)	Hardcopy	26 or more	$1 \text{ of } 5^{1 \text{ or } 6}$

Subsample Code Number (1-digit numeric)

For MRI waybills, this coding (1, 2, 3, or 4) identifies the individual subsamples obtained under the computerized sampling procedure. This field is initialized to a blank for Hardcopy (FTP) waybills, but a replicate subsample code is added during completion of the master file, using the following formula:

Code = Serial Number - ((Serial Number / 4) * 4) + 1 truncated integer

These subsample code numbers are used in a statistical fashion to estimate the standard deviation, or accuracy, of any level for the particular sample⁵.



Field	Description				
28	Intern	Intermodal Equipment Flag (1-digit numeric)			
	(0)	TOFC/COFC movement and non 'Road Railer' movement			
	(1)	"Might be TOFC/COFC" movement, where the following three criteria have been met:			
		a. The AAR Equipment Type is either 'P', 'Q' or 'S'.			
		b. The billed weight falls between either of these two weight ranges: 17-23 tons per car, or 34-46 tons per car.			
		c. All traditional TOFC/COFC fields are absent (i.e., the TOFC/COFC plan is ' ', the number of TOFC/COFC units is zero, the TOFC/COFC unit initial is blank, and the TOFC/COFC unit number is zero or blank).			
	(2)	"Road Railer" movement, the car is a special Bi-modal Highway/rail vehicle, commonly referred to as a 'Road Railer' van. Movement may be reported as either TOFC/COFC or as not a TOFC/COFC.			
	(3)	TOFC/COFC movement (not a 'Road Railer' movement) ¹ .			
29	Calculated Rate Flag (1-digit numeric)				
	(0)	Not a calculated rate.			
	(1)	The freight revenue figure is a calculated number (which has been derived from existing tariffs at the three-digit STCC level) employed to protect confidential contract rate information ¹ .			
	Note:	This field is only used by the STB for internal analysis and does not appear on the completed Master tape retained by the contractor (AAR/Railinc/ALK).			
30	Waybi	ill Identifier for Retrieval (MRI only) (25-character alpha-numeric)			
	railroa	aybill identifier field is a set of codes or numbers, devised by the reporting d, meant to aid the reporting railroad in identifying and retrieving a copy of the waybill, as required, for error checks or for an STB special study.			
	Note:	This item appears on MRI records only ¹ .			
31	Repor	ting Railroad Rule 260 Acounting Code (3-digit numeric)			
	railroad 33 sinc	porting railroad's R260 Accounting Code must be identified. The reporting d's code might differ from the terminating railroad's code as shown in element the reporting railroad might be reporting for its subsidiary or for other ds under interline settlement agreements ¹ .			



900-Byte File Record Data Element Descriptions (Routing items 32–52)

The routing is reported by using alphabetic codes for interchanges (junctions) and numerical codes for railroads from the Freight Mandatory Rule 260, as published by the Association of American Railroads. The origin FSAC (Freight Station Accounting Code) must be the code for the originating railroad's actual origin station (not billing station); the termination FSAC must be the terminating railroad's code for the actual termination station (not billing station). A single-line movement requires the entry of the one railroad's code for the origin FSAC and the destination FSAC. A two carrier move requires the origin railroad code (field 33) for the origin FSAC (field 32), the alpha code for the interchange in field 34, and the terminating railroad code for the termination FSAC (field 52).

Field	Description
32	Origin FSAC (5-digit numeric)
	The Freight Station Accounting Code (FSAC) numeric designation of the origin station ¹ .
33	Origin Railroad (3-digit numeric)
	The Accounting Rule 260 numeric code for the origin railroad ¹ .
34	Interchange #1 Rule 260 (5-character alpha)
	The Accounting Rule 260 alpha code for the first interchange station. Traffic was either transferred to the terminating carrier or the first bridge railroad ¹ .
35	First Bridge Railroad (3-digit numeric)
	The Accounting Rule 260 numeric code for the first bridge railroad.
	Note: By definition, a bridge railroad cannot have originated or terminated the traffic movement ¹ .
36	Interchange #2 Rule 260 (5-character alpha)
	The Accounting Rule 260 alpha code for the second interchange station. Traffic was either transferred to the terminating carrier or the second bridge railroad ¹ .
37	Second Bridge Railroad (3-digit numeric)
	The Accounting Rule 260 numeric code for the second bridge railroad. Note: By definition, a bridge railroad cannot have originated or terminated the traffic movement ¹ .
38	Interchange #3 Rule 260 (5-character alpha)
	The Accounting Rule 260 alpha code for the third interchange station. Traffic was either transferred to the terminating carrier or the third bridge railroad ¹ .



Field	Description
39	Third Bridge Railroad (3-digit numeric)
	The Accounting Rule 260 numeric code for the third bridge railroad. Note: By definition, a bridge railroad cannot have originated or terminated the traffic movement ¹ .
40	Interchange #4 Rule 260 (5-character alpha)
	The Accounting Rule 260 alpha code for the fourth interchange station. Traffic was either transferred to the terminating carrier or the fourth bridge railroad ¹ .
41	Fourth Bridge Railroad (3-digit numeric)
	The Accounting Rule 260 numeric code for the fourth bridge railroad. Note: By definition, a bridge railroad cannot have originated or terminated the traffic movement ¹ .
42	Interchange #5 Rule 260 (5-character alpha)
	The Accounting Rule 260 alpha code for the fifth interchange station. Traffic was either transferred to the terminating carrier or the fifth bridge railroad ¹ .
43	Fifth Bridge Railroad (3-digit numeric)
	The Accounting Rule 260 numeric code for the fifth bridge railroad. Note: By definition, a bridge railroad cannot have originated or terminated the traffic movement ¹ .
44	Interchange #6 Rule 260 (5-character alpha)
	The Accounting Rule 260 alpha code for the sixth interchange station. Traffic was either transferred to the terminating carrier or the sixth bridge railroad ¹ .
45	Sixth Bridge Railroad (3-digit numeric)
	The Accounting Rule 260 numeric code for the sixth bridge railroad. Note: By definition, a bridge railroad cannot have originated or terminated the traffic movement ¹ .
46	Interchange #7 Rule 260 (5-character alpha)
	The Accounting Rule 260 alpha code for the seventh interchange station. Traffic was either transferred to the terminating carrier or the seventh bridge railroad ¹ .



Field	Description		
47	Seventh Bridge Railroad (3-digit numeric)		
	The Accounting Rule 260 numeric code for the seventh bridge railroad. Note: By definition, a bridge railroad cannot have originated or terminated the traffic movement ¹ .		
48	Interchange #8 Rule 260 (5-character alpha)		
	The Accounting Rule 260 alpha code for the eighth interchange station. Traffic was either transferred to the terminating carrier or the eighth bridge railroad ¹ .		
49	Eighth Bridge Railroad (3-digit numeric)		
	The Accounting Rule 260 numeric code for the eighth bridge railroad. Note: By definition, a bridge railroad cannot have originated or terminated the traffic movement ¹ .		
50	Interchange #9 Rule 260 (5-character alpha)		
	The Accounting Rule 260 alpha code for the ninth interchange station. Traffic was then transferred to the terminating carrier ¹ .		
51	Termination Railroad (3-digit numeric)		
	The Accounting Rule 260 numeric code for the termination railroad ¹ .		
52	Termination FSAC (5-digit numeric)		
	The Freight Station Accounting Code numeric designation of the termination station ¹ .		
53	Population Count (8-digit numeric)		
	The size of a stratum's population, from which the sample was selected ^{1 or 6} .		
54	Stratum Count (6-digit numeric)		
	The number of waybills (regardless of waybill year) that were chosen from a stratum's population ^{1 or 6} .		
55	55. Reporting Period Length (1-digit numeric)		
	(1) Monthly (2) Quarterly ⁵		



Field	Description
56	Car Owner's Mark (4-character alpha)
	The Umler Uniform Alphabetic Code for railroad owning car, or assigned reporting mark of private car company owning car as recorded in the AAR/Railinc MARK file.
57	Car Lessee's Mark (4-character alpha)
	The Umler Uniform Alphabetic Code for railroad owning car, or assigned reporting mark of private car company owning car as recorded in the AAR/Railinc MARK file.
58	Car Capacity Expined (5-digit numeric)
	Cubic foot capacity of car (for all equipment types except $flat$) ² .
59	Nominal Capacity (3-digit numeric)
	Expired
60	Tare Weight of Car (4-digit numeric)
	The actual light weight (not an average), in hundredweight, for each car ² .
61	Outside Length (5-digit numeric)
	Distance between pulling faces of the couplers in normal position. The first three- digits represent feet. The last 2 digits represent inches, rounded up to the next inch in the case of a fraction. Example: $5 \ 1/4" = 6"^2$.
62	Outside Width (4-digit numeric)
	Measurement of outside width of car, including attachments projecting to greatest extent. The first two digits represent feet. The last two digits represent inches, rounded up to next inch in the case of a fraction ² .
63	Outside Height (4-digit numeric)
	Measurement from top of rail to top of eaves at side of car. The first two digits represent feet. The last two digits represent inches, rounded up to the next inch in the case of a fraction ² .
64	Extreme Outside Height (4-digit numeric)
	Measurement from top of rail to location where extreme height occurs. The first two digits represent feet. The last two digits represent inches, rounded up to the next inch in the case of a fraction ² .



5	Type of Wheel Bearings and Brakes (1-character alpha)							
	(A) Plain bearings and composition brake shoes							
	(B)	Roller bearings						
	(C)	Plain bearings a						
	(D) Roller bearings and cast iron brake shoes							
	(E)			brake shoes and				
	(F)	÷		e shoes and cons		Ū.		
	(G) (H)	-	-	brake shoes, and brake shoes, con		•		
	(11)	empty/load brak		Stake shoes, con	stant contact sid	ie bearings, and		
	(I)	- ·	-	es and empty/loa	d brake system			
	(J)	Roller bearings,	cast iron shoe	es, constant conta	act side bearings	s, and		
		empty/load brak	•					
	 (K) Roller bearings, composition brake shoes and designed for high speed train operations (L) Roller bearings, composition brake shoes, empty/load brake system and 							
	(L)	designed for hig			ry/loud blake s	ystern and		
6		er of Axles (1-ch	•		0	A		
	Cod		Code	Axles	Code	Axles		
	(2)	2	(F)	16	(Q)	27		
	(4)	4	(G) (U)	17	(R)	28		
	(6)	6	(H)	18	(S) (T)	29 20		
	(8) (9)	8 9	(I) (J)	19 20	(T) (U)	30 31		
	(9)	10	(J) (K)	20 21	(U) (V)	31		
	(0) (A)	10	(L)	22	(V) (W)	33		
	(B)	12	(<u>L</u>) (M)	22	(X)	34		
	(C)	13	(N)	24	(Y)	35		
	(D)	14	(0)	25	(Z)	36 or more^2		
	(E)	15	(P)	26				
7	Draft (Gear (2-digit nu	meric)					
		ement identifies of		coupler types.				
8	Number of Articulated Units (1-digit numeric)							
	An articulated car consists of two or more cars permanently coupled together in such a							
	manner that they cannot be separated for operations in interchange service as							
	individual cars. Such cars will be operated under one reporting mark and one							
	reporting number. The reported code indicates the number of units permanently attached. The minimum is 2, while 9 indicates nine or more units ² .							
	Note:	'0' indicates that	t the car in not	t articulated.				

Field	Description
69	Pool Code Number (7-digit numeric)
	Numeric code indicating name and location of a specific shipper or assignment type in accordance with the provisions of Car Service Rule 16C for equipment types covered by Circulars CSD 145, CSD 435^2 .
70	AAR Equipment Type (4-character alphanumeric)
	Alphanumeric code giving a general physical description of the type of car^2 .
71	Mechanical Designation (4-character alpha)
	Mechanical designation is dependent on AAR equipment type ² .
72	Licensing State (TOFC) (2-character alpha)
	An alphabetic code representing the Standard Alphabetic Abbreviation for state, province or foreign country. This is applicable only to rail-owned TOFC/COFC equipment ² .
73	Total Weight on Rail (3-digit numeric)
	The actual total weight allowable on rail based on journal size, wheel size, or car construction and wheel truck (assuming 4 axles per car), listed in thousands of pounds ² .
74	Origin SPLC (6-digit numeric)
	The Standard Point Location Code of the origin station ³ .
75	Destination SPLC (6-digit numeric)
	The Standard Point Location Code of the destination station ³ .
76	Commodity Code (non-HAZMAT STCC) (7-digit numeric)
	The commodity code, as reported in item 12, with hazardous codes (49xxxxx) and bulk codes (50xxxxx) translated to the actual product commodity $code^8$.
77	Origin Railroad Alpha (4-character alpha)
	The Accounting Rule 260 alpha abbreviation for the origin railroad ³ .
78	First Interchange RR Alpha (4-character alpha)
	The Accounting Rule 260 alpha abbreviation for the first bridge railroad ^{3} .



Field	Description
79	Second Interchange RR Alpha (4-character alpha)
	The Accounting Rule 260 alpha abbreviation for the second bridge railroad ³ .
80	Third Interchange RR Alpha (4-character alpha)
	The Accounting Rule 260 alpha abbreviation for the third bridge railroad ³ .
81	Fourth Interchange RR Alpha (4-character alpha)
	The Accounting Rule 260 alpha abbreviation for the fourth bridge railroad 3 .
82	Fifth Interchange RR Alpha (4-character alpha)
	The Accounting Rule 260 alpha abbreviation for the fifth bridge railroad ^{3} .
83	Sixth Interchange RR Alpha (4-character alpha)
	The Accounting Rule 260 alpha abbreviation for the sixth bridge railroad ³ .
84	Seventh Interchange RR Alpha (4-character alpha)
	The Accounting Rule 260 alpha abbreviation for the seventh bridge railroad ³ . This field has been removed from the 900-byte file layout.
85	Eighth Interchange RR Alpha (4-character alpha)
	The Accounting Rule 260 alpha abbreviation for the eighth bridge railroad. ³ This field has been removed from the 900-byte file layout.
86	Termination Railroad Alpha (4-character alpha)
	The Accounting Rule 260 alpha abbreviation for the termination railroad ³ .
87	Junction Frequency (1-digit numeric)
	This figure represents the total number of junctions (between railroads) in the route 6 .
88	Theoretical Expansion Factor (3-digit numeric)
	The theoretical expansion factor is the inverse of the sampling rate, as indicated by the stratum identification in item 26, and is used to expand the car, ton, trailer/container and revenue statistics to 100% levels ⁶ .



Field	Description			
89	Routing Error Flag (1-character alpha)			
	This field contains either a 'T' (true) or an 'F' (false). An 'F' indicates that ALK was not able to sufficiently identify the actual origin or termination point of the route, so as to calculate a carrying distance for one or more railroads in the route. An 'F' in this field will be accompanied by a '99999' in the total distance field (and one or more railroad distance fields), and '99999' in all of the split revenue fields ⁶ .			
90	STB Car Type (2-digit numeric)			
	The STB car type is inferred from the AAR Equipment Type, as described in item 70, and corresponds to the line number on STB Form 710 for type of car ⁴ . (See <u>Table 4-9</u> . <u>STB Car Types</u>) ⁴			
92	AAR/Railinc Error Codes (2-digit numeric, repeated 3 times)			
	Up to 3 two-digit error codes are appended to the end of each waybill record. Refer to the following sub-section, entitled "Waybill Error Codes and Messages," for specific error code definitions ⁵ .			
93	Car Ownership Category (1-character alpha)			
	Alpha/numeric code which identifies the owner of the car:			
	 (R) Railroad owned; (P) Privately Owned; (T) Trailer Train² 			
94	AAR Trailer/Container Equipment Type Code (4-character alphanumeric)			
	Alpha/numeric code giving a general physical description of the type of intermodal equipment ² .			
	Note: If Trailer/Container unit was not found in Umler it has been given the most common trailer or container type for its STC Code.			
95	Deregulation Date (8-digit numeric)			
	The exact date (ccyymmdd) of the commodity's deregulation where, $cc = century$, $yy = year$, $mm = month$, $dd = day^8$.			
	Note: Use of this flag will only be determined by commodity, not equipment type.			



Field	Description		
96	Deregulation Flag (1-character alpha)		
	Identifies commodity movements which were exempt from regulation under Ex Parte 346. This flag is coded as '1' if the commodity was deregulated at any time during the waybill processing year. If the commodity was not deregulated during the waybill processing year, the field is coded as '2' ⁸ .		
	Note: Use of this flag will only be determined by commodity, not equipment type.		
97	Service Type (1-character numeric)		
	This flag is used by ALK Associates for routing and calculating miles for each record. Different routing formulas are used for different service types, yielding mileage that more accurately reflects railroad operating patterns.		
	(1) All other traffic not included in service types 2, 3 or 4.		
	(2) Intermodal and finished automobiles, where the TOFC plan is non-zero or the AAR equipment type begins with P, Q, S, or Z.		
	(3) Coal, coke, iron ore and bulk grain, where service type is not 2, and the 2-digit STCC is 11, or the 5-digit STCC is 29913-29914, or the 3-digit STCC is 101, or the 5-digit STCC is 01130-01139 and the AAR equipment type begins with C (designating a covered hopper).		
	(4) Auto Racks/Finished Automobiles where AAR equipment type is V^6 .		
98	Expanded Carloads (6-digit numeric)		
	The number of carloads (item 5) multiplied by the expansion factor (item 88) ⁶ .		
99	Billed Weight in Tons (7-digit numeric)		
	The billed weight (item 13) calculated in $tons^6$.		
100	Expanded Tons (8-digit numeric)		
	The billed weight in tons (item 99) multiplied by the expansion factor (item 88) ⁶ .		
101	Expanded Trailer/Container Count (6-digit numeric)		
	The number of TOFC/COFC units (item 9) multiplied by the expansion factor (item 88) ⁶ .		



Field	Description		
102	Expanded Total Revenue (10-digit numeric)		
	The total freight revenue (item 15) multiplied by the expansion factor (item 88). Revenue splits are calculated by ALK in the following manner: the waybill's expanded freight revenue figure is divided by the number of 100 mile blocks traveled by each railroad in the route. The origin railroad is apportioned revenue for an additional block, to allow for pick-up and switching expenses. Likewise, the termination railroad is credited with revenue for an additional block, to allow for delivery expenses ⁶ .		
103	Origin Railroad Split Revenue (10-digit numeric)		
	That portion of the total expanded revenue (item 102) assigned to the origin railroad ^{6} .		
104	First Interchange RR Split Revenue (10-digit numeric)		
	That portion of the total expanded revenue (item 102) assigned to the second rail carrier in the route ^{6} .		
105	Second Interchange RR Split Revenue (10-digit numeric)		
	That portion of the total expanded revenue (item 102) assigned to the third rail carrier in the route ^{6} .		
106	Third Interchange RR Split Revenue (10-digit numeric)		
	That portion of the total expanded revenue (item 102) assigned to the fourth rail carrier in the route ^{6} .		
107	Fourth Interchange RR Split Revenue (10-digit numeric)		
	That portion of the total expanded revenue (item 102) assigned to the fifth rail carrier in the route ^{6} .		
108	Fifth Interchange RR Split Revenue (10-digit numeric)		
	That portion of the total expanded revenue (item 102) assigned to the sixth rail carrier in the route ^{6} .		
109	Sixth Interchange RR Split Revenue (10-digit numeric)		
	That portion of the total expanded revenue (item 102) assigned to the seventh rail carrier in the route ^{6} .		



Field	Description	
112	Termination Railroad Split Revenue (10-digit numeric)	
	That portion of the total expanded revenue (item 102) assigned to the termination rail carrier in the route ⁶ .	
113	First Railroad Distance (5-digit numeric, implied nnnn.n)	
	The actual distance traveled by the first carrier in the route, as calculated by ALK, using the Princeton Transportation Network Model. If, due to deficiencies in the route information, ALK was unable to calculate a distance for the first carrier, this field will contain the number '99999', as indicated by the Routing Error Flag (item 89) ⁶ .	
114	Second Railroad Distance (5-digit numeric, implied nnnn.n)	
	The actual distance traveled by the second carrier in the route, as calculated by ALK, using the Princeton Transportation Network Model. If, due to deficiencies in the route information, ALK was unable to calculate a distance for the second carrier, this field will contain the number '99999', as indicated by the Routing Error Flag (item 89) ⁶ .	
115	Third Railroad Distance (5-digit numeric, implied nnnn.n)	
	The actual distance traveled by the third carrier in the route, as calculated by ALK, using the Princeton Transportation Network Model. If, due to deficiencies in the route information, ALK was unable to calculate a distance for the third carrier, this field will contain the number '99999', as indicated by the Routing Error Flag (item 89) ⁶ .	
116	Fourth Railroad Distance (5-digit numeric, implied nnnn.n)	
	The actual distance traveled by the fourth carrier in the route, as calculated by ALK, using the Princeton Transportation Network Model. If, due to deficiencies in the route information, ALK was unable to calculate a distance for the third carrier, this field will contain the number '99999', as indicated by the Routing Error Flag (item 89) ⁶ .	
117	Fifth Railroad Distance (5-digit numeric, implied nnnn.n)	
	The actual distance traveled by the fifth carrier in the route, as calculated by ALK, using the Princeton Transportation Network Model. If, due to deficiencies in the route information, ALK was unable to calculate a distance for the third carrier, this field will contain the number '99999', as indicated by the Routing Error Flag (item 89) ⁶ .	
118	Sixth Railroad Distance (5-digit numeric, implied nnnn.n)	
	The actual distance traveled by the sixth carrier in the route, as calculated by ALK, using the Princeton Transportation Network Model. If, due to deficiencies in the route information, ALK was unable to calculate a distance for the third carrier, this field will contain the number '99999', as indicated by the Routing Error Flag (item 89) ⁶ .	



Field	Description		
119	Seventh Railroad Distance (5-digit numeric, implied nnnn.n)		
	The actual distance traveled by the seventh carrier in the route, as calculated by ALK, using the Princeton Transportation Network Model. If, due to deficiencies in the route information, ALK was unable to calculate a distance for the third carrier, this field will contain the number '99999', as indicated by the Routing Error Flag (item 89) ⁶ .		
122	Termination Railroad Distance (5-digit numeric, implied nnnn.n)		
	The actual distance traveled by the termination carrier in the route, as calculated by ALK, using the Princeton Transportation Network Model. If, due to deficiencies in the route information, ALK was unable to calculate a distance for the termination carrier, this field will contain the number '999999', as indicated by the Routing Error Flag (item 89) ⁶ .		
123	Total Distance (5-digit numeric, implied nnnn.n)		
	The actual distance traveled by all carriers in the route, as calculated by ALK, using the Princeton Transportation Network Model. This field will contain the arithmetic sum of the previous ten fields. If, due to deficiencies in the route information, ALK was unable to calculate a distance for one or more carriers in the route, this field will contain the number '99999', as indicated by the Routing Error Flag (item 89) ⁶ .		
124	Origin State Alpha (2-character alpha)		
	The two-character abbreviation for the state in which the reported waybill movement originated ³ .		
125	First Junction State Alpha (2-character alpha)		
	The two-character abbreviation for the state in which the reported waybill's first junction interchange station is located ^{3} .		
126	Second Junction State Alpha (2-character alpha)		
	The two-character abbreviation for the state in which the reported waybill's second junction interchange station is located ^{3} .		
127	Third Junction State Alpha (2-character alpha)		
	The two-character abbreviation for the state in which the reported waybill's third junction interchange station is located ³ .		



Field	Description	
128	Fourth Junction State Alpha (2-character alpha)	
	The two-character abbreviation for the state in which the reported waybill's fourth junction interchange station is located ³ .	
129	Fifth Junction State Alpha (2-character alpha)	
	The two-character abbreviation for the state in which the reported waybill's fifth junction interchange station is located ³ .	
130	Sixth Junction State Alpha (2-character alpha)	
	The two-character abbreviation for the state in which the reported waybill's sixth junction interchange station is located ³ .	
131	Seventh Junction State Alpha (2-character alpha)	
	The two-character abbreviation for the state in which the reported waybill's seventh junction interchange station is located ³ .	
134	Termination State Alpha (2-character alpha)	
	The two-character abbreviation for the state in which the reported waybill movement terminated ³ .	
135	Origin BEA Area (3-digit numeric)	
	The Business Economic Area code for the reported waybill movement's origin location. (See <u>Table 4-4</u> and <u>Table 4-5</u> for "Department of Commerce - Bureau of Economic Analysis, Business Economic Area Codes") ⁷	
136	Termination BEA Area (3-digit numeric)	
	The Business Economic Area code for the reported waybill movement's termination location. (See <u>Table 4-4</u> and <u>Table 4-5</u> for "Department of Commerce - Bureau of Economic Analysis, Business Economic Area Codes") ⁷	
137	Origin FIPS Code (5-digit numeric)	
	The Federal Information Processing Standard code for the county in which the reported waybill movement originated ⁷ .	
138	Termination FIPS Code (5-digit numeric)	
	The Federal Information Processing Standard code for the county in which the reported waybill movement terminated ⁷ .	



Field	Description
139	Origin Freight Rate Area (2-digit numeric)
	The freight rate area, as defined by the STB (and imputed from the Standard Point Location Code (SPLC)), in which the reported waybill movement originated. The freight rate areas are defined below ⁴ :
	(1) Kewaunee, Wisconsin, Sheboygan, Wisconsin; stations on the North Western Railway between Sheboygan and Milwaukee; stations on the Milwaukee Railway from Sheboygan to Milwaukee, thence Wisconsin and Southern to Rugby Junction, Wisconsin; stations on the Soo Line from Rugby Junction to Duplainville, Wisconsin; stations on the Milwaukee Railway from Duplainville to Madison, Wisconsin; stations on the North Western Railway from Madison, Wisconsin, through Montfort Junction, Wisconsin, to Benton, Wisconsin; Mississippi River crossings in Iowa; all stations in Wisconsin south and east of the border of Official Territory; stations in Indiana in the Chicago Switching district; and all stations in Illinois except east bank Mississippi River crossings.
	(2) Ohio River crossings on both banks of the Ohio River between Cairo, Illinois, and Cincinnati, Ohio, inclusive; stations on the C&O Railway between Cincinnati, Ohio, and Kenova, West Virginia; stations on the Norfolk and Western between Kenova and the intersection with the Virginian Railway wes of Roanoke, Virginia; stations on the Virginian Railway from the foregoing point of intersection of Suffolk, Virginia, stations on the Norfolk and Western between Suffolk and Norfolk, Virginia; stations in Virginia north of the eastwest line across Virginia, just described, except those on the "Eastern Shore" but including Washington, D.C.; stations on the branch lines of the Norfolk and Western extending south of its main line (except those stations between Abingdon, Virginia, and West Jefferson, North Carolina, those between Brookneal, Virginia, and Durham, North Carolina); and stations on the C&O Railway in Kentucky.
	(3) Mississippi River crossings on both banks of the river between the Missouri/Iowa state line and Cairo, Illinois.
	(4) All points in Official Territory other than those included in 1, 2, and 3 above.
	(5) Mississippi River crossings on both banks of the river south of Cairo, Illinois.
	(6) All points in Southern Territory other than those included in 2 and 5 above.



Field	Descri	Description	
139	Origin Freight Rate Area (2-digit numeric) (cont'd)		
	(7)	All stations on the Burlington Northern, North Western and C&S railways in Wyoming south and east of Sheridan and Casper, Wyoming; stations in Larimer and Boulder Counties, Colorado; stations on the railroads directly connecting Denver and Pueblo, Colorado; stations on the D&RGW Railway between Pueblo and Huerfano County, Colorado; and stations in Huerfano and Las Animas Counties, Colorado.	
	(8)	Stations in Kansas and Missouri except those included in 3 above.	
	(9)	Stations in Western Trunk Line Territory except those included in 1, 3, and 7 above.	
	(10)	El Paso, Texas, and all stations in New Mexico on the east of the line of the Santa Fe Railway extending northward from El Paso through Belen, New Mexico, to the New Mexico/Colorado boundary and, in addition, Santa Fe, New Mexico, and all stations in Colfax County, New Mexico.	
	(11)	All stations in Southwestern Territory except those described in 5 and 10 above.	
	(12)	All stations in Mountain-Pacific Territory except those included in 7 and 10 above.	
140	Termi	nation Freight Rate Area (2-digit numeric)	
		eight rate area, as defined by the STB (and imputed from the Standard Point on Code (SPLC)), in which the reported waybill movement terminated. The	

freight rate areas are defined in item 139^4 .



Field	Description
141	Origin Freight Rate Territory (1-digit numeric)
	The freight rate territory, as defined by the STB, in which the reported waybill movement originated. Freight rate territories are imputed from the freight rate areas, and are coded as follows ⁴ :
	(0) Cannot be Determined
	(1) Official Territory: Commencing at the eastern terminus of the United States/Canadian boundary on the Atlantic Ocean and proceeding westwardly along the border to the Straits of Mackinac, thence southwestwardly across Lake Michigan to Kewaunee, Wisconsin, thence southward along the shore of Lake Michigan to Manitowoc, Wisconsin, thence southward along the line of the Chicago and North Western Railway to Milwaukee, Wisconsin, thence northwest along the Milwaukee Railway to Rugby Junction, Wisconsin, thence south along the Soo Line to Duplainville, Wisconsin, thence west along the Milwaukee Railway through Montfort Junction, Wisconsin, to Benton, Wisconsin, thence southwest by air line to the intersection of the Wisconsin-Illinois boundary with the Mississippi River, thence eastward along the Ohio to Cincinnati, Ohio, thence eastward along the Norfolk and Western Railway to its intersection with the former Virginian Railway (now Norfolk and Western) west of Roanoke, Virginia, thence east along the former Virginian Railway to Suffolk, Virginia, and then northeast along the Norfolk and Western Railway to Norfolk, Virginia, and then northeastward along the Atlantic Coast to the point of beginning.
	(2) Southern Territory: Commencing at Norfolk, Virginia, and proceeding westwardly along the southern border of Official Territory as described in (1) above, to the mouth of the Ohio River, thence south along the Mississippi River to its mouth, and thence east and north along the Gulf and Atlantic Coast to the point of beginning.
	(3) Western Trunk Line Territory: Commencing at the Straits of Mackinac and following the international boundary northeastward and thence westward to the western boundary of North Dakota, thence south along the North Dakota and South Dakota/Montana line to Sheridan, Wyoming, thence southward along the line of the Burlington system to the Colorado/New Mexico line, thence eastward following the northern boundary of New Mexico, Oklahoma, and Arkansas to the Mississippi River, thence northward along the Mississippi River to the Wisconsin/Illinois line, and thence back to the point of beginning following the northwest boundary of Official Territory, as described in (1) above.



Field	Description		
141	Origin Freight Rate Territory (1-digit numeric) (cont'd)		
	(4) Southwestern Territory: Commencing at the intersection of the Missouri/Arkansas boundary with the Mississippi River and proceeding westward along the southern boundary of Missouri, Kansas and Colorado to the point where the Santa Fe Railway crosses the Colorado/New Mexico line, thence southward along the Santa Fe Railway to El Paso, Texas, thence following the international boundary to the mouth of the Rio Grande River, thence along the Gulf Coast to the mouth of the Mississippi River, and thence northward along the Mississippi River to the point of beginning.		
	(5) Mountain-Pacific Territory: That portion of the United States which lies west of the western boundaries of Western Trunk Line and Southwestern Territories as described in (3) and (4) above.		
142	Termination Freight Rate Territory (1-digit numeric)		
	The freight rate territory, as defined by the STB, in which the reported waybill movement terminated. Freight rate territories are imputed from the freight rate areas. See item 141 for full descriptions.		
	 (0) Cannot be Determined (1) Official Territory (2) Southern Territory (3) Western Trunk Line Territory (4) Southwestern Territory (5) Mountain-Pacific Territory⁴ 		
143	Origin SMSA (4-digit numeric)		
	The Standard Metropolitan Statistical Area code for the reported waybill movement's origin location ⁷ .		
144	Termination SMSA (4-digit numeric)		
	The Standard Metropolitan Statistical Area code for the reported waybill movement's termination location ⁷ .		
145	Origin NET3 Number (5-digit numeric)		
	The Princeton Transportation Network Model number for the node to which the waybill movement's origin location is assigned ⁶ .		
146	First Junction NET3 Number (5-digit numeric)		
	The Princeton Transportation Network Model number for the node to which the waybill route's first junction location is assigned ⁶ .		



Field	Description		
147	Second Junction NET3 Number (5-digit numeric)		
	The Princeton Transportation Network Model number for the node to which the waybill route's second junction location is assigned ⁶ .		
148	Third Junction NET3 Number (5-digit numeric)		
	The Princeton Transportation Network Model number for the node to which the waybill route's third junction location is assigned ⁶ .		
149	Fourth Junction NET3 Number (5-digit numeric)		
	The Princeton Transportation Network Model number for the node to which the waybill route's fourth junction location is assigned ⁶ .		
150	Fifth Junction NET3 Number (5-digit numeric)		
	The Princeton Transportation Network Model number for the node to which the waybill route's fifth junction location is assigned ⁶ .		
151	Sixth Junction NET3 Number (5-digit numeric)		
	The Princeton Transportation Network Model number for the node to which the waybill route's sixth junction location is $assigned^{6}$.		
152	Seventh Junction NET3 Number (5-digit numeric)		
	The Princeton Transportation Network Model number for the node to which the waybill route's seventh junction location is assigned ⁶ .		
155	Termination NET3 Number (5-digit numeric)		
	The Princeton Transportation Network Model number for the node to which the waybill movement's termination location is assigned ⁶ .		
156	State Through Flags (1-digit numeric, repeated 52 times)		
	A '1' indicates that the reported waybill route passes through the particular state ^{6} .		
157	International Harmonized Code (12-character alpha)		
	The International Harmonized Code is a twelve-digit code in the following format; XXXX.XXXXX. It contains a description derived from the conversion of the Harmonized Tariff Schedule of the <i>United States - Trade Policy Staff Committee, Office of the U.S. Trade Representative</i> , Washington, D.C. 20506 ^{8.}		
	Note: 'XXXX.XXXXX' indicates no data is available.		



Field	Description		
158	Standard Industrial Classification (4-character alpha)		
	The Standard Industrial Classification (SIC) is a four-character code that contains the statistical classification standard underlying all establishment-based federal economic statistics classified by industry. <i>Standard Industrial Classification Manual 1978</i> - Executive Office of the President, Office of Management and Budget ⁸ .		
	Note: 'XXXX' indicates no data is available.		
159	International Standard Industrial Classification (4-character alpha)		
	The International Standard Industrial Classification is a four-character code containing the statistical classification standard underlying all establishment-based international economic statistics classified by industry. <i>International Standard Industrial Classification</i> - Executive Office of the President, Office of Management and Budget ⁸ .		
	Note: 'XXXX' indicates no data is available.		
160	Dominion of Canada Code (3-character alpha)		
	The Dominion of Canada Code is a three-character code and is used in the monthly Canadian "Railway Transport-Revenue Freight Traffic" publication and in Schedule 35 of the Canadian "Annual Railway Transport" report ⁸ .		
	Note: 'XXX' indicates no data is available.		
161	CS54 Group Code (2-character alpha)		
	The CS54 Group Code is a two-character code and is based on commodity classifications used in the weekly car loading report form CS54. (See <u>CS54 Group</u> <u>Codes</u> "CS54 Group Codes") ⁸		
162	Origin Freight Station Type (1-character alpha; repeated up to 4 times)		
	The type of station, where:		
	(R) Railroad Freight Tariff Location		
	(M) Motor Freight Tariff Location		
	(I) Interchange point (II) Hawless point		
	(H) Haulage point(J) Junction Settlement point		
	(W) Switching point		
	(O) Railroad Operating Location³		
	Note: 'X' indicates no data is available.		



Field	Description								
163	Destination Freight Station Type (1-character alpha; repeated up to 4 times)								
	The type of station, where:								
	(R) Railroad Freight Tariff Location								
	(M) Motor Freight Tariff Location								
	(I) Interchange point								
	(H) Haulage point								
	(J) Junction Settlement point								
	(W) Switching point								
	(O) Railroad Operating Location ³								
	Note: 'X' indicates no data is available.								
164	Origin Freight Station Rating ZIP (9-character numeric)								
	The ZIP Code used to represent the geographic area covered for rating purposes. Normally, only a three, four or five-digit ZIP Code is provided ³ .								
165	Destination Freight Station Rating ZIP (9-character numeric)								
	The ZIP Code used to represent the geographic area covered for rating purposes. Normally, only a three, four or five-digit ZIP Code is provided ³ .								
166	Origin Rate Base SPLC (9-digit numeric)								
	The Standard Point Location Code (SPLC) of the rate base. The SPLC data base, copyrighted by the National Motor Freight Traffic Association (NMFTA), is designed to provide each point originating freight and each point receiving freight with a unique code number so constructed as to identify the point as a geographic location. SPL Codes are based on a six-digit system of nesting recognized entities and numbering them in a standard geographic pattern. The nesting system is STATE - COUNTY - CITY (POINT), using two digits to identify each. Although not currently in use by the rail industry, an additional three-digit code may be added to each six-digit SPLC to further identify specific rate base locations ³ .								
167	Destination Rate Base SPLC (9-digit numeric)								
	The Standard Point Location Code (SPLC) of the rate base. The SPLC data base, copyrighted by the National Motor Freight Traffic Association (NMFTA), is designed to provide each point originating freight and each point receiving freight with a unique code number so constructed as to identify the point as a geographic location. SPL Codes are based on a six-digit system of nesting recognized entities and numbering them in a standard geographic pattern. The nesting system is STATE - COUNTY - CITY (POINT), using two digits to identify each. Although not currently in use by the rail industry, an additional three-digit code may be added to each six-digit SPLC to further identify specific rate base locations ³ .								



Field	Description
168	Origin Switch Limit SPLC (9-digit numeric)
	The Standard Point Location Code (SPLC) of the switch limit. The SPLC data base, copyrighted by the National Motor Freight Traffic Association (NMFTA), is designed to provide each point originating freight and each point receiving freight with a unique code number so constructed as to identify the point as a geographic location. SPL Codes are based on a six-digit system of nesting recognized entities and numbering them in a standard geographic pattern. The nesting system is STATE - COUNTY - CITY (POINT), using two digits to identify each. Although not currently in use by the rail industry, an additional three-digit code may be added to each six-digit SPLC to further identify specific rate base locations ³ .
169	Destination Switch Limit SPLC (9-digit numeric)
	The Standard Point Location Code (SPLC) of the switch limit. The SPLC data base, copyrighted by the National Motor Freight Traffic Association (NMFTA), is designed to provide each point originating freight and each point receiving freight with a unique code number so constructed as to identify the point as a geographic location. SPL Codes are based on a six-digit system of nesting recognized entities and numbering them in a standard geographic pattern. The nesting system is STATE - COUNTY - CITY (POINT), using two digits to identify each. Although not currently in use by the rail industry, an additional three-digit code may be added to each six-digit SPLC to further identify specific rate base locations ³ .
170	Origin Customs Flag (1-character alpha)
	Whether U.S. Customs will inspect cars and intermodal equipment requiring customs clearance at this station.
	(Y) Cars and trailers/containers can be inspected at this station.
	(N) Customs inspections are not made here ^{3} .
	Note: "X" indicates no data is available.
171	Destination Customs Flag (1-character alpha)
	Whether U.S. Customs will inspect cars and intermodal equipment requiring customs clearance at this station.
	(Y) Cars and trailers/containers can be inspected at this station.
	(N) Customs inspections are not made here ^{3} .
	Note: "X" indicates no data is available.



Field	escription							
172	Origin Grain Flag (1-character alpha)							
	Whether recognized grain inspection authorities inspect grain at this station.							
	Y) Grain can be inspected at this station.							
	N) Grain inspections are not made at this station ^{3} .							
	ote: "X" indicates no data is available.							
173	Destination Grain Flag (1-character alpha)							
	Whether recognized grain inspection authorities inspect grain at this station.							
	Y) Grain can be inspected at this station.							
	N) Grain inspections are not made at this station ³ .							
	ote: "X" indicates no data is available.							
174	Origin Automobile Ramp Facility Code (1-character alpha)							
	Whether automobiles can be physically loaded/unloaded from multilevel cars at this station.							
	 N) No auto unloading facilities exist at the station F) Fixed Ramp(s) are located at station P) Portable Ramp(s) are located at station F) Traversing B) Both fixed and portable ramps A) All types of ramps³ 							
	lote: "X" indicates no data is available.							
175	Destination Automobile Ramp Facility Code (1-character alpha)							
	Whether automobiles can be physically loaded/unloaded from multilevel cars at this ation.							
	 N) No auto unloading facilities exist at the station F) Fixed Ramp(s) are located at station P) Portable Ramp(s) are located at station F) Traversing B) Both fixed and portable ramps A) All types of ramps³ Hote: "X" indicates no data is available. 							



Field	Description									
176	Origin Intermodal Flag (1-character alpha)									
	Whether facilities exist to physically load/unload trailer/containers from rail cars at this station, where:									
	 (0) No intermodal loading/unloading facilities exist at the station (1) Circus type ramp (2) Overhead crane (3) Side lifter (5) Stack Train (C) Facility has been closed³ 									
	Note: "X" indicates no data is available.									
177	Destination Intermodal Flag (1-character alpha)									
	Whether facilities exist to physically load/unload trailer/containers from rail cars at this station, where:									
	 (0) No intermodal loading/unloading facilities exist at the station (1) Circus type ramp (2) Overhead crane (3) Side lifter (5) Stack Train (C) Facility has been closed³ 									
	Note: "X" indicates no data is available.									
179	Blank Space reserved for future changes (22- characters)									
180	Origin Census Region (4-character alpha)									
	(See <u>Figure 4-1</u> , U.S. Census Regions.) ⁹									
181	Termination Census Region (4-character alpha)									
	(See <u>Figure 4-1</u> , U.S. Census Regions.) ⁹									
182	Exact Expansion Factor (7-digit numeric)									
	The exact expansion factor is calculated for each waybill, according to the formula shown below, and is used to expand the car, ton, trailer/container and revenue statistics to 100% levels. The format of this factor is 'nnn.nn' with an implied decimal point ⁴ .									
	Factor = (Population count / Sample count)									



Field	Description
183	Total Variable Cost (8-digit numeric)
	The expanded variable cost for all railroads in the waybill computed using the Uniform Railroad Costing System (URCS). URCS produces an average variable costs for Class I railroads using railroad specific accounting and operating data. Costs for local and regional railroads use URCS regional data. Ex Parte 270 (Sub 4) multiple car and unit train cost reductions are applied to multiple car shipment costs to reflect economies of scale. The costs removed from multiple car shipments are apportioned back to single car traffic using railroad specific "make whole" values. URCS costs are computed by the Surface Transportation Board ⁴ .
185	Railroad 1 Variable Cost (8-digit numeric)
	The portion of the total variable cost (item 183) for the first rail carrier in the route. Includes multiple car and unit train cost reductions or a railroad specific, single car "make whole" cost, as appropriate ⁴ .
186	Railroad 2 Variable Cost (8-digit numeric)
	The portion of the total variable cost (item 183) for the second rail carrier in the route. Includes multiple car and unit train cost reductions or a railroad specific, single car "make whole" cost, as appropriate ⁴ .
187	Railroad 3 Variable Cost (8-digit numeric)
	The portion of the total variable cost (item 183) for the third rail carrier in the route. Includes multiple car and unit train cost reductions or a railroad specific, single car "make whole" cost, as appropriate ⁴ .
188	Railroad 4 Variable Cost (8-digit numeric)
	The portion of the total variable cost (item 183) for the fourth rail carrier in the route. Includes multiple car and unit train cost reductions or a railroad specific, single car "make whole" cost, as appropriate ⁴ .
189	Railroad 5 Variable Cost (8-digit numeric)
	The portion of the total variable cost (item 183) for the fifth rail carrier in the route. Includes multiple car and unit train cost reductions or a railroad specific, single car "make whole" cost, as appropriate ⁴ .
190	Railroad 6 Variable Cost (8-digit numeric)
	The portion of the total variable cost (item 183) for the sixth rail carrier in the route. Includes multiple car and unit train cost reductions or a railroad specific, single car "make whole" cost, as appropriate ⁴ .



Field	Description								
191	Railroad 7 Variable Cost (8-digit numeric)								
	The portion of the total variable cost (item 183) for the seventh rail carrier in the route. Includes multiple car and unit train cost reductions or a railroad specific, single car "make whole" cost, as appropriate ⁴ .								
192	Railroad 8 Variable Cost (8-digit numeric)								
	The portion of the total variable cost (item 183) for the eighth rail carrier in the route. Includes multiple car and unit train cost reductions or a railroad specific, single car "make whole" cost, as appropriate ⁴ .								
193	Transborder Flag (1-digit numeric)								
	STB requires railroads to report information on either the entire international movement or treat the US portion of the movement as terminating at or near the border. Near the border is defined as either the last station or interchange point in the US that is within approximately 10 miles of the border, or the first station or interchange point in Canada or Mexico.								
	 (0) Normal Transborder (1) Near the Border (2) Not a Transborder 								
194	Origin Railroad Country Code (2-character alpha)								
	Country code for the origin railroad.								
	"US" = United States								
	"CA" = Canada								
	"MX" = Mexico								
	Routes on Canadian Pacific and Canadian National are split into US and Canada portions - CNUS/CPUS for US operations and CN/ CPRS for Canadian operations. The country codes for CNUS/CPUS will be "US" and CPRS/CN will be "CA"								



Field	Description							
195	First Interchange Railroad Country Code (2-character alpha)							
	Country code for the first bridge railroad.							
	"US" = United States							
	"CA" = Canada							
	"MX" = Mexico							
	Routes on Canadian Pacific and Canadian National are split into US and Canada portions - CNUS/CPUS for US operations and CN/ CPRS for Canadian operations. The country codes for CNUS/CPUS will be "US" and CPRS/CN will be "CA"							
196	Second Interchange Railroad Country Code (2-character alpha)							
	Country code for the second bridge railroad.							
	"US" = United States							
	"CA" = Canada							
	"MX" = Mexico							
	Routes on Canadian Pacific and Canadian National are split into US and Canada portions - CNUS/CPUS for US operations and CN/ CPRS for Canadian operations. The country codes for CNUS/CPUS will be "US" and CPRS/CN will be "CA"							
197	Third Interchange Railroad Country Code (2-character alpha)							
	Country code for the third bridge railroad.							
	"US" = United States							
	"CA" = Canada							
	"MX" = Mexico							
	Routes on Canadian Pacific and Canadian National are split into US and Canada portions - CNUS/CPUS for US operations and CN/ CPRS for Canadian operations. The country codes for CNUS/CPUS will be "US" and CPRS/CN will be "CA"							



Field	Description							
198	Fourth Interchange Railroad Country Code (2-character alpha)							
	Country code for the fourth bridge railroad.							
	"US" = United States							
	"CA" = Canada							
	"MX" = Mexico							
	Routes on Canadian Pacific and Canadian National are split into US and Canada portions - CNUS/CPUS for US operations and CN/ CPRS for Canadian operations. The country codes for CNUS/CPUS will be "US" and CPRS/CN will be "CA"							
199	Fifth Interchange Railroad Country Code (2-character alpha)							
	Country code for the fifth bridge railroad.							
	"US" = United States							
	"CA" = Canada							
	"MX" = Mexico							
	Routes on Canadian Pacific and Canadian National are split into US and Canada portions - CNUS/CPUS for US operations and CN/ CPRS for Canadian operations. The country codes for CNUS/CPUS will be "US" and CPRS/CN will be "CA"							
200	Sixth Interchange Railroad Country Code (2-character alpha)							
	Country code for the sixth bridge railroad.							
	"US" = United States							
	"CA" = Canada							
	"MX" = Mexico							
	Routes on Canadian Pacific and Canadian National are split into US and Canada portions - CNUS/CPUS for US operations and CN/ CPRS for Canadian operations. The country codes for CNUS/CPUS will be "US" and CPRS/CN will be "CA"							



Field Description 201 Termination Railroad Country Code (2-character alpha) Country code for the termination railroad. "US" = United States "CA" = Canada "MX" = Mexico

202 Fuel Surcharge (9-digit numeric)

Show any fuel surcharge in dollars for the study waybill. This field should not be masked.

Sources: 1 Reported by Railroad

- Umler function of Car Initial (item 6) and Car Number (item 7) 2
- Centralized Station Master (CSM) function of Railroad (item 33, 51) and Freight Station (item 32, 52) Surface Transportation Board (STB) Uniform Rail Costing System (URCS) 3
- 4
- Association of American Railroads 5
- 6 7 ALK Associates, Inc.
- US Department of Commerce
- Standard Transportation Commodity Code (STCC)
- 8 9 US Census Bureau



Surface Transportation Board (STB) Codes

Table 4-4. STB BEA Codes

- 001 Bangor, ME
- 002 Portland, ME
- 003 Boston-Worcester-Lawrence-Lowell-Brockton, MA-NH-RI-VT
- 004 Burlington, VT-NY
- 005 Albany-Schenectady-Troy, NY
- 006 Syracuse, NY-PA
- 007 Rochester, NY-PA
- 008 Buffalo-Niagara Falls, NY-PA
- 009 State College, PA
- 010 New York-No. New Jersey-Long Island, NY-NJ-CT-PA-MA-VT
- 011 Harrisburg-Lebanon-Carlisle, PA
- 012 Philadelphia-Wilmington-Atlantic City, PA-NJ-DE-MD
- 013 Washington-Baltimore, DC-MD-VA-WV-PA
- 014 Salisbury, MD-DE-VA
- 015 Richmond-Petersburg, VA
- 016 Staunton, VA-WV
- 017 Roanoke, VA-NC-WV
- 018 Greensboro-Winston-Salem-High Point, NC-VA
- 019 Raleigh-Durham-Chapel Hill, NC
- 020 Norfolk-Virginia Beach-Newport News, VA-NC
- **021** Greenville, NC
- 022 Fayetteville, NC
- 023 Charlotte-Gastonia-Rock Hill, NC-SC
- 024 Columbia, SC
- 025 Wilmington, NC-SC
- 026 Charleston-North Charleston, SC
- 027 Augusta-Aiken, GA-SC
- 028 Savannah, GA-SC
- 029 Jacksonville, FL-GA
- 030 Orlando, FL
- 031 Miami-Fort Lauderdale, FL
- 032 Fort Myers-Cape Coral, FL
- 033 Sarasota-Bradenton, FL

- 034 Tampa-St. Petersburg-Clearwater, FL
- 035 Tallahassee, FL-GA
- 036 Dothan, AL-FL-GA
- 037 Albany, GA
- 038 Macon, GA
- 039 Columbus, GA-AL
- 040 Atlanta, GA-AL-NC
- 041 Greenville-Spartanburg-Anderson, SC-NC
- 042 Asheville, NC
- 043 Chattanooga, TN-GA
- 044 Knoxville, TN
- 045 Johnson City-Kingsport-Bristol, TN-VA
- 046 Hickory-Morganton, NC-TN
- 047 Lexington, KY-TN-VA-WV
- 048 Charleston, WV-KY-OH
- 049 Cincinnati-Hamilton, OH-KY-IN
- 050 Dayton-Springfield, OH
- 051 Columbus, OH
- 052 Wheeling, WV-OH
- 053 Pittsburgh, PA-WV
- 054 Erie, PA
- 055 Cleveland-Akron, OH-PA
- 056 Toledo, OH
- 057 Detroit-Ann Arbor-Flint, MI
- 058 Northern Michigan, MI
- 059 Green Bay, WI-MI
- 060 Appleton-Oshkosh-Neenah, WI
- 061 Traverse City, MI
- 062 Grand Rapids-Muskegon-Holland, MI
- 063 Milwaukee-Racine, WI
- 064 Chicago-Gary-Kenosha, IL-IN-WI
- 065 Elkhart-Goshen, IN-MI
- 066 Fort Wayne, IN
- 067 Indianapolis, IN-IL
- 068 Champaign-Urbana, IL
- 069 Evansville-Henderson, IN-KY-IL
- 070 Louisville, KY-IN
- 071 Nashville, TN-KY



- 072 Paducah, KY-IL
- 073 Memphis, TN-AR-MS-KY
- **074** Huntsville, AL-TN
- 075 Tupelo, MS-AL-TN
- 076 Greenville, MS
- 077 Jackson, MS-AL-LA
- **078** Birmingham, AL
- 079 Montgomery, AL
- 080 Mobile, AL
- 081 Pensacola, FL
- 082 Biloxi-Gulfport-Pascagoula, MS
- 083 New Orleans, LA-MS
- 084 Baton Rouge, LA-MS
- 085 Lafayette, LA
- 086 Lake Charles, LA
- 087 Beaumont-Port Arthur, TX
- 088 Shreveport-Bossier City, LA-AR
- 089 Monroe, LA
- **090** Little Rock-North Little Rock, AR
- **091** Fort Smith, AR-OK
- 092 Fayetteville-Springdale-Rogers, AR-MO-OK
- 093 Joplin, MO-KS-OK
- **094** Springfield, MO
- 095 Jonesboro, AR-MO
- 096 St. Louis, MO-IL
- 097 Springfield, IL-MO
- 098 Columbia, MO
- **099** Kansas City, MO-KS
- 100 Des Moines, IA-IL-MO
- 101 Peoria-Pekin, IL
- 102 Davenport-Moline-Rock Island, IA-IL
- 103 Cedar Rapids, IA
- 104 Madison, WI-IL-IA
- **105** La Crosse, WI-MN
- 106 Rochester, MN-IA-WI
- 107 Minneapolis-St. Paul, MN-WI-IA
- 108 Wausau, WI
- 109 Duluth-Superior, MN-WI
- 110 Grand Forks, ND-MN
- 111 Minot, ND

- 112 Bismarck, ND-MT-SD
- 113 Fargo-Moorhead, ND-MN
- 114 Aberdeen, SD
- 115 Rapid City, SD-MT-NE-ND
- 116 Sioux Falls, SD-IA-MN-NE
- 117 Sioux City, IA-NE-SD
- 118 Omaha, NE-IA-MO
- 119 Lincoln, NE
- 120 Grand Island, NE
- 121 North Platte, NE-CO
- 122 Wichita, KS-OK
- 123 Topeka, KS
- 124 Tulsa, OK-KS
- 125 Oklahoma City, OK
- 126 Western Oklahoma, OK
- 127 Dallas-Fort Worth, TX-AR-OK
- 128 Abilene, TX
- 129 San Angelo, TX
- 130 Austin-San Marcos, TX
- 131 Houston-Galveston-Brazoria, TX
- 132 Corpus Christi, TX
- 133 McAllen-Edinburg-Mission, TX
- 134 San Antonio, TX
- 135 Odessa-Midland, TX
- 136 Hobbs, NM-TX
- 137 Lubbock, TX
- 138 Amarillo, TX-NM
- 139 Santa Fe, NM
- 140 Pueblo, CO-NM
- 141 Denver-Boulder-Greeley, CO-KS-NE
- 142 Scottsbluff, NE-WY
- 143 Casper, WY-ID-UT
- 144 Billings, MT-WY
- 145 Great Falls, MT
- 146 Missoula, MT
- 147 Spokane, WA-ID
- 148 Idaho Falls, ID-WY
- 149 Twin Falls, ID
- 150 Boise City, ID-OR
- 151 Reno, NV-CA
- 152 Salt Lake City-Ogden, UT-ID



- **153** Las Vegas, NV-AZ-UT
- **154** Flagstaff, AZ-UT
- **155** Farmington, NM-CO
- 156 Albuquerque, NM-AZ
- 157 El Paso, TX-NM
- **158** Phoenix-Mesa, AZ-NM
- 159 Tucson, AZ
- 160 Los Angeles-Riverside-Orange County, CA-AZ
- 161 San Diego, CA
- 162 Fresno, CA
- 163 San Francisco-Oakland-San Jose, CA
- 164 Sacramento-Yolo, CA
- 165 Redding, CA-OR
- 166 Eugene-Springfield, OR-CA
- 167 Portland-Salem, OR-WA
- 168 Pendleton, OR-WA
- 169 Richland-Kennewick-Pasco, WA
- 170 Seattle-Tacoma-Bremerton, WA
- 171 Anchorage, AK
- 172 Honolulu, HI

Note: Codes are assigned, beginning with 001 in northern Maine, continuing south to Florida, then north to the Great Lakes, and continuing in

a serpentine pattern to the West Coast. Except for the Western Oklahoma economic area (126), the Northern Michigan economic area (058), and the 17 economic areas mainly corresponding to CMSA's, each economic area is named for the metropolitan area or city that is the node of its largest CEA and that is usually, but not always, the largest metropolitan area or city in the economic area. The name of each economic area includes each State that contains counties in that economic area.

Note: The following "BEA" Codes were created by the AAR/ALK processing team in order to maintain uniformity in this data field. These Codes are NOT recognized by the Department of Commerce.

- 173 Newfoundland
- 174 Nova Scotia
- 175 Prince Edward Island
- 176 New Brunswick
- 177 Quebec
- 178 Ontario
- 179 Manitoba
- 180 Saskatchewan
- 181 Alberta
- 182 British Columbia
- 183 Yukon/Northwest Territories
- 184 Puerto Rico
- 185 Mexico

Surface Transportation Codes (BEA County Listing)

Table 4-5. Surface Transportation Codes (BEA County Listing)

BEA	COUNTY	ST	BEA	COUNTY	ST	BEA	COUNTY	ST
001	AROOSTOOK	ME	003	BELKNAP	NH	003	ORANGE	VT
001	HANCOCK	ME	003	BRISTOL	MA	003	PLYMOUTH	MA
001	KENNEBEC	ME	003	BRISTOL	RI	003	PROVIDENCE	RI
001	PENOBSCOT	ME	003	CARROLL	NH	003	ROCKINGHAM	NH
001	PISCATAQUIS	ME	003	CHESHIRE	NH	003	STRAFFORD	NH
001	SOMERSET	ME	003	COOS	NH	003	SUFFOLK	MA
001	WALDO	ME	003	DUKES	MA	003	SULLIVAN	NH
001	WASHINGTON	ME	003	ESSEX	MA	003	WASHINGTON	RI
002	ANDROSCOGGIN	ME	003	ESSEX	VT	003	WINDHAM	VT
002	CUMBERLAND	ME	003	GRAFTON	NH	003	WINDSOR	VT
002	FRANKLIN	ME	003	HILLSBORO	NH	003	WORCESTER	MA
002	KNOX	ME	003	KENT	RI	004	ADDISON	VT
002	LINCOLN	ME	003	MERRIMACK	NH	004	CALEDONIA	VT
002	OXFORD	ME	003	MIDDLESEX	MA	004	CHITTENDEN	VT
002	SAGADAHOC	ME	003	NANTUCKET	MA	004	CLINTON	NY
002	YORK	ME	003	NEWPORT	RI	004	ESSEX	NY
003	BARNSTABLE	MA	003	NORFOLK	MA	004	FRANKLIN	NY



BEA 004 004 004 004	COUNTY FRANKLIN	ST VT	BEA	COUNTY	ST	BEA	COUNTY	ST
004 004			009	ELK	PA	010	WYOMING	PA
004		VI VT	009	ELK HUNTINGDON	PA PA	010	ADAMS	PA PA
	GRAND ISLE LAMOILLE	VT VT	009	JEFFERSON	PA PA	011	ADAMS CUMBERLAND	PA PA
	ORLEANS	VI VT	009	MIFFLIN	PA	011	DAUPHIN	PA
004	RUTLAND	VI VT	009	SOMERSET	PA	011	JUNIATA	PA
004	WASHINGTON	VI VT	010	BENNINGTON	VT	011	LEBANON	PA
005	ALBANY	NY	010	BERGEN	NJ	011	PERRY	PA
005	COLUMBIA	NY	010	BERKSHIRE	MA	011	YORK	PA
005	FULTON	NY	010	BRONX	NY	012	ATLANTIC	NJ
005	GREENE	NY	010	CARBON	PA	012	BERKS	PA
005	HAMILTON	NY	010	CLINTON	PA	012	BUCKS	PA
005	MONTGOMERY	NY	010	COLUMBIA	PA	012	BURLINGTON	NJ
005	RENSSELAER	NY	010	DUTCHESS	NY	012	CAMDEN	NJ
005	SARATOGA	NY	010	ESSEX	NJ	012	CAPE MAY	NJ
005	SCHENECTADY	NY	010	FAIRFIELD	CT	012	CECIL	MD
005	SCHOHARIE	NY	010	FRANKLIN	MA	012	CHESTER	PA
005	WARREN	NY	010	HAMPDEN	MA	012	CUMBERLAND	NJ
005	WASHINGTON	NY	010	HAMPSHIRE	MA	012	DELAWARE	PA
006	BROOME	NY	010	HARTFORD	СТ	012	GLOUCESTER	NJ
006	CAYUGA	NY	010	HUDSON	NJ	012	KENT	DE
006	CHENANGO	NY	010	HUNTERDON	NJ	012	LANCASTER	PA
006	CORTLAND	NY	010	KINGS	NY	012	MONTGOMERY	PA
006	DELAWARE	NY	010	LACKAWANNA	PA	012	NEW CASTLE	DE
006	HERKIMER	NY	010	LEHIGH	PA	012	PHILADELPHIA	PA
006	JEFFERSON	NY	010	LITCHFIELD	CT	012	SALEM	NJ
006	LEWIS	NY	010	LUZERNE	PA	012	SCHUYLKILL	PA
006	MADISON	NY	010	LYCOMING	PA	013	ALLEGANY	MD
006	ONEIDA	NY	010	MERCER	NJ	013	ANNE ARUNDEL	MD
006	ONONDAGA	NY	010	MIDDLESEX	СТ	013	ARLINGTON	VA
006	OSWEGO	NY	010	MIDDLESEX	NJ	013	BALT CITY	MD
006	OTSEGO	NY	010	MONMOUTH	NJ	013	BALTIMORE	MD
006	SCHUYLER	NY	010	MONROE	PA	013	BERKELEY	WV
006	ST LAWRENCE	NY	010	MONTOUR	PA	013	CALVERT	MD
006	SUSQUEHANNA	PA	010	MORRIS	NJ	013	CAROLINE	MD
006	TIOGA	NY	010	NASSAU	NY	013	CAROLINE	VA
006	TOMPKINS	NY	010	NEW HAVEN	СТ	013	CARROLL	MD
007	BRADFORD	PA	010	NEW LONDON	СТ	013	CHARLES	MD
007	CHEMUNG	NY	010	NEW YORK	NY	013	CLARKE	VA
007	GENESEE	NY	010	NORTHAMPTON	PA	013	CULPEPER	VA
007	LIVINGSTON	NY	010	NORTHUMBERLAN	PA	013	DIST OF COLUMBIA	DC
007	MONROE	NY	010	OCEAN	NJ	013	DORCHESTER	MD
007	ONTARIO	NY	010	ORANGE	NY	013	FAIRFAX	VA
007	ORLEANS	NY	010	PASSAIC	NJ	013	FAUQUIER	VA
007	SENECA	NY	010	PIKE	PA	013	FRANKLIN	PA
007 007	STEUBEN	NY	010	PUTNAM	NY	013 013	FREDERICK FREDERICK	MD
007	TIOGA WAYNE	PA NY	010 010	QUEENS RICHMOND	NY NY	013	FULTON	VA PA
007	WYOMING	NY	010		NY	013		MD
007		NY	010	ROCKLAND		013	GARRETT	WV
007	YATES ALLEGANY	NY	010	SNYDER SOMERSET	PA NJ	013	GRANT HAMPSHIRE	WV
008	CATTARAUGUS	NY	010	SUFFOLK	NY	013	HARDY	WV
008	CHAUTAUQUA	NY	010	SULLIVAN	NY	013	HARFORD	MD
008	ERIE	NY	010	SULLIVAN	PA	013	HOWARD	MD
008	MCKEAN	PA	010	SUSSEX	NJ	013	JEFFERSON	WV
008	NIAGARA	NY	010	TOLLAND	CT	013	KENT	MD
008	POTTER	PA	010	ULSTER	NY	013	KING GEORGE	VA
009	BEDFORD	PA	010	UNION	NJ	013	LOUDON	VA VA
009	BLAIR	PA	010	UNION	PA	013	MADISON	VA
009	CAMBRIA	PA	010	WARREN	NJ	013	MINERAL	WV
009	CAMERON	PA	010	WAYNE	PA	013	MONTGOMERY	MD
009	CENTRE	PA	010	WESTCHESTER	NY	013	MORGAN	WV
009	CLEARFIELD	PA	010	WINDHAM	CT	013	ORANGE	VA
					I			



	~ ~ ~ ~ ~ ~ ~ ~ ~ ~ ~ ~ ~ ~ ~ ~ ~ ~ ~ ~	~-		~~~~~	<i>c</i> =		~~~~~	
BEA 013	COUNTY PAGE	ST VA	BEA 017	COUNTY	ST NC	BEA 020	COUNTY	ST
013	PAGE PRINCE GEORGE	VA MD	017	ALLEGHANY AMHERST	VA	020	ISLE OF WIGHT JAMES CITY	VA VA
013	PRINCE GEORGE PRINCE WILLIA	VA	017	APPOMATTOX	VA VA	020	MATHEWS	VA VA
013	OUEEN ANNES	MD	017	BEDFORD	VA VA	020	NEWPORT NEWS	VA VA
013	RANDOLPH	WV	017	BOTETOURT	VA VA	020	NORFOLK	VA
013	RAPPAHANNOCK	VA	017	CAMPBELL	VA	020	PASQUOTANK	NC
013	SAINT MARYS	MD	017	CARROLL	VA	020	PERQUIMANS	NC
013	SHENANDOAH	VA	017	CRAIG	VA	020	SOUTHAMPTON	VA
013	SPOTSYLVANIA	VA	017	FLOYD	VA	020	SUFFOLK	VA
013	STAFFORD	VA	017	FRANKLIN	VA	020	SURRY	VA
013	TALBOT	MD	017	GILES	VA	020	VIRGINIA BCH	VA
013	TUCKER	WV	017	GRAYSON	VA	020	YORK	VA
013	WARREN	VA	017	HALIFAX	VA	021	BEAUFORT	NC
013	WASHINGTON	MD	017	MONROE	WV	021	CARTERET	NC
013	WESTMORELAND	VA	017	MONTGOMERY	VA	021	CRAVEN	NC
014	ACCOMACK	VA	017	PULASKI	VA	021	DARE	NC
014	NORTHAMPTON	VA	017	ROANOKE	VA	021	DUPLIN	NC
014	SOMERSET	MD	017	WYTHE	VA	021	GREENE	NC
014	SUSSEX	DE	018	ALAMANCE	NC	021	HYDE	NC
014	WICOMICO	MD	018	CASWELL	NC	021	JONES	NC
014	WORCESTER	MD	018	DAVIDSON	NC	021	LENOIR	NC
015	ALBEMARLE	VA	018	DAVIE	NC	021	MARTIN	NC
015	AMELIA	VA	018	FORSYTH	NC	021	ONSLOW	NC
015 015	BRUNSWICK BUCKINGHAM	VA VA	018 018	GUILFORD HENRY	NC VA	021 021	PAMLICO PITT	NC NC
015	CHARLES CITY	VA VA	018	MONTGOMERY	NC	021	TYRRELL	NC
015	CHARLOTTE	VA VA	018	MONTGOMERT	NC	021	WASHINGTON	NC
015	CHESTERFIELD	VA	010	PATRICK	VA	021	WAYNE	NC
015	CUMBERLAND	VA	018	PITTSYLVANIA	VA	021	BLADEN	NC
015	DINWIDDIE	VA	018	RANDOLPH	NC	022	CUMBERLAND	NC
015	ESSEX	VA	018	RICHMOND	NC	022	HOKE	NC
015	FLUVANNA	VA	018	ROCKINGHAM	NC	022	ROBESON	NC
015	GOOCHLAND	VA	018	STOKES	NC	022	SCOTLAND	NC
015	GREENE	VA	018	SURRY	NC	023	ANSON	NC
015	GREENSVILLE	VA	018	WILKES	NC	023	CABARRUS	NC
015	HANOVER	VA	018	YADKIN	NC	023	CHESTER	SC
015	HENRICO	VA	019	CHATHAM	NC	023	CHESTERFIELD	SC
015	KING > QUEEN	VA	019	DURHAM	NC	023	CLEVELAND	NC
015	KING WILLIAM	VA	019	EDGECOMBE	NC	023	GASTON	NC
015	LANCASTER	VA	019	FRANKLIN	NC	023	IREDELL	NC
015	LOUISA	VA	019	GRANVILLE	NC	023	LANCASTER	SC
015	LUNENBURG	VA	019	HALIFAX	NC	023	LINCOLN	NC
015 015	MECKLENBURG	VA VA	019 019	HARNETT	NC NC	023 023	MARLBORO	SC NC
015	MIDDLESEX NELSON	VA VA	019	JOHNSTON LEE	NC	023	MECKLENBURG ROWAN	NC
015	NEW KENT	VA VA	019	NASH	NC	023	RUTHERFORD	NC
015	NORTHUMBERLAN	VA	019	NORTHAMPTON	NC	023	STANLY	NC
015	NOTTOWAY	VA	019	ORANGE	NC	023	UNION	NC
015	POWHATAN	VA	019	PERSON	NC	023	YORK	SC
015	PRINCE EDWARD	VA	019	SAMPSON	NC	024	CALHOUN	SC
015	PRINCE GEORGE	VA	019	VANCE	NC	024	CLARENDON	SC
015	RICHMOND	VA	019	WAKE	NC	024	FAIRFIELD	SC
015	SUSSEX	VA	019	WARREN	NC	024	KERSHAW	SC
016	ALLEGHANY	VA	019	WILSON	NC	024	LEE	SC
016	AUGUSTA	VA	020	BERTIE	NC	024	LEXINGTON	SC
016	BATH	VA	020	CAMDEN	NC	024	NEWBERRY	SC
016	GREENBRIER	WV	020	CHOWAN	NC	024	ORANGEBURG	SC
016	HIGHLAND	VA	020	CURRITUCK	NC	024	RICHLAND	SC
016	PENDLETON	WV	020	GATES	NC	024	SALUDA	SC
016	POCAHONTAS	WV	020	GLOUCESTER	VA	024	SUMTER	SC
016	ROCKBRIDGE	VA	020	HAMPTON	VA	025	BRUNSWICK	NC
016	ROCKINGHAM	VA	020	HERTFORD	NC	025	COLUMBUS	NC



BEA	COUNTY	ST	BEA	COUNTY	ST	BEA	COUNTY	ST
025	DARLINGTON	SC	029	NASSAU	FL	036	GENEVA	AL
025	DILLON	SC	029	PIERCE	GA	036	HENRY	AL
025	FLORENCE	SC	029	PUTNAM	FL	036	HOLMES	FL
025	GEORGETOWN	SC	029	SAINT JOHNS	FL	036	HOUSTON	AL
025	HORRY	SC	029	SUWANNEE	FL	036	QUITMAN	GA
025	MARION	SC	029	UNION	FL	036	WASHINGTON	FL
025	NEW HANOVER	NC	029	WARE	GA	037	BAKER	GA
025	PENDER	NC	029	BREVARD	FL	037	BEN HILL	GA
025	WILLIAMSBURG	SC	030	CITRUS	FL	037	BERRIEN	GA GA
025	BERKELEY	SC	030	FLAGLER	FL	037	BROOKS	GA GA
026		SC	030	-		037		GA GA
	CHARLESTON			HARDEE	FL		CALHOUN	
026	COLLETON DORCHESTER	SC	030	HIGHLANDS	FL	037	CLAY	GA
026		SC	030	LAKE	FL	037	COLQUITT	GA
027	AIKEN	SC	030	MARION	FL	037	COOK	GA
027	ALLENDALE	SC	030	ORANGE	FL	037	DOUGHERTY	GA
027	BAMBERG	SC	030	OSCEOLA	FL	037	ECHOLS	GA
027	BARNWELL	SC	030	POLK	FL	037	IRWIN	GA
027	BURKE	GA	030	SEMINOLE	FL	037	LANIER	GA
027	COLUMBIA	GA	030	SUMTER	FL	037	LEE	GA
027	EDGEFIELD	SC	030	VOLUSIA	FL	037	LOWNDES	GA
027	GLASCOCK	GA	031	BROWARD	FL	037	MITCHELL	GA
027	JEFFERSON	GA	031	DADE	FL	037	RANDOLPH	GA
027	JENKINS	GA	031	GLADES	FL	037	TERRELL	GA
027	LINCOLN	GA	031	HENDRY	FL	037	TIFT	GA
027	MCDUFFIE	GA	031	INDIAN RIVER	FL	037	TURNER	GA
027	RICHMOND	GA	031	MARTIN	FL	037	WORTH	GA
027	WARREN	GA	031	MONROE	FL	038	APPLING	GA
027	WILKES	GA	031	OKEECHOBEE	FL	038	BALDWIN	GA
028	BEAUFORT	SC	031	PALM BEACH	FL	038	BIBB	GA
028	BRYAN	GA	031	SAINT LUCIEN	FL	038	BLECKLEY	GA
028	BULLOCH	GA	032	COLLIER	FL	038	CRAWFORD	GA
028	CANDLER	GA	032	LEE	FL	038	CRISP	GA
028	CHATHAM	GA	033	CHARLOTTE	FL	038	DODGE	GA
028	EFFINGHAM	GA	033	DE SOTO	FL	038	DOOLY	GA
028	EVANS	GA	033	MANATEE	FL	038	EMANUEL	GA
028	HAMPTON	SC	033	SARASOTA	FL	038	HANCOCK	GA
028	JASPER	SC	034	HERNANDO	FL	038	HOUSTON	GA
028	LIBERTY	GA	034	HILLSBOROUGH	FL	038	JEFF DAVIS	GA
028	LONG	GA	034	PASCO	FL	038	JOHNSON	GA
028	SCREVEN	GA	034	PINELLAS	FL	038	JONES	GA
028	TATTNALL	GA	035	BAY	FL	038	LAURENS	GA
028	WAYNE	GA	035	CALHOUN	FL	038	MACON	GA
029	ALACHUA	FL	035	DECATUR	GA	038	MONROE	GA
029	ATKINSON	GA	035	EARLY	GA	038	MONTGOMERY	GA
029	BACON	GA	035	FRANKLIN	FL	038	PEACH	GA
029	BAKER	FL	035	GADSDEN	FL	038	PULASKI	GA
029	BRADFORD	FL	035	GRADY	GA	038	PUTNAM	GA
029	BRANTLEY	GA	035	GULF	FL	038	SCHLEY	GA
029	CAMDEN	GA	035	JACKSON	FL	038	SUMTER	GA
029	CHARLTON	GA	035	JEFFERSON	FL	038	TAYLOR	GA
029 029	CLAY	FL GA	035 035	LEON	FL	038 038	TELFAIR	GA GA
	CLINCH			LIBERTY	FL		TOOMBS	
029	COFFEE	GA	035	MADISON	FL	038	TREUTLEN	GA
029	COLUMBIA	FL	035	MILLER	GA	038	TWIGGS	GA
029	DIXIE	FL	035	SEMINOLE	GA	038	WASHINGTON	GA
029	DUVAL	FL	035	TAYLOR	FL	038	WHEELER	GA
029	GILCHRIST	FL	035	THOMAS	GA	038	WILCOX	GA
029	GLYNN	GA	035	WAKULLA	FL	038	WILKINSON	GA
029	HAMILTON	FL	036	BARBOUR	AL	039	CHATTAHOOCHEE	GA
029	LAFAYETTE	FL	036	COFFEE	AL	039	CLAY	AL
029	LEVY	FL	036	COVINGTON	AL	039	COOSA	AL
029	MCINTOSH	GA	036	DALE	AL	039	HARRIS	GA



BEA	COUNTY	ST	BEA	COUNTY	ST	BEA	COUNTY	ST
039	LEE	AL	040	RANDOLPH	AL	045	HAWKINS	TN
039	MACON	AL	040	ROCKDALE	GA	045	SCOTT	VA
039	MARION	GA	040	SPALDING	GA	045	SMYTH	VA VA
039	MUSCOGEE	GA	040	STEPHENS	GA	045	SULLIVAN	TN
039	RUSSELL	AL	040	TALBOT	GA	045	UNICOI	TN
039	STEWART	GA	040	TALIAFERRO	GA	045	WASHINGTON	TN
039	TALLAPOOSA	AL	040	TOWNS	GA	045	WASHINGTON	VA
039	WEBSTER	GA	040	TROUP	GA	046	ALEXANDER	NC
040	BANKS	GA	040	UNION	GA	046	ASHE	NC
040	BARROW	GA	040	UPSON	GA	046	AVERY	NC
040	BARTOW	GA	040	WALTON	GA	046	BURKE	NC
040	BUTTS	GA	040	WHITE	GA	046	CALDWELL	NC
040	CARROLL	GA	040	WHITFIELD	GA	046	CATAWBA	NC
040	CHAMBERS	AL	041	ABBEVILLE	SC	046	JOHNSON	TN
040	CHATTOOGA	GA	041	ANDERSON	SC	046	MCDOWELL	NC
040	CHEROKEE	AL	041	CHEROKEE	SC	046	MITCHELL	NC
040	CHEROKEE	GA	041	GREENVILLE	SC	046	WATAUGA	NC
040	CHEROKEE	NC	041	GREENWOOD	SC	046	YANCEY	NC
040	CLARKE	GA	041	LAURENS	SC	047	ADAIR	KY
040	CLAY	NC	041	MCCORMICK	SC	047	ANDERSON	KY
040	CLAYTON	GA	041	OCONEE	SC	047	BATH	KY
040	CLEBURNE	AL	041	PICKENS	SC	047	BELL	KY
040	COBB	GA	041	POLK	NC	047	BLAND	VA
040	COWETA	GA	041	SPARTANBURG	SC	047	BOURBON	KY
040	DAWSON	GA	041	UNION	SC	047	BOYLE	KY
040	DE KALB	GA	042	BUNCOMBE	NC	047	BREATHITT	KY
040	DOUGLAS	GA	042	HAYWOOD	NC	047	BUCHANAN	VA
040	ELBERT	GA	042	HENDERSON	NC	047	CASEY	KY
040	FANNIN	GA	042	JACKSON	NC	047	CLAIBORNE	TN
040	FAYETTE	GA	042	MADISON	NC	047	CLARK	KY
040	FLOYD	GA	042	SWAIN	NC	047	CLAY	KY
040	FORSYTH	GA	042	TRANSYLVANIA	NC	047	CLINTON	KY
040	FRANKLIN	GA	043	BLEDSOE	TN	047	DICKENSON	VA
040	FULTON	GA	043	BRADLEY	TN	047	ESTILL	KY
040	GILMER	GA	043	CATOOSA	GA	047	FAYETTE	KY
040	GORDON	GA	043	DADE	GA	047	FLEMING	KY
040	GRAHAM	NC	043	HAMILTON	TN	047	FLOYD	KY
040	GREENE	GA	043	MARION	TN	047	FRANKLIN	KY
040	GWINNETT	GA	043	MCMINN	TN	047	GARRARD	KY
040	HABERSHAM	GA	043	MEIGS	TN	047	GREEN	KY
040	HALL	GA	043	MONROE	TN	047	HARLAN	KY
040	HARALSON	GA	043	POLK	TN	047	HARRISON	KY
040	HART	GA	043	RHEA	TN	047	JACKSON	KY
040	HEARD	GA	043	SEQUATCHIE	TN	047	JESSAMINE	KY
040	HENRY	GA	043	WALKER	GA	047	JOHNSON	KY
040	JACKSON	GA	044	ANDERSON	TN	047	KNOTT	KY
040	JASPER	GA	044	BLOUNT	TN	047	KNOX	KY
040	LAMAR	GA	044	CAMPBELL	TN	047	LAUREL	ΚY
040	LUMPKIN	GA	044	COCKE	TN	047	LAWRENCE	ΚY
040	MACON	NC	044	GRAINGER	TN	047	LEE	ΚY
040	MADISON	GA	044	HAMBLEN	TN	047	LEE	VA
040	MERIWETHER	GA	044	HANCOCK	TN	047	LESLIE	ΚY
040	MORGAN	GA	044	JEFFERSON	TN	047	LETCHER	KY
040	MURRAY	GA	044	KNOX	TN	047	LINCOLN	KY
040	NEWTON	GA	044	LOUDON	TN	047	MADISON	KY
040	OCONEE	GA	044	MORGAN	TN	047	MAGOFFIN	KY
040	OGLETHORPE	GA	044	ROANE	TN	047	MARTIN	KY
040	PAULDING	GA	044	SCOTT	TN	047	MCCREARY	KY
040	PICKENS	GA	044	SEVIER	TN	047	MCDOWELL	WV
040	PIKE	GA	044	UNION	TN	047	MENIFEE	KY
040	POLK	GA	045	CARTER	TN	047	MERCER	KY
040	RABUN	GA	045	GREENE	TN	047	MERCER	WV



BEA	COUNTY	ST	BEA	COUNTY	ST	BEA	COUNTY	ST
047	MINGO	WV	049	CLINTON	OH	053	DODDRIDGE	WV
047	MONTGOMERY	KY	049	DEARBORN	IN	053	FAYETTE	PA
047	MORGAN	KY	049	FRANKLIN	IN	053	GREENE	PA
047	NICHOLAS	KY	049	GALLATIN	KY	053	HARRISON	WV
047	OWEN	KY	049	GRANT	KY	053	INDIANA	PA
047	OWSLEY	KY	049	HAMILTON	OH	053	LAWRENCE	PA
047	PERRY	KY	049	HIGHLAND	OH	053	LEWIS	WV
047	PIKE	KY	049	KENTON	KY	053	MARION	WV
047	POWELL	KY	049	LEWIS	KY	053	MONONGALIA	WV
047	PULASKI	KY	049	MASON	KY	053	PRESTON	WV
047	ROBERTSON	KY	049	OHIO	IN	053	TAYLOR	WV
047	ROCKCASTLE	KY	049	PENDLETON	KY	053	UPSHUR	WV
047	ROWAN	KY	049	RIPLEY	IN	053	WASHINGTON	PA
047	RUSSELL	KY	049	SWITZERLAND	IN	053	WESTMORELAND	PA
047	RUSSELL	VA	049	WARREN	OH	054	CLARION	PA
047	SCOTT	KY	050	CHAMPAIGN	OH	054	CRAWFORD	PA
047	TAYLOR	KY	050	CLARK	OH	054	ERIE	PA
047	TAZEWELL	VA	050	DARKE	OH	054	FOREST	PA
047	WAYNE	KY	050	GREENE	OH	054	VENANGO	PA
047	WHITLEY	KY	050	MIAMI	OH	054	WARREN	PA
047	WISE	VA	050	MONTGOMERY	OH	055	ASHLAND	OH
047	WOLFE	KY	050	PREBLE	OH	055	ASHTABULA	OH
047	WOODFORD	KY	050	SHELBY	OH	055	CARROLL	OH
048	BOONE	WV	051	ATHENS	OH	055	COLUMBIANA	OH
040	BOYD	KY	051	COSHOCTON	OH	055	CRAWFORD	OH
048	BRAXTON	WV	051	DELAWARE	OH	055	CUYAHOGA	OH
048	CABELL	WV	051	FAIRFIELD	OH	055	ERIE	OH
048	CALHOUN	WV	051	FAYETTE	OH	055	GEAUGA	OH
048	CARTER	KY	051	FRANKLIN	OH	055	HARRISON	OH
048	CLAY	WV	051	GUERNSEY	OH	055	HOLMES	OH
048	ELLIOTT	KY	051	HOCKING	OH	055	HURON	OH
048	FAYETTE	WV	051	JACKSON	OH	055	LAKE	OH
048	GALLIA	OH	051	KNOX	OH	055	LORAIN	OH
048	GILMER	WV	051	LICKING	OH	055	MAHONING	OH
048	GREENUP	KY	051	LOGAN	OH	055	MEDINA	OH
048	JACKSON	WV	051	MADISON	OH	055	MERCER	PA
048	KANAWHA	WV	051	MARION	OH	055	PORTAGE	OH
048	LAWRENCE	OH	051	MORGAN	ОН	055	RICHLAND	OH
048	LINCOLN	WV	051	MORROW	OH	055	STARK	OH
048	LOGAN	WV	051	MUSKINGUM	OH	055	SUMMIT	OH
048	MASON	WV	051	NOBLE	OH	055	TRUMBULL	OH
048	MEIGS	OH	051	PERRY	OH	055	TUSCARAWAS	OH
048	NICHOLAS	WV	051	PICKAWAY	OH	055	WAYNE	OH
048	PLEASANTS	WV	051	PIKE	OH	056	ALLEN	OH
048	PUTNAM	WV	051	ROSS	OH	056	AUGLAIZE	OH
048	RALEIGH	WV	051	SCIOTO	OH	056	DEFIANCE	OH
048	RITCHIE	WV	051	UNION	OH	056	FULTON	OH
048	ROANE	WV	051	VINTON	OH	056	HANCOCK	OH
048	SUMMERS	WV	052	BELMONT	OH	056	HARDIN	OH
048	WASHINGTON	OH	052	BROOKE	WV	056	HENRY	OH
048	WAYNE	WV	052	HANCOCK	WV	056	LUCAS	OH
048	WEBSTER	WV	052	JEFFERSON	OH	056	MERCER	OH
048	WIRT	WV	052	MARSHALL	WV	056	OTTAWA	OH
048	WOOD	WV	052	MONROE	OH	056	PAULDING	OH
048	WYOMING	WV	052	OHIO	WV	056	PUTNAM	OH
049	ADAMS	OH	052	TYLER	WV	056	SANDUSKY	OH
049	BOONE	КY	052	WETZEL	WV	056	SENECA	OH
049	BRACKEN	ΚY	053	ALLEGHENY	PA	056	VAN WERT	OH
049	BROWN	OH	053	ARMSTRONG	PA	056	WILLIAMS	OH
049	BUTLER	OH	053	BARBOUR	WV	056	WOOD	OH
049	CAMPBELL	КY	053	BEAVER	PA	056	WYANDOT	OH
049	CLERMONT	OH	053	BUTLER	PA	057	ALCONA	MI
					•			



BEA	COUNTY	ST	BEA	COUNTY	ST	BEA	COUNTY	ST
057	ARENAC	MI	059	SHAWANO	WI	064	LIVINGSTON	IL
057	BAY	MI	060	CALUMET	WI	064	MCHENRY	IL
057	CLARE	MI	060	OUTAGAMIE	WI	064	MCLEAN	IL
057	CLINTON	MI	060	WAUPACA	WI	064	NEWTON	IN
057 057	EATON	MI	060	WAUSHARA	WI	064	OGLE	IL
057	GENESEE	MI	060	WINNEBAGO	WI	064	PORTER	IN
057	GLADWIN	MI	061 061	ANTRIM	MI	064 064	PUTNAM	IL
057	GRATIOT HILLSDALE	MI MI	061	BENZIE GRAND TRAVERS	MI MI	064 064	ROCK STEPHENSON	WI IL
057	HURON	MI MI	061	KALKASKA	MI	064	WILL	IL
057	INGHAM	MI MI	061	LAKE	MI	064	WINNEBAGO	IL
057	IOSCO	MI MI	061	LEELANAU	MI	065	BERRIEN	MI
057	ISABELLA	MI MI	061	MANISTEE	MI	065	CASS	MI MI
057	JACKSON	MI	061	MASON	MI	065	ELKHART	IN
057	LAPEER	MI	061	MISSAUKEE	MI	065	FULTON	IN
057	LENAWEE	MI	061	OSCEOLA	MI	065	KOSCIUSKO	IN
057	LIVINGSTON	MI	061	WEXFORD	MI	065	LAGRANGE	IN
057	MACOMB	MI	062	ALLEGAN	MI	065	MARSHALL	IN
057	MIDLAND	MI	062	BARRY	MI	065	PULASKI	IN
057	MONROE	MI	062	BRANCH	MI	065	SAINT JOSEPH	MI
057	OAKLAND	MI	062	CALHOUN	MI	065	ST JOSEPH	IN
057	OGEMAW	MI	062	IONIA	MI	065	STARKE	IN
057	SAGINAW	MI	062	KALAMAZOO	MI	066	ADAMS	IN
057	SAINT CLAIR	MI	062	KENT	MI	066	ALLEN	IN
057	SANILAC	MI	062	MECOSTA	MI	066	BLACKFORD	IN
057	SHIAWASSEE	MI	062	MONTCALM	MI	066	DE KALB	IN
057	TUSCOLA	MI	062	MUSKEGON	MI	066	GRANT	IN
057	WASHTENAW	MI	062	NEWAYGO	MI	066	HUNTINGTON	IN
057	WAYNE	MI	062	OCEANA	MI	066	JAY	IN
058	ALPENA	MI	062	OTTAWA	MI	066	NOBLE	IN
058	CHARLEVOIX	MI	062	VAN BUREN	MI	066	STEUBEN	IN
058	CHEBOYGAN	MI	063	DODGE	WI	066	WABASH	IN
058	CHIPPEWA	MI	063	FOND DU LAC	WI	066	WELLS	IN
058	CRAWFORD	MI	063	GREEN LAKE	WI	066	WHITLEY	IN
058	EMMET	MI	063	JEFFERSON	WI	067	BARTHOLOMEW	IN
058	LUCE	MI	063	MANITOWOC	WI	067	BENTON	IN
058	MACKINAC	MI	063	MILWAUKEE	WI	067	BOONE	IN
058	MONTMORENCY	MI	063	OZAUKEE	WI	067	BROWN	IN
058	OSCODA	MI	063	RACINE	WI	067	CARROLL	IN
058	OTSEGO	MI	063	SHEBOYGAN	WI	067	CASS	IN
058	PRESQUE ISLE	MI	063	WALWORTH	WI	067	CLARK	IL
058	ROSCOMMON	MI	063	WASHINGTON	WI	067	CLAY	IN
059	ALGER	MI	063	WAUKESHA	WI	067	CLINTON	IN
059	BARAGA	MI	064	BOONE	IL	067	DECATUR	IN
059	BROWN	ΠM	064	BUREAU	IL	067	DELAWARE	IN
059	DELTA	MI	064	CARROLL	IL	067	FAYETTE	IN
059	DICKINSON	MI	064	COOK	IL	067	FOUNTAIN	IN
059	DOOR	ΜI	064	DE KALB	IL	067	GREENE	IN
059	FLORENCE	ΜI	064	DE WITT	IL	067	HAMILTON	IN
059	GOGEBIC	MI	064	DU PAGE	IL	067	HANCOCK	IN
059	HOUGHTON	MI	064	GRUNDY	IL	067	HENDRICKS	IN
059	IRON	MI	064	IROQUOIS	IL	067	HENRY	IN
059	IRON	WI	064	JASPER	IN	067	HOWARD	IN
059	KEWAUNEE	WI	064	KANE	IL	067	JACKSON	IN
059	KEWEENAW	MI	064	KANKAKEE	IL	067	JENNINGS	IN
059	MARINETTE	WI	064	KENDALL	IL	067	JOHNSON	IN
059	MARQUETTE	MI	064	KENOSHA	WI	067	LAWRENCE	IN
059	MENOMINEE	MI	064	LA PORTE	IN	067	MADISON	IN
059	MENOMINEE	WI	064	LA SALLE	IL	067	MARION	IN
059	OCONTO	WI	064	LAKE	IL	067	MIAMI	IN
059	ONTONAGON	MI	064	LAKE	IN	067	MONROE	IN
059	SCHOOLCRAFT	MI	064	LEE	IL	067	MONTGOMERY	IN



BEA	COUNTY	ST	BEA	COUNTY	ST	BEA	COUNTY	ST
067	MORGAN	IN	070	CARROLL	KY	071	SMITH	TN
067	ORANGE	IN	070	CLARK	IN	071	STEWART	TN
067	OWEN	IN	070	CRAWFORD	IN	071	SUMNER	TN
067	PARKE	IN	070	FLOYD	IN	071	TODD	KY
067	PUTNAM	IN	070	GRAYSON	ΚY	071	TRIGG	KY
067	RANDOLPH	IN	070	HARDIN	КY	071	TROUSDALE	TN
067	RUSH	IN	070	HARRISON	IN	071	VAN BUREN	TN
067	SHELBY	IN	070	HENRY	ΚY	071	WARREN	KY
067	SULLIVAN	IN	070	JEFFERSON	IN	071	WARREN	TN
067	TIPPECANOE	IN	070	JEFFERSON	КY	071	WAYNE	TN
067	TIPTON	IN	070	LARUE	КY	071	WHITE	TN
067	UNION	IN	070	MARION	КY	071	WILLIAMSON	TN
067	VERMILLION	IN	070	MEADE	КY	071	WILSON	TN
067	VIGO	IN	070	NELSON	КY	072	BALLARD	KY
067	WARREN	IN	070	OLDHAM	KY	072	CALDWELL	KY
067	WAYNE	IN	070	SCOTT	IN	072	CALLOWAY	KY
067	WHITE	IN	070	SHELBY	KY	072	CARLISLE	KY
068	CHAMPAIGN	IL	070	SPENCER	КY	072	GRAVES	КY
068	CLAY	IL	070	TRIMBLE	КY	072	LIVINGSTON	КY
068	COLES	IL	070	WASHINGTON	IN	072	LYON	KY
068	CUMBERLAND	IL	070	WASHINGTON	KY	072	MARSHALL	KY
068	DOUGLAS	IL	071	ALLEN	KY	072	MASSAC	IL
068	EDGAR	IL	071	BARREN	KY	072	MCCRACKEN	KY
068	EFFINGHAM	IL	071	BEDFORD	TN	073	BENTON	MS
068	FAYETTE	IL	071	BUTLER	KY	073	BENTON	TN
068	FORD	IL	071	CANNON	TN	073	CARROLL	TN
068 068	JASPER	IL	071	CHEATHAM	TN	073	CHESTER	TN
	MACON	IL IL	071 071	CHRISTIAN CLAY	KY	073 073	CRITTENDEN	AR TN
068 068	MOULTRIE PIATT	IL	071	COFFEE	TN	073	CROCKETT CROSS	
068	SHELBY	IL	071	CUMBERLAND	TN KY	073	DE SOTO	AR MS
068	VERMILION	IL	071	CUMBERLAND	TN	073	DECATUR	TN
069	CRAWFORD	IL	071	DAVIDSON	TN	073	DYER	TN
069	CRITTENDEN	KY	071	DEKALB	TN	073	FAYETTE	TN
069	DAVIESS	IN	071	DICKSON	TN	073	FULTON	KY
069	DAVIESS	KY	071	EDMONSON	KY	073	GIBSON	TN
069	DUBOIS	IN	071	FENTRESS	TN	073	HARDEMAN	TN
069	EDWARDS	IL	071	FRANKLIN	TN	073	HAYWOOD	TN
069	GIBSON	IN	071	GILES	TN	073	HENDERSON	TN
069	HANCOCK	KY	071	GRUNDY	TN	073	HENRY	TN
069	HENDERSON	KY	071	HART	KY	073	HICKMAN	KY
069	HOPKINS	KY	071	HICKMAN	TN	073	LAFAYETTE	MS
069	KNOX	IN	071	HOUSTON	TN	073	LAKE	TN
069	LAWRENCE	IL	071	HUMPHREYS	TN	073	LAUDERDALE	TN
069	MARTIN	IN	071	JACKSON	TN	073	LEE	AR
069	MCLEAN	KY	071	LAWRENCE	TN	073	MADISON	TN
069	MUHLENBERG	KY	071	LEWIS	TN	073	MARSHALL	MS
069	OHIO	KY	071	LOGAN	KY	073	OBION	TN
069	PERRY	IN	071	MACON	TN	073	PANOLA	MS
069	PIKE	IN	071	MARSHALL	TN	073	PHILLIPS	AR
069	POSEY	IN	071	MAURY	TN	073	QUITMAN	MS
069	RICHLAND	IL	071	METCALFE	KY	073	SHELBY	TN
069	SPENCER	IN	071	MONROE	KY	073	ST FRANCIS	AR
069	UNION	KY	071	MONTGOMERY	TN	073	TATE	MS
069	VANDERBURGH	IN	071	MOORE	TN	073	TIPTON	TN
069	WABASH	IL	071	OVERTON	TN	073	TUNICA	MS
069	WARRICK	IN	071	PERRY	TN	073	WEAKLEY	TN
069	WAYNE	IL	071	PICKETT	TN	073	YALOBUSHA	MS
069	WEBSTER	KY	071	PUTNAM	TN	074	COLBERT	AL
069	WHITE	IL	071	ROBERTSON	TN	074	DE KALB	AL
070	BRECKINRIDGE	KY	071	RUTHERFORD	TN	074	ETOWAH	AL
070	BULLITT	KY	071	SIMPSON	KY	074	FRANKLIN	AL
	· ·				1			



BEA	COUNTY	ST	BEA	COUNTY	ST	BEA	COUNTY	ST
074	JACKSON	AL	077	KEMPER	MS	082	HANCOCK	MS
074	LAUDERDALE	AL	077	LAMAR	MS	082	HARRISON	MS
074 074	LAWRENCE LIMESTONE	AL AL	077 077	LAUDERDALE	MS	082 082	JACKSON STONE	MS MS
074	LINCOLN	AL TN	077	LAWRENCE LEAKE	MS MS	082	JEFFERSON	MS LA
074	MADISON	AL	077	LINCOLN	MS	083	LAFOURCHE	LA
074	MARSHALL	AL	077	MADISON	LA	083	ORLEANS	LA
074	MORGAN	AL	077	MADISON	MS	083	PEARL RIVER	MS
075	ALCORN	MS	077	MARENGO	AL	083	PLAOUEMINES	LA
075	CALHOUN	MS	077	MARION	MS	083	ST BERNARD	LA
075	CHICKASAW	MS	077	NESHOBA	MS	083	ST CHARLES	LA
075	CHOCTAW	MS	077	NEWTON	MS	083	ST JAMES	LA
075	CLAY	MS	077	PERRY	MS	083	ST JOHN	LA
075	GRENADA	MS	077	PIKE	MS	083	ST TAMMANY	LA
075	HARDIN	TN	077	RANKIN	MS	083	TANGIPAHOA	LA
075	ITAWAMBA	MS	077	SCOTT	MS	083	TERREBONNE	LA
075	LAMAR	AL	077	SIMPSON	MS	083	WASHINGTON	LA
075	LEE	MS	077	SMITH	MS	084	ASCENSION	LA
075	LOWNDES	MS	077	SUMTER	AL	084	ASSUMPTION	LA
075	MCNAIRY	TN	077	TENSAS	LA	084	E BATON ROUGE	LA
075	MONROE	MS	077	WALTHALL	MS	084	EAST FELICIAN	LA
075	MONTGOMERY	MS	077	WARREN	MS	084	IBERVILLE	LA
075	NOXUBEE	MS	077	WAYNE	MS	084	LIVINGSTON	LA
075	OKTIBBEHA	MS	077	YAZOO	MS	084	POINTE COUPEE	LA
075	PICKENS	AL	078	BIBB	AL	084	ST HELENA	LA
075	PONTOTOC	MS	078	BLOUNT	AL	084	W BATON ROUGE	LA
075	PRENTISS	MS	078	CALHOUN	AL	084	WEST FELICIAN	LA
075	TIPPAH	MS	078	CHILTON	AL	084	WILKINSON	MS
075	TISHOMINGO	MS	078	CULLMAN	AL	085	ACADIA	LA
075	UNION	MS	078	FAYETTE	AL	085	EVANGELINE	LA
075	WEBSTER	MS	078	HALE	AL	085	IBERIA	LA
075	WINSTON	MS	078	JEFFERSON	AL	085	LAFAYETTE	LA
076	BOLIVAR	MS	078	MARION	AL	085	ST LANDRY	LA
076	CARROLL	MS	078	SHELBY	AL	085	ST MARTIN	LA
076	COAHOMA	MS	078	ST CLAIR	AL	085	ST MARY	LA
076	HUMPHREYS	MS	078	TALLADEGA	AL	085	VERMILION	LA
076	ISSAQUENA	MS	078	TUSCALOOSA	AL	086	ALLEN	LA
076	LEFLORE	MS	078	WALKER	AL	086	AVOYELLES	LA
076	SHARKEY	MS	078	WINSTON	AL	086	BEAUREGARD	LA
076	SUNFLOWER	MS	079	AUTAUGA	AL	086	CALCASIEU	LA
076	TALLAHATCHIE	MS	079	BULLOCK	AL	086	CAMERON	LA
076	WASHINGTON	MS	079	BUTLER	AL	086	GRANT	LA
077	ADAMS	MS	079	CRENSHAW	AL	086	JEFF DAVIS	LA
077	AMITE	MS	079	DALLAS	AL	086	LA SALLE	LA
077	ATTALA	MS	079	ELMORE	AL	086	RAPIDES	LA
077 077	CATAHOULA CHOCTAW	LA	079 079	LOWNDES MONTGOMERY	AL	086 087	VERNON	LA TX
077		AL MS	079		AL	087	HARDIN	TX
077	CLAIBORNE CLARKE	MS MS	079	PERRY	AL AL	087	JASPER	TX
077	CONCORDIA	LA	079	PIKE BALDWIN	AL	087	JEFFERSON NEWTON	TX
077	COPIAH	MS	080	CLARKE	AL	087	ORANGE	TX
077	COVINGTON	MS MS	080	CONECUH	AL	087	TYLER	TX
077	FORREST	MS	080	ESCAMBIA	AL	088	BIENVILLE	LA
077	FRANKLIN	MS MS	080	MOBILE	AL	088	BOSSIER	LA LA
077	GREENE	MS AL	080	MONROE	AL	088	CADDO	LA LA
077	GREENE	MS	080	WASHINGTON	AL	088	CLAIBORNE	LA LA
077	HINDS	MS MS	080	WILCOX	AL	088	COLUMBIA	AR
077	HOLMES	MS MS	080	ESCAMBIA	FL	088	DE SOTO	LA
	JASPER	MS MS	081	OKALOOSA	FL	088	LAFAYETTE	AR
077	01101 DIV							
077 077	JEFFERSON	M.S	0.81	SANTA ROSA	. 174	088	NATCHITOCHES	Т.Д
077 077 077	JEFFERSON JEFFERSON DAV	MS MS	081 081	SANTA ROSA WALTON	FL FL	088 088	NATCHITOCHES RED RIVER	LA LA



		0.77		COUNTRY	0.00		COUNTRY	
BEA	COUNTY	ST	BEA	COUNTY	ST	BEA	COUNTY	ST
088	WEBSTER	LA	091	FRANKLIN	AR	096	CLINTON	IL
088	WINN	LA	091	HASKELL	OK	096	CRAWFORD	MO
089	CALDWELL	LA	091	LATIMER	OK	096	FRANKLIN	IL
089	EAST CARROLL	LA	091	LE FLORE	OK	096	FRANKLIN	MO
089	FRANKLIN	LA	091	LOGAN	AR	096	GALLATIN	IL
089	JACKSON	LA	091	SCOTT	AR	096	GASCONADE	MO
089								
	LINCOLN	LA	091	SEBASTIAN	AR	096	HAMILTON	IL
089	MOREHOUSE	LA	091	SEQUOYAH	OK	096	HARDIN	IL
089	OUACHITA	LA	092	ADAIR	OK	096	IRON	MO
089	RICHLAND	LA	092	BENTON	AR	096	JACKSON	IL
089	UNION	LA	092	DELAWARE	OK	096	JEFFERSON	IL
089	WEST CARROLL	LA	092	MADISON	AR	096	JEFFERSON	MO
090	ARKANSAS	AR	092	MCDONALD	MO	096	JERSEY	IL
090	ASHLEY	AR	092	WASHINGTON	AR	096	JOHNSON	IL
090	BAXTER	AR	093	BARTON	MO	096	LINCOLN	MO
090	BOONE	AR	093	CHEROKEE	KS	096	MACOUPIN	IL
090	BRADLEY	AR	093	CRAWFORD	KS	096	MADISON	IL
090	CALHOUN	AR	093	JASPER	MO	096	MADISON	MO
090	CARROLL	AR	093	NEWTON	MO	096	MARION	IL
090	CHICOT	AR	093	OTTAWA	OK	096	MISSISSIPPI	MO
090	CLARK	AR	094	BARRY	MO	096	MONROE	IL
090	CLEBURNE	AR	094	CAMDEN	MO	096	MONTGOMERY	MO
090	CLEVELAND	AR	094	CHRISTIAN	MO	096	NEW MADRID	MO
090	CONWAY	AR	094	DADE	MO	096	PERRY	IL
090	DALLAS	AR	094	DALLAS	MO	096	PERRY	MO
090	DESHA	AR	094	DENT	MO	096	PIKE	MO
090	DREW	AR	094	DOUGLAS	MO	096	POPE	IL
090	FAULKNER	AR	094	GREENE	MO	096	PULASKI	IL
090			094					
	FULTON	AR		HICKORY	MO	096	RANDOLPH	IL
090	GARLAND	AR	094	HOWELL	MO	096	REYNOLDS	MO
090	GRANT	AR	094	LACLEDE	MO	096	RIPLEY	MO
090	HEMPSTEAD	AR	094	LAWRENCE	MO	096	SALINE	IL
090	HOT SPRING	AR	094	MARIES	MO	096	SCOTT	MO
090	HOWARD	AR	094	MILLER	MO	096	ST CHARLES	MO
090	INDEPENDENCE	AR	094	MORGAN	MO	096	ST CLAIR	IL
090	IZARD	AR	094	OREGON	MO	096	ST FRANCOIS	MO
090								
	JACKSON	AR	094	OZARK	MO	096	ST LOUIS	MO
090	JEFFERSON	AR	094	PHELPS	MO	096	ST LOUIS CITY	MO
090	JOHNSON	AR	094	POLK	MO	096	STE GENEVIEVE	MO
090	LINCOLN	AR	094	PULASKI	MO	096	STODDARD	MO
090	LONOKE	AR	094	SHANNON	MO	096	UNION	IL
090	MARION	AR	094	STONE	MO	096	WARREN	MO
090	MONROE	AR	094	TANEY	MO	096	WASHINGTON	IL
090	MONTGOMERY	AR	094	TEXAS	MO	096	WASHINGTON	MO
090	NEVADA	AR	094	WEBSTER	MO	096	WAYNE	MO
090	NEWTON	AR	094	WRIGHT	MO	096	WILLIAMSON	IL
090	OUACHITA	AR	095	CLAY	AR	097	ADAMS	IL
090	PERRY	AR	095	CRAIGHEAD	AR	097	BROWN	IL
090	PIKE	AR	095	DUNKLIN	MO	097	CASS	IL
090	POPE	AR	095	GREENE	AR	097	CHRISTIAN	IL
090	PRAIRIE	AR	095	LAWRENCE	AR	097	GREENE	IL
090	PULASKI	AR	095	MISSISSIPPI	AR	097	LEWIS	MO
090	SALINE	AR	095	PEMISCOT	MO	097	LOGAN	IL
090	SEARCY	AR	095	POINSETT	AR	097	MARION	MO
090	SHARP	AR	095	RANDOLPH	AR	097	MENARD	IL
090	STONE	AR	096	ALEXANDER	IL	097	MONTGOMERY	IL
090	UNION	AR	096	BOLLINGER	MO	097	MORGAN	IL
090	VAN BUREN	AR	096	BOND	IL	097	PIKE	IL
090	WHITE	AR	096	BUTLER	MO	097	RALLS	MO
090	WOODRUFF	AR	096	CALHOUN	IL	097	SANGAMON	IL
090	YELL	AR		CAPE GIRARDEA	MO	097	SCHUYLER	IL
091	CRAWFORD	AR	096	CARTER	MO	097	SCOTT	IL
		•						



BEA	COUNTY	ST	BEA	COUNTY	ST	BEA	COUNTY	ST
098	AUDRAIN	MO	100	BLACK HAWK	IA	100	WRIGHT	IA
098	BOONE	MO	100	BOONE	IA	101	FULTON	IL
098	CALLAWAY	MO	100	BREMER	IA	101	KNOX	IL
098	COLE	MO	100	BUCHANAN	IA	101	MARSHALL	IL
098	COOPER	MO	100	BUENA VISTA	IA	101	MASON	IL
098	HOWARD	MO	100	BUTLER	IA	101	MCDONOUGH	IL
098	MONITEAU	MO	100	CALHOUN	IA	101	PEORIA	IL
098	MONROE	MO	100	CARROLL	IA	101	STARK	IL
098	OSAGE	MO	100	CERRO GORDO	IA	101	TAZEWELL	IL
098	RANDOLPH	MO	100	CHICKASAW	IA	101	WARREN	IL
098	SHELBY		100			101	WOODFORD	
	-	MO		CLARK	MO			IL
099	ADAIR	MO	100	CLARKE	IA	102	CEDAR	IA
099	ANDERSON	KS	100	CLAY	IA	102	CLINTON	IA
099	ANDREW	MO	100	CRAWFORD	IA	102	HENRY	IL
099	ATCHISON	KS	100	DALLAS	IA	102	LOUISA	IA
099	BATES	MO	100	DAVIS	IA	102	MERCER	IL
099	BENTON	MO	100	DECATUR	IA	102	MUSCATINE	IA
099	BOURBON	KS	100	DES MOINES	IA	102	ROCK ISLAND	IL
099	BUCHANAN	MO	100	DICKINSON	IA	102	SCOTT	IA
099	CALDWELL	MO	100	EMMET	IA	102	WHITESIDE	IL
099	CARROLL	MO	100	FAYETTE	IA	103	BENTON	IA
099	CASS	MO	100	FLOYD	IA	103	IOWA	IA
099	CEDAR	MO	100	FRANKLIN	IA	103	JOHNSON	IA
099	CHARITON	MO	100	GREENE	IA	103	JONES	IA
099	CLAY	MO	100	GRUNDY	IA	103	LINN	IA
099	CLINTON	MO	100	GUTHRIE	IA	103	WASHINGTON	IA
099	DAVIESS	MO	100	HAMILTON	IA	103	ADAMS	WI
099						104		
099	DE KALB	MO	100	HANCOCK	IA		ALLAMAKEE	IA
	DONIPHAN	KS	100	HANCOCK	IL	104	CLAYTON	IA
099	DOUGLAS	KS	100	HARDIN	IA	104	COLUMBIA	WI
099	FRANKLIN	KS	100	HENDERSON	IL	104	CRAWFORD	WI
099	GENTRY	MO	100	HENRY	IA	104	DANE	WI
099	GRUNDY	MO	100	HUMBOLDT	IA	104	DELAWARE	IA
099	HARRISON	MO	100	JASPER	IA	104	DUBUQUE	IA
099	HENRY	MO	100	JEFFERSON	IA	104	GRANT	ΠM
099	HOLT	MO	100	KEOKUK	IA	104	GREEN	ΠM
099	JACKSON	MO	100	KOSSUTH	IA	104	IOWA	ΠM
099	JOHNSON	KS	100	LEE	IA	104	JACKSON	IA
099	JOHNSON	MO	100	LUCAS	IA	104	JO DAVIESS	IL
099	KNOX	MO	100	MADISON	IA	104	JUNEAU	ΜI
099	LAFAYETTE	MO	100	MAHASKA	IA	104	LAFAYETTE	ΠM
099	LEAVENWORTH	KS	100	MARION	IA	104	MARQUETTE	ΠM
099	LINN	KS	100	MARSHALL	IA	104	RICHLAND	ΠM
099	LINN	MO	100	MITCHELL	IA	104	SAUK	ΨI
099	LIVINGSTON	MO	100	MONROE	IA	105	HOUSTON	MN
099	MACON	MO	100	PALO ALTO	IA	105	JACKSON	WI
099	MERCER	MO	100	POCAHONTAS	IA	105	LA CROSSE	WI
099	MIAMI	KS	100	POLK	IA	105	MONROE	ΜI
099	NODAWAY	MO	100	POWESHIEK	IA	105	TREMPEALEAU	ΜI
099	PETTIS	MO	100	RINGGOLD	IA	105	VERNON	ΜI
099	PLATTE	MO	100	SAC	IA	106	BUFFALO	WI
099	PUTNAM	MO	100	SCOTLAND	MO	106	DODGE	MN
099	RAY	MO	100	STORY	IA	106	FILLMORE	MN
099			100					
099	SALINE	MO	100	TAMA UNION	IA IA	106 106	HOWARD	IA
	SCHUYLER	MO					MOWER	MN
099	ST CLAIR	MO	100	VAN BUREN	IA	106	OLMSTED	MN
099	SULLIVAN	MO	100	WAPELLO	IA	106	WABASHA	MN
099	VERNON	MO	100	WARREN	IA	106	WINNESHIEK	IA
099	WORTH	MO	100	WAYNE	IA	106	WINONA	MN
099	WYANDOTTE	KS	100	WEBSTER	IA	107	AITKIN	MN
100	ADAIR	IA	100	WINNEBAGO	IA	107	ANOKA	MN
100	APPANOOSE	IA	100	WORTH	IA	107	BARRON	WI



BEA	COUNTY	ST	BEA	COUNTY	ST	BEA	COUNTY	ST
вед 107	BELTRAMI	MN	107	WASHBURN	WI	веа 112	KIDDER	ND
107	BENTON	MN	107	WASHINGTON	MN	112	LOGAN	ND
107	BLUE EARTH	MN	107	WATONWAN	MN	112	MCINTOSH	ND
107	BROWN	MN	107	WRIGHT	MN	112	MCLEAN	ND
107	BURNETT	WI	107	YELLOW MED	MN	112	MERCER	ND
107	CARVER	MN	108	ASHLAND	WI	112	MORTON	ND
107	CASS	MN	108	BAYFIELD	WI	112	OLIVER	ND
107	CHIPPEWA	MN	108	CLARK	WI	112	SIOUX	ND
107	CHIPPEWA	WI	108	FOREST	WI	112	SLOPE	ND
107	CHISAGO	MN	108	LANGLADE	WI	112	STARK	ND
107	CLEARWATER	MN	108	LINCOLN	WI	112	WIBAUX	MT
107	COTTONWOOD	MN	108	MARATHON	WI	113	BARNES	ND
107	CROW WING	MN	108	ONEIDA	WI	113	BECKER	MN
107	DAKOTA	MN	108	PORTAGE	WI	113	CASS	ND
107	DOUGLAS	MN	108	PRICE	WI	113	CLAY	MN
107	DUNN	WI	108	TAYLOR	WI	113	DICKEY	ND
107	EAU CLAIRE	WI	108	VILAS	WI	113	FOSTER	ND
107	FARIBAULT	MN	108	WOOD	WI	113	GRIGGS	ND
107	FREEBORN	MN	109	CARLTON	MN	113	LA MOURE	ND
107	GOODHUE	MN	109	COOK	MN	113	MAHNOMEN	MN
107	GRANT	MN	109	DOUGLAS	WΙ	113	NORMAN	MN
107	HENNEPIN	MN	109	ITASCA	MN	113	OTTER TAIL	MN
107	HUBBARD	MN	109	KOOCHICHING	MN	113	PIERCE	ND
107	ISANTI	MN	109	LAKE	MN	113	RANSOM	ND
107	JACKSON	MN	109	ST LOUIS	MN	113	RICHLAND	ND
107	KANABEC	MN	110	BENSON	ND	113	SARGENT	ND
107	KANDIYOHI	MN	110	CAVALIER	ND	113	SHERIDAN	ND
107	LAC QUI PARLE	MN	110	EDDY	ND	113	STUTSMAN	ND
107	LE SUEUR	MN	110	GRAND FORKS	ND	113	WELLS	ND
107	LINCOLN	MN	110	KITTSON	MN	113	WILKIN	MN
107	LYON	MN	110	LAKE IN WOODS	MN	114	BROWN	SD
107	MARTIN	MN	110	MARSHALL	MN	114	CAMPBELL	SD
107	MCLEOD	MN	110	NELSON	ND	114	DAY	SD
107	MEEKER	MN	110	PEMBINA	ND	114	DEWEY	SD
107	MILLE LACS	MN	110	PENNINGTON	MN	114	EDMUNDS	SD
107	MORRISON	MN	110	POLK	MN	114	FAULK	SD
107	MURRAY	MN	110	RAMSEY	ND	114	MARSHALL	SD
107	NICOLLET	MN	110	RED LAKE	MN	114	MCPHERSON	SD
107	NOBLES	MN	110	ROLETTE	ND	114	POTTER	SD
107	OSCEOLA	IA	110	ROSEAU	MN	114	SPINK	SD
107	PEPIN	ΠM	110	STEELE	ND	114	WALWORTH	SD
107	PIERCE	ΠM	110	TOWNER	ND	114	ZIEBACH	SD
107	PINE	MN	110	TRAILL	ND	115	ADAMS	ND
107	POLK	ΠM	110	WALSH	ND	115	BENNETT	SD
107	POPE	MN	111	BOTTINEAU	ND	115	BUTTE	SD
107	RAMSEY	MN	111	BURKE	ND	115	CARTER	MT
107	REDWOOD	MN	111	DIVIDE	ND	115	CHERRY	NE
107	RENVILLE	MN	111	MCHENRY	ND	115	CUSTER	SD
107	RICE	MN	111	MCKENZIE	ND	115	FALL RIVER	SD
107	RUSK	ΠM	111	MOUNTRAIL	ND	115	GRANT	NE
107	SAWYER	ΠM	111	RENVILLE	ND	115	HAAKON	SD
107	SCOTT	MN	111	WARD	ND	115	HARDING	SD
107	SHERBURNE	MN	111	WILLIAMS	ND	115	JACKSON	SD
107	SIBLEY	MN	112	BILLINGS	ND	115	JONES	SD
107	ST CROIX	WI	112	BOWMAN	ND	115	LAWRENCE	SD
107	STEARNS	MN	112	BURLEIGH	ND	115	MEADE	SD
107	STEELE	MN	112	CORSON	SD	115	MELLETTE	SD
107	STEVENS	MN	112	DUNN	ND	115	PENNINGTON	SD
107	SWIFT	MN	112	EMMONS	ND	115	PERKINS	SD
107	TODD	MN	112	GOLDEN VALLEY	ND	115	SHANNON	SD
107	WADENA	MN	112	GRANT	ND	115	SHERIDAN	NE
107	WASECA	MN	112	HETTINGER	ND	115	TODD	SD



BEA	COUNTY	ST	BEA	COUNTY	ST	BEA	COUNTY	ST
115	WASHABAUGH	SD	118	BUTLER	NE	120	NUCKOLLS	NE
116	AURORA	SD	118	CASS	IA	120	PHELPS	NE
116	BEADLE	SD	118 118	CASS	NE	120	RED WILLOW	NE
116	BIG STONE	MN	-	COLFAX	NE	120	ROCK	NE
116 116	BON HOMME	SD SD	118 118	CUMING	NE	120 120	SHERMAN	NE
	BROOKINGS			DODGE	NE	120	VALLEY	NE
116 116	BRULE BUFFALO	SD SD	118 118	DOUGLAS	NE	120	WEBSTER WHEELER	NE NE
116	CEDAR	NE	118	FREMONT HARRISON	IA IA	120	ARTHUR	NE
116	CHARLES MIX	SD	118	MADISON	NE	121	BLAINE	NE
116	CLARK	SD	118	MILLS	IA	121	CHASE	NE
116	CLAY	SD	118	MONTGOMERY	IA	121	DEUEL	NE
116	CODINGTON	SD	118	NANCE	NE	121	GARDEN	NE
116	DAVISON	SD	118	PAGE	IA	121	HOOKER	NE
116	DEUEL	SD	118	PIERCE	NE	121	KEITH	NE
116	DOUGLAS	SD	118	PLATTE	NE	121	LINCOLN	NE
116	GRANT	SD	118	POLK	NE	121	LOGAN	NE
116	GREGORY	SD	118	POTTAWATTAMIE	IA	121	MCPHERSON	NE
116	HAMLIN	SD	118	SARPY	NE	121	PERKINS	NE
116	HAND	SD	118	SAUNDERS	NE	121	SEDGWICK	CO
116	HANSON	SD	118	SHELBY	IA	121	THOMAS	NE
116	HUGHES	SD	118	STANTON	NE	122	BARBER	KS
116	HUTCHINSON	SD	118	TAYLOR	IA	122	BARTON	KS
116	HYDE	SD	118	WASHINGTON	NE	122	BEAVER	OK
116	JERAULD	SD	118	WAYNE	NE	122	BUTLER	KS
116	KINGSBURY	SD	119	FILLMORE	NE	122	CIMARRON	OK
116	KNOX	NE	119	GAGE	NE	122	CLARK	KS
116	LAKE	SD	119	JEFFERSON	NE	122	CLOUD	KS
116	LINCOLN	SD	119	JOHNSON	NE	122	COMANCHE	KS
116	LYMAN	SD	119	LANCASTER	NE	122	COWLEY	KS
116	LYON	IA	119	NEMAHA	NE	122	DECATUR	KS
116	MCCOOK	SD	119	OTOE	NE	122	EDWARDS	KS
116	MINER	SD	119	PAWNEE	NE	122	ELK	KS
116	MINNEHAHA	SD	119	RICHARDSON	NE	122	ELLIS	KS
116	MOODY	SD	119	SALINE	NE	122	ELLSWORTH	KS
116	PIPESTONE	MN	119	SEWARD	NE	122	FINNEY	KS
116	ROBERTS	SD	119	THAYER	NE	122	FORD	KS
116	ROCK	MN	119	YORK	NE	122	GRAHAM	KS
116	SANBORN	SD	120	ADAMS	NE	122	GRANT	KS
116	STANLEY	SD	120	BOYD	NE	122	GRAY	KS
116	SULLY	SD	120	BROWN	NE	122	GREELEY	KS
116	TRAVERSE	MN	120	BUFFALO	NE	122	GREENWOOD	KS
116	TRIPP	SD	120	CLAY	NE	122	HAMILTON	KS
116	TURNER	SD	120	CUSTER	NE	122	HARPER	KS
116	YANKTON	SD	120	DAWSON	NE	122	HARVEY	KS
117	CHEROKEE	IA	120	FRANKLIN	NE	122	HASKELL	KS
117	DAKOTA	NE	120	FRONTIER	NE	122	HODGEMAN	KS
117	DIXON	NE	120	FURNAS	NE	122	JEWELL	KS
117	IDA	IA	120	GARFIELD	NE	122	KEARNY	KS
117	MONONA	IA	120	GOSPER	NE	122	KINGMAN	KS
117	O BRIEN	IA	120	GREELEY	NE	122	KIOWA	KS
117	PLYMOUTH	IA	120	HALL	NE	122	LANE	KS
117	SIOUX	IA	120	HAMILTON	NE	122	LINCOLN	KS
117	THURSTON	NE	120	HARLAN	NE	122	MARION	KS
117	UNION	SD	120	HAYES	NE	122	MCPHERSON	KS
117	WOODBURY	IA	120	HITCHCOCK	NE	122	MEADE	KS
118	ADAMS	IA	120	HOLT	NE	122	MITCHELL	KS
118	ANTELOPE	NE	120	HOWARD	NE	122	MORTON	KS
118	ATCHISON	MO	120	KEARNEY	NE	122	NESS	KS
118	AUDUBON	IA	120	KEYAPAHA	NE	122	NORTON	KS
118	BOONE	NE	120	LOUP	NE	122	OSBORNE	KS
118	BURT	NE	120	MERRICK	NE	122	OTTAWA	KS



BEA	COUNTY	ST	BEA	COUNTY	ST	BEA	COUNTY	ST
122	PAWNEE	KS	124	WASHINGTON	OK	127	COMANCHE	TX
122	PHILLIPS	KS	124	WILSON	KS	127	COOKE	ΤX
122	PRATT	KS	124	WOODSON	KS	127	CORYELL	ΤX
122	RAWLINS	KS	125	ALFALFA	OK	127	DALLAS	TX
122	RENO	KS	125	ATOKA	OK	127	DELTA	ΤX
122	REPUBLIC	KS	125	BLAINE	OK	127	DENTON	TX
122	RICE	KS	125	CADDO	OK	127	EASTLAND	TX
122	ROOKS	KS	125	CANADIAN	OK	127	ELLIS	ТΧ
122	RUSH	KS	125	CARTER	OK	127	ERATH	TX
122	RUSSELL	KS	125	CLEVELAND	OK	127	FALLS	TX
122	SALINE	KS	125	COAL	OK	127	FANNIN	TX
122	SCOTT	KS	125	COMANCHE	OK	127	FOARD	TX
122	SEDGWICK	KS	125	COTTON	OK	127	FRANKLIN	TX
122	SEWARD	KS	125	GARFIELD	OK	127	GRAYSON	TX
122	SMITH	KS	125	GARVIN	OK	127	GREGG	TX
122	STAFFORD	KS	125	GRADY	OK	127	HAMILTON	TX
122	STANTON	KS	125	GRANT	OK	127	HARDEMAN	TX
122	STEVENS	KS	125	HUGHES	OK	127		TX
122			125				HARRISON	
	SUMNER	KS	-	JEFFERSON	OK	127	HENDERSON	TX
122	TEXAS	OK	125	JOHNSTON	OK	127	HILL	TX
122	TREGO	KS	125	KINGFISHER	OK	127	HOOD	TX
122	WICHITA	KS	125	LINCOLN	OK	127	HOPKINS	TX
123	BROWN	KS	125	LOGAN	OK	127	HUNT	TΧ
123	CHASE	KS	125	LOVE	OK	127	JACK	TX
123	CLAY	KS	125	MAJOR	OK	127	JOHNSON	TX
123	COFFEY	KS	125	MARSHALL	OK	127	KAUFMAN	ΤX
123	DICKINSON	KS	125	MCCLAIN	OK	127	LAMAR	TX
123	GEARY	KS	125	MURRAY	OK	127	LAMPASAS	ΤX
123	JACKSON	KS	125	OKFUSKEE	OK	127	LITTLE RIVER	AR
123	JEFFERSON	KS	125	OKLAHOMA	OK	127	MARION	TX
123	LYON	KS	125	PONTOTOC	OK	127	MCCURTAIN	OK
123	MARSHALL	KS	125	POTTAWATOMIE	OK	127	MCLENNAN	TX
123	MORRIS	KS	125	SEMINOLE	OK	127	MILLER	AR
123	NEMAHA	KS	125	STEPHENS	OK	127	MILLS	TX
123	OSAGE	KS	125	WOODS	OK	127	MONTAGUE	TX
123	POTTAWATOMIE	KS	125	BECKHAM	OK	127	MORRIS	TX
123	RILEY	KS	126	CUSTER	OK	127	NAVARRO	TX
123	SHAWNEE	KS	126	DEWEY	OK	127	PALO PINTO	TX
123	WABAUNSEE	KS	126	ELLIS	OK	127	PANOLA	TX
123	WASHINGTON	KS	126	GREER	OK	127	PARKER	TX
124	ALLEN	KS	126	HARMON	OK	127	POLK	AR
124	CHAUTAUQUA	KS	126	HARPER	OK	127	PUSHMATAHA	OK
124	CHEROKEE	OK	126	JACKSON	OK	127	RAINS	TΧ
124	CRAIG	OK	126	KIOWA	OK	127	RED RIVER	ΤX
124	CREEK	OK	126	ROGER MILLS	OK	127	ROCKWALL	ΤX
124	KAY	OK	126	WASHITA	OK	127	RUSK	TX
124	LABETTE	KS	126	WOODWARD	OK	127	SAN SABA	TX
124	MAYES	OK	127	ANDERSON	TX	127	SEVIER	AR
124	MCINTOSH	OK	127	ARCHER	TX	127	SMITH	TΧ
124	MONTGOMERY	KS	127	BAYLOR	TX	127	SOMERVELL	TX
124	MUSKOGEE	OK	127	BELL	TX	127	STEPHENS	ΤX
124	NEOSHO	KS	127	BOSQUE	TX	127	TARRANT	TX
124	NOBLE	OK	127	BOWIE	TX	127	THROCKMORTON	TX
124	NOWATA	OK	127	BROWN	TX	127	TILLMAN	OK
124	OKMULGEE	OK	127	BRYAN	OK	127	TITUS	TX
124	OSAGE	OK	127	CAMP	TX	127	UPSHUR	TX
124 124		OK OK	127		TX TX	127		TX TX
	PAWNEE			CASS			VAN ZANDT	
124	PAYNE	OK	127	CHEROKEE	TX	127	WICHITA	TX
124	PITTSBURG	OK	127	CHOCTAW	OK	127	WILBARGER	TX
124	ROGERS	OK	127	CLAY	TX	127	WISE	TX
124	TULSA	OK	127	COLEMAN	TX	127	WOOD	ΤX
124	WAGONER	OK	127	COLLIN	TX	127	YOUNG	TX



BEA	COUNTY	ST	BEA	COUNTY	ST	BEA	COUNTY
128	CALLAHAN	TΧ	131	NACOGDOCHES	TX	135	MARTIN
128	FISHER	TX	131	POLK	TX	135	MIDLAND
128	HASKELL	TX	131	ROBERTSON	TX	135	PECOS
128	JONES	ТΧ	131	SABINE	ТX	135	PRESIDIO
128	KING	TX	131	SAN AUGUSTINE	TX	135	REAGAN
128	KNOX	TX	131	SAN JACINTO	TX	135	REEVES
128	MITCHELL	TX	131	SHELBY	TX	135	TERRELL
128	NOLAN	TX	131	TRINITY	TX	135	UPTON
128	SCURRY	TX	131	VICTORIA	TX	135	WARD
128	SHACKLEFORD	TX	131	WALKER	TX	135	WINKLER
	STONEWALL			WALLER			
128		TX	131		TX	136	CHAVES
128	TAYLOR	TX	131	WASHINGTON	TX	136	EDDY
129	COKE	TΧ	131	WHARTON	TX	136	GAINES
129	CONCHO	TX	132	ARANSAS	TX	136	LEA
129	EDWARDS	TX	132	BEE	TX	136	YOAKUM
129	IRION	TΧ	132	BROOKS	TX	137	BRISCOE
129	KIMBLE	TX	132	DUVAL	TX	137	COCHRAN
129	KINNEY	TΧ	132	JIM WELLS	TX	137	CROSBY
129	MASON	TX	132	KENEDY	TX	137	DICKENS
129	MCCULLOCH	ТΧ	132	KLEBERG	ТX	137	FLOYD
129	MENARD	ТΧ	132	LIVE OAK	TX	137	GARZA
129	RUNNELS	TX	132	MC MULLEN	TX	137	HALE
129	SCHLEICHER	TX	132	NUECES	TX	137	HOCKLEY
129	STERLING	TX	132	REFUGIO	TX	137	KENT
129	SUTTON	TX	132	SAN PATRICIO	TX	137	LAMB
129	TOM GREEN	TX	133	CAMERON	TX	137	LUBBOCK
129	VAL VERDE	TX	133	HIDALGO	TX	137	LYNN
130	BASTROP	TX	133	STARR	TX	137	MOTLEY
130			133	WILLACY	TX	137	
130	BLANCO	TX TX	134		TX	137	SWISHER
	BURNET			ATASCOSA			TERRY
130	CALDWELL	TX	134	BANDERA	TX	138	ARMSTRONG
130	HAYS	TX	134	BEXAR	TX	138	BAILEY
130	LEE	TX	134	COMAL	TX	138	CARSON
130	LLANO	TX	134	DIMMIT	TX	138	CASTRO
130	MILAM	TX	134	FRIO	TX	138	CHILDRESS
130	TRAVIS	TX	134	GILLESPIE	TX	138	COLLINGSWORTH
130	WILLIAMSON	TX	134	GONZALES	TX	138	COTTLE
131	ANGELINA	TΧ	134	GUADALUPE	TX	138	CURRY
131	AUSTIN	TX	134	JIM HOGG	TX	138	DALLAM
131	BRAZORIA	TΧ	134	KARNES	TX	138	DE BACA
131	BRAZOS	TΧ	134	KENDALL	TX	138	DEAF SMITH
131	BURLESON	TΧ	134	KERR	TX	138	DONLEY
131	CALHOUN	TX	134	LA SALLE	TX	138	GRAY
131	CHAMBERS	TX	134	MAVERICK	TX	138	HALL
131	COLORADO	TX	134	MEDINA	TX	138	HANSFORD
131	DE WITT	TX	134	REAL	TX	138	HARDING
131	FAYETTE	TX	134	UVALDE	TX	138	HARTLEY
131	FORT BEND	TX	134	WEBB	TX	138	HEMPHILL
131	FREESTONE	TX	134	WILSON	TX	138	HUTCHINSON
131	GALVESTON	TX	134	ZAPATA	TX	138	LIPSCOMB
131	GOLIAD	ТX	134	ZAVALA	TΧ	138	MOORE
131	GRIMES	TX	135	ANDREWS	TX	138	OCHILTREE
131	HARRIS	TX	135	BORDEN	TX	138	OLDHAM
131	HOUSTON	TX	135	BREWSTER	TX	138	PARMER
131	JACKSON	TX	135	CRANE	TX	138	POTTER
131	LAVACA	TX	135	CROCKETT	TX	138	QUAY
131	LEON	TX	135	DAWSON	TX	138	RANDALL
131	LIBERTY	TX	135	ECTOR	TX	138	ROBERTS
131	LIMESTONE	ТX	135	GLASS COCK	TX	138	ROOSEVELT
131	MADISON	TX	135	HOWARD	TX	138	SHERMAN
131	MATAGORDA	TX	135	JEFF DAVIS	TX	138	UNION
131	MONTGOMERY	TX	135	LOVING	TX	138	WHEELER
		I			I		



ST ТΧ NM NM ТΧ NM ТΧ TΧ ТΧ

ТΧ ТΧ NM ТΧ NM ТΧ ТΧ ТΧ ТΧ ТΧ NM ТΧ ТΧ ТΧ ТΧ ТΧ ТΧ ТΧ ТΧ ТΧ NM ТΧ ТΧ NM ТΧ NM ТΧ

BEA	COUNTY	ST
139	GUADALUPE	NM
139	LOS ALAMOS	NM
139	MORA	NM
139	RIO ARRIBA	NM
139	SAN MIGUEL	NM
139	SANTA FE	NM
139	TAOS	NM
140	ALAMOSA	CO
140	BACA	CO
140	BENT	CO
140	CHEYENNE	CO
140	COLFAX	NM
140	CONEJOS	CO
140	COSTILLA	CO
140	CROWLEY	CO
140	HUERFANO	CO
140	KIOWA	CO
140	LAS ANIMAS	CO
140	MINERAL	CO
140	OTERO	CO
140	PROWERS	CO
140	PUEBLO	CO
140	RIO GRANDE	CO
140	SAGUACHE	CO
141	ADAMS	CO
141	ARAPAHOE	CO
141	BOULDER	CO
141	CHAFFEE	CO
141	CHEYENNE	KS
141	CLEAR CREEK	CO
141	CUSTER	CO
141	DELTA	CO
141	DENVER	CO
141	DOUGLAS	CO
141	DUNDY	NE
141	EAGLE	CO
141	EL PASO	CO
141	ELBERT	CO
141	FREMONT	CO
141	GARFIELD	CO
141	GILPIN	CO
141	GOVE	KS
141	GRAND	CO
141	GUNNISON	CO
141	HINSDALE	CO
141	JACKSON	CO
141	JEFFERSON	CO
141	KIT CARSON	CO
141	LAKE	CO
141	LARIMER	CO
141	LINCOLN	CO
141	LOGAN	CO
141	LOGAN	KS
141	MESA	CO
141	MOFFAT	CO
141	MONTROSE	CO
141	MORGAN	CO
141	OURAY	CO
141	PARK	CO
141	PHILLIPS	CO
141 141	PITKIN RIO RIANCO	CO
141	RIO BLANCO	CO

	COUNTY	ST	BEA	
141	ROUTT	CO	144	ROS
141	SAN MIGUEL	CO	144	SHE
141	SHERIDAN	KS	144	SHE
141	SHERMAN	KS	144	STI
141	SUMMIT	CO	144	SWE
141	TELLER	CO	144	TRE
141	THOMAS	KS	144	VAI
	WALLACE	KS	144	YEI
	WASHINGTON	CO	144	YEI
141	WELD	CO	145	BLA
141	YUMA	CO	145	CAS
142	BANNER	NE	145	CHC
142	BOX BUTTE	NE	145	FEF
142	CHEYENNE	NE	145	GLA
	DAWES	NE	145	
142		WY	145	JUI
142	KINDALI			
	KIMBALL	NE	145	LIE
	MORRILL	NE	145	
142	SCOTTS BLUFF	NE	145	PHI
142	SIOUX	NE	145	PON
143	ALBANY	WY	145	TEI
143	BEAR LAKE	ID	145	TOC
143		WY	145	WHE
143	CARBON	WY	146	BEA
	CARIBOU	ID	146	
			-	
143	CONVERSE	WY	146	DEE
143		WY	146	FLA
143	DAGGETT	UT	146	GRA
143	FREMONT	WY	146	JEE
143	HOT SPRINGS	WY	146	LAF
143	LARAMIE	WY	146	LEV
143	LINCOLN	WY	146	LIN
143		WY	146	MIN
143	NIOBRARA	WY	146	MIS
143				
	PLATTE	WY	146	
143	RICH	UT	146	RA
143	SUBLETTE	WY	146	SAN
143	SWEETWATER	WY	146	SII
143	UINTA	WY	147	ASC
143		WY	147	BEN
143	WESTON	WY	147	BON
144	BIG HORN	MT	147	BOU
144	BIG HORN	WY	147	CLE
144	CARBON	MT	147	FEF
144	CUSTER	MT	147	GAF
144	DANIELS	MT	147	IDA
144	DAWSON	MT	147	KOC
144	FALLON	MT	147	LAI
144	GALLATIN	MT	147	LEV
144	GARFIELD	MT	147	LIN
144	GOLDEN VALLEY	MT	147	NE2
144	JOHNSON	WY	147	PEN
144	MADISON	MT	147	SHO
144	MCCONE	MT	147	SPC
144	MUSSELSHELL	MT	147	STE
144	PARK	MT	147	WHI
144	PARK	WY	148	BAN
144	PETROLEUM	MT	148	BIN
144	POWDER RIVER	МT	148	BON
144	PRAIRIE	MT	148	BUI
144	RICHLAND	MT	148	CLA
144	ROOSEVELT	MT	148	CUS
			ļ	

BEA	COUNTY	ST
144	ROSEBUD	MT
144	SHERIDAN	MT
144	SHERIDAN	WY
144	STILLWATER	MT
144	SWEET GRASS	MT
144	TREASURE	MT
144	VALLEY	MT
144	YELLOWSTONE	MT
144	YELLOWSTONE P	MT
145	BLAINE	MT
145	CASCADE	MT
145	CHOUTEAU	MT
145	FERGUS	MT
145	GLACIER	MT
145	HILL	MT
145	JUDITH BASIN	MT
145	LIBERTY	MT
145	MEAGHER	MT
145	PHILLIPS	MT
145	PONDERA	MT
145	TETON	MT
145	TOOLE	MT
145	WHEATLAND	MT
146	BEAVERHEAD	MT
146	BROADWATER	MT
146	DEER LODGE	MT
146	FLATHEAD	MT
146	GRANITE	MT
146	JEFFERSON	MT
146	LAKE	MT
146	LEWIS & CLARK	MT
146	LINCOLN	MT
146	MINERAL	MT
146	MISSOULA	MT
146	POWELL	MT
146	RAVALLI	MT
146	SANDERS	MT
146	SILVER BOW	MT
147	ASOTIN	WA
147	BENEWAH	ID
147	BONNER	ID
147	BOUNDARY	ID
147	CLEARWATER	ID
147	FERRY	WA
147	GARFIELD	WA
147	IDAHO	ID
147	KOOTENAI	ID
147	LATAH	ID
147	LEWIS	ID
147	LINCOLN	WA
147	NEZ PERCE	ID
147	PEND OREILLE	WA
147	SHOSHONE	ID
147	SPOKANE	WA
147	STEVENS	WA
147	WHITMAN	WA
148	BANNOCK	ID
148	BINGHAM	ID
148	BONNEVILLE	ID
148	BUTTE	ID
148	CLARK	ID
148	CUSTER	ID
110	~~~ III	10



BEA	COUNTY	ST	BEA	COUNTY	ST	BEA	COUNTY	ST
148	FREMONT	ID	152	UINTAH	UT	160	YUMA	AZ
148	JEFFERSON	ID	152	UTAH	UT	161	SAN DIEGO	CA
148	LEMHI	ID	152	WASATCH	UT	162	FRESNO	CA
148	MADISON	ID	152	WAYNE	UT	162	KINGS	CA
148	POWER	ID	152	WEBER	UT	162	MADERA	CA
148	TETON	ID	153	BEAVER	UT	162	TULARE	CA
148	TETON	WY	153	CLARK	NV	163	ALAMEDA	CA
149	BLAINE	ID	153	ESMERALDA	NV	163	CALAVERAS	CA
149	CAMAS	ID	153	GARFIELD	UT	163	CONTRA COSTA	CA
149	CASSIA	ID	153	IRON	UT	163	HUMBOLDT	CA
149	GOODING	ID	153	LINCOLN	NV	163	LAKE	CA
149	JEROME	ID	153	MINERAL	NV	163	MARIN	CA
149	LINCOLN	ID	153	MOHAVE	AZ	163	MARIPOSA	CA
149	MINIDOKA	ID	153	NYE	NV	163	MENDOCINO	CA
149	TWIN FALLS	ID	153	PIUTE	UT	163	MERCED	CA
149	ADA	ID	153	WASHINGTON	UT	163	MONTEREY	CA
150	ADA ADAMS	ID	154	COCONINO	AZ	163	NAPA	CA
150	BOISE	ID	154	KANE	UT	163	SAN BENITO	CA
150		ID	154	NAVAJO		163	SAN BENIIO SAN FRANCISCO	CA
150	CANYON		154		AZ	163		CA
150	ELMORE	ID		SAN JUAN YAVAPAI	UT		SAN JOAQUIN SAN MATEO	
150	GEM	ID	154 155		AZ	163		CA
	HARNEY	OR		ARCHULETTA	CO	163	SANTA CLARA	CA
150	MALHEUR	OR	155	DOLORES	CO	163	SANTA CRUZ	CA
150	OWYHEE	ID	155	LA PLATA	CO	163	SOLANO	CA
150	PAYETTE	ID	155	MONTEZUMA	CO	163	SONOMA	CA
150	VALLEY	ID	155	SAN JUAN	CO	163	STANISLAUS	CA
150	WASHINGTON	ID	155	SAN JUAN	NM	163	TRINITY	CA
151	ALPINE	CA	156	APACHE	AZ	163	TUOLUMNE	CA
151	CHURCHILL	NV	156	BERNALILLO	NM	164	AMADOR	CA
151	DOUGLAS	NV	156	CATRON	NM	164	BUTTE	CA
151	ELKO	NV	156	MCKINLEY	NM	164	COLUSA	CA
151	EUREKA	NV	156	SANDOVAL	NM	164	EL DORADO	CA
151	HUMBOLDT	NV	156	SOCORRO	NM	164	GLENN	CA
151	INYO	CA	156	TORRANCE	NM	164	NEVADA	CA
151	LANDER	NV	156	VALENCIA	NM	164	PLACER	CA
151	LASSEN	CA	157	CULBERSON	TX	164	SACRAMENTO	CA
151	LYON	NV	157	DONA ANA	NM	164	SUTTER	CA
151	MONO	CA	157	EL PASO	TX	164	YOLO	CA
151	ORMSBY	NV	157	HUDSPETH	TX	164	YUBA	CA
151	PERSHING	NV	157	LINCOLN	NM	165	KLAMATH	OR
151	PLUMAS	CA	157	OTERO	NM	165	MODOC	CA
151	SIERRA	CA	157	SIERRA	NM	165	SHASTA	CA
151	STOREY	NV	158	GILA	AZ	165	SISKIYOU	CA
151	WASHOE	NV	158	GRAHAM	AZ	165	TEHAMA	CA
151	WHITE PINE	NV	158	GRANT	NM	166	COOS	OR
152	BOX ELDER	UT	158	GREENLEE	AZ	166	CURRY	OR
152	CACHE	UT	158	HIDALGO	NM	166	DEL NORTE	CA
152	CARBON	UT	158	LUNA	NM	166	DOUGLAS	OR
152	DAVIS	UT	158	MARICOPA	AZ	166	JACKSON	OR
152	DUCHESNE	UT	158	PINAL	AZ	166	JOSEPHINE	OR
152	EMERY	UT	159	COCHISE	AZ	166	LANE	OR
152	FRANKLIN	ID	159	PIMA	AZ	167	BENTON	OR
152	GRAND	UT	159	SANTA CRUZ	AZ	167	CLACKAMAS	OR
152	JUAB	UT	160	IMPERIAL	CA	167	CLARK	WA
152	MILLARD	UT	160	KERN	CA	167	CLATSOP	OR
152	MORGAN	UT	160	LOS ANGELES	CA	167	COLUMBIA	OR
152	ONEIDA	ID	160	ORANGE	CA	167	COWLITZ	WA
152	SALT LAKE	UT	160	RIVERSIDE	CA	167	CROOK	OR
152	SANPETE	UT	160	SAN BERNARDIN	CA	167	DESCHUTES	OR
152	SEVIER	UT	160	SAN LUIS OBIS	CA	167	HOOD RIVER	OR
152	SUMMIT	UT	160	SANTA BARBARA	CA	167	JEFFERSON	OR
152	TOOELE	UT	160	VENTURA	CA	167	KLICKITAT	WA
			•		I			



BEA	COUNTY	ST	BEA	COUNTY	ST	BEA	COUNTY	ST
167	LAKE	OR	168	MORROW	OR	170	ISLAND	WA
167	LINCOLN	OR	168	UMATILLA	OR	170	JEFFERSON	WA
167	LINN	OR	168	UNION	OR	170	KING	WA
167	MARION	OR	168	WALLA WALLA	WA	170	KITSAP	WA
167	MULTNOMAH	OR	168	WALLOWA	OR	170	LEWIS	WA
167	POLK	OR	168	WHEELER	OR	170	MASON	WA
167	SHERMAN	OR	169	ADAMS	WA	170	PACIFIC	WA
167	SKAMANIA	WA	169	BENTON	WA	170	PIERCE	WA
167	TILLAMOOK	OR	169	CHELAN	WA	170	SAN JUAN	WA
167	WAHKIAKUM	WA	169	DOUGLAS	WA	170	SKAGIT	WA
167	WASCO	OR	169	FRANKLIN	WA	170	SNOHOMISH	WA
167	WASHINGTON	OR	169	GRANT	WA	170	THURSTON	WA
167	YAMHILL	OR	169	KITTITAS	WA	170	WHATCOM	WA
168	BAKER	OR	169	OKANOGAN	WA	171	ANCHORAGE	AK
168	COLUMBIA	WA	169	YAKIMA	WA	172	HONOLULU	HI
168	GILLIAM	OR	170	CLALLAM	WA			
168	GRANT	OR	170	GRAYS HARBOR	WA			



2011 Surface Transportation Board Public Use Waybill 247-Byte Record Layout

Item	Name	Number of Positions	Form	Columns
1	Waybill Date (mm/dd/yy)	6	Ν	1–6
2	Accounting Period (mm/yy)	4	Ν	7–10
3	Number of Carloads	4	Ν	11–14
4	Car Ownership Category Code	1	А	15
5	AAR Equipment Type Code	4	A/N	16–19
6	AAR Mechanical Designation	4	А	20–23
7	STB Car Type	2	Ν	24–25
8	TOFC/COFC Service Code	3	A/N	26–28
9	Number of TOFC/COFC Units	4	Ν	29–32
10	Trailer/Container Unit Ownership Code	1	Α	33
11	Trailer/Container Unit Type Code	1	Α	34
12	Hazardous/Bulk Material in Boxcar	1	Α	35
13	Commodity Code (STCC)	5	Ν	36–40
14	Billed Weight in Tons	7	Ν	41–47
15	Actual Weight in Tons	7	Ν	48–54
16	Freight Revenue (\$)	9	Ν	55–63
17	Transit Charges (\$)	9	Ν	64–72
18	Miscellaneous Charges (\$)	9	Ν	73–81
19	Inter/Intra State Code	1	Ν	82
20	Type of Move	1	Ν	83
21	All Rail/Intermodal Code	1	Ν	84
22	Type of Move via Water	1	Ν	85
23	Transit Code	1	Ν	86
24	Substituted Truck for Rail Service	1	Ν	87
25	Rebill Code	1	Ν	88
26	Estimated Short Line Miles	4	Ν	89–92
27	Stratum Identification	1	Ν	93
28	Subsample Code	1	Ν	94
29	Exact Expansion Factor	5	Ν	95–99
30	Theoretical Expansion Factor	3	Ν	100-102
31	Number of Interchanges	1	Ν	103
32	Origin BEA Area	3	Ν	104–106
33	Origin Freight Rate Territory	1	Ν	107
34	Interchange State #1	2	Α	108–109
35	Interchange State #2	2	Α	110–111
36	Interchange State #3	2	А	112–113
37	Interchange State #4	2	Α	114–115
38	Interchange State #5	2	Α	116–117
39	Interchange State #6	2	Α	118–119
40	Interchange State #7	2	Α	120–121
41	Interchange State #8	2	Α	122–123
42	Interchange State #9	2	А	124–125

Table 4-6. 247-Byte STB Public Use Waybill File Record Layout



ltem	Name	Number of Positions	Form	Columns
43	Termination BEA Area	3	Ν	126–128
44	Termination Freight Rate Territory	1	Ν	129
45	Waybill Reporting Period Length	1	Ν	130
46	Car Capacity Expined	5	Ν	131–135
47	Nominal Car Capacity - Expired	3	Ν	136–138
48	Tare Weight of Car	4	Ν	139–142
49	Outside Length	5	Ν	143–147
50	Outside Width	4	Ν	148–151
51	Outside Height	4	Ν	152–155
52	Extreme Outside Height	4	Ν	156–159
53	Type of Wheel Bearings and Brakes	1	Α	160
54	Number of Axles	1	A/N	161
55	Draft Gear	2	Ν	162–16
56	Number of Articulated Units	1	A/N	164
57	AAR Error Codes	4	Ν	165–168
57-A	Blank	46	Ν	169–214
58	Routing Error Flag	1	Α	215
59	Expanded Carloads	6	N	216–221
60	Expanded Tons	9	N	222–230
61	Expanded Freight Revenue	11	Ν	231–241
62	Expanded Trailer/Container Count	6	N	242-247



2011 Surface Transportation Board Public Use Waybill 247-Byte Record Data Element Descriptions

 Table 4-7. 247-Byte STB Public Use Waybill Data Element Descriptions

Field	Description
1	Waybill Date (Month, Day, Year) (6-digit numeric)
	The waybill date is the date on which the originating railroad prepares the waybill ¹ .
2	Accounting Period (Month, Year) (4-digit numeric)
	The accounting period is the month and year during which the study waybill is entered into the railroad's revenue accounting system. This information is subsequently reflected in the net income statement of the company for the specified account month ¹ .
3	Number of Carloads (4-digit numeric)
	The total number of carloads on the sampled waybill ¹ .
4	Car Ownership Code (1-character alpha)
	 (P) Privately-owned car (R) Railroad-owned car²
5	AAR Equipment Type (4-character alphanumeric)
	Alpha-numeric code giving a general physical description of the type of equipment ² .
	(See Umler Field Descriptions, <u>AAR Equipment Type</u>)
6	AAR Mechanical Designation (4-character alpha)
	Mechanical designation is dependent on AAR equipment type ² .
	(See Umler Data Specification Manual, Section IX)
7	STB Car Type (2-digit numeric)
	The STB car type is inferred from the AAR equipment type, as described in item 5, and corresponds to the line number on STB Form 710 for type of car^4 .
	(See <u>Table 4-9. STB Car Types</u>)



Field Description

8 Intermodal (TOFC/COFC) Service Code (3-character alphanumeric, space fill) The code for the Intermodal Service Code (ISC) must be entered in the first position of the field. If possible, when different ISC's are used during the course of the sampled waybill movement, enter the code for the applicable ISC at termination in the first position of the field, and the code for the applicable ISC at origination in the second position of the field. For example, 'B C' indicates that the TOFC movement started on ISC 20 and terminated on ISC 22.

Note: Three blanks in this field will indicate the movement is not intermodal in nature. 'Unknown' ISCs are indicated by 'X'¹.

Table 4-8. Revised Intermodal Service Plan Code Reporting

Intermodal Service Code	Unit Owner	Service Provided by Carrier	Determination of Charges	STB Alternate Coding
15	Motor/Rail	R-R, Ramp to Ramp	Agreed between Trucker & Rail	A
20	Rail	T-R-T, Door to Door	Truck Competitive Rates	В
22	Rail	T-R, Door to Destination Ramp	Truck Competitive Rates	C
25	Rail	R-R, Ramp to Ramp	Special Mode of Code 20 Rates	D
27	Rail	R-T, Origin Ramp to Door	Truck Competitive Rates	E
40	Steamship/ Stack Operator	T-R-T, Door to Door	Domestic Container Movements Without Prior or Subsequent Waterborne Movement. Applies to U.S./Canada/Mexican Traffic. Equipment Supplied by Stack Operator or Steamship Line.	F
42	Steamship/ Stack Operator	T-R, Door to Destination Ramp	Domestic Container Movements Without Prior or Subsequent Waterborne Movement. Applies to U.S./Canada/Mexican Traffic. Equipment Supplied by Stack Operator or Steamship Line.	G
45	Steamship /Stack Operator	R-R, Ramp to Ramp	Domestic Container Movements Without Prior or Subsequent Waterborne Movement. Applies to U.S./Canada/Mexican Traffic. Equipment Supplied by Stack Operator or Steamship Line.	Н
47	Steamship/ Stack Operator	R-T, Origin Ramp to Door	Domestic Container Movements Without Prior or Subsequent Waterborne Movement. Applies to U.S./Canada/Mexican Traffic. Equipment Supplied by Stack Operator or Steamship Line.	I
60	Patron	T-R-T, Door to Door	Patron Supplied Equipment	К
62	Patron	T-R, Door to Destination Ramp	Patron Supplied Equipment	L
65	Patron	R-R, Ramp to Ramp	Patron Supplied Equipment	М
67	Patron	R-T, Origin Ramp to Door	Patron Supplied Equipment	N
80	Steamship/ Stack Operator	T-R-T, Door to Door	International Shipments With Prior or Subsequent Waterborne Movement. Includes Alaska, Hawaii, Puerto Rico. Equipment Supplied by Stack Operator or Steamship Line.	0
82	Steamship/ Stack Operator	T-R, Door to Destination Ramp	International Shipments With Prior or Subsequent Waterborne Movement. Includes Alaska, Hawaii, Puerto Rico. Equipment Supplied by Stack Operator or Steamship Line.	Р
85	Steamship/ Stack Operator	R-R, Ramp to Ramp	International Shipments With Prior or Subsequent Waterborne Movement. Includes Alaska, Hawaii, Puerto Rico. Equipment Supplied by Stack Operator or Steamship Line.	Q
87	Steamship/ Stack Operator	R-T, Origin Ramp to Door	International Shipments With Prior or Subsequent Waterborne Movement. Includes Alaska, Hawaii, Puerto Rico. Equipment Supplied by Stack Operator or Steamship Line.	R
Unknown	Unknown	Unknown	Unknown	X



Field	Description
9	Number of TOFC/COFC Units (4-digit numeric)
	The total number of TOFC/COFC units reported on the sampled waybill ¹ .
10	Intermodal Unit Ownership Code (1-character alpha)
	 (P) Privately-owned Trailer/Container (R) Railroad-owned Trailer/Container²
11	Intermodal Unit Type Code (1-character alpha)
	(T) TOFC Trailer(C) COFC Container
	 (C) COFC Container (U) Unknown²
12	Hazardous/Bulk Material in Boxcar (1-character alpha)
	(B) Bulk, non-hazardous material (STCC 50 series), moved in a Boxcar
	(H) Hazardous material (STCC 49 series) moved in any type of car (blank) neither of the above ⁸
13	Commodity Code (STCC / non-HAZMAT) (5-digit numeric)
	The Standard Transportation Commodity Code (STCC) identifies the product designation for the transported commodity. This field includes the first five digits of the seven-digit STCC; however, STCC 19 series commodities are reported only at the 2-digit level. See <u>STCC Headers</u> for list of two to five digit STCC headers ¹ .
	Note: This field does not include Hazardous materials (series 49xxx) or Bulk materials in Boxcars (series 50xxx). All STCC 49 and 50 series codes have been translated to actual product commodity codes.
14	Billed Weight in Tons (7-digit numeric)
	The billed weight of lading, calculated in tons ¹ .
15	Actual Weight in Tons (7-digit numeric)
	The actual weight of lading (if provided), calculated in tons ¹ .
16	Freight Revenue (\$) (9-digit numeric)
	The total line-haul freight revenue, from origin to destination, shown in dollars ¹ .
17	Transit Charges (\$) (9-digit numeric)
	Transit charges, where applicable, shown in dollars ¹ .



Field	Descri	ption
18	Miscel	llaneous Charges (\$) (9-digit numeric)
		tal of all miscellaneous charges (excluding transit charges and freight revenue) in dollars ¹ .
19	Inter/I	Intra State Code (inferred) (1-digit numeric)
	same. destina	Illy, an Intrastate routing is inferred if the origin and destination states are the However, an Interstate routing is inferred in cases where the origin and ation stations are within a state but the customary routing exits and re-enters the Interstate movements also include import, export, ex-lake and lake cargo ments.
	(1) (2) (9)	Interstate Intrastate Unknown ¹
20	Туре о	of Move (inferred) (1-digit numeric)
	 (0) (1) (2) (3) (9) 	Neither import nor export Imported commodity Exported commodity Commodity imported and exported, e.g., land bridge type traffic Unknown ¹
21	All Ra	il/Intermodal Code (1-digit numeric)
	(1)	All Rail
	(2)	Intermodal - a continuous movement involving at least one railroad and another mode.
	(9)	Unknown
	(X)	Not reported on hardcopy waybills ¹ .



Field	Desci	ription			
22	Туре	of Move Via Water (inferred) (1-digit numeric)			
	(0)	Not a water movement			
	(1)	Ex-Lake (from Great Lakes to reporting railroad)			
	(2)	Lake Cargo (Rail to Great Lakes)			
	(3)	Intercoastal - a continuous movement by U.S. rail which is part of an Atlantic Ocean (or Gulf) and Pacific Ocean movement, in either direction.			
	(4)	Coastwise - a continuous movement involving rail at either end of a coastwise movement between ports on the East Coast (including Gulf) or between ports on the West Coast.			
	(5)	Inland Waterways - a rail movement in combination with a barge movement on rivers and canals (other than the Great Lakes) that is not considered a part of the rail movement, e.g., rail car ferry.			
	(9)	Unknown			
	(X)	Not reported on hardcopy waybills ¹ .			
23	Transit Code (1-digit numeric)				
	(0)	Not a transit movement			
	(1)	Transit—indicates that the shipment is the outbound movement from a transit point, where some service has been performed, to the destination point (which can be another transit point).			
	(9)	Unknown ¹			
24	Substituted Truck-for-Rail Service (1-digit numeric)				
	(0)	Not substituted truck-for-rail service			
	(1)	Study movement involves substituted truck-for-rail service. (For example, a rail carrier may be authorized by the STB to institute truck for rail service when rail service is abandoned or a track is closed for various reasons.)			
	(9)	Unknown			
	(X)	Not reported on hardcopy waybills ¹ .			
25	Rebil	ll Code (1-digit numeric)			
	(0) (1) (2) (3)	local shipment originated—delivered received—delivered received—terminated			
26	Estin	nated Short Line Miles (rounded) (4-digit numeric)			
		hort line miles (shortest rail distance between origin and destination), rounded up nearest ten miles ⁶ .			



Field	Description					
27	Stratum Identification (1-digit numeric)					
	(1) MRI Carloads per Waybill Sampling Rate 1-2 1 of 40					
	(1) MRI 12 10140 (2) MRI $3-15$ 1 of 12					
	(2) MRI $16-60$ $1 \text{ of } 4$					
	(4) MRI $61-100$ 1 of 3					
	(5) MRI Over 100 1 of 2					
	(6) Hardcopy (FTP) 1–5 1 of 100					
	(7) Hardcopy (FTP) 6–25 1 of 10					
	(8) Hardcopy (FTP) 26 or more $1 \text{ of } 5^{1 \text{ or } 6}$					
28	Subsample Code Number (1-digit numeric)					
	For MRI waybills, this coding (1, 2, 3, or 4) identifies the individual subsamples obtained under the computerized sampling procedure. This field is initialized to a blank for Hardcopy waybills, but a replicate subsample code is added during completion of the master file, using the following formula:					
	Code = Serial Number - ((Serial Number $/4$) * 4) + 1 truncated integer					
	These subsample code numbers are used in a statistical fashion to estimate the standard deviation, or accuracy, of any level for the particular sample ⁵ .					
29	Exact Expansion Factor (7-digit numeric)					
	The exact expansion factor is calculated for each waybill, according to the formula shown below, and is used to expand the car, ton, trailer/container and revenue statistics to 100% levels. The format of this factor is 'nnn.n' with an implied decimal point ⁶ .					
	Factor = (Population count / Sample count)					
30	Theoretical Expansion Factor (3-digit numeric)					
	The theoretical expansion factor is the inverse of the sampling rate, as indicated by the Stratum Identification number (item 27), and is used to expand the car, ton, trailer/container and revenue statistics to 100% levels. The format of this factor is an integer value ⁶ .					
31	Number of Interchanges (1-digit numeric)					
	This figure represents the total number of interchanges between railroads in the route ¹ .					
32	Origin BEA Area (3-digit numeric)					
	The Business Economic Area code for the reported waybill movement's origin location. (See "Department of Commerce - Bureau of Economic Analysis, Business Economic Area Codes" revised for 1997) ⁷					



Field Description 33 **Origin Freight Rate Territory** (1-digit numeric) The freight rate territory, as defined by the STB, in which the reported waybill movement originated. Freight rate territories are imputed from the freight rate areas, and are coded as follows⁴: (0)Cannot be Determined (1)Official Territory: Commencing at the eastern terminus of the United States/Canadian boundary on the Atlantic Ocean and proceeding westwardly along the border to the Straits of Mackinac, thence southwestwardly across Lake Michigan to Kewaunee, Wisconsin, thence southward along the shore of Lake Michigan to Manitowoc, Wisconsin, thence southward along the line of the Chicago and North Western Railway to Milwaukee, Wisconsin, thence northwest along the Milwaukee Railway to Rugby Junction, Wisconsin, thence south along the Soo Line to Duplainville, Wisconsin, thence west along the Milwaukee Railway through Montfort Junction, Wisconsin, to Benton, Wisconsin, thence southwest by air line to the intersection of the Wisconsin-Illinois boundary with the Mississippi River, thence south along the Mississippi River to the mouth of the Ohio River, thence eastward along the Ohio to Cincinnati, Ohio, thence eastward along the Chesapeake and Ohio Railway to Kenova, West Virginia, thence eastward along the Norfolk and Western Railway to its intersection with the former Virginian Railway (now Norfolk and Western) west of Roanoke, Virginia, thence east along the former Virginian Railway to Suffolk, Virginia, thence northeast along the Norfolk and Western Railway to Norfolk, Virginia, and then northeastward along the Atlantic Coast to the point of beginning. (2)Southern Territory: Commencing at Norfolk, Virginia, and proceeding westwardly along the southern border of Official Territory as described in (1) above, to the mouth of the Ohio River, thence south along the Mississippi River to its mouth, and thence east and north along the Gulf and Atlantic Coast to the point of beginning. (3)Western Trunk Line Territory: Commencing at the Straits of Mackinac and following the international boundary northeastward and thence westward to the western boundary of North Dakota, thence south along the North Dakota and South Dakota/Montana line to Sheridan, Wyoming, thence southward along the line of the Burlington system to the Colorado/New Mexico line, thence eastward following the northern boundary of New Mexico, Oklahoma, and Arkansas to the Mississippi River, thence northward along the Mississippi River to the Wisconsin/Illinois line, and thence back to the point of beginning



above.

following the northwest boundary of Official Territory, as described in (1)

Field	Description		
33	Origin Freight Rate Territory (1-digit numeric) (cont'd)		
	(4) Southwestern Territory: Commencing at the intersection of the Missouri/Arkansas boundary with the Mississippi River and proceeding westward along the southern boundary of Missouri, Kansas and Colorado to the point where the Santa Fe Railway crosses the Colorado/New Mexico line, thence southward along the Santa Fe Railway to El Paso, Texas, thence following the international boundary to the mouth of the Rio Grande River, thence along the Gulf Coast to the mouth of the Mississippi River, and thence northward along the Mississippi River to the point of beginning.		
	(5) <i>Mountain-Pacific Territory:</i> That portion of the United States which lies west of the western boundaries of Western Trunk Line and Southwestern Territories as described in (3) and (4) above.		
34	Interchange State #1 (2-character alpha)		
	The two-character abbreviation for the state in which the reported waybill's first junction interchange station is located ¹ .		
35	Interchange State #2 (2-character alpha)		
	The two-character abbreviation for the state in which the reported waybill's second junction interchange station is located ¹ .		
36	Interchange State #3 (2-character alpha)		
	The two-character abbreviation for the state in which the reported waybill's third junction interchange station is located ¹ .		
37	Interchange State #4 (2-character alpha)		
	The two-character abbreviation for the state in which the reported waybill's fourth junction interchange station is located ¹ .		
38	Interchange State #5 (2-character alpha)		
	The two-character abbreviation for the state in which the reported waybill's fifth junction interchange station is located ¹ .		
39	Interchange State #6 (2-character alpha)		
	The two-character abbreviation for the state in which the reported waybill's sixth junction interchange station is located ¹ .		
40	Interchange State #7 (2-character alpha)		
	The two-character abbreviation for the state in which the reported waybill's seventh junction interchange station is located ¹ .		



Field	Description
41	Interchange State #8 (2-character alpha)
	The two-character abbreviation for the state in which the reported waybill's eighth junction interchange station is located ¹ .
42	Interchange State #9 (2-character alpha)
	The two-character abbreviation for the state in which the reported waybill's ninth junction interchange station is located ¹ .
43	Termination BEA Area (3-digit numeric)
	The Business Economic Area code for the reported waybill movement's termination location.(See <u>Table 4-4</u> and <u>Table 4-5</u> for "Department of Commerce - Bureau of Economic Analysis, Business Economic Area Codes") ⁷
44	Termination Freight Rate Territory (1-digit numeric)
	The freight rate territory, as defined by the STB, in which the reported waybill movement terminated. See <u>Field 33</u> for full descriptions.
	(0) Unknown(1) Official Territory
	 (2) Southern Territory (3) Western Trunk Line Territory
	(4) Southwestern Territory
	(5) Mountain-Pacific Territory ⁴
45	Reporting Period Length (1-digit numeric)
	(1) Monthly (2) Quarterly ¹
	(2) Qualiterry
46	Car Capacity (5-digit numeric)
	Cubic foot capacity of car (for all equipment types except flat) ² .
47	Nominal Capacity Expined (3-digit numeric)
	Expired
48	Tare Weight of Car (4-digit numeric)
	The actual light weight (not an average), in hundredweight, for each car ² .



Field	Description		
49	Outside Length (5-digit numeric)		
	Distance between pulling faces of the couplers in normal position. The first three- digits represent feet. The last 2 digits represent inches, rounded up to the next inch in the case of a fraction. Example: $5 \ 1/4'' = 6''^2$.		
50	Outside Width (4-digit numeric)		
	Measurement of outside width of car, including attachments projecting to greatest extent. The first two digits represent feet. The last two digits represent inches, rounded up to next inch in the case of a fraction ² .		
51	Outside Height (4-digit numeric)		
	Measurement from top of rail to top of eaves at side of car. The first two digits represent feet. The last two digits represent inches, rounded up to the next inch in the case of a fraction ² .		
52	Extreme Outside Height (4-digit numeric)		
	Measurement from top of rail to location where extreme height occurs. The first two digits represent feet. The last two digits represent inches, rounded up to the next inch in the case of a fraction ² .		
53	Type of Wheel Bearings and Brakes (1-character alpha)		
	(A) Plain bearings and composition brake shoes		
	(B) Roller bearings and composition brake shoes		
	(C) Plain bearings and cast iron brake shoes		
	 (D) Roller bearings and cast iron brake shoes (E) Boller bearings, composition brake shoes and constant contact side bearings 		
	(E) Roller bearings, composition brake shoes and constant contact side bearings(F) Roller bearings, cast iron brake shoes and constant contact side bearings		
	(G) Roller bearings, composition brake shoes and constant contact side bearings (G) Roller bearings, composition brake shoes, and empty/load brake system		
	(H) Roller bearings, composition brake shoes, constant contact side bearings, and		
	empty/load brake system		
	(I) Roller bearings, cast iron shoes and empty/load brake system		
	(J) Roller bearings, cast iron shoes, constant contact side bearings, and		
	empty/load brake system(K) Roller bearings, composition brake shoes and designed for high speed train		
	operations		
	 (L) Roller bearings, composition brake shoes, empty/load brake system and designed for high speed train operations² 		



54 55	Code (2) (4) (6) (8) (9) (0) (A) (B) (C) (D) (E) Draft Gea Coding is o	Axles 2 4 6 8 9 10 11 12 13 14 15 ar (2-digit nu	naracter alphar Code (F) (G) (H) (J) (K) (L) (M) (N) (O) (P) meric)	numeric): Axles 16 17 18 19 20 21 22 23 24 25 26	Code (Q) (R) (S) (T) (U) (V) (V) (V) (W) (X) (Y) (Z)	Axles 27 28 29 30 31 32 33 34 35 36 or more ²	
55	(2) (4) (6) (8) (9) (0) (A) (B) (C) (D) (E) Draft Gea Coding is	2 4 6 8 9 10 11 12 13 14 15 ar (2-digit nu	(F) (G) (H) (I) (J) (K) (L) (M) (N) (O) (P)	16 17 18 19 20 21 22 23 24 25	(Q) (R) (S) (T) (U) (V) (V) (W) (X) (Y)	27 28 29 30 31 32 33 34 35	
55	(4) (6) (8) (9) (0) (A) (B) (C) (D) (E) Draft Gea Coding is (4 6 8 9 10 11 12 13 14 15 ar (2-digit nu	(G) (H) (I) (J) (K) (L) (M) (N) (O) (P)	17 18 19 20 21 22 23 24 25	(R) (S) (T) (U) (V) (V) (W) (X) (Y)	28 29 30 31 32 33 34 35	
55	(4) (6) (8) (9) (0) (A) (B) (C) (D) (E) Draft Gea Coding is (4 6 8 9 10 11 12 13 14 15 ar (2-digit nu	(G) (H) (I) (J) (K) (L) (M) (N) (O) (P)	17 18 19 20 21 22 23 24 25	(R) (S) (T) (U) (V) (V) (W) (X) (Y)	28 29 30 31 32 33 34 35	
55	(6) (8) (9) (0) (A) (B) (C) (D) (E) Draft Gea Coding is	6 8 9 10 11 12 13 14 15 ar (2-digit nu	(H) (I) (J) (K) (L) (M) (N) (O) (P)	18 19 20 21 22 23 24 25	(S) (T) (U) (V) (W) (X) (X) (Y)	29 30 31 32 33 34 35	
55	(8) (9) (0) (A) (B) (C) (D) (E) Draft Gea Coding is	8 9 10 11 12 13 14 15 ar (2-digit nu	(I) (J) (K) (L) (M) (N) (O) (P)	19 20 21 22 23 24 25	(T) (U) (V) (W) (X) (Y)	30 31 32 33 34 35	
55	(9) (0) (A) (B) (C) (D) (E) Draft Gea Coding is	9 10 11 12 13 14 15 ar (2-digit nu	(J) (K) (L) (M) (N) (O) (P)	20 21 22 23 24 25	(U) (V) (W) (X) (Y)	31 32 33 34 35	
55	(0) (A) (B) (C) (D) (E) Draft Gea Coding is (10 11 12 13 14 15 ar (2-digit nu	(K) (L) (M) (N) (O) (P)	21 22 23 24 25	(V) (W) (X) (Y)	32 33 34 35	
55	(A) (B) (C) (D) (E) Draft Gea Coding is (11 12 13 14 15 ar (2-digit nu	(L) (M) (N) (O) (P)	22 23 24 25	(W) (X) (Y)	33 34 35	
55	(B) (C) (D) (E) Draft Gea Coding is	12 13 14 15 ar (2-digit nu	(M) (N) (O) (P)	23 24 25	(X) (Y)	34 35	
55	(C) (D) (E) Draft Gea Coding is a	13 14 15 ar (2-digit nu	(N) (O) (P)	24 25	(Y)	35	
55	(D) (E) Draft Gea Coding is	14 15 ar (2-digit nu	(O) (P)	25			
55	(E) Draft Gea Coding is	15 ar (2-digit nu	(P)		(_)		
55	Coding is	-	meric)				
		a minne ant t	meric)				
		Coding is equipment type dependent; refer to Section 1 of the Umler Specification					
	Manual ² .						
	Transar .						
56	Number of Articulated Units (1-digit numeric)						
	An articulated car consists of two or more cars permanently coupled together in such a manner that they cannot be separated for operations in interchange service as individual cars. Such cars will be operated under one reporting mark and one reporting number. The reported code indicates the number of units permanently attached. The minimum is 2, while 9 indicates nine or more units ² . Note: '0' indicates that the car in not articulated.						
	Note: '0	indicates that	it the car in no	t articulated.			
57	AAR Error Codes (4-digit numeric)						
	Two two-digit error codes are appended to the end of each waybill record. Refer to the 900-Byte layout section entitled "Error Codes and Messages," for specific error code definitions ⁵ .						
58	Routing Error Flag (1-character alpha)						
	not able to to calculat field will b	sufficiently i a carrying d be accompanio	dentify the act istance for one ed by a '99999	or an 'F' (false). ual origin or tern e or more railroa ' in the total dist in all of the split	mination point of the sin the route. tance field (and	of the route, so as An 'F' in this one or more	
59	Expanded	l Carloads (6	5-digit numerio	c)			
	-		C	plied by the exp	ancion factor ($tom 30)^6$	

Field	Description
60	Expanded Tons (9-digit numeric) The billed weight in tons (item 14) multiplied by the expansion factor (item 30) ⁶ .
61	Expanded Freight Revenue (11-digit numeric)
	The total freight revenue (item 16) multiplied by the expansion factor (item $30)^6$.
62	Expanded Trailer/Container Count (6-digit numeric)
	The number of TOFC/COFC units (item 9) multiplied by the expansion factor (see <u>Field 30</u>) ⁶ .

Sources:

- 1 Reported by Railroad
- 2 Umler function of Car Initial (item 6) and Car Number (item 7)
- 3 Centralized Station Master (CSM) function of Railroad (item 33, 51) and Freight Station (item 32, 52)
- 4 Surface Transportation Board (STB) Uniform Rail Costing System (URCS)
- 5 Association of American Railroads
- 6 ALK Associates, Inc.
- 7 US Department of Commerce
- 8 Standard Transportation Commodity Code (STCC)
- 9 US Census Bureau

STCC Headers

011	FIELD CROPS	01143	PEANUTS
0112	COTTON, RAW	01144	SOYBEANS (SOYA BEANS)
01129	RAW COTTON, NEC	01149	-,,
0113	GRAIN		NEC EXC. EDIBLE TREE NUTS SEE 01298 OR 20712
01131	BARLEY	0115	FIELD SEEDS EXC. OIL SEEDS
01132	CORN EXC. POPCORN SEE 01152		SEE 0114
01133	OATS	01151	LAWN GRASS SEEDS
01134	RICE, ROUGH	01152	POPCORN
01135	RYE	01159	FIELD SEEDS, NEC EXC. SEEDS SEE 01141-01149
01136	SORGHUM GRAINS	0119	MISCELLANEOUS FIELD
01137	WHEAT EXC. BUCKWHEAT SEE 01139	01191	FODDER, HAY OR ROUGHAGE EXC. CHOPPED, GROUND OR PULVERIZED
01139	GRAIN, NEC		SEE 01991-01992
0114	OIL KERNELS, NUTS OR SEEDS	01192	HOPS
	EXC. EDIBLE TREE NUTS SEE 0129 OR 2071	01193	LEAF TOBACCO
01141	COTTONSEEDS	01194	POTATOES, SWEET
01142	FLAXSEEDS	01195	POTATOES, OTHER THAN SWEET



01196	STRAW EXC. CHOPPED, GROUND OR PULVERIZED SEE 01991	01298	NUTS, EDIBLE, IN THE SHELL EXC. PEANUTS SEE 01143
01197	SUGAR BEETS	01299	FRESH FRUITS OR TREE NUTS,
01198	SUGAR CANE		NEC
01199	FIELD CROPS, NEC	013	FRESH VEGETABLES
012	FRESH FRUITS OR TREE	0131	BULBS, ROOTS OR TUBERS, WITH OR WITHOUT TOPS POTATOES SEE
0121	CITRUS FRUITS		0119
01211	GRAPEFRUIT	01311	BEETS EXC. SUGAR BEETS SEE
01212	LEMONS	01 21 0	01197
01214	ORANGES	01312	
01215	TANGERINES	01313	ONIONS, GREEN
01219	CITRUS FRUITS, NEC	01315	RADISHES
0122	DECIDUOUS FRUITS	01317	TURNIPS
01221	APPLES	01318	ONIONS, DRY
01222	APRICOTS	01319	BULBS, ROOTS OR TUBERS, WITH OR WITHOUT TOPS, EXC.
			POTATOES, SWEET SEE 01194 OR
	CHERRIES		OTHER THAN SEE 01195
	GRAPES	0133	LEAFY FRESH VEGETABLES
01225	NECTARINES	01331	BROCCOLI
	PEACHES	01332	BRUSSELS SPROUTS
01227	PEARS	01333	CABBAGE
01228	PLUMS OR PRUNES EXC. MARMALADE PLUMS SEE 01239	01334	CELERY
01229	DECIDUOUS FRUITS, NEC	01335	LETTUCE
0123	TROPICAL FRUITS EXC. CITRUS	01336	CHARD, KALE OR SPINACH
0120	SEE 0121	01337	CAULIFLOWER
01231	AVOCADOS	01339	LEAFY FRESH VEGETABLES, NEC
01232	BANANAS	0134	FIELD DRY RIPE VEGETABLE FOOD
01233	PINEAPPLES		SEEDS EXC. ARTIFICIALLY DRIEL SEE 2034
01239	TROPICAL FRUITS, NEC CITRUS SEE 01211-01219	01341	BEANS, DRY RIPE
0129	MISCELLANEOUS FRESH FRUITS OR	01342	PEAS, DRY
	TREE NUTS	01343	COWPEAS, LENTILS OR LUPINES
01291	BUSH OR CANE BERRIES	01349	FIELD DRY RIPE VEGETABLE FOOD
01292	CRANBERRIES		SEEDS, NEC EXC. ARTIFICIALLY DRIED SEE 20342-20343
01293	STRAWBERRIES	0139	MISCELLANEOUS FRESH TABLES
01294	COCOA BEANS	01391	BEANS, STRING, LIMA OR WAX,
01295	COFFEE, GREEN		OR PEAS, GREEN OR FRESH
		01392	WATERMELONS



01393	SWEET CORN	01522	HATCHING EGGS, CHICKEN
01394	TOMATOES	01523	HATCHING EGGS, TURKEY
01395	CUCUMBERS	01529	POULTRY EGGS, NEC
01396	PEPPERS	019	MISCELLANEOUS FARM PRODUCTS
01397	PUMPKINS OR SQUASH	0191	HORTICULTURAL
01398	CANTALOUPES, MELONS OR MUSKMELONS EXC. WATERMELONS SEE 01392	01912	NURSERY STOCK VIZ. BULBS, PLANTS OR TUBERS, SHRUBS, OR TREES, FRUIT OR SHADE, OR VINES, ETC.
01399	FRESH VEGETABLES, NEC	01915	
014	LIVESTOCK OR LIVESTOCK PRODUCTS		ETC.)
0141	LIVESTOCK EXC. HORSES OR	01916	MUSHROOMS, FRESH
	MULES SEE 0192	01917	VEGETABLE OR BERRY
01411	CATTLE VIZ. BULLS, COWS, HEIFERS, OXEN OR STEERS	01918	FLOWER OR VEGETABLE
01412	CALVES	01919	HORTICULTURAL SPECIALTIES, NEC
01413	SWINE VIZ. BARROWS, BOARS, HOGS, PIGS OR	01921	COLTS, GELDINGS, MARES,
01414	SHEEP VIZ. EWES, LAMBS, RAMS OR WETHERS		PONIES OR STALLIONS, OR FOR MULES, ASSES, BURROS, DONKEYS, JACKS OR JENNIES
01415	GOATS OR KIDS	01923	-,, -
01419	LIVESTOCK, NEC EXC. HORSES OR MULES SEE		TANNED EXC. CATTLE, GOAT, HORSE, MULE, SHEEP OR SWINE SEE 20141, MARINE ANIMAL SEE
0142	DAIRY FARM PRODUCTS EXC. PASTEURIZED SEE 2026		09132
01421		01928	ANIMAL OR POULTRY MANURE
01121	PASTEURIZED SEE 20251-20264	01929	ANIMAL SPECIALTIES, NEC
0143	ANIMAL FIBRES	0199	FARM PRODUCTS, NEC
01431	WOOL EXC. SCOURED SEE 22971	01991	CHOPPED, GROUND OR PULVERIZED HAY, STRAW OR RELATED
01432	MOHAIR (ANGORA GOAT EXC. SCOURED SEE 22971 FIBRES, NEC		AGRICULTURAL PRODUCTS EXC. ALFALFA 01992
015	POULTRY OR POULTRY PRODUCTS	01992	•
0151	LIVE POULTRY	01000	ALFALFA
01511	LIVE CHICKENS EXC. BABY SEE 01513	01999 08	,
01512	LIVE TURKEYS EXC. BABY SEE		
01312	01513	0842	·
01513	LIVE BABY POULTRY	08422	·
01519	LIVE POULTRY, NEC	00422	ALLIED GUMS (CRUDE RUBBER)
0152	POULTRY EGGS		SEE 08423
01521	EGGS, MARKET	08423	LATEX GUMS (CRUDE RUBBER) OR ALLIED GUMS



- 086 MISCELLANEOUS FOREST PRODUCTS
- 0861 MISCELLANEOUS FOREST PRODUCTS
- 08611 CHRISTMAS TREES EXC. ARTIFICIAL SEE 39621
- 08612 DECORATIVE EVERGREENS, HOLLY OR MISTLETOE EXC. ARTIFICIAL SEE 39621
- 08613 FERNS EXC. ARTIFICIAL 39621
- 08619 FOREST PRODUCTS, NEC, OR TREE SEEDS, INEDIBLE OIL SEEDS SEE 01141-01149
- 09 FRESH FISH OR OTHER MARINE PRODUCTS
- 091 FRESH FISH OR OTHER MARINE PRODUCTS EXC. PROCESSED SEE 203
- 0912 FRESH FISH OR WHALE PRODUCTS, OR FRESH UNPACKAGED (UNPROCESSED) FISH EXC. FRESH OR FRESH FROZEN PROCESSED FISH 2036
- 09121 FINFISH
- 09122 SHELLFISH
- 09123 WHALE PRODUCTS
- 0913 OTHER MARINE PRODUCTS
- 09131 SHELLS, OYSTER, CRAB, CLAM, ETC.
- 09132 MARINE ANIMAL SKINS, UNTANNED EXC. WHALE SEE 09123
- 09139 MISCELLANEOUS MARINE PRODUCTS, NEC
- 098 FISH HATCHERIES, FARMS PRESERVES
- 0989 FISH HATCHERIES, FARMS PRESERVES
- 09891 TROPICAL FISH HATCHERIES OR FARMS
- 10 METALLIC ORES
- 101 IRON ORES
- 1011 IRON ORES
- 10111 IRON DIRECT-SHIPPING ORES, CRUDE

- 10112 IRON BENEFICIATING-GRADE ORES, CRUDE, OR IRON TO PROCESSING OR BENEFI CIATING PLANTS
- 10113 IRON CONCENTRATES OR AGGLOMERATES
- 102 COPPER ORES
- 1021 COPPER ORES
- 10211 CRUDE COPPER ORES
- 10212 COPPER CONCENTRATES OR PRECIPITATES
- 103 LEAD OR ZINC ORES
- 1031 LEAD ORES
- 10311 CRUDE LEAD ORES
- 10312 LEAD CONCENTRATES
- 1032 ZINC ORES
- 10321 CRUDE ZINC ORES
- 10322 ZINC CONCENTRATES
- 1033 LEAD AND ZINC ORES COMBINED
- 10331 CRUDE LEAD AND ZINC ORES COMBINED
- 10332 LEAD AND ZINC CONCENTRATES COMBINED
- 104 GOLD OR SILVER ORES
- 1041 GOLD ORE
- 10411 CRUDE GOLD ORE OR TAILINGS
- 10412 GOLD CONCENTRATES OR PRECIPITATES OR GOLD BULLION
- 1042 SILVER ORE
- 10421 CRUDE SILVER ORE OR INGS
- 10422 SILVER CONCENTRATES OR SILVER MILL BULLION
- 105 BAUXITE OR OTHER ORES
- 1051 BAUXITE ORES OR OTHER ALUMINUM ORES
- 10511 CRUDE BAUXITE ORES
- 10513 CALCINED OR ACTIVATED BAUXITE ORES
- 10514 ALUMINUM ORES EXC. BAUXITE SEE 10511 AND 10513



106	MANGANESE ORES	13	CRUDE PETROLEUM, NATURAL GAS OR GASOLINE
1061	MANGANESE ORES	131	CRUDE PETROLEUM OR NATU RAL
10611	MANGANESE ORES, CRUDE		GAS
10612	MANGANESE BENEFICIATING-GRADE ORE, CRUDE	1311	CRUDE PETROLEUM
10613	MANGANESE CONCENTRATES	13111	CRUDE PETROLEUM
	AGGLOMERATES	1312	NATURAL GAS
107	TUNGSTEN ORES	13121	NATURAL GAS
1071	TUNGSTEN ORES	132	NATURAL GASOLINE EXC.
10711	CRUDE TUNGSTEN ORES		LIQUEFIED PETROLEUM SEE 291
10712	TUNGSTEN CONCENTRATES	1321	NATURAL GASOLINE EXC. LIQUEFIED PETROLEUM SEE 2912
108	CHROMIUM ORES	13211	NATURAL GASOLINE EXC.
1081	CHROMIUM ORES		LIQUEFIED PETROLEUM SEE 29121
10811	CRUDE CHROMIUM ORES	14	NONMETALLIC MINERALS EXC. FUELS
10812	CHROMIUM CONCENTRATES	141	DIMENSION STONE, QUARRY
109	MISCELLANEOUS METAL ORES	1411	DIMENSION STONE, QUARRY EXC.
1092	MISCELLANEOUS METAL ORES		DRESSED, POLISHED, SHAPED OR OTHERWISE FINISHED SEE 3281
10923	RADIO-ACTIVE ORES UM, RADIUM, ETC)	14111	DIMENSION STONE, QUARRY EXC.
10929	MISCELLANEOUS METAL NEC		DRESSED, POLISHED, SHAPED OR OTHERWISE FINISHED SEE 32811-
11	COAL		32819
111	ANTHRACITE	142	CRUSHED OR BROKEN STONE OR RIPRAP
1111	ANTHRACITE	1421	BROKEN OR CRUSHED STONE, OR
11111	RAW ANTHRACITE		RIPRAP EXC. GROUND OR OTHERWISE TREATED SEE 3295
11112	PREPARED ANTHRACITE GROUND OR PULVERIZED OTHER THAN FOR	14211	AGRICULTURAL LIMESTONE,
	FUEL OR STEAM PURPOSES SEE 29919	- - + - +	BROKEN OR CRUSHED EXC. GROUND OR OTHERWISE TED, SEE 32959
112	BITUMINOUS COAL OR LIGNITE	14212	FLUXING LIMESTONE OR STONE,
1121	BITUMINOUS COAL		BROKEN OR CRUSHED
11211	RAW BITUMINOUS COAL	14219	BROKEN OR CRUSHED STONE OR RIPRAP, NEC EXC. GROUND OR
11212	PREPARED BITUMINOUS COAL EXC. GROUND OR OTHER THAN FOR FUEL		OTHERWISE TED, SEE 32951- 32959
	OR STEAM PURPOSES SEE 29919	144	GRAVEL OR SAND
11219	BITUMINOUS COAL WASTE	1441	GRAVEL OR SAND EXC. ABRASIVE SEE 1491
1122	LIGNITE	1 / / 1 1	
11221	LIGNITE, PREPARED OR RAW EXC. GROUND OR OTHER THAN FOR FUEL	14411	SAND (AGGREGATE OR BALLAST) EXC. ABRASIVE SEE 14916

- 11221
 LIGNITE, PREPARED OR RAW EXC.
 11111
 SIMP (HOCKEDINE OK DIMENSIT)

 GROUND OR OTHER THAN FOR FUEL
 EXC. ABRASIVE SEE 14916

 OR STEAM PURPOSES SEE 29919
 14412
 GRAVEL (AGGREGATE OR BALLAST)



- 14413 SEE 14916 OR TREATED, OTHER THAN GROUND OR PULVERIZED SEE 32952
- 145 CLAY, CERAMIC OR REFRACTORY MINERALS
- CERAMIC, CLAY OR REFRACTORY 1451 MINERALS, CRUDE EXC. GROUND OR OTHERWISE TREATED SEE 3295
- BENTONITE, CRUDE EXC. GROUND 14511 OR OTHERWISE TREATED SEE 32952
- 14512 FIRE CLAY, CRUDE EXC. GROUND OR OTHERWISE TREATED SEE 32952
- FULLERS EARTH, CRUDE GROUND 14513 OR OTHERWISE TREATED SEE 32952
- 14514 BALL OR KAOLIN CLAY, CRUDE EXC. GROUND OR OTHERWISE TREATED SEE 32952
- 14515 FELDSPAR, CRUDE EXC. GROUND OR OTHERWISE TREATED SEE 32955
- BRUCITE OR MAGNESITE, CRUDE 14912 MICA, CRUDE EXC. GROUND OR 14516 EXC.GROUND OR OTHERWISE TREATED SEE 32953 OR 32959
- 14519 CERAMIC OR CLAY NEC, CRUDE EXC. GROUND OTHERWISE TREATED SEE 32951-32959
- 147 CHEMICAL OR FERTILIZER MINERALS
- CHEMICAL OR FERTILIZER 1471 MINERALS, CRUDE EXC. GROUND OR OTHERWISE TREATED SEE 2871 14916 OR 3275
- 14711 BARITE (BARYTES), CRUDE (HEAVY SPAR OR TIFF) GROUND OR OTHERWISE TREATED SEE 32959
- 14712 FLUORSPAR (FLUORITE OR FLORSPAR), CRUDE EXC. GROUND 14918 OR OTHERWISE TREATED SEE 32959
- BORATE, POTASH OR SODA, CRUDE 14713 EXC. GROUND OR OTHERWISE TREATED SEE 32959 OR 28121-28129

- INDUSTRIAL SAND, CRUDE, 14714 APATITE OR PHOSPHATE ROCK, GROUND OR PULVERIZED ABRASIVE CLAY OR SAND, EXC. GROUND O CLAY OR SAND, EXC. GROUND OR OTHERWISE TREATED SEE 28194 OR 28712-28719
 - 14715 ROCK SALT, CRUDE, CRUSHED, LUMP OR EXC. SODIUM CHLORIDE (COMMON SALT), SEE 28991
 - 14716 SULPHUR, CRUDE, LIOUID, MOLTEN OR SOLID EXC. GROUND OR OTHERWISE TREATED SEE 32959
 - 14719 CHEMICAL OR FERTILIZER MINERALS, NEC EXC. OR OTHERWISE TREATED SEE 28711-28719 OR 32951-32959
 - 149 MISCELLANEOUS MINERALS EXC. FUELS SEE 111-112 OR 299
 - 1491 MISCELLANEOUS MINERALS, NEC, CRUDE EXC. GROUND OR OTHERWISE TREATED AT OTHER THAN MINE SITE SEE 3295, OR FUELS SEE 1111-1122 OR 2991
 - 14911 ANHYDRITE OR GYPSUM, CRUDE EXC. GROUND OR OTHERWISE TREATED AT OTHER THAN MINE SITE SEE 32956
 - OTHERWISE TREATED SEE 32957
 - 14913 NATIVE ASPHALT OR BITUMENS
 - 14914 PUMICE OR PUMICITE, EXC. GROUND OR OTHERWISE TREATED SEE 32959
 - 14915 PYROPHYLLITE, SOAPSTONE OR TALC, CRUDE EXC. GROUND OR OTHERWISE TREATED SEE 32954
 - NATURAL ABRASIVES, FLOUR OR SIZED GRAINS, OR POWDERS EXC. INDUSTRIAL DIAMOND ABRASIVES SEE 32912, OR SAND SEE 14411-14413
 - 14917 PEAT, NATURAL EXC. OR OTHERWISE TREATED SEE 32959
 - DIATOMACEOUS OR AL EARTH, CRUDE EXC. GROUND OR OTHERWISE TREATED AT OTHER THAN MINE SITE SEE 32952 OR 32959, OR FULLERS EARTH SEE 14513



- 14919 NONMETALLIC MINERALS, NEC, LOAM, SOIL OR TOP SOIL, NEC EXC. GROUND OR OTHERWISE TREATED AT OTHER THAN MINE ITE SEE 32951-32959, OR UELS SEE1111-11221 OR see STCC 6001-AJ for full DESCRIPTION
- 1492 WATER EXC. CARBONATED OR MINERAL SEE 2086
- 14921 RAW WATER, FOR CONSTRUCTION OR IRRIGATION PUR POSES
- 14922 WATER, DRINKING EXC. BONATED OR MINERAL SEE 20861
- 19 ORDNANCE OR ACCESSORIES
- 191 GUNS, HOWITZERS, RELATED EQUIPMENT OR PARTS, BORE OVER 30 MM (1. 18 INCH) EXC. SMALL ARMS OR PARTS 30 MM (1. 18 INCH) OR UNDER SEE 195
- 1911 GUNS, HOWITZERS, RELATED EQUIPMENT OR PARTS, BORE OVER 30 MM (1. 18 INCH) EXC. SMALL ARMS OR PARTS 30 MM (1. 18 INCH) OR UNDER SEE 1951
- 19111 GUNS, HOWITZERS, RELATED EQUIPMENT OR PARTS, BORE OVER 30 MM (1. 18 INCH) EXC. SMALL ARMS OR PARTS 30 MM (1. 18 INCH) OR UNDER SEE 19511-19512
- 192 AMMUNITION, OVER 30 MM (1. 18 INCH) EXC. FOR SMALL ARMS SEE 196
- 1925 GUIDED MISSILES OR SPACE VEHICLES, COMPLETELY ASSEMBLED
- 19251 GUIDED MISSILES OR SPACE VEHICLES, COMPLETELY ASSEMBLED
- 1929 AMMUNITION OR RELATED PARTS, NEC EXC. SMALL ARMS SEE 1961 OR PYROTECHNICS SEE 2899
- 19291 ARTILLERY AMMUNITION OR RELATED PARTS
- 19293 MILITARY BOMBS, MINES OR RELATED PARTS

- 19299 AMMUNITION OR RELATED PARTS, NEC, OR CHEMICAL WARFARE PROJECTILES, DEPTH CHARGES, GRENADES, ROCKETS, OTHER THAN GUIDED MISSILES OR EXC. SMALL ARMS SEE STCC 6001-AJ for full DESCRIPTION
 - 193 FULL TRACKED COMBAT CLES OR PARTS
 - 1931 FULL TRACKED COMBAT CLES OR PARTS EXC. WHEELED TACTICAL COMBAT VEHICLES SEE 3711
 - 19311 MILITARY TANKS OR PARTS EXC. TANK ENGINES SEE 35199
 - 19312 MILITARY SELF-PROPELLED COMBAT WEAPONS OR PARTS
 - 19313 FULL TRACKED COMBAT CLE OR PARTS EXC. TACTICAL COMBAT VEHICLES SEE 37114
 - 194 MILITARY SIGHTING OR CONTROL EQUIPMENT EXC. OPTICAL LENSES OR PRISMS SEE 383
 - 1941 MILITARY SIGHTING OR CONTROL EQUIPMENT EXC. OPTICAL LENSES OR PRISMS SEE 3831
 - 19411 MILITARY SIGHTING OR CONTROL EQUIPMENT EXC. OPTICAL LENSES OR PRISMS SEE 38311
 - 195 SMALL ARMS, 30 MM (1. 18 INCH) OR UNDER, OR PARTS
 - 1951 SMALL ARMS, 30 MM (1. 18 INCH) OR UNDER, OR PARTS
 - 19511 MACHINE GUNS, 30 MM (1. 18 INCH) OR UNDER, OR PARTS
 - 19512 SMALL ARMS, NEC, 30 MM (1. 18 INCH) OR UNDER, PARTS, NEC
 - 196 SMALL ARMS AMMUNITION, 30 MM OR UNDER (1. 18 INCH OR UNDER)
 - 1961 SMALL ARMS AMMUNITION, 30MM OR UNDER (1. 18 OR UNDER) EXC. BLASTING OR DETONATING CAPS OR SAFETY FUSES SEE 2892 OR FIREWORKS SEE 2899
 - 19611 SMALL ARMS AMMUNITION, 30MM OR UNDER (1. 18 OR UNDER) EXC. BLASTING OR DETONATING CAPS OR SAFETY FUSES SEE 28921 FIREWORKS SEE 28993



- 199 MISCELLANEOUS ORDNANCE, ACCESSORIES OR PARTS
- 1991 MISCELLANEOUS ORDNANCE, ACCESSORIES OR PARTS
- 19911 MISCELLANEOUS ORDNANCE, ACCESSORIES OR PARTS
- 20 FOOD OR KINDRED PRODUCTS
- 201 MEAT, POULTRY OR SMALL GAME, FRESH, CHILLED OR FROZEN
- 2011 MEAT, FRESH OR CHILLED EXC. SALTED SEE 20132
- 20111 CARCASSES (WHOLE OR PARTS), FABRICATED OR PRIMAL CUTS, OR BONELESS MEAT, FRESH OR CHILLED
- 20119 MEAT, FRESH OR CHILLED, NEC EXC. SAUSAGE, FRESH SEE 20133
- 2012 MEAT FRESH-FROZEN
- 20121 CARCASSES (WHOLE OR PARTS), FABRICATED OR PRIMAL CUTS, OR BONELESS MEAT, FRESH FROZEN
- 20129 MEAT, FRESH FROZEN, NEC
- 2013 MEAT PRODUCTS
- 20131 LARD
- 20132 MEATS OR SAUSAGE, CURED, DRIED, PRESERVED, SALTED OR SMOKED
- 20133 SAUSAGE, FRESH
- 20134 CANNED MEAT
- 20139 MEAT PRODUCTS, NEC
- 2014 ANIMAL BY-PRODUCTS, INEDIBLE EXC. FATTY ACIDS 2899 OR FATTY ALCOHOLS SEE 2818
- 20141 HIDES, PELTS OR SKINS, NOT TANNED, CATTLE, HORSE, MULE, SHEEP OR SWINE
- 20143 GREASE OR INEDIBLE OR OTHER INEDIBLE ANIMAL OIL MILL PRODUCTS OR FOOTS
- 20144 ANIMAL REFUSE, TANKAGE, MEAT MEAL, OR DRIED OR RELATED ANIMAL BY-PRODUCTS
- 20149 ANIMAL BY-PRODUCTS, INEDIBLE, NEC

- 2015 DRESSED POULTRY OR BY-PRODUCTS OR SMALL OR BY-PRODUCTS, FRESH OR CHILLED
 - 20151 DRESSED POULTRY OR SMALL GAME, FRESH OR CHILLED
 - 20158 POULTRY OR SMALL GAME BY-PRODUCTS, FRESH OR CHILLED
 - 2016 DRESSED POULTRY OR ED PRODUCTS OR SMALL OR RELATED PRODUCTS, FRESH FROZEN
 - 20161 DRESSED POULTRY OR SMALL GAME, FRESH FROZEN
 - 20168 POULTRY BY-PRODUCTS OR SMALL GAME BY-PRODUCTS, FRESH FROZEN
 - 2017 PROCESSED POULTRY OR SMALL GAME, OR EGGS
 - 20171 CANNED POULTRY OR SMALL GAME
 - 20172 EGGS, CANNED, DRIED, FROZEN, LIQUID, ED, DESICCATED OR OTHER WISE PROCESSED
 - 202 DAIRY PRODUCTS
 - 2021 CREAMERY BUTTER
 - 20211 CREAMERY BUTTER
 - 2023 CONDENSED, EVAPORATED DRY MILK
 - 20231 DRY MILK PRODUCTS
 - 20233 EVAPORATED OR CONDENSED MILK PRODUCTS
 - 20234 ICE CREAM MIX OR ICE MIX
 - 2024 ICE CREAM OR RELATED FROZEN DESSERTS
 - 20241 ICE CREAM OR RELATED FROZEN DESSERTS
 - 2025 CHEESE OR SPECIAL DAIRY PRODUCTS
 - 20251 CHEESE EXC. COTTAGE CHEESE SEE 20252
 - 20258 CASEIN PRODUCTS
 - 20259 SPECIAL DAIRY PRODUCTS BY-PRODUCTS, NEC
 - 2026 PROCESSED WHOLE MILK, SKIM MILK, CREAM OR FLUID PRODUCTS



- 20261 BULK FLUID MILK, SKIM MILK OR CREAM
- 20262 PACKAGED (GLASS OR FLUID MILK, SKIM MILK OR CREAM
- 20264 BUTTERMILK, CHOCOLATE MILK OR OTHER FLAVORED MILK DRINKS
- 203 CANNED OR PRESERVED FRUITS, VEGETABLES OR SEAFOOD
- 2031 CANNED OR CURED SEA
- 20311 CANNED FISH OR OTHER FOOD, SEAFOOD CHOWDERS, SOUP OR STEWS OR LIVERS OR ROE EXC. DRIED, PICKLED, SALTED OR SEE 20314
- 20314 SMOKED, SALTED, PICKLED OR DRIED FISH
- 2032 CANNED SPECIALTIES
- 20321 CANNED BABY FOODS
- 20322 CANNED SOUPS EXC. CANNED SEAFOOD SOUPS SEE 20311, FROZEN SOUPS SEE 20381, OR FROZEN SEAFOOD SOUPS SEE 20361
- 20323 CANNED BEAN SPECIALTIES, PORK AND BEANS OR BAKED BEANS
- 20329 CANNED SPECIALTIES, NEC
- 2033 CANNED FRUITS, JAMS, JELLIES, PRESERVES OR VEGETABLES EXC. SEAFOOD SOUPS SEE 2031 OR 2036, OR BABY FOODS OR SOUPS OTHER THAN SEAFOOD SEE 2032
- 20331 CANNED FRUITS
- 20332 CANNED VEGETABLES
- 20333 CANNED HOMINY OR MUSH ROOMS
- 20334 JUICE, FRUIT OR VEGE TABLE, OTHER THAN FROZEN EXC. CIDER SEE 20996
- 20336 CATSUP OR OTHER TOMATO SAUCES
- 20338 JAMS, JELLIES OR PRE SERVES
- 20339 CANNED FRUITS OR VEGETABLES, NEC, OR NEC
- 2034 DEHYDRATED OR DRIED FRUITS OR VEGETABLES OR SOUP MIX EXC. FIELD DRY RIPE VEGETABLE FOOD SEE 0134

- 20341 DEHYDRATED OR DRIED FRUITS
 - 20342 DEHYDRATED OR DRIED TABLES, OR SOUP MIXES EXC. FIELD DRY RIPE TABLE FOOD SEEDS SEE 01341-01349
 - 20343 DEHYDRATED OR DRIED POTATOES OR PRODUCTS EXC. POTATO CHIPS SEE 20992
 - 2035 PICKLED FRUITS OR BLES, SALAD DRESSINGS, SEASONINGS, OR VEGETABLE SAUCES EXC. CATSUP OR TOMATO SAUCES SEE 2033 SPICES SEE 2099
 - 20352 PICKLES OR OTHER PICKLED PRODUCTS
 - 20354 SALAD DRESSINGS, MAYON NAISE OR SALAD DRESSING TYPE SANDWICH SPREADS
 - 20359 SAUCES OR SEASONINGS, EXC. CATSUP OR TOMATO SAUCES SEE 20336 OR ES SEE 20997
 - 2036 FRESH OR FROZEN (PACKAGED) FISH OR OTHER SEAFOOD
 - 20361 FROZEN PROCESSED (PACKAGED) FISH OR OTHER SEAFOOD
 - 20362 FRESH PROCESSED (PACKAGED) FISH OR OTHER SEAFOOD
 - 2037 FROZEN FRUITS, OR FRUIT JUICES
 - 20371 FROZEN FRUITS
 - 20372 FROZEN JUICES OR ADES
 - 20373 FROZEN VEGETABLES
 - 20379 FROZEN FRUITS OR VEGETABLES IN MIXED LOADS OR MIXED WITH FROZEN FRUIT JUICES
 - 2038 FROZEN SPECIALTIES
 - 20381 FROZEN PREPARED FOODS OR SOUPS EXC. SEA FOODS SEE 20361
 - 2039 MIXED LOADS OF CANNED OR PRESERVED FRUITS, OR VEGETABLES, WITHOUT SEPARATE WEIGHTS



- 20391 MIXED LOADS OF CANNED OR PRESERVED FRUITS, OR VEGETABLES, OF COMMODITIES IN THE GROUP EXCLUSIVELY, WITHOUT SEPARATE WEIGHTS
- 204 GRAIN MILL PRODUCTS
- 2041 FLOUR OR OTHER GRAIN PRODUCTS EXC. RICE SEE 2044 OR PREPARED FLOUR MIXES SEE 2045
- 20411 WHEAT FLOUR EXC. BLENDED OR PREPARED SEE 20451-20452
- 20412 WHEAT BRAN, MIDDLINGS SHORTS
- 20413 CORN MEAL OR FLOUR EXC. ANIMAL OR POULTRY FEED SEE 20421-20423
- 20414 RYE FLOUR OR MEAL
- 20415 BUCKWHEAT FLOUR OR MEAL
- 20416 OAT MEAL OR FLOUR
- 20418 GRAIN MILL BY-PRODUCTS EXC. WHEAT BRAN, MID DLINGS, RED DOG OR SEE 20412
- 20419 FLOUR OR OTHER GRAIN PRODUCTS, NEC
- 2042 PREPARED FEED, ANIMAL, FISH OR POULTRY, OTHER THAN DOG, CAT OR OTHER PET FOOD, NEC EXC. CHOPPED, GROUND OR HAY, STRAW OR RELATED PRODUCTS SEE 0199
- 20421 PREPARED FEED, ANIMAL, FISH OR POULTRY, OTHER THAN DOG, CAT OR OTHER PET FOOD, NEC EXC. SEE 20423, OR CHOPPED, GROUND OR PULVERIZED STRAW OR RELATED see STCC 6001-AJ FOR FULL DESCRIPTION
- 20423 CANNED FEED, ANIMAL, OR POULTRY, OTHER THAN DOG, CAT OR OTHER PET FOOD, NEC
- 2043 CEREAL PREPARATIONS
- 20431 COOKED CEREALS, FLAKED, GRANULATED, POPPED, PUFFED, ROLLED, ROASTED OR SHREDDED
- 20432 CEREALS, UNCOOKED
- 2044 MILLED RICE, FLOUR OR MEAL
- 20441 RICE, CLEANED

- 20442 RICE FLOUR, BRAN OR MEAL
 - 20443 BREWERS RICE
 - 20449 MILLED RICE OR BY-PRODUCTS, NEC
 - 2045 BLENDED OR PREPARED EXC. MILLING FLOUR FROM GRAIN SEE 2041 ED, SELF-RISING)
 - 20452 PREPARED FLOUR MIXES PANCAKE, CAKE, BISCUIT, PIE CRUST MIXES, ETC.
 - 2046 WET CORN MILLING OR SORGHUM GRAIN (MILO) PRODUCTS, VIZ. OIL, STARCH, SUGAR, SYRUP OR SIMILAR PRODUCTS OR BY-PRODUCTS EXC. TABLE SYRUPS OR STARCH BASE DESSERT POWDERS SEE 2099. SEE STCC 6001-AJ FOR FULL DESCRIPTION
 - 20461 CORN SYRUP
 - 20462 CORN STARCH
 - 20463 CORN SUGAR
 - 20464 DEXTRINE, CORN, TAPIOCA OR OTHER
 - 20465 CORN OIL
 - 20466 STARCH (POTATO, WHEAT, RICE, ETC.) EXC. CORN 20462
 - 20467 WET PROCESS CORN OR LAR MILL BYPRODUCTS
 - 20469 WET PROCESS CORN MILLING OR SIMILAR MILL NEC
 - 2047 DOG, CAT OR OTHER PET FOOD, NEC
 - 20471 DOG, CAT OR OTHER PET FOOD, NEC EXC. CANNED 20472
 - 20472 CANNED DOG, CAT OR OTHER PET FOOD, NEC
 - 205 BAKERY PRODUCTS
 - 2051 BREAD OR OTHER BAKERY PRODUCTS EXC. BISCUITS, CRACKERS, PRETZELS OR OTHER DRY BAKERY SEE 2052
 - 20511 BREAD OR OTHER BAKERY PRODUCTS EXC. BISCUITS, CRACKERS, PRETZELS OR OTHER DRY BAKERY SEE 20521-20529



2052	BISCUITS, CRACKERS OR PRETZELS
20521	BISCUITS, CRACKERS OR PRETZELS
20529	DRY BAKERY PRODUCTS, NEC
206	SUGAR, BEET OR CANE
2061	SUGAR MILL PRODUCTS OR BY- PRODUCTS
20611	RAW CANE OR BEET SUGAR
20616	SUGAR MOLASSES EXC. BLACKSTRAP SEE 20617
20617	BLACKSTRAP MOLASSES
20618	BAGASSE
20619	SUGAR MILL PRODUCTS OR BY- PRODUCTS, NEC
2062	SUGAR, REFINED, CANE BEET
20621	SUGAR, GRANULATED OR POWDERED, SUGAR CUBES OR TABLETS
20622	SUGAR, LIQUID OR SYRUP
20625	SUGAR REFINING BY-PRODUCTS
20626	MOLASSES BEET PULP
20629	SUGAR, REFINED, CANE OR BEET, NEC
207	CONFECTIONERY OR RELATED PRODUCTS
2071	CANDY OR OTHER CONFECTIONERY PRODUCTS
	CANDY OR CANDY BARS, OR PACKAGED
20712	NUTS, COATED, COOKED, ROASTED OR SALTED
20713	CHOCOLATE OR COCOA PRODUCTS OR BYPRODUCTS
20714	CHEWING GUM
20719	CONFECTIONERY OR RELATED PRODUCTS, NEC
208	BEVERAGES OR FLAVORING EXTRACTS

2082 MALT LIQUORS

- 20821 BEER, ALE, PORTER, STOUT OR OTHER FERMENTED MALT LIQUORS, IN BARRELS, BOTTLES, CANS OR KEGS
- 20823 MALT EXTRACTS OR BREWERS SPENT GRAINS
- 2083 MALT
- 20831 MALT
- 20832 MALT FLOUR OR SPROUTS
- 20839 MALT PRODUCTS OR BY-PRODUCTS, NEC
- 2084 WINES, BRANDY OR BRANDY SPIRITS
- 20841 WINE, BRANDY OR BRANDY SPIRITS OR FRUIT SPIRITS
- 2085 DISTILLED, RECTIFIED OR BLENDED LIQUORS EXC. BRANDY OR BRANDY SPIRITS SEE 2084
- 20851 DISTILLED, RECTIFIED OR BLENDED LIQUORS EXC. BRANDY, BRANDY SPIRITS FRUIT SPIRITS SEE 20841
- 20859 BY-PRODUCTS OF LIQUOR DISTILLING OR MINERAL WATERS, BOTTLED, CANNED OR IN BULK EXC. DRINKING PLAIN OR SPRING WATERS SEE 1492
- 20861 SOFT DRINKS OR MINERAL WATERS, BOTTLED, CANNED OR IN BULK EXC. DRINKING PLAIN OR SPRING WATERS SEE 14921
- 2087 MISCELLANEOUS FLAVORING EXTRACTS, SYRUPS OR COMPOUNDS EXC. CHOCOLATE SYRUPS SEE 2071
- 20871 MISCELLANEOUS FLAVORING EXTRACTS, SYRUPS OR COMPOUNDS EXC. CHOCOLATE SYRUPS SEE 20713
- 209 MISCELLANEOUS FOOD RATIONS OR KINDRED PROD UCTS
- 2091 COTTONSEED OIL OR DUCTS EXC. EDIBLE OILS SEE 2096 OR FATTY ACIDS SEE 2899
- 20911 COTTONSEED OIL, CRUDE OR REFINED EXC. EDIBLE ING OILS SEE 20961



- 20914 COTTONSEED CAKE OR MEAL OR BY-PRODUCTS EXC. TON LINTERS OR REGINS SEE 20915 OR FATTY SEE 28994
- 20915 COTTON LINTERS OR REGINS
- 2092 SOYBEAN OIL OR BY-PRODUCTS EXC. EDIBLE COOKING OILS SEE 2096 OR FATTY ACIDS SEE 2899
- 20921 SOYBEAN OIL, CRUDE OR REFINED EXC. EDIBLE ING OILS SEE 20961
- 20923 SOYBEAN CAKE, FLOUR, GRITS, MEAL OR OTHER BY-PRODUCTS EXC. FATTY ACIDS SEE 28994
- 2093 NUT OR VEGETABLE OILS OR BY-PRODUCTS EXC. CORN 2046, COTTONSEED SEE 2091, SOYBEAN SEE 2092, EDIBLE COOKING OILS SEE 2096, OILS FOR MEDICINAL USE SEE 2831 OR FATTY SEE STCC 6001-AJ FOR FULL DESCRIPTION
- 20931 LINSEED OIL, CRUDE OR REFINED EXC. EDIBLE ING OILS SEE 20961
- 20933 NUT OR VEGETABLE OILS EXC. CORN SEE 20465, COTTONSEED SEE 20911, SOYBEAN SEE 20921, LINSEED SEE 20931, EDIBLE COOKING OILS SEE 20961, OILS FOR MEDICINAL PURPOSES SEE 28311. SEE STCC 6001-AJ FOR FULL DESCRIPTION
- 20939 NUT OR VEGETABLE OIL CAKE OR MEAL OR OTHER BY-PRODUCTS, NEC EXC. CORN SEE 20469, COTTONSEED SEE 20914, SOYBEAN SEE 20923 OR FATTY ACIDS SEE 28994
- 2094 MARINE FATS OR OILS EXC. OILS FOR MEDICINAL PURPOSES SEE 2831, FATTY ACIDS SEE 2899 OR FATTY ALCOHOLS SEE 2818
- 20941 MARINE OIL MILL PRODUCTS
- 20942 MARINE OIL MILL BY-PRODUCTS VIZ. MEAL, SCRAP OR TANKAGE
- 2095 ROASTED COFFEE OR COFFEE
- 20951 ROASTED COFFEE OR COFFEE

- 2096 MARGARINE, SHORTENING OR TABLE OILS OR OTHER EDIBLE FATS OR OILS, NEC EXC. CORN OIL SEE 2046
- 20961 SHORTENING OR COOKING OR SALAD OILS EXC. CORN OIL SEE 20465
- 20962 MARGARINE
- 2097 ICE, NATURAL OR MANUFACTURED
- 20971 ICE, NATURAL OR MANUFACTURED
- 2098 MACARONI, SPAGHETTI, VERMICELLI OR NOODLES OR PRODUCTS THEREOF, DRY EXC. CANNED SEE 2032
- 20981 MACARONI, SPAGHETTI, VERMICELLI OR NOODLES OR PRODUCTS THEREOF, DRY EXC. CANNED SEE 20329
- 2099 MISCELLANEOUS FOOD RATIONS, NEC
- 20991 DESSERTS (READY TO MIX)
- 20992 CHIPS (POTATO, CORN, ETC.)
- 20993 SWEETENING SYRUPS OR MOLASSES
- 20994 BAKING POWDER OR YEAST
- 20995 MIXED LOADS OF FOOD OR KINDRED PRODUCTS, SEPARATE WEIGHTS, CONSISTING OF COMMODITIES NOT FOUND EXCLUSIVELY IN THE 203 GROUP
- 20996 CIDER OR VINEGAR
- 20997 SPICES
- 20998 TEA OR INSTANT TEA
- 20999 FOOD PREPARATIONS OR BY-PRODUCTS, NEC
- 21 TOBACCO PRODUCTS EXC. INSECTICIDES SEE 28
- 211 CIGARETTES
- 2111 CIGARETTES
- 21111 CIGARETTES EXC.SEE 28311
- 212 CIGARS
- 2121 CIGARS
- 21211 CIGARS



- 213 CHEWING OR SMOKING TOBACCO, 2222 OR SNUFF
- 2131 CHEWING OR SMOKING TOBACCO OR SNUFF
- 21311 CHEWING TOBACCO
- 21312 SMOKING TOBACCO
- 21313 SNUFF
- 214 STEMMED OR REDRIED TOBACCO
- 2141 STEMMED OR REDRIED TOBACCO
- 21411 TOBACCO, STEMMED OR REDRIED
- 21419 TOBACCO BY-PRODUCTS, LEAF
- 22 TEXTILE MILL PRODUCTS
- 221 COTTON BROAD-WOVEN FABRICS
- 2211 COTTON BROAD-WOVEN FABRICS, INCLUDING FINISHED EXC. CARPETS, MATS OR RUGS SEE 2271-2272 OR TIRE CORD OR FABRICS SEE 2296
- 22111 COTTON DUCK OR ALLIED FABRICS
- 22112 COTTON SHEETINGS, UN-FINISHED (GRAY GOODS) OR OTHER ALLIED PRODUCTS
- 22113 COTTON OR CHIEFLY COTTON BLANKETS
- 22119 COTTON BROAD-WOVEN FABRICS, NEC, FINISHED, OR COTTON BROAD-WOVEN SPECIALTIES EXC. CARPETS, MATS OR RUGS SEE 22711 22721, OR TIRE CORD OR FABRICS SEE 22961
- 222 MAN-MADE FIBRE OR SILK BROAD-WOVEN FABRICS
- 2221 MAN-MADE OR GLASS FIBRE BROAD-WOVEN FABRICS, UDING FINISHED EXC. CARPETS, MATS OR RUGS SEE 2271 OR 2272, OR TIRE CORD OR FABRICS SEE 2296
- 22211 MAN-MADE OR GLASS FIBRE BROAD-WOVEN FABRICS EXC. CARPETS, MATS OR RUGS 22711 OR 22721, OR TIRE CORD OR FABRICS SEE 22961
- 22213 MAN-MADE FIBRE BLANKETS, INCLUDING CHIEFLY MAN-MADE FIBRE

- 2222 SILK-WOVEN FABRICS, IN-CLUDING FINISHED EXC. CARPETS, MATS OR RUGS 2271 OR 2272, OR TIRE CORD OR FABRICS SEE 22961
- 22221 SILK-WOVEN FABRICS, IN-CLUDING FINISHED EXC. CARPETS, MATS OR RUGS 22711 OR 22721, OR TIRE CORD OR FABRICS SEE 22961
- 223 WOOL BROAD-WOVEN FABRICS
- 2231 WOOL BROAD-WOVEN INCLUDING DYED OR FIN-ISHED EXC. CARPETS, MATS OR RUGS SEE 2271 OR 2272
- 22311 WOOL BROAD-WOVEN INCLUDING DYED OR FINISHED EXC. CARPETS, MATS OR RUGS SEE 22711 OR 22721, OR BLANKETS SEE 22313
- 22313 WOOL OR CHIEFLY WOOL BLANKETS
- 224 NARROW FABRICS, COTTON, SILK OR WOOL, OR GLASS OTHER MAN-MADE FIBRES
- 2241 NARROW FABRICS, COTTON, SILK OR WOOL, OR GLASS OTHER MAN-MADE FIBRES
- 22411 NARROW FABRICS, COTTON, SILK OR WOOL, OR GLASS OTHER MAN-MADE FIBRES
- 225 KNIT FABRICS
- 2251 KNIT FABRICS
- 22511 KNIT FABRICS
- 227 FLOOR COVERINGS EXC. SEE 249, HARD SURFACE FLOOR COVERINGS SEE 399 OR RUBBER SEE 306
- 2271 WOVEN CARPETS, MATS ORRUGS, TEXTILE YARN
- 22711 WOVEN CARPETS, MATS OR RUGS, TEXTILE YARD
- 2272 TUFTED CARPETS, RUGS ORMATS, TEXTILE FIBRE
- 22721 TUFTED CARPETS, RUGS OR MATS, TEXTILE FIBRE



- 2279 CARPETS, MATS OR RUGS,NEC, 2294 ALL MATERIALS EXC.CORK SEE 2494, HARD SURFACE FLOOR COVERINGS SEE 3992 OR RUBBER SEE 3061
- 22799 CARPETS, MATS OR RUGS,NEC, ALL MATERIALS EXC.ORK SEE 24941, HARD SURFACE FLOOR COVERINGS SEE 39921 OR RUBBER SEE
- 228 THREAD OR YARN
- 2281 YARN
- 22811 COTTON YARN
- 22813 WOOL THREAD OR YARN
- 22819 YARN, NEC EXC. HEMP, JUTE, 22951 LINEN OR RAMIE
- 2284 THREAD EXC. HEMP, JUTE,LINEN OR RAMIE SEE 2299R WOOL SEE 2281
- 22841 THREAD EXC. HEMP, JUTE,LINEN OR RAMIE SEE 22999 OR WOOL SEE 22813
- 229 MISCELLANEOUS TEXTILEGOODS
- 2291 FELT GOODS EXC. FELT SEE 2351 OR 2352, OR WOVEN WOOL FELTS OR WOOL HAIRCLOTH SEE 2231
- 22911 FELT GOODS EXC. FELT SEE 23511 OR 23521, OR WOVEN WOOL FELTS OR WOOLHAIRCLOTH SEE 22311
- 2292 LACE GOODS, INCLUDING DYED OR FINISHED EXC. EMBROIDERIES SEE 2395
- 22921 LACE GOODS, INCLUDING DYED OR FINISHED EXC. EMBROIDERIES SEE 23951
- 2293 PADDINGS, UPHOLSTERY FILLINGS, BATTING OR DING EXC. EXPANDED PLASTICS SEE 3071, FOAM OR SPONGE RUBBER SEE 3061 WOOD EXCELSIOR PADS OR WRAPPERS SEE 2429
- 22931 PADDINGS, UPHOLSTERY FILLINGS, BATTING OR DING EXC. EXPANDED PLASTICS SEE 30716, FOAM OR SPONGE RUBBER SEE 30613 OR WOOD EXCELSIOR PADS WRAPPERS SEE 24294

- 2294 TEXTILE WASTE, PROCESSED OR RECOVERED FIBRES OR FLOCK EXC. PACKING OR WIPING CLOTHS RAGS SEE 2299
- 22941 TEXTILE WASTE, PROCESSED OR RECOVERED FIBRES OR FLOCK EXC. PACKING OR CLOTHS OR RAGS SEE 22994
- 2295 ARTIFICIAL LEATHER, OILCLOTH OR OTHER COATED OR IMPREGNATED FABRICS, INCLUDING FINISHED, SUCH AS LAMINATED, METALIZED, VARNISHED, WATERPROOFED, WAXED, ETC. EXC. RUBBER-see STCCAA FOR FULL DESCRIPTION
- 22951 ARTIFICIAL LEATHER, OILCLOTH OR OTHER COATED OR IMPREGNATED FABRICS, INCLUDING FINISHED, SUCH AS LAMINATED, METALIZED, VARNISHED, WATERPROOFED, WAXED, ETC. EXC. RUBBERIZED SEE 30619. SEE STCC 6001-AJ FOR FULL DESCRIPTION
- 2296 CORD OR FABRICS, TIRE, FUEL CELL, INDUSTRIAL BELTING OR FOR SIMILAR USES
- 22961 CORD OR FABRICS, TIRE, FUEL CELL, INDUSTRIAL BELTING OR FOR SIMILAR USES
- 2297 WOOL OR MOHAIR, SCOURED, COMBED OR CARBONIZED, OR WOOL OR MOHAIR GREASE, NOILS, NUBS, TOPS OR SLUGS
- 22971 WOOL OR MOHAIR, CARBONIZED OR SCOURED
- 22972 TOPS, ALL FIBRES, SED, COMBED OR CONVERTED
- 22973 TEXTILE FIBRES, LAPS, ILS, NUBS, ROVING, OR SLUBS, PREPARED FOR SPINNING, COMBED OR CON VERTED
- 22974 WOOL OR MOHAIR GREASE
- 2298 CORDAGE OR TWINE
- 22981 CORDAGE OR TWINE
- 2299 TEXTILE GOODS, NEC
- 22991 BONDED FIBRE FABRICS FELTS, WOVEN SEE 22311 UNWOVEN SEE 22911



- 22992 23931
- 22994 PACKING OR WIPING CLOTHS OR RAGS (PROCESSED TEXTILE WASTES)
- VEGETABLE FIBRES EXC. COTTON 238 22995 SEE 20915 OR 22999
- 22999 TEXTILE GOODS, NEC
- APPAREL OR OTHER TEXTILE 23 PRODUCTS OR KNIT APPAREL
- 231 MENS, YOUTHS OR BOYS CLOTHING OR UNIFORMS LEATHER OR SHEEP LINED, OR RAINCOATS SEE 238
- 2311 MENS, YOUTHS OR BOYS CLOTHING OR UNIFORMS LEATHER OR SHEEP LINED SEE 2386 OR RAINCOATS 2385
- 23111 MENS, YOUTHS OR BOYS CLOTHING OR UNIFORMS LEATHER OR SHEEP LINED
- 233 SEE 23861 OR RAINCOATS SEE 23851 WOMENS, MISSES, OR INFANTS CLOTHING EXC. FUR SEE 237, RAINCOATS SEE 238 OR SURGICAL SEE 384
- WOMENS, MISSES, OR INFANTS 2331 CLOTHING EXC. FUR SEE 2371, RAINCOATS SEE 2385 OR SURGICAL SEE 3842
- WOMENS, MISSES, OR INFANTS 23311 CLOTHING EXC. FUR SEE 23711, RAINCOATS SEE 23851 OR SURGICAL 38421
- 235 CAPS, HATS OR MILLINERY OR HAT BODIES EXC. FUR SEE 237
- MILLINERY EXC. BRAIDS OR 2351 TRIMMINGS SEE 2396 OR SEE 2371
- 23511 MILLINERY EXC. BRAIDS OR TRIMMINGS SEE 23961 OR FUR SEE 23711
- 2352 CAPS OR HATS OR HAT BODIES EXC. FUR SEE 2371 OR MILLINERY SEE 2351
- CAPS OR HATS OR HAT BODIES 23521 EXC. FUR SEE 23711 MILLINERY SEE 23511
- 237 FUR GOODS EXC. SHEEP

- JUTE GOODS EXC. BAGS SEE 2371 LINED CLOTHING SEE 238FUR GOODS EXC. SHEEP LINED CLOTHING SEE 2386
 - 23711 FUR GOODS EXC. SHEEP LINED CLOTHING SEE 23861
 - MISCELLANEOUS APPAREL OR ACCESSORIES
 - 2381 GLOVES, MITTENS OR LININGS, DRESS OR WORK EXC. ASBESTOS SEE 3292, ALLLEATHER SEE 3151, SEE 3071, RUBBER SEE OR FUR SEE 2371
 - 23811 DRESS GLOVES, MITTENS OR LININGS EXC. ALL LEATHERSEE 31511, PLASTIC SEE30719 OR FUR SEE 23711
 - WORK GLOVES OR MITTENS EXC. 23812 ASBESTOS SEE 32929, ALL LEATHER SEE 31511, PLASTIC SEE 30719 OR RUBBER SEE 30619
 - ROBES OR DRESSING GOWNS EXC. 2384 CHILDRENS OR INFANTS SEE 2331
 - 23841 ROBES OR DRESSING GOWNS EXC. CHILDRENS OR SEE 23311
 - 2385 RAINCOATS OR OTHER WATERPROOF OUTER GARMENTS EXC. OILED FABRIC SEE 2311 OR VULCANIZED SEE 3061
 - 23851 RAINCOATS OR OTHER PROOF OUTER GARMENTS OILED FABRIC SEE 23111 VULCANIZED RUBBER SEE 30619
 - 2386 LEATHER OR SHEEP LINED CLOTHING EXC. LEATHER GLOVES OR MITTENS SEE 3151, FUR GARMENTS SEE 2371
 - 23861 LEATHER OR SHEEP LINED CLOTHING EXC. LEATHER GLOVES OR MITTENS SEE 31511, FUR GARMENTS SEE 23711
 - 2387 APPAREL BELTS
 - 23871 APPAREL BELTS
 - 2389 APPAREL, NEC
 - 23891 APPAREL, NEC
 - 239 MISCELLANEOUS FABRICATED TEXTILE PRODUCTS
 - 2391 CURTAINS OR DRAPERIES EXC. LACE CURTAINS



- 23911 WINDOW CURTAINS EXC. SEE 23951 22921
- 23912 DRAPERIES OR TAPESTRIES
- 2392 TEXTILE HOUSEFURNISHINGS EXC. CURTAINS, DRAPERIES OR TAPESTRIES SEE 2391, EMBROIDERED SEE 2395 OR LACE SEE 2292
- 23921 BEDSPREADS OR BED SETS EXC. EMBROIDERED SEE 23951 OR LACE SEE 22921
- 23922 SHEETS OR PILLOWCASES EXC. EMBROIDERED SEE 23951
- 23923 TOWELS OR WASHCLOTHS EMBROIDERED SEE 23951
- 23924 TABLECLOTHS OR NAPKINS RELATED ARTICLES ROIDERED SEE 23951 OR LACE SEE 22921
- 23925 PILLOWS
- 23926 MOPS OR DUSTERS
- 23927 SLIP COVERS EXC. EMBROIDERED SEE 239511
- 23928 COMFORTERS OR QUILTS EMBROIDERED SEE 23951
- 23929 TEXTILE NEC EXC. EMBROIDERED SEE 23951 OR LACE SEE 22921
- 2393 TEXTILE BAGS EXC. OR LAUNDRY SEE 2392 OR PLASTIC SEE 2643
- 23931 TEXTILE BAGS EXC. OR LAUNDRY SEE 23929 OR PLASTIC SEE 26431
- 2394 CANVAS PRODUCTS EXC. SEE 2393
- 23941 TENTS
- AWNINGS OR SHADES
- 23943 TARPAULINS
- 23944 SAILS
- 23949 CANVAS PRODUCTS, NEC BAGS SEE 23931
- 2395 TEXTILE PRODUCTS, PLEATED, QUILTED, DECORATIVE OR NOVELTY STITCHED, OR RUFFLED OR TUCKED

- 23951 TEXTILE PRODUCTS, OR QUILTED, INCLUDING EMBROIDERED, DECORATIVE OR NOVELTY STITCHED, OR RUFFLED OR TUCKED
- 2396 APPAREL FINDINGS, TEXTILE, OR RELATED PRODUCTS, OR AUTOMOTIVE MINGS
- 23961 APPAREL FINDINGS, TEXTILE, OR RELATED PRODUCTS, OR AUTOMOTIVE MINGS
- 2399 FABRICATED TEXTILE PRODUCTS, NEC
- 23991 AUTOMOBILE SEAT COVERS
- 23993 SLEEPING BAGS
- 23994 PARACHUTES
- 23999 FABRICATED TEXTILE PRODUCTS, NEC
- 24 LUMBER OR WOOD PRODUCTS EXC. FURNITURE SEE 25
- 241 PRIMARY FOREST OR WOOD RAW MATERIALS VIZ. LOGS, PILING, POSTS, PULPWOOD, WOOD CHIPS, EXC. FROM SAWMILLS SEE 242, FROM PLYWOOD OR VENEER MILLS SEE 243, see STCC 6001-AJ FOR FULL DESCRIPTION
- 2411 PRIMARY FOREST OR WOOD RAW MATERIALS VIZ. LOGS, PILING, POSTS, PULPWOOD, WOOD CHIPS, ETC.
- 24111 SAWLOGS
- 24112 HEWN RAILROAD OR MINE TIES
- 24113 SHORT LOGS OR WOOD BOLTS
- 24114 PULPWOOD LOGS
- 24115 PULPWOOD OR OTHER WOOD CHIPS
- 24116 WOOD POSTS, POLES OR PILING
- 24117 FUELWOOD, HOGFUEL OR CORDWOOD
- 24118 WOOD MINE PROPS OR MINE TIMBERS



- 24119 MATERIALS, NEC EXC. FROM SAWMILLS SEE 24211-24299, FROM OR VENEER MILLS SEE 24321, FROM PULP MILLS SEE 26111 OR see STCC 6001-AJ FOR FULL DESCRIPTION
- 242 SAWMILL OR PLANING MILL PRODUCTS EXC. BOX SHOOKS OR BOXES SEE 244, MILL WORK, PLYWOOD OR VENEER SEE 243 OR TEXTILE MACHINERY WOOD SHAPES OR TURNINGS SEE 355
- 2421 LUMBER OR DIMENSION EXC. BOX SHOOKS OR BOXES SEE 2441, MILLWORK SEE 2431, PLYWOOD OR VENEER SEE 2432 OR TEXTILE MACHINERY WOOD SHAPES OR TURNINGS SEE 3552
- 24211 LUMBER, ROUGH OR SOFTWOOD CUT STOCK OR FLOORING
- 24212 SAWED TIES (RAILROAD, MINE, ETC.)
- 24214 HARDWOOD DIMENSION STOCK OR FURNITURE PARTS OR VEHICLE STOCK
- 24215 HARDWOOD FLOORING
- 24219 LUMBER OR DIMENSION STOCK, NEC
- 2429 MISCELLANEOUS SAWMILL OR PLANING MILL PRODUCTS, VIZ. SHINGLES, COOPERAGE STOCK, ETC.
- 24291 SHINGLES
- COOPERAGE STOCK 24292
- 24293 SHAVINGS OR SAWDUST
- 24294 EXCELSIOR, BALED OR
- SAWMILL OR PLANING MILL 24299 PRODUCTS, NEC EXC. BOX SPRINGS OR BOXES SEE 24416, MILLWORK SEE 24311-24319, PLYWOOD OR VENEER SEE 24321 OR TEXTILE MACHINERY WOOD see STCC 6001-AJ FOR FULL DESCRIPTION
- 243 MILLWORK OR WOOD PRODUCTS OR PLYWOOD OR VENEER

PRIMARY FOREST OR WOOD RAW 2431 MILLWORK OR CABINETWORK, TO BE BUILT IN EXC. COVERED SEE 3442 OR PREFABRICATED STRUCTURAL WOOD PRODUCTS SEE 2433

2439

- WINDOW UNITS, WOOD 24311
- 24312 WINDOW SASH OR COMBINATION SCREEN AND STORM SASH, WOOD EXC. WINDOW SCREENS, WOOD FRAMED
- 24313 WINDOW OR DOOR FRAMES OR JAMS, WOOD
- 24314 DOORS OR SHUTTERS OR UNITS, WOOD
- 24316 WOOD MOULDINGS
- 24319 MILLWORK, NEC, OR CABINETWORK, TO BE BUILT IN EXC. METAL COVERED SEE 34421-34425 OR ATED STRUCTURAL WOOD PRODUCTS SEE 24332-24391
- 2432 PLYWOOD OR VENEER OR BUILT-UP WOOD EXC. PLY WOOD OR VENEER SEE 2441 OR WOOD BOARD OR HARDBOARD SEE 2499
- PLYWOOD OR VENEER OR BUILT-UP 24321 WOOD EXC. PLYWOOD OR VENEER CONTAINERS SEE 24411-24414, HARD BOARD SEE 24993 OR WOOD PARTICLE BOARD SEE 24996
- 2433 PREFABRICATED WOODEN BUILDINGS OR PANELS OR SECTIONS
- 24332 PREFABRICATED BUILDINGS, WOOD
- READY-CUT WOOD BUILDINGS OR 24333 PANELS OR SECTIONS PREFABRICATED BUILDINGS
- 2434 KITCHEN CABINETS, WOOD
- 24341 KITCHEN CABINETS, WOOD
- 2439 STRUCTURAL WOOD NEC
- 24391 PREFABRICATED STRUCTURAL MEMBERS OR WOOD
- 244 WOODEN CONTAINERS
- 2441 WOODEN CONTAINERS OR BOX SHOOKS



- 24411 BOXES, CASES, CRATES OR CARRIERS EXC. ANIMAL OR POULTRY
- 24412 CARRIERS, COOPS OR CRATES, ANIMAL OR
- 24413 FRUIT OR VEGETABLE BAS KETS OR HAMPERS OR TILL BOXES OR BASKETS
- 24414 BASKETS OR HAMPERS EXC. AMBULANCE OR UNDERTAKER SEE 39941, BAIT OR FISH SEE 39491, FRUIT OR TABLE SEE 24413 OR TOY SEE 39411
- 24415 COOPERAGE
- 24416 BOX SHOOKS
- 24419 WOODEN CONTAINERS, NEC, OR CONTAINER NEC
- 249 MISCELLANEOUS WOOD PRODUCTS EXC. CONTAINERS SEE 244
- 2491 TREATED WOOD PRODUCTS, CREOSOTED, OR TREATED WITH OTHER PRESERVATIVES
- 24911 WOOD PILING, POSTS, OR TIMBERS, ETC., CREOSOTED, OR TREATED WITH OTHER PRESERVATIVES
- 24912 TIES, MINE, RAILROAD, ETC., CREOSOTED, OR TREATED WITH OTHER PRESERVATIVES
- 24913 LUMBER, CREOSOTED OR TREATED WITH OTHER PRESERVATIVES
- 24914 PLYWOOD, VENEER OR BUILT-UP WOOD, CREOSOTED OR TREATED WITH OTHER PRESERVATIVES
- 24919 TREATED WOOD PRODUCTS, NEC, CREOSOTED, OR ED WITH OTHER PRESERVATIVES
- 2492 RATTAN, BAMBOO OR WARE EXC. FURNITURE SEE 25, BASKETS OR HAMPERS SEE 2441
- 24921 RATTAN, BAMBOO OR WARE EXC. FURNITURE SEE 25, BASKETS OR HAMPERS SEE 24413 OR 24414
- 2493 LASTS OR RELATED PRODUCTS, ALL MATERIALS
- 24931 LASTS OR RELATED PRODUCTS, ALL MATERIALS

- 2494 CORK PRODUCTS
- 24941 CORK PRODUCTS
- 2495 HAND TOOL HANDLES
- 24951 HAND TOOL HANDLES
- 2496 SCAFFOLDING EQUIPMENT OR LADDERS
- 24961 SCAFFOLDING EQUIPMENT
- 24962 LADDERS OR LADDER PARTS
- 2497 WOODEN WARE, NOVELTIES FLATWARE
- 24971 WOODEN WARE
- 24972 WOODEN NOVELTIES OR WARE
- 2498 WOOD PRODUCTS, NEC EXC. CONTAINERS SEE 2441
- 24981 POLES, RODS OR STAKES, FINISHED
- 24982 BILLBOARDS OR SIGN OR RELATED ARTICLES
- 24983 SEATS, BATHTUB OR LAUNDRY TUB COVERS, RADIATOR COVERS OR GUARDS, SINK DRAIN OR RELATED ARTICLES
- 24985 BOTTLE STOPPERS, ICE CREAM STICKS, PAINT PAD DLES OR PENCIL SLATS
- 24987 QUILTING FRAMES OR CURTAIN STRETCHERS
- 24988 BOARDS OR TABLES, IRONING
- 2499 WOOD PRODUCTS, NEC EXC. CONTAINERS SEE 2441
- 24992 SKIDS, PALLETS OR PLATFORMS EXC. METAL SEE 35373
- 24993 HARDBOARD
- 24994 MASTS, SPARS OR OARS, WOODEN, OR RELATED BOAT ACCESSORIES
- 24995 PIPE, CONDUIT, OR FITTINGS, WOODEN
- 24996 WOOD PARTICLE BOARD
- 24997 FENCING OR GATES, WOOD
- 24998 WOOD REELS OR SPOOLS TEXTILE MACHINERY SPOOLS SEE 35522



- 24999 WOOD PRODUCTS, NEC EXC. 25161 CONTAINERS SEE 24411-24414 OR 24419
- 25 FURNITURE OR FIXTURES
- 251 HOUSEHOLD OR OFFICE FURNITURE EXC. CONCRETE SEE 327, STONE SEE 328 OR TERRA COTTA SEE 326
- 2511 BENCHES, CHAIRS, ROCKERS OR STOOLS, HOUSEHOLD OR OFFICE EXC. CONCRETE SEE 3271, STONE SEE 3281 OR TERRA COTTA SEE 3269
- 25111 BENCHES, CHAIRS, ROCKERS OR STOOLS, HOUSEHOLD OR OFFICE EXC. CONCRETE SEE 32719, STONE SEE 32819 TERRA COTTA SEE 32699
- 2512 TABLES OR DESKS, HOUSEHOLD OR OFFICE EXC. CONCRETE SEE 3271, STONE 3281 OR TERRA COTTA SEE 3269
- 25121 TABLES OR DESKS, HOUSEHOLD OR OFFICE EXC. CONCRETE SEE 32719, STONE SEE 32819 OR TERRA COTTA SEE 32699
- 2513 DAVENPORTS, SOFAS, ES, LOVE SEATS OR SETTEES, HOUSEHOLD OR OFFICE
- 25131 DAVENPORTS, SOFAS, ES, LOVE SEATS OR SETTEES, HOUSEHOLD OR
- 2514 BUFFETS, SERVERS OR CORNER CLOSETS, HOLD
- 25141 BUFFETS, SERVERS, CHINA OR CORNER CLOSETS, HOLD
- 2515 BEDSPRINGS OR FOR ALL PURPOSES
- 25151 BED OR BOX SPRINGS, OR MATTRESSES, OR ASSEMBLED SPRINGS OR SPRING CUSHIONS EXC. AUTO SEATS OR BACKS SEE 25312 OR PADDING OR UPHOLSTERY FILLINGS SEE 22931
- 25153 CHAIR OR SOFA BEDS, OR STUDIO COUCHES, OR CONVERTIBLE SOFAS

2516 BEDS, DRESSERS, CHESTS DRAWERS OR VANITIES, HOUSEHOLD OR OFFICE EXC. HOSPITAL BEDS SEE 2599

- 25161 BEDS, DRESSERS, CHESTS DRAWERS OR VANITIES, HOUSEHOLD OR OFFICE EXC. HOSPITAL BEDS SEE 25991
- 2517 CABINETS OR CASES, HOLD OR OFFICE EXC. CABINETS SEE 2514, PLAY CASES SEE 2541 OR 2542 OR WOOD KITCHEN CABINETS SEE 2434
- 25171 RADIO, PHONOGRAPH OR TELEVISION CABINETS
- 25173 FILING CABINETS OR CASES
- 25174 KITCHEN CABINETS EXC. WOOD SEE 24341
- 25179 CABINETS, NEC, OR CASES, NEC, HOUSEHOLD OR OFFICE EXC. CHINA CABINETS SEE 25141, DISPLAY CASES SEE 25411 OR 25421, OR EN CABINETS SEE 24341 OR 25174
- 2518 INFANTS OR CHILDRENS FURNITURE
- 25181 INFANTS OR CHILDRENS FURNITURE
- 2519 HOUSEHOLD OR OFFICE FURNITURE, NEC EXC. SEE 3271, STONE SEE 3281 OR TERRA COTTA SEE 3269
- 25199 HOUSEHOLD OR OFFICE FURNITURE, NEC EXC. SEE 32719, STONE SEE 32819 OR TERRA COTTA SEE 32699
- 253 PUBLIC BUILDING OR ED FURNITURE EXC. CONCRETE SEE 327, STONE SEE 328 OR TERRA COTTA SEE 326
- 2531 PUBLIC BUILDING OR ED FURNITURE EXC. CONCRETE SEE 3271, STONE 3281 OR TERRA COTTA SEE 3269
- 25311 SCHOOL FURNITURE
- 25312 SEATS FOR PUBLIC CONVEYANCES VIZ. AIRCRAFT, AUTOMOBILE, RAILROAD TRUCK OR SCHOOL BUS
- 25314 SEATS, AUDITORIUM, BLEACHER, CIRCUS, STADIUM OR THEATRE



- 25319 PUBLIC BUILDING FURNITURE, NEC EXC. CONCRETE SEE 32719, STONE SEE 32819 OR TERRA COTTA SEE 32699
- 254 LOCKERS, PARTITIONS OR SHELVING OR OFFICE OR RE FIXTURES
- 2541 WOOD LOCKERS, PARTITIONS OR SHELVING OR OFFICE OR STORE FIXTURES EXC. REFRIGERATED CABINETS, CASES OR LOCKERS SEE 3585

25411 WOOD LOCKERS, PARTITIONS OR SHELVING OR OFFICE OR STORE FIXTURES EXC. REFRIGERATED CABINETS, CASES OR LOCKERS SEE 35853

2542 METAL LOCKERS, OR SHELVING OR OFFICE OR STORE FIXTURES EXC. REFRIGERATED CABINETS, CASES OR LOCKERS SEE 3585, OR SAFES OR VAULTS SEE 3492

25421 METAL LOCKERS, OR SHELVING OR OFFICE OR STORE FIXTURES EXC. REFRIGERATED CABINETS, CASES OR LOCKERS SEE 35853, OR SAFES OR SEE 34921

259 MISCELLANEOUS FURNITURE OR FIXTURES EXC. SEE 327, STONE SEE 328 TERRA COTTA SEE 326

2591 VENETIAN BLINDS, SHADES, AWNINGS, CURTAIN RODS OR ACCESSORIES EXC. CANVAS AWNINGS OR SHADES SEE 2394

25911 VENETIAN BLINDS, SHADES, AWNINGS, CURTAIN RODS OR ACCESSORIES EXC. CANVAS AWNINGS OR SHADES SEE 23942

2599 FURNITURE OR FIXTURES, N.E.C. EXC. CONCRETE SEE 3271, STONE SEE 3281 OR TERRA COTTA SEE 3269

25991 HOSPITAL BEDS

- 25999 FURNITURE OR FIXTURES, NEC, OR RESTAURANT FURNITURE EXC. TABLE ARM CHAIRS SEE 25311, DENTAL, HOSPITAL, OPERATING ROOM OR OPTICIANS SEE 38412, HOSPITAL BEDS SEE 25991, CONCRETE SEE 32719, STONE SEE 32819 or TERRA COTTA SEE 32699. SEE STCC 6001-AJ FOR FULL DESCRIPTION
 - 26 PULP, PAPER OR ALLIED PRODUCTS
 - 261 PULP OR PULP MILL PRODUCTS
 - 2611 PULP OR PULP MILL PRODUCTS
 - 26111 PULP
 - 26112 PULP MILL BY-PRODUCTS
 - 262 PAPER EXC. BUILDING SEE 266
 - 2621 PAPER EXC. BUILDING SEE 2661
 - 26211 NEWSPRINT
 - 26212 GROUND WOOD PAPER, UN-COATED
 - 26213 PRINTING PAPER, COATED UNCOATED, COATED GROUND-WOOD PAPER, GROUNDWOOD PAPER CONTAINING LESS THAN 60 PERCENT GROUND-WOOD, COATED OR WRITING PAPER
 - 26214 WRAPPING PAPER, OR COARSE PAPER
 - 26217 SPECIAL INDUSTRIAL PAPER OR PAPER CAR LINERS
 - 26218 SANITARY TISSUE STOCK
 - 26219 PAPER, NEC EXC. BUILDINGPAPER SEE 26611-26619
 - 263 FIBREBOARD, PAPERBOARD PULPBOARD EXC. BUILDING
 - 2631 INSULATING BOARD SEE 266FIBREBOARD, PAPERBOARD PULPBOARD EXC. BUILDING INSULATING BOARD SEE
 - 26311 FIBREBOARD, PAPERBOARDPULPBOARD EXC. BUILDING INSULATING BOARD SEE 26611-26619
 - 264 CONVERTED PAPER OR BOARD PRODUCTS EXC. CONTAINERS OR BOXES SEE 265



- 2642 ENVELOPES EXC. SEE 2649
- 26421 ENVELOPES EXC. SEE 26491

2643 PAPER BAGS

- 26431 PAPER BAGS
- 2644 WALLPAPER
- 26441 WALLPAPER
- 2645 DIE-CUT PAPER OR PAPERBOARD PRODUCTS OR CARDBOARD
- 26451 OFFICE SUPPLIES
- 26452 COATED
- 26453 PAPERBOARDCLOSURES, FOR BOTTLES, CANS OR JARS VIZ. CAPS,COVERS, TOPS, ETC.
- 26459 DIE-CUT PAPER PRODUCTS, NEC, OR PAPERBOARD PRODUCTS OR CARDBOARD, NEC
- 2646 PRESSED OR MOLDED PULP GOODS
- 26461 BITUMINOUS FIBRE PIPE, SEWER OR DRAINAGE OR CONDUIT OR FITTINGS
- 26462 EGG CARTONS, CASES OR RELATED ARTICLES
- 26469 PRESSED OR MOLDED PULP GOODS, N. E. C.
- 2647 SANITARY PAPER PRODUCTS
- 26471 SANITARY TISSUES OR HEALTH PRODUCTS
- 26472 SANITARY OR COTTON SANITARY NAPKINS OR TAMPONS
- 2649 MISCELLANEOUS CONVERTED PAPER OR PAPERBOARD UCTS
- 26491 STATIONERY OR STATIONERY ENVELOPES, TABLETS OR RELATED ARTICLES
- 26492 WRAPPING PRODUCTS (GIFT WRAP, ETC.)
- 26495 BUSINESS MACHINE
- 26497 PACKING CUSHIONS, LINERS OR RELATED ARTICLES
- 26499 CONVERTED PAPER NEC, OR PAPERBOARD PRODUCTS, NEC

- 265 CONTAINERS OR BOXES, PAPERBOARD, FIBREBOARD PULPBOARD
- 2651 CONTAINERS OR BOXES, PAPERBOARD, FIBREBOARD PULPBOARD EXC. BUTTER,
- 26511 CONTAINERS OR BOXES, PAPERBOARD, FIBREBOARD PULPBOARD EXC. BUTTER, FROZEN FOOD, ICE CREAM MARGARINE BOXES OR CONTAINERS SEE 26542-26549
- 26514 BASKETS, HAMPERS OR TILL BOXES, PAPERBOARD OR FIBREBOARD
- 26515 PALLETS, SKIDS OR PLATFORMS, PAPERBOARD
- 2654 SANITARY FOOD CONTAINERS
- 26542 BOTTLES OR CARTONS OR OTHER LIQUID-TIGHT FOOD CONTAINERS
- 26543 PAPER, FIBREBOARD, BOARD OR PULPBOARD CANS, COVERS, CUPS, PAILS, STRAWS OR TUBS
- 26545 PAPER PLATES, DISHES, FORKS, SPOONS OR RELATED ARTICLES
- 26549 SANITARY FOOD NEC
- 2655 FIBRE CANS, DRUMS OR TUBES OR SIMILAR EXC. SANITARY FOOD CONTAINERS SEE 2654
- 26551 FIBRE CANS, DRUMS OR TUBES OR SIMILAR EXC. SANITARY FOOD CON TAINERS SEE 26542-26549
- 266 BUILDING PAPER OR BUILDING BOARD
- 2661 BUILDING PAPER OR BUILDING BOARD
- 26611 INSULATING BOARD
- 26612 CONSTRUCTION PAPER
- 26613 WALLBOARD EXC. HARDBOARD SEE 24993
- 26614 INSULATING MATERIAL EXC. INSULATING BOARD SEE
- 26615 26611 CONSTRUCTION PANELS, PARTITIONS, SIDING OR FORMS
- 2661927 BUILDING PAPER OR BUILDING BOARD, NEC PRINTED MATTER



- 271 NEWSPAPERS
- 2711 NEWSPAPERS

27111 NEWSPAPERS

- 272 PERIODICALS
- 2721 PERIODICALS
- 27211 PERIODICALS
- 273 BOOKS
- 2731 BOOKS
- 27311 BOOKS
- 274 MISCELLANEOUS PRINTED
- 2741 MATTER MISCELLANEOUS PRINTED
- 27411 MATTER CATALOGUES, DIRECTORIES, BUSINESS SERVICE TIONS OR ADVERTISING MATERIALS
- 27415 CARDS OR TICKETS EXC. GREETING CARDS SEE 27711
- 27417 LABELS, SEALS, TAGS OR WRAPPERS EXC. GOVERNMENT STAMP SEE 27419 OR ING SEE 27711
- 27419 PRINTED MATTER, NEC, OR BLUEPRINTS, BUILDING PLANS OR COMMERCIAL DESIGNS
- 276 MANIFOLD BUSINESS FORMS
- 2761 MANIFOLD BUSINESS FORMS
- 27611 MANIFOLD BUSINESS FORMS
- 277 GREETING CARDS, SEALS, LABELS OR TAGS
- 2771 GREETING CARDS, SEALS, LABELS OR TAGS
- 27711 GREETING CARDS, SEALS, LABELS OR TAGS
- 278 BLANKBOOKS, LOOSE LEAF BINDERS OR DEVICES
- 2781 BLANKBOOKS, LOOSE LEAF BINDERS OR DEVICES
- 27811 BLANKBOOKS, PADS OR TABLETS
- 27812 LOOSE LEAF BINDERS OR DEVICES
- 279 SERVICE INDUSTRIES FOR PRINTING TRADES

- 2791 SERVICE INDUSTRIES FOR PRINTING TRADES
- 27911 SERVICE INDUSTRIES FOR PRINTING TRADES, INCLUDING ELECTROTYPE, ENGRAVERS, LITHOGRAPHIC ORSTEREOTYPE PLATES, SHELLS, BLOCKS OR BARS
- 28 CHEMICALS OR ALLIED PRODUCTS
- 281 INDUSTRIAL INORGANIC OR ORGANIC CHEMICALS EXC. PESTICIDES SEE 287,DRUGS, MEDICINAL CHEMICALS OR MEDICINES SEE 283, NAVAL STORES ORDISTILLATION PRODUCTS see STCC 6001-AJ FOR FULL DESCRIPTION
- 2812 POTASSIUM OR SODIUM COMPOUNDS OR OTHER BASIC INORGANIC COMPOUNDS OR CHLORINE
- 28121 INORGANIC BLEACHING COMPOUNDS EXC. CHLORINE SEE 28128
- 28122 SODIUM ALKALIES
- 28123 SODIUM COMPOUNDS EXC. SODIUM ALKALIES SEE
- 28124 POTASSIUM ALKALIES
- 28125 POTASSIUM COMPOUNDS EXC. POTASSIUM ALKALIES SEE 28124
- 28126 BARIUM, CALCIUM, MAGNESIUM OR STRONTIUM COMPOUNDS EXC. BLEACHES SEE 28121 OR 28422
- 28128 CHLORINE
- 28129 ALKALIES, NEC
- 2813 INDUSTRIAL GASES, COMPRESSED, LIQUEFIED OR SOLID EXC. CHEMICAL WARFARE GASES SEE 2818, AMMONIA OR FLUORINE SEE 2819 OR CHLORINE SEE 2812
- 28132 ACETYLENE
- 28133 CARBON DIOXIDE
- 28134 ELEMENTAL GASES



- 28139 INDUSTRIAL GASES, NEC, 28180 MISCELLANEOUS ACYCLIC ORGANIC COMPRESSED, SOLID OR LIQUEFIED EXC. CHEMICAL WARFARE GASES SEE 28188, AMMONIA OR AMMONIA COMPOUNDS SEE 28191 OR 28198, CHLORINE SEE 28128 OR FLUORINE SEE 28100. SEE STCC 6001-AJ FOR FULL DESCRIPTION
- 2814 CRUDE PRODUCTS FROM COAL TAR, NATURAL GAS OR PETROLEUM EXC. ASPHALT, PITCHES OR TAR SEE 2911
- 28141 CRUDE PRODUCTS FROM COAL TAR, NATURAL GAS OR PETROLEUM EXC. ASPHALT, PITCHES OR TAR SEE 29116
- 2815 CYCLIC INTERMEDIATES OR DYES OR ORGANIC PIGMENTS (LAKES OR TONERS)
- 28151 CYCLIC INTERMEDIATES BENZENE, TOLUENE, NAPHTHALENE, ANTHRACENE, PYRIDINE, CARBAZOLE OR OTHER CYCLIC CHEMICAL PRODUCTS
- CYCLIC INTERMEDIATES BENZENE, 28152 TOLUENE, NAPHTHALENE, ANTHRACENE, PYRIDINE, CARBAZOLE OR OTHER CYCLIC CHEMICAL PRODUCTS (SEE ALSO 28151)
- 28156 ORGANIC DYES
- 28158 ORGANIC PIGMENTS (LAKES OR TONERS)
- INORGANIC PIGMENTS EXC. 2816 BLACKS SEE 2899 OR IC COLOR PIGMENTS SEE 2815
- TITANIUM PIGMENTS 28161
- 28162 LEAD PIGMENTS
- 28163 ZINC PIGMENTS
- 28169 INORGANIC PIGMENTS, NEC EXC. BLACKS SEE 28996 OR ORGANIC COLOR PIGMENTS SEE 28158
- INDUSTRIAL ORGANIC CHEMICALS, 2818 NEC EXC. GRAIN ALCOHOL FOR BEVERAGE PURPOSES SEE 2085, ESSENTIAL OILS OR FATTY ACIDS SEE 2899, ORGANIC DYES SEE 2815, PAINTS ORSEE STCC 6001-AJ FOR FULL DESCRIPTION

- CHEMICAL (SEE ALSO 28181 AND 28182) EXC. ORGANIC DYES SEE 28156
- 28181 MISCELLANEOUS ACYCLIC ORGANIC CHEMICAL EXC. ORGANIC DYES SEE 28156
 - 28182 MISCELLANEOUS ACYCLIC ORGANIC CHEMICAL EXC. ORGANIC DYES SEE 28156
 - 28183 MISCELLANEOUS CYCLIC CHEMICAL PRODUCTS
 - 28184 ALCOHOLS
 - 28185 GLYCOLS OR GLYCERINES
 - 28186 ORGANIC ACIDS OR SALTS EXC. ACID DYES SEE 28151-28158, OR FATTY ACIDS SEE 28994
 - 28187 MISCELLANEOUS ACYCLIC INORGANIC PRODUCTS (SEE ALSO 28180, 28181, EXC. ORGANIC DYES SEE 28156
 - 28188 CHEMICAL WARFARE GASES
 - 28189 INDUSTRIAL ORGANIC CALS, NEC EXC. GRAIN ALCOHOL FOR BEVERAGE PURPOSES SEE 28511-28519, PLASTIC MATERIALS, SYNTHETIC... (see STCC 6001-AJ FOR FULL DESCRIPTION)
 - 2819 INDUSTRIAL INORGANIC CHEMICALS, NEC EXC. MINING, MILLING OR PREPARING NATURAL BORON, SODIUM OR POTASSIUM COMPOUNDS SEE 1471, OR HOUSEHOLD BLEACHES SEE 2842. SEE STCC 6001-AJ FOR FULL DESCRIPTION.
 - 28190 INDUSTRIAL INORGANIC CHEMICALS, NEC (SEE ALSO 28199) EXC. MINING, ING OR OTHERWISE PREPARING NATURAL BORON, OR POTASSIUM COMPOUNDS SEE 14713, OR HOUSEHOLD see STCC 6001-AJ FOR FULL DESCRIPTION
 - 28191 AMMONIA OR AMMONIUM COMPOUNDS EXC. ANHYDROUS AMMONIA SEE 28198
 - 28192 NITRIC ACID
- 28193 SULPHURIC ACID



- 28194 EXC. NITRIC SEE 28192, OR SULPHURIC SEE 28193
- 28195 COBALT, COPPER, IRON, NICKEL 2841 OR ZINC COMPOUNDS
- 28196 ALUMINUM COMPOUNDS
- 28197 RADIO-ACTIVE OR NUCLEAR CHEMICALS
- 28198 ANHYDROUS AMMONIA
- INDUSTRIAL INORGANIC 28199 CHEMICALS, NEC EXC. MINING, MILLING OR PREPARING NATURAL BORON, SODIUM OR POTASSIUM COMPOUNDS SEE 14713, OR HOUSEHOLD BLEACHES SEE 28422. SEE STCC 6001-AJ FOR FULL DESCRIPTION
- PLASTIC MATERIALS OR 282 SYNTHETIC FIBRES, RESINS OR RUBBER EXC. GLASS SEE 322, PLASTIC OR RUBBER PRODUCTS SEE 30 OR KNITTING, SPINNING, 28422 SPECIALTY CLEANING, POLISHING THROWING OR WEAVING FIBRES OR SANITATION PREPARATIONS. SEE 22
- 2821 PLASTIC MATERIALS OR SYNTHETIC FIBRES, RESINS, RUBBERS OR IZABLE ELASTOMERS EXC.
- PLASTIC MATERIALS OR 28211 SYNTHETIC RESINS OR EXC. FABRICATED PLASTIC PRODUCTS SEE 30711-30719
- 28212 SYNTHETIC RUBBERS NIZABLE ELASTOMERS) EXC. FABRICATED RUBBER PRODUCTS SEE 30611-30619
- 28213 SYNTHETIC FIBERS EXC. GLASS 28441 SEE 32293
- DRUGS (BIOLOGICAL OR 283 BOTANICAL PRODUCTS) (MEDICINAL CHEMICALS OR PHARMACEUTICAL PREPARATIONS) 285
- 2831 DRUGS (BIOLOGICAL OR BOTANICAL PRODUCTS) (MEDICINAL CHEMICALS OR PHARMACEUTICAL PREPARATIONS)
- DRUGS FOR HUMAN USE 28311
- DRUGS FOR VETERINARY USE 28312

- INDUSTRIAL INORGANIC ACIDS 284 SOAP OR OTHER CLEANING PREPARATIONS, COSMETICS, PERFUMES OR OTHER TOILET
 - SOAP OR OTHER DETERGENTS EXC. SPECIALTY CLEANERS SEE 2842, SHAMPOOS OR SHAVING PRODUCTS SEE 2844 OR SYNTHETIC GYLCERIN SEE 2818
 - 28411 SYNTHETIC ORGANIC DETERGENTS EXC. SYNTHETIC GLYCERIN SEE 28185
 - 28419 SOAP OR OTHER DETERGENTS EXC. SHAMPOOS OR SHAVING PRODUCTS, SEE 28441, SPECIALTY CLEANERS SEE 28422-28423 OR SYNTHETIC ORGANIC DETERGENTS SEE 28411
 - 2842 SPECIALTY CLEANING, POLISHING OR SANITATION PREPARATIONS, OR HOUSEHOLD BLEACHES EXC. SOAP OR DETERGENTS SEE 2841 PESTICIDAL PREPARATIONS SEE 2879
 - OR SANITATION PREPARATIONS, OR HOUSEHOLD BLEACHES EXC. CIDAL PREPARATIONS SEE 28799
 - 28423 WAXES OR POLISHING RATIONS OR RELATED PRODUCTS
 - 2843 SURFACE ACTIVE OR ING AGENTS, SULFONATED OILS OR ASSISTANTS
- NONVULCANIZABLE ELASTOMERS 28431 SURFACE ACTIVE OR ING AGENTS, SULFONATED OILS OR ASSISTANTS
 - 2844 COSMETICS, PERFUMES OR OTHER TOILET EXC. ESSENTIAL OILS SEE 2899, OR SYNTHETIC FLA VORING OR PERFUME MATERIALS SEE 2818
 - COSMETICS, PERFUMES OR OTHER TOILET EXC. ESSENTIAL OILS SEE 28999, OR SYNTHETIC FLAVORING OR PERFUME MATERIALS SEE 28189
 - PAINTS, ENAMELS, LACQ UERS, SHELLACS OR VARNISHES, OR ALLIED PRODUCTS EXC. BONE, CARBON LAMP BLACKS, CALKING COMPOUNDS OR PRINTERS SEE 289, INORGANIC OR see STCC 6001-AJ FOR FULL DESCRIPTION



- 2851 PAINTS, ENAMELS, LACQUERS, SHELLACS OR VARNISHES, OR ALLIED PRODUCTS EXC. BONE, CARBON LAMP BLACKS SEE 2899, CAULKING COMPOUNDS SEE 2891, INORGANIC OR see STCC 6001-AJ FOR FULL DESCRIPTION
- 28511 PAINTS, ENAMELS, LACQUERS, SHELLACS OR VARNINISHES
- 28512 PAINT OILS, SOLVENTS OR THINNERS, PAINT DRYING INGREDIENTS OR RELATED PRODUCTS
- 28513 PUTTY
- 28519 PAINTS, ENAMELS, LACQUERS, SHELLACS OR VARNISHES OR ALLIED NEC, INCLUDING MIXED SHIPMENTS EXC. BONE, CARBON OR LAMP BLACKS 28996, CALKING COMPOUNDS see STCC 6001-AJ FOR FULL DESCRIPTION
- 286 GUM OR WOOD CHEMICALS
- 2861 GUM OR WOOD CHEMICALS EXC. SYNTHETIC DYES SEE 2815 OR SYNTHETIC CHEMICALS OR TANNING

MATERIALS SEE 2818

- 28612 GUM OR WOOD CHEMICALS EXC. SYNTHETIC DYES SEE 28151-28158 OR SYNTHETIC ORGANIC CHEMICALS OR TANNING MATERIALS SEE 28181-28189
- 287 AGRICULTURAL CHEMICALS
- 2871 FERTILIZERS EXC. MILLED, MINED OR OTHERWISE PREPARED NATURAL BORON, SODIUM OR POTASSIUM COM-
- 28712 SUPERPHOSPHATE SOLUTION OR NITROGEN FERTILIZER SOLUTION
- 28714 MISCELLANEOUS FERTILIZER COMPOUNDS
- 28719 FERTILIZERS, NEC EXC. MILLED, MINED OR OTHERWISE PREPARED NATURAL BORON, SODIUM OR POTASSIUM COMPOUNDS SEE 14713
- 2879 MISCELLANEOUS AGRICULTUR AL CHEMICALS

- 28799 AGRICULTURAL CHEMICALS, NEC, FUNGICIDES, HERBICIDES OR PLANT HORMONES, HOUSEHOLD OR INDUSTRIAL PESTICIDAL PREPARATIONS, OR AGRICULTURAL DISINFECTANTS, INSECTICIDES OR see STCC 6001-AJ FOR FULL DESCRIPTION
 - 289 MISCELLANEOUS CHEMICAL PRODUCTS
 - 2891 ADHESIVES
 - 28911 ADHESIVES, CEMENTS, GLUES, SIZES, CALKING COMPOUNDS OR SEALANTS EXC. ASBESTOS CEMENT SEE 32921-32929
 - 2892 EXPLOSIVES EXC. AMMUNITION SEE 1929 OR 1961 FIREWORKS OR SEE 2899
 - 28921 EXPLOSIVES EXC. AMMUNITIONTION SEE 19291-19299, 19611, FIREWORKS OR TECHNICS SEE 28993
 - 2893 PRINTING INK
 - 28931 PRINTING INK
 - 2899 CHEMICALS OR CHEMICAL PREPARATIONS, NEC
 - 28991 SALT, COMMON
 - 28993 FIREWORKS OR
 - 28994 FATTY ACIDS
 - 28995 WATER TREATING COMPOUNDS
 - 28996 BLACKS
 - 28997 MISCELLANEOUS CHEMICAL COMPOUNDS (ALSO SEE 28998) EXC. SEALANTS SEE 28911
 - 28998 MISCELLANEOUS CHEMICAL COMPOUNDS (ALSO SEE 28997) EXC. SEALANTS SEE 28911
 - 28999 CHEMICAL PRODUCTS, NEC EXC. SEALANTS SEE 28911
 - 29 PETROLEUM OR COAL PRODUCTS
 - 291 PRODUCTS OF PETROLEUM REFINING
 - 2911 PETROLEUM REFINING PRODUCTS EXC. LIQUEFIED PETROLEUM GASES SEE 2912 PETROLEUM COKE SEE 2991



- 29111 GASOLINE OR JET OR HIGH VOLATILE PETROLEUM FUELS EXC. NATURAL GAS OR LINE SEE 13121 OR 13211
- 29112 KEROSENE EXC. JET FUELS SEE 29111
- 29113 DISTILLATE FUEL OIL
- 29114 PETROLEUM LUBRICATING OR SIMILAR OILS, COMPOUNDS OR DERIVATIVES
- 29115 PETROLEUM LUBRICATING GREASES
- 29116 ASPHALT PITCHES OR TARS, FROM PETROLEUM, COAL COKE OVEN OR NATURAL GAS OILS OR OTHER LOW VOLATILE PETROLEUM FUELS
- 29119 PETROLEUM REFINING PRODUCTS, NEC EXC. LIQUEFIED PETROLEUM GASES SEE OR PETROLEUM COKE SEE 29913
- 2912 LIQUEFIED GASES, COAL OR PETROLEUM
- 29121 LIQUEFIED GASES, COAL OR PETROLEUM
- 295 PAVING OR ROOFING MATERIALS
- 2951 ASPHALT PAVING BLOCKS OR MIXTURES, INCLUDING CREOSOTED WOOD, TAR OR SITION OF ASPHALT OR TAR WITH OTHER MATERIALS
- 29511 ASPHALT PAVING BLOCKS OR MIXTURES, INCLUDING SOTED WOOD, TAR OR SITION OF ASPHALT OR TAR WITH OTHER MATERIALS
- 2952 ASPHALT COATINGS OR FELTS OR ROOFING CEMENTS EXC. PAINT SEE 2851 OR LINOLEUM OR TILE CEMENT SEE 2891
- 29521 ASPHALT OR TAR SATURATED FELTS, BOARDS OR ROOFING
- 29522 ASPHALT OR TAR CEMENTS COATINGS OR ROOFING CEMENTS OR PITCHES EXC. LINOLEUM OR TILE CEMENT SEE 28911
- 29523 ASPHALT SHEATHINGS, SHINGLES OR SIDINGS

- 29529 ASPHALT COATINGS OR FELTS, NEC EXC. PAINT 28511-28519 OR LINOLEUM OR TILE CEMENT SEE 28911
- 299 MISCELLANEOUS COAL OR PETROLEUM PRODUCTS
- 2991 MISCELLANEOUS COAL OR PETROLEUM PRODUCTS EXC. PETROLEUM REFINERY SEE 2911
- 29911 COAL OR COKE BRIQUETTES (FUEL BRICKS), INCLUDING ANTHRACITE CULM, BITUMINOUS SLACK, CHARCOAL,
- 29912 PEAT OR SAWDUST LUBRICANTS OR SIMILAR COMPOUNDS EXC. PETROLEUM REFINERY SEE 29114 OR 29115
- 29913 PETROLEUM COKE EXC. BRIQUETTES SEE 29911
- 29914 COKE PRODUCED FROM COAL
- 29915 DISTILLATE OR RESIDUAL FUEL OIL FROM COAL REFINING
- 29919 COAL OR PETROLEUM PRODUCTS, NEC EXC. DYES, DYE (CYCLIC) INTERMEDIATES SEE 28151-28158 OR PETROLEUM REFINERY SEE 29111-29119
- 30 RUBBER OR MISCELLANEOUS PLASTICS PRODUCTS
- 301 RUBBER TIRES OR INNER TUBES
- 3011 RUBBER TIRES OR INNER TUBES
- 30111 RUBBER PNEUMATIC TIRES PARTS
- 30114 RUBBER INNER TUBES
- 30115 TREAD RUBBER OR RUBBER TIRE SUNDRIES OR REPAIR MATERIALS
- 30119 RUBBER TIRES OR RELATED
- 302 PRODUCTS, NECRUBBER OR PLASTIC FOOTWEAR
- 3021 RUBBER OR PLASTIC FOOTWEAR, INCLUDING FABRICWITH RUBBER OR PLASTICSOLES
- 30211 FOOTWEAR, RUBBER OR RUBBER SOLED FABRIC, CANVASWITH RUBBER SOLES, LEATHER WITH VULCANIZED RUBBER SOLES OR PLASTIC WITH RUBBER



- 30212 WITH PLASTIC SOLES
- 303 RECLAIMED RUBBER
- 3031 RECLAIMED RUBBER
- 30311 RECLAIMED RUBBER
- 304 RUBBER OR PLASTIC HOSE BELTING
- 3041 RUBBER OR PLASTIC HOSEBELTING
- 30411 RUBBER OR PLASTIC BELTS OR BELTING
- 30412 RUBBER OR PLASTIC HOSE
- 306 MISCELLANEOUS FABRICATED RUBBER PRODUCTS
- 3061 MISCELLANEOUS FABRICATED RUBBER PRODUCTS
- 30613 SPONGE OR FOAM RUBBER GOODS
- 30614 RUBBER FLOOR OR WALL
- 30618 COVERINGS FABRICATED RUBBER PRODUCTS, NEC EXC. ELASTIC WEBBING SEE 22411, ELASTIC WEBBING PRODUCTS OR RUBBERIZED FABRIC GARMENTS SEE 23, SYNTHETIC RUBBERS SEE 28212, see STCC 6001-AJ FOR FULL DESCRIPTION
- 30619 FABRICATED RUBBER PRODUCTS, NEC EXC. ELASTIC WEBBING SEE 22411, ELASTIC WEBBING PRODUCTS OR RUBBERIZED FABRIC GARMENTS SEE 23, SYNTHETIC RUBBERS SEE 28212, see STCC 6001-AJ FOR FULL DESCRIPTION
- 307 MISCELLANEOUS PLASTIC PRODUCTS
- 3071 MISCELLANEOUS PLASTIC PRODUCTS EXC. ARTIFICIAL
- 30711 LEATHER SEE 2295 OR TIC MATERIALS SEE 2821 PLASTIC DINNERWARE OR HOUSEWARES
- 30712 PLASTIC PIPE, TUBING OR FITTINGS
- 30713 INDUSTRIAL (MOLDED) TIC PRODUCTS
- 30714 UNSUPPORTED VINYL OR POLYETHYLENE FILM OR SHEETING

- PLASTIC FOOTWEAR, ING FABRIC 30715 UNSUPPORTED PLASTIC OR WALL COVERINGS
 - 30716 EXPANDED OR FOAMED PLASTICS
 - 30717 PLASTIC LAMINATED RODS, SHEETS OR TUBES
 - 30718 PLASTIC PACKAGING OR SHIPPING CONTAINERS, BASKETS, BOTTLES, BOXES, CANS, CUPS, DRUMS, JARS, TUBS, TUBES OR TUMBLERSOR CAPS, CLOSURES, IN-SERTS, OR LINERS FOR see STCC 6001-AJ FOR FULL DESCRIPTION
 - 30719 MISCELLANEOUS FABRICATEDPLASTIC PRODUCTS, NECEXC. ARTIFICIAL LEATHER SEE 22951, PLASTIC MATERIALS SEE 28211, FOOTWEAR SEE 30212, TIC BELTING SEE 30411 OR see STCC 6001-AJ FOR FULL DESCRIPTION
 - 3072 MISCELLANEOUS PLASTIC PRODUCTS EXC. ARTIFICIAL LEATHER SEE 2295 OR TIC MATERIALS SEE 2821
 - 30729 MISCELLANEOUS FABRICATED PLASTIC PRODUCTS, NEC EXC. ARTIFICIAL LEATHER SEE 22951, PLASTIC MATERIALS SEE 28211, PLASTICFOOTWEAR SEE 30212, TIC BELTING SEE 30411 OR see STCC 6001-AJ FOR FULL DESCRIPTION
 - 31 DESCRIPTIONLEATHER OR LEATHER PRODUCTS
 - 311 LEATHER
 - LEATHER, FINISHED OR TANNED 3111
 - LEATHER, FINISHED OR TANNED 31111
 - 312 INDUSTRIAL LEATHER BELTING
 - 3121 INDUSTRIAL LEATHER BELTING
 - 31211 INDUSTRIAL LEATHER BELTING
 - 313 BOOT OR SHOE CUT STOCK FINDINGS, ALL MATERIALS
 - 3131 BOOT OR SHOE CUT STOCK FINDINGS, ALL MATERIALS
 - 31311 BOOT OR SHOE CUT STOCK FINDINGS, ALL MATERIALS



- 314 FOOTWEAR, LEATHER OR OTHER MATERIALS EXC. RUBBER OR PLASTIC SEE
- 3141 FOOTWEAR, LEATHER OR OTHER MATERIALS EXC. RUBBER OR PLASTIC SEE 3021 OR HOUSE SLIPPERS SEE 3142
- 31411 FOOTWEAR, LEATHER OR OTHER MATERIALS EXC. RUBBER SEE 30211, SEE 30212 OR HOUSE SLIPPERS SEE 31421
- 3142 HOUSE SLIPPERS, LEATHER OR OTHER MATERIALS
- 31421 HOUSE SLIPPERS, LEATHER OR OTHER MATERIALS
- 315 LEATHER GLOVES OR MITTENS
- 3151 LEATHER DRESS OR WORK GLOVES OR MITTENS EXC. ATHLETIC OR SPORTING SEE 3949 OR CLOTH AND COMBINED SEE 2381
- 31511 LEATHER DRESS OR WORK GLOVES OR MITTENS EXC. ATHLETIC OR SPORTING SEE 3949 OR CLOTH AND COMBINED SEE 23811-23812
- 316 LUGGAGE OR HANDBAGS, LEATHER OR OTHER MATERIALS, OR OTHER PERSONAL LEATHER GOODS EXC. PRECIOUS METAL SEE 391
- 3161 LUGGAGE OR HANDBAGS, LEATHER OR OTHER MATERIALS, OR OTHER PERSONAL LEATHER GOODS EXC. PRECIOUS METAL SEE 3911
- 31611 LUGGAGE OR HANDBAGS, LEATHER OR OTHER MATERIALS, OR OTHER PERSONAL LEATHER GOODS EXC. HAT BOXES, PAPER OR PAPERBOARD SEE 26511 OR PRECIOUS METAL SEE 39111
- 319 LEATHER GOODS, NEC
- 3199 LEATHER GOODS, NEC
- 31999 LEATHER GOODS, NEC
- 32 CLAY, CONCRETE, GLASS OR STONE PRODUCTS
- 321 FLAT GLASS
- 3211 FLAT GLASS
- 32111 SHEET (WINDOW) GLASS
- 32112 PLATE GLASS

- 32113 LAMINATED OR SAFETY
- 32119 FLAT GLASS, NEC
- 322 GLASS OR GLASSWARE, PRESSED OR BLOWN
- 3221 GLASS CONTAINERS
- 32211 GLASS CONTAINERS, OR GLASS CAPS OR COVERS GLASS BOTTLES SEE 32212
- 32212 GLASS BOTTLES
- 32219 GLASS CONTAINERS, NEC
- 3229 GLASS OR GLASSWARE, OR PRESSED, NEC EXC. ELECTRIC LIGHT BULBS SEE 3641, FLAT GLASS SEE 3211, GLASS CONTAINERS SEE 3221, GLASS WOOL INSULATION PRODUCTS (MINERAL WOOL) SEE 3296 OR OPTICAL LENSES SEE 3831. SEE STCC 6001-AJ FOR FULL DESCRIPTION
- 32291 ART, KITCHEN, NOVELTY OR TABLE GLASSWARE
- 32292 LIGHTING GLASSWARE EXC. COMPLETE ELECTRIC LIGHT BULBS SEE 36411
- 32293 GLASS FIBRE
- 32294 GLASS MIRRORS
- 32295 GLASS BLOCKS, BRICK, SKYLIGHTS OR RELATED PRODUCTS
- 32296 ELECTRONIC GLASSWARE COMPLETE ELECTRONIC SEE 36711
- 32299 GLASS OR GLASSWARE, OR PRESSED, NEC EXC. GLASS SEE 32111-32119, GLASS CONTAINERS SEE 32211-32119, GLASS WOOL INSULATION PRODUCTS ERAL WOOL) SEE 32961 OR See STCC 6001-AJ FOR FULL DESCRIPTION
- 324 HYDRAULIC CEMENT
- 3241 HYDRAULIC CEMENT
- 32411 HYDRAULIC CEMENT, NATURAL, PORTLAND OR MASONRY
- 32412 READY-MIX CEMENT OR CONCRETE, DRY
- 325 STRUCTURAL CLAY PRODUCTS



- 3251 CLAY BRICK OR STRUCTURAL CLAY TILE EXC. CERAMIC FLOOR OR WALL TILE SEE 3253, CLAY OR NONCLAY REFRACTORIES SEE 3255, GLASS SEE 3229 OR SAND LIME SEE 3299
- 32511 BRICK OR BLOCKS, CLAY OR SHALE EXC. CLAY OR NONCLAY REFRACTORIES SEE 32551-32552, GLASS SEE 32295 OR SAND LIME SEE 32999

32512 GLAZED BRICK OR BLOCKS, CLAY, SHALE OR CERAMIC, OR FACING MOLDING OR TILE OR STRUCTURAL HOLLOW TILE, GLAZED OR NOT GLAZED EXC. CERAMIC FLOOR OR WALL TILE SEE 32531... (SEE STCC 6001-AJ FOR FULL DESCRIPTION)

- 3253 CERAMIC FLOOR OR WALL TILE EXC. DRAIN TILE SEE3259 OR STRUCTURAL CLAY TILE SEE 3251
- 32531 CERAMIC, ENAMEL, FAIENCE, PROMENADE OR QUARRY FLOOR OR WALL TILE EXC. DRAIN TILE SEE 32592 OR STRUCTURAL CLAY TILE SEE 32512
- 3255 REFRACTORIES, CLAY OR NONCLAY
- 32551 CLAY REFRACTORIES
- 32552 NONCLAY REFRACTORIESDEAD BURNED MAGNESIA OR MAGNESITE SEE 32953
- 3259 MISCELLANEOUS STRUCTURAL CLAY PRODUCTS
- 32591 CLAY CONDUIT, CULVERTS, PIPE OR FITTINGS
- 32592 CLAY DRAIN TILE
- 32593 CLAY ARCHITECTURAL TERRA COTTA
- 32594 CLAY ROOFING TILE
- 32595 CLAY TILE BEAMS, CHANNELS, DOUBLE TREES, GIRDERS OR JOISTS, REINFORCED
- 32599 STRUCTURAL CLAYPRODUCTS, NEC
- 326 POTTERY OR RELATED PRODUCTS

- 3261 VITREOUS CHINA PLUMBING FIXTURES OR VITREOUS CHINA OR EARTHENWARE BATHROOM ACCESSORIES OR FITTINGS
- 32611 VITREOUS CHINA PLUMBING FIXTURES OR VITREOUS CHINA OR EARTHENWARE BATHROOM ACCESSORIES OR FITTINGS
- 3262 VITREOUS CHINA KITCHEN TABLE ARTICLES OR FINE EARTHENWARE OR WHITEWARE)
- 32621 VITREOUS CHINA KITCHEN TABLE ARTICLES OR FINE EARTHENWARE OR WHITEWARE)
- 3264 PORCELAIN ELECTRICAL SUPPLIES, STEATITE OR OTHER CERAMIC ELECTRICAL SUPPLIES
- 32641 PORCELAIN ELECTRICAL SUPPLIES, STEATITE OR OTHER CERAMIC ELECTRICAL SUPPLIES
- 3269 MISCELLANEOUS POTTERY PRODUCTS
- 32699 POTTERY PRODUCTS, NEC
- 327 CONCRETE, GYPSUM, OR PLASTER PRODUCTS
- 3271 CONCRETE PRODUCTS EXC. READY-MIX CONCRETE SEE 3273
- 32711 CONCRETE BRICK OR BLOCKS
- 32713 CONCRETE PILING, POLES POSTS
- 32714 CONCRETE CONDUIT, CULVERTS, DRAINS, PIPE OR TILE
- 32715 CONCRETE STRUCTURAL SHAPES, REINFORCED
- 32719 CONCRETE PRODUCTS, NEC
- 3273 READY-MIX CONCRETE, WET
- 32731 READY-MIX CONCRETE, WET
- 3274 LIME OR LIME PLASTER
- 32741 LIME OR LIME PLASTER
- 3275 GYPSUM PRODUCTS
- 32751 GYPSUM LATH
- 32752 GYPSUM PLASTER
- 32753 GYPSUM BUILDING EXC. LATH SEE 32751, PLASTER SEE 32752 OR WALLBOARD SEE 32754



- 32754 GYPSUM WALLBOARD
- 32759 GYPSUM PRODUCTS EXC. GYPSUM BUILDING SEE 32751-32753
- 328 CUT STONE OR STONE PROD UCTS
- 3281 CUT STONE OR STONE PROD UCTS
- 32811 CUT GRANITE OR GRANITE PRODUCTS
- 32812 CUT LIMESTONE OR LIME STONE PRODUCTS
- 32813 CUT MARBLE OR MARBLE PRODUCTS
- 32814 CUT SLATE, SOAPSTONE, TALC OR RELATED PRODUCTS
- 32819 CLAY STONE OR STONE UCTS, NEC
- 329 ABRASIVES, ASBESTOS UCTS OR MISCELLANEOUS NONMETALLIC MINERAL PRODUCTS
- 3291 ABRASIVE PRODUCTS
- 32911 NONMETALLIC ARTIFICIAL ABRASIVES, FLOUR TIC ABRASIVES), POWDERS OR SIZED GRAINS
- 32912 NONMETALLIC BONDED ABRASIVE PRODUCTS, NONMETALLIC COATED ABRASIVES, OR DIAMOND ABRASIVES
- 32914 METAL ABRASIVES OR METAL SCOURING PADS, SOAP IMPREGNATED
- 32919 ABRASIVE PRODUCTS, NEC
- 3292 ASBESTOS PRODUCTS OR ASPHALT FLOOR TILE EXC. ASBESTOS PAPER SEE 2661, OR GASKETS OR PACKING 3293
- 32921 ASBESTOS FRICTION MATERIAL
- 32922 ASBESTOS CEMENT PRODUCTS
- 32923 ASPHALT OR VINYL FLOOR TILE EXC. ASPHALTED FELT BASE OR OTHER HARD SURFACE FLOOR COVERINGS SEE 39921 OR CORK TILE SEE 24941
- 32924 ASBESTOS INSULATION
- 32929 ASBESTOS PRODUCTS, NEC EXC. ASBESTOS PAPER SEE 26612, OR GASKETS OR PACKING SEE 32931-32932

- 3293 GASKETS OR PACKING
- 32931 GASKETS, ALL TYPES
 - 32932 PACKING, ALL TYPES
 - 3295 NONMETALLIC EARTHS OR MINERALS, GROUND OR TREATED IN ANY OTHER NER EXC. COAL SEE 1111-1122 OR 2991, CRUSHED STONE SEE 1421, DIATOMACEOUS OR see STCC 6001-AJ FOR FULL description
 - 32951 VERMICULITE, EXFOLIATED, LOOSE
 - 32952 LIGHT WEIGHT AGGREGATES, CLAYS OR SLAGS, GROUND TREATED IN ANY OTHER MANNER EXC. GROUND OR OTHERWISE TREATED AT SITE SEE 14911-14919, OR DIATOMACEOUS OR see STCC 6001-AJ FOR FULL DESCRIPTION
 - 32953 MAGNESITE OR MAGNESIA, CALCINED, DEAD BURNED OR GROUND
 - 32954 PYROPHILLITE, STEATITE (SOAPSTONE) OR TALC, GROUND OR OTHERWISE TREATED
 - 32955 FELDSPAR, GROUND OR OTH ERWISE TREATED
 - 32956 GROUND UNCALCINED GYPSITE OR ANHYDRITE
 - 32957 MICA, GROUND OR TREATED
 - 32958 NATURAL GRAPHITE (BLACK LEAD), BLENDED, GROUND, PULVERIZED OR REFINED
 - 32959 NONMETALLIC MINERALS OR EARTHS, GROUND OR IN ANY OTHER MANNER EXC. COAL SEE 11111-11222, CRUSHED STONE SEE 14211-14219 OR SAND SEE 14413
 - 3296 MINERAL WOOL EXC. ASBESTOS INSULATION SEE 3292 OR TEXTILE GLASS FIBRES SEE 3229
 - 32961 MINERAL WOOL EXC. ASBESTOS INSULATION SEE 32924 OR TEXTILE GLASS FIBRES SEE 32293
 - 3299 MISCELLANEOUS MINERAL PRODUCTS



- 32996 NONMETALLIC MINERAL LATING MATERIALS EXC. ASBESTOS SEE 32924, GYPSUM SEE 32753, MINERAL WOOL SEE 32961 OR PAPER SEE 26614
- 32999 NONMETALLIC MINERAL UCTS, NEC, PAPIERMACHE ART GOODS, STATUARY GOODS, URNS OR VASES
- 33 PRIMARY METAL PRODUCTS, INCLUDING GALVANIZED COATING OR OTHER ALLIED PROCESSING SEE 34994
- 331 STEEL WORKS, ROLLING MILL, OR OTHER REDUCTION PLANT PRODUCTS, GALVANIZED PRODUCTS EXC. COATING OR OTHER ALLIED PROCESSING SEE 34994
- 3311 BLAST OR METALLIZING FURNACE OR COKE OVEN PRODUCTS EXC. COKE, OR COKE BREEZE OR
- 33111 PIG IRON
- 33112 FURNACE SLAG EXC. GROUND OR OTHERWISE TREATED SEE 32952
- 33115 METALLIZING PLANT PRODUCTS
- 33119 BLAST FURNACE, OPEN HEARTH, ROLLING MILL OR COKE OVEN PRODUCTS, NEC XC. ASPHALT, PITCHES OR ARS SEE 29116, CRUDE RODUCTS, OR CHEMICALS 28, METALLIC ORES SEE10
- 3312 PRIMARY IRON OR STEEL
 PRODUCTS, INCLUDING
 GALVANIZED PRODUCTS EXC.
 COATING OR ALLIED PROCESSING
 SEE 34994 OR OVEN PRODUCTS
 SEE 3311
- 33121 STEEL INGOT OR SEMI-FINISHED SHAPES
- 33122 IRON OR STEEL PLATES
- 33123 IRON OR STEEL SHEET OR STRIP
- 33124 IRON OR STEEL BARS, BAR SHAPES OR RODS
- 33125 STRUCTURAL SHAPES OR PILING, STEEL MILL PRODUCTS
- 33126 IRON OR STEEL PIPE, OR FITTINGS
- 33127 TIN MILL PRODUCTS

- 33128 RAILWAY TRACK MATERIAL VIZ. RAILS, JOINT BARS, TIE PLATES OR RELATED PRODUCTS
 - 33129 PRIMARY IRON OR STEEL PRODUCTS, N.E.C.
 - 3313 ELECTROMETALLURGICAL PRODUCTS EXC. COPPER
 - 33131 FERROMANGANESE
 - 33132 FERROCHROME
 - 33133 FERROSILICON
 - 33134 ADDITIVE ALLOYS EXC. COPPER
 - 33135 ELECTROMETALLURGICAL PRODUCTS, NEC EXC. ALUMINUM, MAGNESIUM OR COPPER
 - 33139 FERROALLOYS, NEC
 - 3315 STEEL WIRE, NAILS OR SPIKES, INCLUDING GALVANIZED EXC. COATING OR OTHER ALLIED PROCESSING SEE 34994
 - 33151 NONINSULATED FERROUS ROPE, CABLE OR STRAND
 - 33152 STEEL NAILS, STAPLES, TACKS, BRADS OR SPIKES EXC. RAILWAY SPIKES SEE 33128
 - 33155 STEEL WIRE EXC. NEOUS FABRICATED WIRE PRODUCTS SEE 34812-34819
 - 332 IRON OR STEEL CASTINGS, INCLUDING GALVANIZED COATING OR OTHER ALLIED

PROCESSING SEE 34994

- 3321 IRON OR STEEL CASTINGS, INCLUDING GALVANIZED COATING OR OTHER ALLIED PROCESSING SEE 34994
- 33211 IRON OR STEEL CAST PIPE OR FITTINGS
- 33219 IRON OR STEEL CASTINGS, NEC
- 333 NONFERROUS METAL PRIMARY SMELTER PRODUCT VIZ. SLAB, INGOT, PIG, ETC., OR RESIDUES
- 3331 PRIMARY COPPER SMELTER PRODUCTS
- 33311 PRIMARY COPPER OR COPPER BASE ALLOY PIG, SLAB OR INGOTS, ETC.



- 33312 COPPER MATTE, SPEISS, FLUE 33511 DUST OR RESIDUES, ETC.
- 3332 PRIMARY LEAD SMELTER PRODUCTS
- 33321 LEAD PIG, SLAB, INGOTS BULLION EXC. SOLDER, BITT OR TYPE METAL SEE 33567
- 33322 LEAD MATTE, SPEISS, FLUE DUST, DROSS, SLAG, SKIMMINGS, ETC.
- 3333 PRIMARY ZINC SMELTER PRODUCTS
- 33331 ZINC SMELTER PRODUCTS, VIZ. SPELTER, PIG SLAB INGOTS
- 33332 ZINC DROSS, RESIDUES, ASHES, ETC.
- 3334 PRIMARY ALUMINUM SMELTER PRODUCTS
- 33341 PRIMARY ALUMINUM BLOOMS, PIG, SLAB OR INGOTS
- 33342 ALUMINUM RESIDUES, ETC.
- 3339 MISCELLANEOUS PRIMARY NONFERROUS METAL PRODUCTS, VIZ. ANODES, DES, BILLETS, BLOOMS, IG, SLAB OR INGOTS
- 33391 MAGNESIUM PIG, SLAB OR INGOTS
- 33392 MANGANESE PIG, SLAB OR INGOTS
- 33393 MOLYBDENUM PIG, SLAB OR INGOTS
- 33394 NICKEL PIG, SLAB OR INGOTS
- 33395 TIN OR TIN BASE ALLOY PIG, SLAB OR INGOTS EXC. SOLDER, BABBITT OR TYPE METAL SEE 33567
- 33396 TITANIUM PIG, SLAB OR INGOTS
- 33398 MISCELLANEOUS NONFERROUS METAL RESIDUES, SOLDER, BABBITT OR TYPE METAL RESIDUES
- 33399 PRIMARY NONFERROUS METAL INGOTS, PIG OR SLAB, NEC
- 335 NONFERROUS METAL BASIC SHAPES EXC. COATING OR OTHER ALLIED PROCESSING SEE 34994
- 3351 BRASS, BRONZE OR COPPER BASIC OR OTHER COPPER BASE ALLOY SHAPES EXC. COATING OR OTHER ALLIED PROCESSING SEE 34994

- 33511 COPPER, BRASS OR BRONZE OR OTHER COPPER BASE ALLOY RODS OR BARS
- 33512 COPPER, BRASS, BRONZE OR OTHER COPPER BASE ALLOY PLATE, SHEET OR STRIP
- 33513 COPPER, BRASS, BRONZE OR OTHER COPPER BASE ALLOY PIPE OR TUBE
- 33519 COPPER, BRASS, BRONZE OR OTHER COPPER BASE ALLOY SHAPES, NEC
- 3352 ALUMINUM OR ALUMINUM ALLOY BASIC SHAPES EXC. COATING OR OTHER ALLIED PROCESSING SEE 34994 OR ALUMINUM FOIL OR FOIL STOCK SEE 34992
- 33521 ALUMINUM OR ALUMINUM ALLOY PLATE OR SHEET
- 33523 ALUMINUM OR ALUMINUM ALLOY RODS OR BARS
- 33524 ALUMINUM OR ALUMINUM ALLOY PIPE OR TUBE
- 33529 ALUMINUM OR ALUMINUM ALLOY BASIC SHAPES, NEC EXC. ALUMINUM FOIL OR FOIL STOCK SEE 34992
- 3356 MISCELLANEOUS NONFERROUS METAL BASIC SHAPES, VIZ. BARS, PIPE, PLATES, SHEET, STRIP OR TUBING EXC. COATING OR OTHER ALLIED PROCESSING SEE 34994
- 33561 MAGNESIUM OR MAGNESIUM BASE ALLOY BASIC SHAPES
- 33562 LEAD OR LEAD BASE ALLOY BASIC SHAPES EXC. SOLDER, BABBITT OR TYPE METAL SEE 33567
- 33563 NICKEL OR NICKEL BASE ALLOY BASIC SHAPES
- 33564 ZINC OR ZINC BASE ALLOY BASIC SHAPES
- 33565 TITANIUM BASIC SHAPES
- 33566 WELDING RODS, BARS OR WIRE
- 33567 SOLDER, BABBITT OR TYPE METAL SHAPES



- 33569 NONFERROUS METAL BASIC SHAPES, NEC EXC. INCLUDED IN PRIMARY IN DUSTRIES SEE 33398
- 3357 NONFERROUS METAL OR

LATED WIRE EXC. COATING

OR OTHER ALLIED PROCESS

ING SEE 34994

- 33571 ALUMINUM OR ALUMINUM ALLOY WIRE, CABLE OR STRAND, BARE
- 33572 COPPER OR COPPER BASE ALLOY WIRE, STRAND OR CABLE, BARE
- 33573 NONFERROUS METAL OR NONFERROUS METAL BASE ALLOY WIRE, BARE EXC. ALUMINUM SEE 33571 OR COPPER SEE 33572
- 33574 WIRE OR CABLE, ENAMELED OR COVERED, ALL TYPES
- 336 NONFERROUS METAL OR NONFERROUS METAL BASE ALLOY CASTINGS EXC. COATING OR OTHER ALLIED PROCESSING SEE 34994
- 3361 ALUMINUM OR ALUMINUM ALLOY CASTINGS EXC. ING OR OTHER ALLIED PRO-
- 33612 CESSING SEE 34994 ALUMINUM OR ALUMINUM ALLOY CASTINGS EXC. ING UTENSILS SEE 36311

3362 BRASS, BRONZE, COPPER OR OTHER COPPER BASE ALLOY CASTINGS EXC. COATING OR OTHER ALLIED PROCESSING SEE 34994

- 33621 BRASS, BRONZE, COPPER OR OTHER COPPER BASE ALLOY CASTINGS
- 3369 MISCELLANEOUS NONFERROUS METAL CASTINGS EXC. ING OR OTHER ALLIED PROCESSING SEE 34994
- 33691 MAGNESIUM OR MAGNESIUM BASE ALLOY CASTINGS
- 33692 ZINC OR ZINC BASE ALLOY CASTINGS
- 33693 LEAD, LEAD BASE ALLOY, BABBITT OR WHITE METAL CASTINGS

- 33699 NONFERROUS METAL CASTINGS, N.E.C.
- 339 MISCELLANEOUS PRIMARY METAL PRODUCTS EXC. ING OR OTHER ALLIED PRO-CESSING SEE 34994
- 3391 IRON OR STEEL FORGINGSEXC. COATING OR OTHERALLIED PROCESSING SEE 34994
- 33911 IRON OR STEEL FORGINGS
- 3392 NONFERROUS METAL EXC. COATING OR OTHER ALLIED PROCESSING SEE 34994
- 33921 NONFERROUS METAL
- 3399 PRIMARY METAL PRODUCTS, NEC EXC. COATING OR ALLIED PROCESSING SEE 34994
- 33991 METAL POWDER, FLAKES ORPASTE
- 33992 NONFERROUS METAL NAILS, BRADS, SPIKES OR STAPLES
- 33999 PRIMARY METAL PRODUCTS, NEC
- 34 FABRICATED METAL EXC. ORDNANCE SEE 19, MACHINERY SEE 35 OR 36, OR TRANSPORTATION EQUIP-MENT SEE 37
- 341 METAL CANS
- 3411 METAL CANS
- 34111 METAL CANS, INCLUDINGMIXED WITH CAN BOTTOMS TOPS
- 342 CUTLERY, HAND TOOLS ORGENERAL HARDWARE
- 3421 CUTLERY, OTHER THANTRICAL
- 34211 KITCHEN OR TABLE CUTLERY OR RELATED CUTTING ANCES, OTHER THAN ELEC-TRICAL
- 34213 SCISSORS OR SHEARS, THAN ELECTRICAL
- 34215 RAZOR BLADES OR RAZORS, OTHER THAN ELECTRICAL
- 34219 CUTLERY, NEC, OTHER THAN ELECTRICAL
- 3423 EDGE OR HAND TOOLS EXC. HAND SAWS OR SAW BLADES SEE 3425 OR MACHINE SEE 3541 OR 3542
- 34231 MECHANICS HAND SERVICE TOOLS OR LIGHT FORGED HAMMERS



- 34232 EDGE TOOLS
- 34233 FILES, RASPS OR FILE ACCESSORIES
- 34234 SHOVELS, SPADES, OR SCRAPERS
- 34235 HEAVY FORGED TOOLS VIZ. SLEDGES, PICKS, PICK MATTOCKS, MAULS, OR BARS
- AGRICULTURAL HAND TOOLS OR 34236 PARTS VIZ. FORKS, HOES, HUSKERS, RAKES, ROLLERS, WEEDERS, ETC. EXC. EDGED TOOLS SEE 34232, WHEELED TRANSPORTATION EQUIPMENT SEE 3799
- HAND TOOLS, NEC EXC. SAWS OR 34239 SAW BLADES SEE 34251 OR MACHINE TOOLS SEE 35412 OR 35421
- 3425 HAND SAWS OR SAW BLADES
- HAND SAWS OR BLADES OR SAW 34251 ACCESSORIES
- 3428 BUILDERS OR CABINET WARE OR FIREPLACE EQUIPMENT
- 34281 DOOR OR WINDOW HARDWARE
- 34282 FIREPLACE EQUIPMENT, DAMPERS, IRONS OR FIRE SCREENS, HARDWARE
- 34283 CABINET SEE 34264
- CABINET HARDWARE, HINGES OR 34284 LOCKS
- 34285 HOOKS, CLAMPS, CLIPS, FASTENERS OR SHELF HARDWARE OR HANGERS EXC. OR WINDOW SEE 34281
- 34289 BUILDERS HARDWARE, NEC
- 3429 MISCELLANEOUS HARDWARE EXC. BUILDERS SEE 3428
- 34291 TRANSPORTATION EQUIPMENT HARDWARE
- 34292 FURNITURE HARDWARE OR HARDWARE FOR OFFICE OR HOUSEHOLD FURNITURE
- 34293 VACUUM OR INSULATED BOTTLES, JUGS OR CHESTS

- 34294 HOSE FITTINGS, NOZZLES, COUPLINGS OR REELS
- 34298 HARDWARE, NEC
- 34299 HARDWARE, NEC
- 343 PLUMBING FIXTURES OR HEATING APPARATUS EXC. ELECTRIC SEE 36
- 3431 METAL SANITARY WARE, INCLUDING ENAMELED EXC. VITREOUS SANITARY WARE SEE 3261
- 34311 CAST IRON SANITARY WARE, INCLUDING ENAMELED
- 34312 METAL SANITARY WARE, OTHER THAN CAST IRON, INCLUDING ENAMELED
- 3432 PLUMBING FIXTURE OR TRIM (BRASS GOODS)
- 34321 PLUMBING FIXTURE OR TRIM VIZ. BATH, SHOW ER, SINK OR LAVATORYFITTINGS, LAVATORY LEGS, STRAINERS, ETC. (BRASS GOODS)
- 3433 HEATING EQUIPMENT, OTHER THAN ELECTRICAL
- 34331 OIL BURNERS, RESIDENTIAL OR INDUSTRIAL
- HINGES, HASPS OR BUTTS EXCEPT 34332 WARM AIR FURNACES EXC. FLOOR OR WALL SEE 34339
 - 34333 CAST IRON HEATING BOILERS, RADIATORS OR TORS
 - 34334 DOMESTIC HEATING STOVES, OTHER THAN ELECTRICAL
 - 34335 STEEL HEATING BOILERS
 - PARTS FOR NONELECTRIC HEATING 34336 EQUIPMENT
 - HEATING EQUIPMENT, NEC, OTHER 34339 THAN ELECTRICAL
 - 344 FABRICATED STRUCTURAL METAL PRODUCTS
 - 3441 FABRICATED STRUCTURAL METAL PRODUCTS
 - 34411 FABRICATED STRUCTURAL IRON OR STEEL PRODUCTS



- 34412 FABRICATED STRUCTURAL METAL PRODUCTS EXC. IRON OR STEEL SEE 34411
- 3442 METAL OR METAL COVERED DOORS, SASH, FRAMES, MOLDING OR TRIM
- 34421 METAL DOORS OR DOOR FRAMES EXC. SCREEN AND STORM DOORS SEE 34425
- 34422 METAL WINDOW FRAMES OR SASH EXC. STORM SASH OR SCREEN AND STORM SASH 34425
- 34423 METAL MOLDING OR TRIM OR STORE FRONTS EXC. MOTOR VEHICLE BODY TRIM SEE 34613
- 34425 METAL DOOR OR WINDOW SCREENS, SCREEN OR STORM DOORS, STORM WINDOWS, COMBINATION SCREEN AND STORM DOORS OR WINDOWS, OR METAL WEATHER STRIP
- 3443 FABRICATED PLATE (BOILER SHOP PRODUCTS)
- 34431 HEAT EXCHANGERS OR STEAM CONDENSERS
- 34432 FABRICATED STEEL PLATE FOR PIPE, PENSTOCKS, TUNNEL LININGS, ETC.
- 34433 STEEL POWER BOILERS, PARTS OR ATTACHMENTS
- 34434 GAS CYLINDERS (PRESSURE TANKS)
- 34435 METAL TANKS EXC. PRESSURE SEE 34434
- 34439 FABRICATED PLATE PRODUCTS, NEC
- 3444 SHEET METAL PRODUCTS CONTAINERS, SUCH AS BOXES, KEGS, PAILS, ETS, CRATES, ETC. SEE 34615
- 34441 SHEET METAL ROOFING, CEILING OR SIDING
- 34442 SHEET METAL CULVERTS, FLUMES, IRRIGATION PIPE OR SIMILAR ARTICLES
- 34443 SHEET METAL CORNICES, SKYLIGHTS OR ROOF VENTILATORS
- 34444 SHEET METAL STOVE, FURNACE OR CHIMNEY PIPE, ELBOWS, DUCTS OR

- 34445 SHEET METAL ROOF EQUIPMENT
- 34446 SHEET METAL OR METAL COVERED BINS, VATS OR TUBS
- 34447 SHEET METAL AWNINGS OR CANOPIES
- 34449 SHEET METAL PRODUCTS,
- 3446 ARCHITECTURAL OR TAL METAL WORK
- 34461 ORNAMENTAL METAL WORK, LAMP POSTS, LATTICEWORK, GRILLWORK, ETC.
- 34462 SCAFFOLDING, LADDERS OR RELATED ARTICLES
- 34464 STAIRS, STAIRCASES, BALCONIES, FIRE ESCAPES, RAILINGS, PORTABLE GANGWAYS, PLATFORMS, STAIRWAYS, ETC.
- 34469 ARCHITECTURAL METAL NEC
- 3449 MISCELLANEOUS METAL WORK
- 34492 PREFABRICATED OR METAL BUILDINGS OR PARTS
- 34499 METAL CONSTRUCTION MATERIALS, N. E. C.
- 345 BOLTS, NUTS, SCREWS, RIVETS, WASHERS OR OTHER INDUSTRIAL FASTENERS
- 3452 BOLTS, NUTS, SCREWS, RIVETS, WASHERS OR OTHER INDUSTRIAL FASTENERS
- 34521 BOLTS, NUTS, SCREWS, RIVETS OR WASHERS EXC. TOGGLE OR EXPANSION SEE 34529
- 34529 INDUSTRIAL FASTENERS, VIZ. DOWELS, COTTER EXPANSION OR TOGGLE BOLTS, ETC.
- 346 METAL STAMPINGS
- 3461 METAL STAMPINGS
- 34611 VITREOUS ENAMELED METAL PRODUCTS VIZ. COOKING KITCHEN UTENSILS, REFRIGERATOR PARTS, WASHING MACHINE PARTS, ETC.
- 34612 STAMPED OR SPUN COOKING OR KITCHEN HOLD UTENSILS
- 34613 AUTOMOBILE STAMPINGS



- 34614 METAL CLOSURES VIZ. CAPS, 3494 COVERS, BOTTOMS TOPS
- 34615 METAL BOXES, BASKETS, BUCKETS, PAILS OR CRATES EXC. SHIPPING SEE 34912-34919 OR 34997
- 34616 DISPENSERS, HOLDERS OR CONTAINERS, NAPKIN, TISSUE OR TOWEL, ETC.
- 34619 METAL STAMPINGS, NEC
- 348 MISCELLANEOUS FABRICATED WIRE PRODUCTS EXC. STEEL WIRE SEE 3315
- 3481 MISCELLANEOUS FABRICATED WIRE PRODUCTS
- 34812 WIRE SPRINGS
- 34813 WIRE FENCING OR FENCE POSTS 34992 OR GATES OR FITTINGS
- 34814 WIRE CLOTH OR OTHER WIRE PRODUCTS
- 34815 WIRE CHAIN
- 34816 BARBED OR TWISTED WIRE
- 34817 WELDED WIRE FABRIC OR MESH
- 34819 FABRICATED WIRE NEC
- 349 MISCELLANEOUS FABRICATED METAL PRODUCTS
- 3491 METAL SHIPPING VIZ. BARRELS, CANS, DRUMS, KEGS, PAILS, ETC.
- 34912 STEEL SHIPPING VIZ. BARRELS, CANS, DRUMS, KEGS, PAILS, ETC.
- 34913 METAL SHIPPING REELS
- 34919 METAL SHIPPING CONTAINERS, NEC. VIZ. BARRELS, CANS, DRUMS, KEGS, ETC.
- 3492 METALS SAFES OR VAULTS
- 34921 METAL SAFES OR VAULTS
- 3493 STEEL SPRINGS EXC. WIRE SPRINGS SEE 3481
- 34931 STEEL SPRINGS EXC. WIRE SPRINGS SEE 34812

- 3494 VALVES OR PIPE FITTINGS OR FABRICATED PIPE OR PIPE FITTINGS EXC. PLUMBERS BRASS GOODS OR FITTINGS SEE 3432
- 34941 METAL VALVES FOR PIPING, PLUMBING OR HEATING SYSTEMS
- 34942 METAL FITTINGS FOR SYSTEMS OR METAL UNIONS
- 34943 METAL PIPE COILS
- 34944 FABRICATED PIPE OR PIPE FITTINGS
- 3499 FABRICATED METAL PRODUCTS, NEC
- 34991 METAL COLLAPSIBLE TUBES, INCLUDING TOOTHPASTE, COSMETICS, ETC.
- 34992 METAL FOIL OR LEAF, OR PRODUCTS THEREFROM EXC. FOIL SANITARY FOOD CONTAINERS SEE 34996
- 34993 METAL FURNITURE PARTS
- 34994 COATING, ANODIZING, COLORING, ELECTROPLATING, ENGRAVING, PLATING OR POLISHING, ETC. , OF METALS OR METAL PRODUCTS EXC. GALVANIZING SEE 33
- 34996 FOIL SANITARY FOOD CONTAINERS
- 34997 METAL SHIPPING CONTAINERS, BOXES OR RACKS EXC. BARRELS, CANS, DRUMS, KEGS, PAILS OR REELS SEE 34912-34919
- 34998 FABRICATED METAL PRODUCTS, NEC
- 34999 FABRICATED METAL PRODUCTS, NEC
- 35 MACHINERY EXC. SEE 36
- 351 ENGINES OR TURBINES
- 3511 STEAM ENGINES, TURBINES, TURBINE GENERATOR SETS, OR PARTS
- 35112 STEAM ENGINES, TURBINES, TURBINE GENERATOR SETS, OR PARTS
 - 3519 MISCELLANEOUS INTERNAL COMBUSTION ENGINES
 - 35195 OUTBOARD MOTORS OR PARTS



- 35199 INTERNAL COMBUSTION ENGINES, 35314 NEC EXC. MISSILE OR SPACE VEHICLE SEE 37221-37222, MOTOR VEHICLE SEE 37144
- 352 FARM MACHINERY OR EQUIPMENT
- 3522 FARM MACHINERY OR EQUIPMENT
- 35222 WHEEL TRACTORS, PARTS OR ATTACHMENTS EXC. GARDEN OR LAWN EQUIPMENT SEE 35241 OR CONTRACTORS OFF-HIGHWAY TRACTORS SEE 35311
- 35223 PLANTING, SEEDING OR FERTILIZING MACHINERY OR PARTS
- 35224 PLOWS, LISTERS, HARROWS, ROLLERS, PULVERIZERS, STALK CUTTERS OR PARTS
- 35225 HARVESTING OR HAY ERY OR PARTS
- 35227 MACHINES FOR PREPARING CROPS FOR MARKET OR FOR USE
- 35228 BARN, BARNYARD OR POULTRY EQUIPMENT
- 35229 FARM MACHINERY OR EQUIPMENT, NEC
- 3524 GARDEN TRACTORS, LAWN OR GARDEN EQUIPMENT OR SNOW BLOWERS
- 35241 GARDEN TRACTORS, LAWN OR GARDEN EQUIPMENT OR SNOW BLOWERS
- 353 CONSTRUCTION, MINING OR MATERIALS HANDLING MACHINERY OR EQUIPMENT
- 3531 CONSTRUCTION MACHINERY EQUIPMENT
- 35311 CONTRACTORS OFF-HIGHWAY WHEEL TRACTORS OR TRACTORS
- 35312 RAILWAY MAINTENANCE MACHINERY, EQUIPMENT OR PARTS, VIZ. LOCOMOTIVE CRANES, RAIL LAYERS, BALLAST SPREADERS, ETC.
- 35313 TRACKLAYING ATTACHMENTS OR PARTS OR CONTRACTORS OFF-HIGHWAY WHEEL OR TRACKED TRACTOR ATTACHMENTS OR PARTS

- 35314 POWER CRANES, DRAGLINES, SHOVELS, TRACTORSHOVEL LOADERS OR PARTS
- 35316 MIXERS, PAVER OR RELATED EQUIPMENT
- 35318 SCRAPERS, GRADERS, ROLLERS OR OFF-HIGHWAY TRUCKS, TRAILERS OR WAGONS
- 35319 CONSTRUCTION MACHINERY EQUIPMENT, NEC
- 3532 MINING MACHINERY, EQUIPMENT OR PARTS EXC. OIL FIELD MACHINERY OR MENT SEE 3533
- 35321 UNDERGROUND MINING MACHINERY, EQUIPMENT OR PARTS
- 35322 CRUSHING, PULVERIZING OR SCREENING PLANTS OR
- 35329 MINING MACHINERY, EQUIPMENT OR PARTS, NEC EXC. OIL FIELD MACHINERY, EQUIPMENT OR PARTS SEE 35331-35339
- 3533 OIL FIELD MACHINERY OR EQUIPMENT
- 35331 GAS OR OIL FIELD OR PRODUCTION MACHINERY, EQUIPMENT OR PARTS
- 35339 GAS OR OIL FIELD MACHINERY OR TOOLS, NEC
- 3534 ELEVATORS OR MOVING STAIRWAYS OR PARTS
- 35341 ELEVATORS, MOVING STAIRWAYS, EQUIPMENT OR PARTS
- 3535 CONVEYORS, CONVEYING EQUIPMENT OR PARTS
- 35351 CONVEYORS, CONVEYING EQUIPMENT OR PARTS EXC. FARM ELEVATORS SEE 35229 OR HOISTS SEE 35361
- 3536 HOISTS, INDUSTRIAL OR MONORAIL SYSTEMS
- 35361 HOISTS
 - 35362 OVERHEAD TRAVELING OR MONORAIL SYSTEMS
 - 3537 INDUSTRIAL TRUCKS, TRACTORS, TRAILERS OR STACKERS



- 35371 INDUSTRIAL TRUCKS, TRACTORS, TRAILERS STACKERS, OR PARTS
- 35373 INDUSTRIAL PALLETS, FORMS OR SKIDS, METAL EXC. WOOD AND IRON COMBINED SEE 24992
- 354 METALWORKING MACHINERY EQUIPMENT
- 3541 MACHINE TOOLS, METAL CUTTING TYPES
- 35412 MACHINE TOOLS, METAL CUTTING TYPES, OR PARTS
- 3542 MACHINE TOOLS, METAL FORMING TYPES
- 35421 MACHINE TOOLS, METAL FORMING TYPES, OR PARTS
- 3544 SPECIAL DIES, TOOLS, DIE SETS, JIGS OR FIXTURES
- 35441 SPECIAL DIES, TOOLS, DIE SETS, JIGS OR DIE OR FIXTURES, OR INDUSTRIAL MOLDS OR PATTERNS
- 3545 MACHINE TOOL ACCESSORIES OR MEASURING DEVICES
- 35451 MACHINE TOOL ACCESSORIES OR MEASURING DEVICES
- 3548 METALWORKING MACHINERY EXC. MACHINE TOOLS SEE 3541 OR 3542
- 35481 ROLLING MILL MACHINERY EQUIPMENT
- 35484 AUTOMOTIVE MAINTENANCE EQUIPMENT OR AUTOMOBILE LIFTS OR RUNWAYS
- 35489 METALWORKING MACHINERY, NEC EXC. MACHINE TOOLS SEE 35412 OR 35421
- 355 SPECIAL INDUSTRY MACHINERY EXC. METAL WORKING MACHINERY SEE 3548
- 3551 FOOD PRODUCTS MACHINERY
- 35511 DAIRY OR MILK PRODUCT PLANT MACHINERY OR MENT
- 35512 BAKERY MACHINERY OR EQUIPMENT
- 35513 MEAT OR POULTRY PACKING PLANT MACHINERY

- 35514 FRUIT OR VEGETABLE CANNING OR PACKING
 - 35515 BOTTLING MACHINERY EXC. DAIRY SEE 35511
 - 35516 FLOUR MILL OR GRAIN MILL MACHINERY
 - 35519 FOOD PRODUCTS MACHINERY, NEC
 - 3552 TEXTILE MACHINERY, ATTACHMENTS OR PARTS
 - 35522 TEXTILE MACHINERY, ATTACHMENTS OR PARTS
 - 3553 WOODWORKING MACHINERY
 - 35531 WOODWORKING MACHINERY
 - 3554 PAPER INDUSTRIES MACHINERY
 - 35541 PAPER INDUSTRIES MACHINERY, PARTS OR
 - 3555 PRINTING TRADES OR EQUIPMENT
 - 35552 PRINTING TRADES OR EQUIPMENT EXC. PRINTERS MATRICES OR PLATES SEE 27911
 - 3559 MISCELLANEOUS SPECIAL INDUSTRY MACHINERY
 - 35591 CHEMICAL MACHINERY OR EQUIPMENT VIZ. CHEMICAL MANUFACTURING INDUSTRIES ONLY
 - 35592 FOUNDRY MACHINERY OR EQUIPMENT EXC. METAL FURNACES SEE 35671 OR DUSTRIAL MOLDS OR PATTERNS SEE 35441
 - 35594 PLASTIC OR RUBBER MACHINERY OR EQUIPMENT EXC. INDUSTRIAL MOLDS OR PATTERNS SEE 35441
 - 35595 PETROLEUM REFINERY MACHINERY OR EQUIPMENT
 - 35596 COTTON GINNING MACHINERY OR EQUIPMENT
 - 35597 CLAY WORKING MACHINERY VIZ. BRICK, TILE OR CERAMICS
 - 35599 SPECIAL INDUSTRY MACHINERY, NEC
 - 356 GENERAL INDUSTRIAL MACHINERY OR EQUIPMENT



- 3561 INDUSTRIAL PUMPS OR ING EQUIPMENT OR AIR OR GAS COMPRESSORS
- 35611 INDUSTRIAL PUMPS, EQUIPMENT OR PARTS
- 35614 AIR OR GAS COMPRESSORS PARTS EXC. REFRIGERATION COMPRESSORS OR PARTS SEE 35854
- 35619 INDUSTRIAL PUMPS, EQUIPMENT OR AIR OR GAS COMPRESSORS OR PARTS,
- 3562 BALL OR ROLLER BEARINGS
- 35621 BALL OR ROLLER BEARINGS, COMPLETE OR MOUNTED, OR PARTS
- 3564 EXHAUST BLOWERS OR LATING FANS OR FILTERS
- 35641 INDUSTRIAL FANS OR BLOWERS
- 35642 DUST COLLECTION OR AIR PURIFICATION EQUIPMENT AIR WASHERS OR FILTERS
- 3566 MECHANICAL POWER TRANSMISSION EQUIPMENT EXC. BALL OR ROLLER BEARINGS SEE 3562
- 35661 PLAIN BEARINGS
- 35669 MECHANICAL EQUIPMENT, VIZ. FOR POWER TRANSMISSION ONLY
- 3567 INDUSTRIAL PROCESS FURNACES OR OVENS
- 35671 INDUSTRIAL PROCESS FURNACES OR OVENS
- 3569 MISCELLANEOUS GENERAL INDUSTRIAL MACHINERY OR EQUIPMENT
- 35691 MISCELLANEOUS GENERAL MACHINERY OR EQUIPMENT, NEC, OR PACKAGING OR WRAPPING MACHINES EXC. FOOD SEE 35511-35119, FILTERS, STRAINERS, HYDRAULIC JACKS, CENTRIFUGALS... (SEE STCC 6001-AJ FOR FULL DESCRIPTION)
- 357 OFFICE, COMPUTING OR ACCOUNTING MACHINES
- 3572 TYPEWRITERS OR PARTS
- 35721 TYPEWRITERS OR PARTS

- 3573 ELECTRONIC DATA PROCESSING MACHINES OR ASSOCIATED EQUIPMENT EXC. WRITERS OR PARTS SEE
- 35731 ELECTRONIC DATA PROCESSING MACHINES OR ASSOCIATED EQUIPMENT EXC. TYPEWRITERS OR PARTS SEE 3572
- 3574 ACCOUNTING OR MACHINES OR CASH REGISTERS
- 35741 ACCOUNTING OR MACHINES OR CASH REGIS TERS
- 3576 SCALES OR BALANCES EXC. LABORATORY SEE 3811
- 35761 SCALES OR BALANCES EXC. LABORATORY SEE 38113
- 3579 MISCELLANEOUS OFFICE MACHINES
- 35791 ADDRESSING, DICTATING OR DUPLICATING MACHINES
- 35799 OFFICE MACHINES, NEC
 - 358 SERVICE INDUSTRY
 - 3581 AUTOMATIC MERCHANDISING MACHINES (COIN OPERATED ONLY)
 - 35811 AUTOMATIC MERCHANDISING MACHINES (COIN OPERATED ONLY)
 - 3582 COMMERCIAL LAUNDRY, DRY CLEANING OR PRESSING MACHINES
 - 35821 COMMERCIAL LAUNDRY MENT OR PRESSES
 - 35822 COMMERCIAL DRY CLEANING EQUIPMENT OR CLOTHES PRESSES
 - 3585 REFRIGERATORS OR REFRIGERATION MACHINERY OR COMPLETE AIR UNITS EXC. HOUSEHOLD REFRIGERATORS SEE 3632
 - 35851 HEAT TRANSFER EQUIPMENT
 - 35853 COMMERCIAL REFRIGERATION EQUIPMENT
 - 35854 COMPRESSORS OR UNITS, ALL REFRIGERANTS
 - 35855 CONDENSING UNITS, ALL REFRIGERANTS
 - 35856 ICE MAKING MACHINERY OR EQUIPMENT



- 35857 AIR CONDITIONING, OR DEHUMIDIFYING EQUIPMENT
- 35859 REFRIGERATORS OR REFRIGERATION MACHINERY, NEC 36112
- 3589 MISCELLANEOUS SERVICE INDUSTRY MACHINES OR INDUSTRIAL VACUUM CLEANERS
- 35891 COMMERCIAL COOKING OR FOOD WARMING EQUIPMENT
- 35892 COMMERCIAL OR INDUSTRIAL VACUUM CLEANERS, PARTS ATTACHMENTS
- 35899 SERVICE INDUSTRY MACHINES, NEC, WATER SOFTENERS, PURIFIERS, FLOOR WAXING, POLISHING OR SCRUBBING MACHINES, CARPET SWEEPERS, MACHINES, ETC.
- 359 MISCELLANEOUS MACHINERY OR PARTS EXC. ELECTRICAL SEE 36
- 3592 CARBURETORS, PISTONS, RINGS OR VALVES
- 35921 CARBURETORS, PISTONS OR PISTON RINGS
- 35922 INTAKE OR EXHAUST INTERNAL COMBUSTION ENGINE
- 3599 MISCELLANEOUS MACHINERY OR PARTS EXC. ELECTRICAL SEE 36 OR CARBURETORS, PISTONS, RINGS OR VALVES SEE 3592
- 35993 FLEXIBLE METAL HOSE OR TUBING EXC. FLEXIBLE CONDUIT SEE 36442
- 35994 AMUSEMENT OR CARNIVAL MACHINES OR EQUIPMENT EXC. COIN OPERATED SEE 39992
- 35999 MACHINERY OR PARTS, NEC EXC. ELECTRICAL SEE 36 CARBURETORS, PISTONS, RINGS OR VALVES SEE 13592
- 36 ELECTRICAL MACHINERY, EQUIPMENT OR SUPPLIES
- 361 ELECTRICAL TRANSMISSION OR DISTRIBUTION
- 3611 ELECTRICAL MEASURING INSTRUMENTS OR TEST EQUIPMENT

- 36111 ELECTRICAL METERS, WATT-HOUR, AMPERE-HOUR, DEMAND OR OTHER ING METERS OR PARTS
 - 36112 TEST EQUIPMENT FOR TESTING ELECTRICAL OR RADIO COMMUNICATION CIRCUITS, OR MOTORS
 - 36113 INDICATING, MEASURING OR RECORDING INSTRUMENTS (ELECTRICAL QUALITIES OR CHARACTERISTICS)
 - 3612 POWER, DISTRIBUTION OR SPECIALTY TRANSFORMERS EXC. RADIO OR VOICE FREQUENCY CHOKES, COILS OR TRANSFORMERS SEE 3679 OR RESISTOR WELDING TRANSFORMERS SEE 3623
- 36121 TRANSFORMERS OR PARTS OR FLUORESCENT BALLASTS
 - 36123 POWER REGULATORSERS OR REACTORS
 - 36129 POWER, DISTRIBUTION OR SPECIALTY TRANSFORMERS, NEC EXC. RADIO OR VOICE FREQUENCY CHOKES, COILS OR TRANSFORMERS SEE OR RESISTOR WELDING TRANSFORMERS SEE 36231
 - 3613 SWITCHGEAR OR APPARATUS EXC. CURRENT CARRYING WIRING DEVICES SEE 3643 OR INDUSTRIAL CONTROLS SEE 3622
 - 36131 SWITCHGEAR OR APPARATUS OR POWER SWITCHGEAR ASSEMBLIES OR OTHER SWITCHING OR RUPTING DEVICES
 - 36132 CIRCUIT BREAKERS, FUSES OR FUSE EQUIPMENT
 - 362 ELECTRICAL INDUSTRIAL APPARATUS
 - 3621 MOTORS OR GENERATORS
 - 36211 MOTORS
 - 36212 GENERATORS EXC. FOR LAND TRANSPORTATION SEE 36213
 - 36213 LAND TRANSPORTATION MOTORS, GENERATORS OR CONTROL EQUIPMENT OR PARTS
 - 36214 PRIME MOVER GENERATOR SETS EXC. STEAM OR HYDRAULIC TURBINE SEE 35112



- 36215 MOTOR GENERATOR SETS, ELECTRIC
- 36216 PARTS OR SUPPLIES FOR MOTORS, GENERATORS OR MOTOR GENERATOR SETS LAND TRANSPORTATION SEE 36213
- 36219 MOTORS OR GENERATORS,
- 3622 INDUSTRIAL CONTROLS OR PARTS
- 36221 INDUSTRIAL CONTROLS OR PARTS
- 3623 WELDING APPARATUS
- 36231 ARC OR RESISTANCE MACHINES, COMPONENTS OR ACCESSORIES EXC. ELEC TRODES SEE 36232
- 36232 ARC WELDING ELECTRODES EXC. CARBON ELECTRODES SEE 36241
- 3624 CARBON OR GRAPHITE PRODUCTS FOR ELECTRICAL APPLICATION, OR CARBON ELECTRODES
- 36241 CARBON OR GRAPHITE PRODUCTS FOR ELECTRICAL APPLICATION, OR CARBON ELECTRODES
- 3629 MISCELLANEOUS ELECTRICAL INDUSTRIAL APPARATUS
- 36291 CAPACITORS FOR USE EXC. FOR ELECTRONIC APPLICATION SEE 36791
- 36292 RECTIFYING APPARATUS OR PARTS
- 36299 ELECTRICAL INDUSTRIAL APPARATUS, NEC
- 363 HOUSEHOLD APPLIANCES
- 3631 HOUSEHOLD COOKING EQUIPMENT, ALL TYPES EXC. SMALL COOKING APPLIANCES SEE 3634
- 36311 HOUSEHOLD RANGES, OVENS OR SURFACE COOKING MENT, OR PARTS, ALL
- 3632 HOUSEHOLD REFRIGERATORS OR HOME OR FARM ALL TYPES
- 36321 HOUSEHOLD REFRIGERATORS OR HOME OR FARM ALL TYPES
- 3633 HOUSEHOLD LAUNDRY EQUIPMENT
- 36331 HOUSEHOLD WASHING MACHINES OR DRYERS OR WASHER-DRYER OR PARTS

- 36332 OTHER HOUSEHOLD LAUNDRY EQUIPMENT, IRONING MACHINES, WRINGERS, OR PARTS
- 3634 ELECTRIC HOUSEWARES OR FANS
- 36341 ELECTRIC FANS EXC. ATTIC FANS, OR COMMERCIAL OR INDUSTRIAL EXHAUST OR VENTILATING FANS OR ERS SEE 35641
- 36343 SMALL ELECTRIC COOKING HEATING APPLIANCES EXC. WATER HEATERS SEE 36392
- 36346 SMALL HOUSEHOLD ELECTRIC APPLIANCES, ATTACHMENTS OR PARTS EXC. COOKING OR HEATING APPLIANCES SEE 36343 OR FANS SEE 36341
- 36347 PERSONAL ELECTRIC APPLIANCES, ATTACHMENTS OR PARTS, VIZ. DRY SHAVERS, MANICURE SETS, PORTABLE HAIRDRIERS, RAZORS, BRUSHES, ETC.
- 36349 ELECTRIC HOUSEWARES, ELECTRIC CAN OPENERS, KNIFE SHARPENERS, VAPORIZERS, ETC.
- 3635 HOUSEHOLD VACUUM
- 36351 HOUSEHOLD VACUUM CLEANERS, PARTS OR
- 3636 SEWING MACHINES OR PARTS EXC. CASES OR CABINETS SEPARATELY SEE 2517
- 36361 SEWING MACHINES OR PARTS EXC. CASES OR CABINETS SEPARATELY SEE 25179
- 3639 MISCELLANEOUS HOUSEHOLD APPLIANCES
- 36392 WATER HEATERS, ALL TYPES
- 36393 HOUSEHOLD DISHWASHING MACHINES
- 36399 HOUSEHOLD APPLIANCES, NEC, FLOOR WAXING OR POLISHING MACHINES, FOOD DISPOSERS OR OTHER HOUSEHOLD SERVICE MACHINES
- 364 ELECTRIC LIGHTING OR EQUIPMENT
- 3641 ELECTRIC LAMPS (BULBS ONLY)



- 36411 ELECTRIC LAMPS (BULBS ONLY) 36512 OR SEALED BEAM LAMPS
- 3642 LIGHTING FIXTURES
- 36421 ELECTRIC FIXTURES, RESIDENTIAL, COMMERCIAL, INSTITUTIONAL OR INDUSTRIAL TYPE
- 36424 VEHICULAR LIGHTING MENT, ELECTRICAL
- 36425 OUTDOOR, AREA OR FLOOD LIGHTING EQUIPMENT, ALL TYPES

36429 LIGHTING FIXTURES OR PARTS, NEC, FLASHLIGHTS, LANTERNS, MINERS LIGHTS, EMERGENCY WARNING MERCURY OR SODIUM VAPOR LIGHTING OR RELATED EQUIPMENT

- 3643 CURRENT CARRYING WIRE DEVICES OR LIGHTNING
- 36432 CONVENIENCE OR POWER OUTLETS OR SOCKETS
- 36433 SWITCHES EXC. KNIFE, TIME, SOLENOID OR TIVE SEE 36131
- 36434 LIGHTNING RODS
- 36435 OVERHEAD TROLLEY LINE MATERIAL EXC. POLES, OR CABLE, POLE LINE WARE, EXPANSION SHELLS PLUGS FOR ROOF BOLTING MINES SEE 36441
- 36439 CURRENT CARRYING WIRE DEVICES, NEC
- 3644 NONCURRENT CARRYING WIRING DEVICES
- 36441 POLE LINE OR HARDWARE
- 36442 ELECTRIC OR FLEXIBLE CONDUITS OR CONDUIT FITTINGS
- 36449 NONCURRENT CARRYING WIRING DEVICES, NEC
- 365 RADIO OR TELEVISION RECEIVING SETS EXC. COMMUNICATION TYPES SEE 366
- 3651 RADIO OR TELEVISION RECEIVING SETS EXC. COMMUNICATION TYPES SEE 3662
- 36511 HOUSEHOLD OR AUTOMOTIVE RADIOS OR COMBINATIONS

- 36512 HOUSEHOLD TELEVISION RECEIVERS OR TELEVISION COMBINATIONS
- 3652 PHONOGRAPH RECORDS
- 36521 PHONOGRAPH RECORDS, RECORD BLANKS OR RECORDED TAPES
- 366 COMMUNICATION EQUIPMENT
- 3661 TELEPHONE OR TELEGRAPH EQUIPMENT
- 36611 TELEPHONE SWITCHING OR SWITCHBOARD EQUIPMENT
- 36612 TELEPHONE OR TELEGRAPH EQUIPMENT EXC. SWITCHING OR SWITCHBOARD EQUIPMENT SEE 36611
- 3662 RADIO OR TELEVISION SMITTING EQUIPMENT OR APPARATUS, OR SIGNALING OR DETECTION EQUIPMENT APPARATUS
- 36621 RADIO, TELEVISON TRANSMITTING, SIGNALING OR DETECTION EQUIPMENT OR APPARATUS
- 367 ELECTRONIC COMPONENTS OR ACCESSORIES
- 3671 ELECTRONIC TUBES EXC. X-RAY TUBES SEE 3693
- 36711 ELECTRONIC TUBES EXC. X-RAY TUBES SEE 36931
- 3674 SOLID STATE DEVICES
- 36741 SOLID STATE DEVICES, DIODES, TORS OR CELLS
- 3679 MISCELLANEOUS ELECTRONIC
- 36791 MISCELLANEOUS ELECTRONIC COMPONENTS OR
- 369 MISCELLANEOUS ELECTRICAL MACHINERY, EQUIPMENT OR SUPPLIES
- 3691 STORAGE BATTERIES OR PLATES
- 36911 STORAGE BATTERIES OR PLATES
- 3692 PRIMARY BATTERIES (DRY WET)
- 36921 PRIMARY BATTERIES (DRY WET)
- 3693 RADIOGRAPHIC X-RAY, ROSCOPIC X-RAY, TIC X-RAY OR OTHER X-RAY APPARATUS, OR X-RAY



- 36931 RADIOGRAPHIC X-RAY, ROSCOPIC X-RAY, TIC X-RAY OR OTHER X-RAY APPARATUS, OR X-RAY
- 3694 ELECTRICAL EQUIPMENT FOR INTERNAL COMBUSTION ENGINES
- 36941 ELECTRICAL EQUIPMENT FOR INTERNAL COMBUSTION ENGINES
- 3699 ELECTRICAL MACHINERY, EQUIPMENT OR SUPPLIES, NEC
- 36999 ELECTRICAL MACHINERY, EQUIPMENT OR SUPPLIES, NEC, OR LAMP BULB COMPONENTS, EXC. GLASS BLANKS SEE 32292
- 37 TRANSPORTATION EQUIPMENT
- 371 MOTOR VEHICLES OR EQUIPMENT
- 3711 MOTOR VEHICLES
- 37111 MOTOR PASSENGER OR AIR CARS, ASSEMBLED
- 37112 MOTOR TRUCKS OR TRUCK TRACTORS, ASSEMBLED
- 37113 MOTOR COACHES, TROLLEY BUSSES OR FIRE VEHICLES, ASSEMBLED EXC. CHEMICAL FIRE ING EQUIPMENT OR PARTS SEE 39991
- 37114 MOTOR COMBAT VEHICLES EXC. TRACKED SEE 9313
- 37115 MOTOR PASSENGER CARS OR CAR CHASSIS, KNOCKED
- 37116 MOTOR BUSSES, TRUCKS, MOTOR COACHES, FIRE DE PARTMENT VEHICLES OR TRUCK TRACTORS, OR CHAS SIS, KNOCKED DOWN
- 37119 MOTOR VEHICLES, NEC, OR GOLF CARTS
- 3712 PASSENGER MOTOR CAR BODIES
- 37121 PASSENGER MOTOR CAR BODIES
- 3713 MOTOR BUS OR TRUCK
- 37131 MOTOR TRUCK BODIES
- 37132 MOTOR BUS BODIES
- 3714 MOTOR VEHICLE PARTS OR ACCESSORIES
- 37142 MOTOR VEHICLE
- 37143 MOTOR VEHICLE FRAMES

- 37144 MOTOR CAR INTERNAL COMBUSTION ENGINES OR PARTS EXC. AIRCRAFT OR MISSILE ENGINES OR PARTS SEE 37221-37222 OR OTHER MOTOR VEHICLE INTERNAL COMBUSTION ENGINES OR see STCC 6001-AJ FOR FULL DESCRIPTION
- 37145 MOTOR VEHICLE BRAKES OR PARTS
- 37146 MOTOR VEHICLE STEERING GEARS OR PARTS
- 37147 MOTOR VEHICLE BODY PARTS
- 37148 MOTOR VEHICLE WHEELS OR PARTS
- 37149 MOTOR VEHICLE OR PARTS, NEC, INCLUDING MIXED LOADS
- 3715 TRUCK TRAILERS
- 37151 TRUCK TRAILERS
- 372 AIRCRAFT OR PARTS
- 3721 AIRCRAFT EXC. GUIDED MISSILES, ASSEMBLED, SEE 1925
- 37211 COMPLETE MILITARY AIRCRAFT
- 37213 COMPLETE COMMERCIAL, PERSONAL OR UTILITY TYPE TRANSPORT AIRCRAFT (PASSENGER OR CARGO)
- 3722 AIRCRAFT, MISSILE OR SPACE VEHICLE ENGINES OR PARTS
- 37221 AIRCRAFT ENGINES OR
- 37222 MISSILE OR SPACE VEHICLE ENGINES OR PARTS
- 3723 AIRCRAFT PROPELLERS OR PROPELLER PARTS
- 37231 AIRCRAFT PROPELLERS OR PARTS
- 3729 MISCELLANEOUS AIRCRAFT PARTS OR EQUIPMENT, NEC
- 37299 AIRCRAFT PARTS, NEC, OR AUXILIARY EQUIPMENT, NEC
- 373 SHIPS OR BOATS
- 3732 SHIPS OR BOATS
- 37321 INBOARD MOTOR BOATS
- 37322 OUTBOARD MOTOR BOATS
- 37323 NONPROPELLED SHIPS ES OR DREDGES)



- 37324 CAR FLOATS, PONTOON OR 37691 PORTABLE BRIDGES
- 37329 SHIPS, BOATS OR PARTS, NEC
- 374 RAILROAD EQUIPMENT
- 3741 LOCOMOTIVES OR PARTS
- 37411 LOCOMOTIVES OR TENDERS
- 37413 PARTS FOR LOCOMOTIVES, ALL TYPES
- 3742 RAILROAD OR STREET CARS EXC. RAILWAY MAINTENANCE MACHINERY, EQUIPMENT OR PARTS SEE 3531
- 37421 PASSENGER TRAIN CARS
- 37422 FREIGHT TRAIN CARS
- 37423 STREET CARS OR SELF-PROPELLED RAILROAD CARS
- 37424 MAINTENANCE OR REPAIR CARS VIZ. WEED BURNERS, INSPECTION, ETC.
- 37426 RAILROAD CAR WHEELS
- 37428 PARTS OR ACCESSORIES FOR RAILROAD OR STREET CARS EXC. WHEELS SEE 37426
- 37429 PARTS OR ACCESSORIES FOR RAILROAD OR STREET CARS EXC. WHEELS SEE 37426
- 375 MOTORCYCLES, BICYCLES OR PARTS
- 3751 MOTORCYCLES, BICYCLES OR PARTS EXC. VELOCIPEDES, TRICYCLES OR PARTS SEE 3943
- 37511 MOTORBIKES, MOTORCYCLES, MOTORSCOOTERS OR BODIES, CHASSIS OR SIDE CARS
- 37512 BICYCLES
- 37513 PARTS OR ACCESSORIES, BICYCLE, MOTORBIKE, MOTORCYCLE OR MOTORSCOOTER
- 376 GUIDED MISSILE OR SPACE VEHICLE PARTS, NEC, OR AUXILIARY EQUIPMENT
- 3769 GUIDED MISSILE OR SPACE VEHICLE PARTS, NEC, OR AUXILIARY EQUIPMENT

- 37691 GUIDED MISSILE OR SPACE VEHICLE PARTS, NEC, OR AUXILIARY EQUIPMENT
- 379 MISCELLANEOUS TION EQUIPMENT
- 3791 TRAILER COACHES
- 37911 TRAILER COACHES, HOUSING TYPE
- 37912 TRAVEL TRAILERS OR CAMPERS
- 3799 TRANSPORTATION NEC
- 37992 HORSE-DRAWN OR SIMILAR VEHICLES EXC. SLEIGHS OR SLEDS SEE 37995
- 37993 HAND CARTS, WAGONS, WHEELBARROWS, OR PARTS
- 37994 HORSE-DRAWN OR SIMILAR VEHICLE PARTS EXC. OR SLED PARTS SEE 37995
- 37995 SLEIGHS, SLEDS OR PARTS, HORSE-DRAWN
- 37999 TRANSPORTATION PARTS OR ACCESSORIES, EXC. INDUSTRIAL TRUCKS, TRACTORS, TRAILERS OR STACKERS OR PARTS SEE 35371 OR 35372
- 38 INSTRUMENTS, GOODS, OPTICAL GOODS, WATCHES OR CLOCKS
- 381 ENGINEERING, LABORATORY OR SCIENTIFIC
- 3811 ENGINEERING, LABORATORY OR SCIENTIFIC
- 38111 AIRCRAFT FLIGHT, OR NAVIGATIONAL INSTRUMENTS, OR AUTOMATIC PILOTS
- 38112 SURVEYING OR DRAFTING INSTRUMENTS
- 38113 LABORATORY OR SCIENTIFIC INSTRUMENTS, OR RY FURNITURE
- 38119 ENGINEERING, LABORATORY OR SCIENTIFIC INSTRUMENTS, NEC
- 382 MEASURING, CONTROLLING INDICATING INSTRUMENTS
- 3821 MECHANICAL MEASURING OR CONTROLLING INSTRUMENTS EXC. AUTOMATIC TEMPERATURE CONTROLS SEE 3822
- 38212 GAS, WATER OR OTHER LIQUID METERS OR RECORDING DEVICES



- 38213 WEATHER MEASURING MENTS OR 38612 GAUGES
- 38219 MECHANICAL MEASURING OR CONTROLLING INSTRUMENTS, NEC
- 3822 AUTOMATIC TEMPERATURE CONTROLS
- 38221 AUTOMATIC TEMPERATURE CONTROLS
- 383 OPTICAL INSTRUMENTS OR LENSES
- 3831 OPTICAL INSTRUMENTS OR LENSES
- 38311 OPTICAL INSTRUMENTS, LENSES, RANGE OR HEIGHT FINDERS EXC. SIGHT OR FIRE CONTROL EQUIPMENT SEE 19411
- 384 SURGICAL, MEDICAL OR DENTAL INSTRUMENTS OR SUPPLIES
- 3841 SURGICAL OR MEDICAL INSTRUMENTS OR APPARATUS
- 38411 SURGICAL OR MEDICAL INSTRUMENTS OR APPARATUS
- 38412 HOSPITAL, DENTAL, OPTICIANS OR OPERATING ROOM FURNITURE EXC. HOSPITAL BEDS SEE 25991
- 3842 ORTHOPEDIC, PROSTHETIC SURGICAL SUPPLIES OR APPLIANCES
- 38421 ORTHOPEDIC, PROSTHETIC SURGICAL SUPPLIES OR APPLIANCES
- 3843 DENTAL EQUIPMENT OR SUPPLIES
- 38431 DENTAL INSTRUMENTS, SUPPLIES OR EQUIPMENT
- 385 OPHTHALMIC OR OPTICIANS GOODS
- 3851 OPHTHALMIC OR OPTICIANS GOODS
- 38511 SPECTACLES, EYEGLASSES, SUNGLASSES OR RELATED OPHTHALMIC OR OPTICIANS GOODS EXC. OPTICAL INSTRUMENTS OR LENSES SEE 38311
- 386 PHOTOGRAPHIC EQUIPMENT SUPPLIES
- 3861 PHOTOGRAPHIC EQUIPMENTSUPPLIES

- 38612 PHOTOGRAPHIC DEVELOPING, PHOTOCOPY, MICROFILMING, BLUEPRINTING, VAN DYKEWHITE PRINTING EQUIPMENT
- 38613 STILL OR MOTION PICTURE EQUIPMENT, FILMOR PARTS
- 38615 PHOTOGRAPHIC SENSITIZED FILM, PLATES,IC PAPER OR CLOTH
- 38618 PREPARED PHOTOGRAPHIC CHEMICALS
- 38619 PHOTOGRAPHIC EQUIPMENTSUPPLIES, NEC
- 387 WATCHES, CLOCKS, CLOCK-WORK OPERATED DEVICES, PARTS
- 3871 WATCHES, CLOCKS, CLOCK-WORK OPERATED DEVICES, PARTS
- 38711 WATCHES, CLOCKS, CLOCK-WORK OPERATED DEVICES, PARTS
- 39 MISCELLANEOUS PRODUCTS
- 391 MANUFACTURINGJEWELRY, SILVERWARE ORPLATED WARE
- 3914 SILVERWARE OR PLATED
- 39141 SILVERWARE, PLATED WARE, STAINLESS STEEL WARE OR FLATWARE
- 393 MUSICAL INSTRUMENTS OR PARTS
- 3931 MUSICAL INSTRUMENTS OR PARTS
- 39311 PIANOS
- 39312 ORGANS
- 39313 PIANO OR ORGAN PARTS
- 39319 MUSICAL INSTRUMENTS, ACCESSORIES OR PARTS INSTRUMENT BENCHES SEE 25112 OR INSTRUMENT SEE 31611
- 394 TOYS, AMUSEMENT, OR ATHLETIC GOODS
- 3941 GAMES OR TOYS EXC. DOLLS OR STUFFED TOY ANIMALS SEE 3942, CHILDRENS CLES SEE 3943
- 39411 GAMES OR TOYS EXC. DOLLS OR STUFFED TOY ANIMALS SEE 39421, CHILDRENS VEHICLES SEE 39431-39439
- 3942 DOLLS OR STUFFED TOY ANIMALS



- 39421 DOLLS OR STUFFED TOY ANIMALS 396
- 3943 CHILDRENS VEHICLES OR PARTS, NEC EXC. BICYCLES OR MOTORCYCLES, OR PARTS SEE 3751
- 39431 BABY OR DOLL CARRIAGES, STROLLERS OR WALKERS
- 39439 CHILDRENS VEHICLES OR PARTS, NEC EXC. BICYCLES OR MOTORCYCLES, OR PARTS SEE 37511-37513
- 3949 SPORTING OR ATHLETIC GOODS
- 39491 FISHING TACKLE, EQUIPMENT OR PARTS
- 39492 BILLIARD OR POOL TABLES, PLAYING SUPPLIES, BALLS, CUE OR PARTS
- 39493 BOWLING ALLEYS, BALLS, SUPPLIES, OR PARTS
- 39494 GOLF CLUBS, BALLS, MENT, SUPPLIES OR PARTS
- 39496 TENNIS, BADMINTON, BASEBALL, CRICKET, SOFTBALL, FOOTBALL, BASKETBALL, SOCCER OR HOCKEY EQUIPMENT, SUPPLIES, PARTS, BALLS
- 39497 PLAYGROUND OR GYMNASIUM EQUIPMENT OR PARTS
- 39499 SPORTING OR ATHLETIC GOODS OR PARTS, NEC
- 395 PENS, PENCILS, OR OTHER OFFICE MATERIALS, OR ARTISTS MATERIALS
- 3951 PENS OR PARTS
- 39511 PENS OR PARTS
- 3952 PENCILS, CRAYONS, OR ARTISTS MATERIALS
- 39521 PENCILS OR CRAYONS
- 39522 ARTISTS MATERIALS
- 3953 MARKING DEVICES
- 39531 MARKING DEVICES
- 3955 CARBON PAPER OR INKED RIBBONS
- 39551 CARBON OR STENCIL PAPER OR INK RIBBONS

- 396 COSTUME JEWELRY, NOVELTIES OR NOTIONS
- 3961 COSTUME JEWELRY OR TIES EXC. PRECIOUS METAL SEE 3911
- 39611 COSTUME JEWELRY OR TIES EXC. PRECIOUS METAL SEE 39111
- 3962 FEATHERS, PLUMES OR FICIAL OR DECORATIVE FLOWERS OR FRUITS EXC. GLASS SEE 3229
- 39621 FEATHERS, PLUMES OR ARTIFICIAL, DECORATIVE OR PRESERVED FLOWERS OR FRUITS EXC. GLASS SEE 32299, DECORATIVE EVERGREENS, HOLLY OR MISTLETOE, OR FERNS, OR LIVE see STCC 6001-AJ FOR FULL DESCRIPTION
- 3963 BUTTONS
- 39631 BUTTONS OR PARTS EXC. PRECIOUS OR METALS OR PRECIOUS OR SEMI-PRECIOUS STONES
- 3964 NEEDLES, PINS, HOOKS, EYES OR SIMILAR NOTIONS
- 39641 ZIPPERS OR SLIDE FASTENERS
- 39642 NEEDLES, PINS, FASTENERS OR SIMILAR NOTIONS EXC. SLIDE FASTENERS SEE 39641
- 399 MISCELLANEOUS MANUFACTURED PRODUCTS
- 3991 BROOMS OR BRUSHES FOR CARPET SWEEPERS, VACUUM CLEANERS OR OTHER ROTARY MACHINES, OR PAINT ROLLERS
- 39911 BROOMS OR BRUSHES FOR CARPET SWEEPERS, VACUUM CLEANERS OR OTHER ROTARY MACHINES, OR PAINT ROLLERS
- 3992 COVERINGS, FACING OR FLOORING
- 39921 COVERINGS, FACING OR FLOORING
- 3993 SIGNS OR ADVERTISING DISPLAYS
- 39931 LUMINOUS TUBING OR BULB SIGNS
- 39932 NONELECTRIC ADVERTISING SIGNS, DISPLAYS OR TIES EXC. ROAD OR SIGNS SEE 39934 OR PAPER OR PAPERBOARD DISPLAYS OR NOVELTIES SEE 26499



39934	NONELECTRIC ROAD OR FIC SIGNS
3994	MORTICIANS GOODS
39941	MORTICIANS GOODS
3996	MATCHES
39961	MATCHES
3997	FURS, DRESSED OR DYED
39971	FURS, DRESSED OR DYED
3999	MANUFACTURED PRODUCTS, NEC
39991	CHEMICAL FIRE ING EQUIPMENT OR PARTS
39992	COIN OPERATED AMUSEMENT OR SERVICE MACHINES
39993	BEAUTY OR BARBER SHOP FURNITURE OR EQUIPMENT
39994	HAIR WORK, VIZ. BRAIDS, NETS, SWITCHES, TOUPEES, WIGS, ETC.
39995	TOBACCO PIPES, CIGARETTE HOLDERS, ACCESSORIES OR PARTS
39996	CHRISTMAS TREE OR DECORATIONS EXC. CHRISTMAS TREE BULBS OR SETS SEE 36999
39998	MISCELLANEOUS MANUFACTURED PRODUCTS, NEC
39999	MISCELLANEOUS MANUFACTURED PRODUCTS, NEC
40	WASTE OR SCRAP MATERIALS NOT IDENTIFIED BY PRODUCING INDUSTRY
401	ASHES
4011	ASHES
40112	ASHES
402	WASTE OR SCRAP EXC. SEE 401
4021	METAL SCRAP, WASTES OR TAILINGS
40211	IRON OR STEEL SCRAP, WASTES OR TAILINGS
40212	BRASS, BRONZE, COPPER OR ALLOY SCRAP, TAILINGS OR WASTES
40213	LEAD, ZINC OR ALLOY SCRAP,

- S 40214 ALUMINUM OR ALLOY SCRAP, TAILINGS OR WASTES
 - 40219 NONFERROUS METAL OR SCRAP, TAILINGS OR WASTES, NEC
 - 4022 TEXTILE WASTE, SCRAP OR SWEEPINGS
 - 40221 TEXTILE WASTE, SCRAP OR SWEEPINGS
 - 4023 WOOD SCRAP OR WASTE
 - 40231 WOOD SCRAP OR WASTE
 - 4024 PAPER WASTE OR SCRAP
 - 40241 PAPER WASTE OR SCRAP
 - 4025 CHEMICAL OR PETROLEUM WASTE, INCLUDING SPENT
 - 40251 CHEMICAL OR PETROLEUM WASTE, INCLUDING SPENT
 - 4026 RUBBER OR PLASTIC SCRAP OR WASTE
 - 40261 RUBBER OR PLASTIC SCRAP OR WASTE
 - 4027 STONE, CLAY OR GLASS WASTE OR SCRAP
 - 40271 STONE, CLAY OR GLASS WASTE OR SCRAP
 - 4028 LEATHER WASTE OR SCRAP
 - 40281 LEATHER WASTE OR SCRAP
 - 4029 MISCELLANEOUS WASTE OR SCRAP
 - 40291 WASTE OR SCRAP, NEC
 - 41 MISCELLANEOUS FREIGHT SHIPMENTS
 - 411 MISCELLANEOUS FREIGHT SHIPMENTS
 - 4111 MISCELLANEOUS FREIGHT SHIPMENTS
 - 41111 OUTFITS OR KITS
 - 41112 USED PLANT OR OFFICE EQUIPMENT, RECORDS OR SUPPLIES
 - 41113 RAILWAY CARS, OTHER THAN NEW



TAILINGS OR

- 41114 ARTICLES, USED EXC. REPAIR OR RECONDITIONING SEE 41115, RETURNED PTY SEE 42111 OR 142112 OR REMELTING SEE 402 1 OR 4029
- 41115 ARTICLES, USED, RETURNED FOR REPAIR OR RECONDITIONING
- 41116 HOUSEHOLD GOODS OR EMIGRANT MOVABLES
- 41117 MILITARY IMPEDIMENTA
- 41118 USED VEHICLES
- 41119 MISCELLANEOUS FREIGHT SHIPMENTS, NEC
- 412 SPECIAL COMMODITIES NOT TAKEN IN REGULAR FREIGHT SERVICE
- 4121 SPECIAL COMMODITIES NOT TAKEN IN REGULAR FREIGHT SERVICE
- 41211 SPECIAL COMMODITIES NOT TAKEN IN REGULAR FREIGHT SERVICE
- 42 CONTAINERS, CARRIERS OR DEVICES, SHIPPING, RETURNED EMPTY
- 421 NONREVENUE MOVEMENT OF CONTAINERS, CARRIERS OR DEVICES, SHIPPING, RETURNING IN REVERSE OF ROUTE USED IN LOADED MOVEMENT, AND SO CERTI- FIED
- 4211 NONREVENUE MOVEMENT OF CONTAINERS, CARRIERS OR DEVICES, SHIPPING, RETURNING IN REVERSE OF ROUTE USED IN LOADED MOVEMENT, AND SO CERTIFIED
- 42111 NONREVENUE MOVEMENT OF CONTAINERS, BAGS, BARRELS, BOTTLES, BOXES, CRATES, CORES, DRUMS, KEGS, REELS, TUBES, OR CARRIERS, NEC, EMPTY, RETURNING IN REVERSE OF see STCC 6001-AJ FOR FULL DESCRIPTION
- 42112 NONREVENUE MOVEMENT OF SHIPPING DEVICES, CONSISTING OF BLOCKING, BOLSTERS, CRADLES, PALLETS, RACKS, SKIDS, EMPTY, RETURNING IN REVERSE OF ROUTE USED IN see STCC 6001-AJ FOR FULL DESCRIPTION

- 42113 NONREVENUE REJECTED SHIPMENTS
 - 422 TRAILERS, RETURNED EMPTY
 - 4221 TRAILERS, RETURNED EMPTY
 - 42211 TRAILERS, SEMI-TRAILERS, OR CONTAINERS, RETURNED EMPTY
 - 423 REVENUE MOVEMENT OF CONTAINERS, CARRIERS OR DEVICES, SHIPPING, RETURNING IN REVERSE OF ROUTE USED IN LOADED MOVEMENT, AND SO CERTIFIED
 - 4231 REVENUE MOVEMENT OF CONTAINERS, CARRIERS OR DEVICES, SHIPPING, RETURNING IN REVERSE OF ROUTE USED IN LOADED MOVEMENT, AND SO CERTIFIED
 - 42311 REVENUE MOVEMENT OF CONTAINERS, BAGS, BARRELS, BOTTLES, BOXES, CRATES, CORES, DRUMS, KEGS, REELS, TUBES, OR CARRIERS, NEC, EMPTY, RETURNING IN REVERSE OF ROUTE see STCC 6001-AJ FOR FULL DESCRIPTION
 - 42312 REVENUE MOVEMENT OF PIPING DEVICES, CONSISTING OF BLOCKING, BOLSTERS, CRADLES, PALLETS, RACKS, SKIDS, ETC., EMPTY,
- 43 MAIL, EXPRESS OR OTHER CONTRACT TRAFFIC
 - 431 MAIL AND EXPRESS TRAFFIC
 - 4311 MAIL AND EXPRESS TRAFFIC
 - 43111 MAIL
- 43115 EXPRESS
 - 432 OTHER CONTRACT TRAFFIC
 - 4321 OTHER CONTRACT TRAFFIC
- 43211 TRAILER TRAIN CONTRACT TRAFFIC
 - 44 FREIGHT FORWARDER
 - 441 FREIGHT FORWARDER
 - 4411 FREIGHT FORWARDER
 - 44111 FREIGHT FORWARDER
 - 45 SHIPPER ASSOCIATION OR SIMILAR TRAFFIC



- 451 SHIPPER ASSOCIATION OR SIMILAR TRAFFIC
- 4511 SHIPPER ASSOCIATION OR SIMILAR TRAFFIC
- 45111 SHIPPER ASSOCIATION OR SIMILAR TRAFFIC
- 46 MISCELLANEOUS MIXED SHIPMENTS
- 461 MISCELLANEOUS MIXED SHIPMENTS EXC. FORWARDER SEE 441, OR SHIPPER ASSOCIATION SEE 451
- 4611 MISCELLANEOUS MIXED MENTS, NEC EXC. SEE 4411, OR SHIPPER ASSOCIATION SEE 4511
- 46111 ALL FREIGHT RATE SHIP MENTS, NEC, OR TRAILER-ON-FLAT-CAR (TOFC) SHIPMENTS EXC. WHERE IDENTIFIED BY COMMODITY RETURNING IN REVERSE OF ROUTE USED IN LOADED SEE STCC 6001-AJ FOR FULL DESCRIPTION
- 462 MIXED SHIPMENTS, 2 OR MORE MAJOR GROUPS VIZ. COMMODITIES REPRESENTING TWO OR MORE MAJOR STCC GROUPS, WHERE IT IS IMPOSSIBLE TO DETERMINE PREDOMINANT GROUP, FOR see STCC 6001-AJ FOR FULL DESCRIPTION
- 4621 MIXED SHIPMENTS, 2 OR MORE MAJOR GROUPS VIZ. COMMODITIES REPRESENTING TWO OR MORE MAJOR STCC GROUPS, WHERE IT IS IM- POSSIBLE TO DETERMINE PREDOMINANT GROUP, FOR see STCC 6001-AJ FOR FULL DESCRIPTION
- 46211 MIXED SHIPMENTS, 2 OR MORE MAJOR GROUPS VIZ. COMMODITIES REPRESENTING TWO OR MORE MAJ OR STCC GROUPS, WHERE IT IS IMPOSSIBLE TO DETERMINE THE PREDOMINANT GROUP, FOR EXAMPLE, FURNITURE, MAJOR 25 AND BICYCLES, MAJOR 37, MIXED. SEE STCC 6001-AJ FOR FULL DESCRIPTION
- 47 SMALL PACKAGED FREIGHT SHIPMENTS
- 471 SMALL PACKAGED FREIGHT SHIPMENTS

- 4711 SMALL PACKAGED FREIGHT SHIPMENTS
 - 47111 SMALL PACKAGED FREIGHT SHIPMENTS VIZ. LESS THAN CARLOAD, TRUCKLOAD, ETC.
 - 48 WASTE HAZARDOUS OR WASTE HAZARDOUS SUBSTANCES
 - 4804 WASTE NONFLAMMABLE COMPRESSED GASES
 - 48041 WASTE NONFLAMMABLE COMPRESSED GASES
 - 48045 WASTE NONFLAMMABLE COMPRESSED GASES
 - 4805 WASTE FLAMMABLE COMPRESSED GASES
 - 48057 WASTE FLAMMABLE COMPRESSED GASES
 - 48058 WASTE FLAMMABLE COMPRESSED GASES
 - 4806 WASTE FLAMMABLE LIQUIDS
 - 48066 WASTE FLAMMABLE LIQUIDS THERMALLY UNSTABLE AND CORROSIVE
 - 4807 WASTE FLAMMABLE LIQUIDS
 - 48072 WASTE FLAMMABLE LIQUIDS POLYMERIZABLE
 - 48074 WASTE FLAMMABLE LIQUIDS POISONOUS
 - 48078 WASTE FLAMMABLE LIQUIDS CORROSIVE, BASIC
 - 4808 WASTE FLAMMABLE LIQUIDS
 - 48081 WASTE FLAMMABLE LIQUIDS
 - 48082 WASTE FLAMMABLE LIQUIDS
 - 4809 WASTE FLAMMABLE LIQUIDS
 - 48091 WASTE FLAMMABLE LIQUIDS
 - 48092 WASTE FLAMMABLE LIQUIDS
 - 48093 WASTE FLAMMABLE LIQUIDS
 - 4810 WASTE FLAMMABLE LIQUIDS, MISCELLANEOUS
 - 48101 WASTE FLAMMABLE LIQUIDS, MISCELLANEOUS
 - 48102 WASTE FLAMMABLE LIQUIDS, MISCELLANEOUS



48103	WASTE FLAMMABLE LIQUIDS, MISCELLANEOUS	48212	WASTE POISONOUS
48105	WASTE FLAMMABLE LIOUIDS,	48214	WASTE POISONOUS
	MISCELLANEOUS	48215	WASTE POISONOUS
4813	WASTE COMBUSTIBLE	4823	WASTE POISONOUS
48131	WASTE COMBUSTIBLE	48231	WASTE POISONOUS
4815	WASTE COMBUSTIBLE	48232	WASTE POISONOUS
48151	WASTE COMBUSTIBLE	48233	WASTE POISONOUS
48152	WASTE COMBUSTIBLE	48234	WASTE POISONOUS
48153	WASTE COMBUSTIBLE	48235	WASTE POISONOUS
48155	WASTE COMBUSTIBLE	4825	WASTE INFECTIOUS SUBSTANCES
4816	WASTE FLAMMABLE SOLIDS	48259	WASTE INFECTIOUS SUBSTANCES
48161	WASTE FLAMMABLE SOLIDS	4826	WASTE RADIOACTIVE MATERIALS
	SPONTANEOUSLY OR DANGEROUS WHEN WET	48262	WASTE RADIOACTIVE MATERIALS
48162	WASTE FLAMMABLE SOLIDS	48263	WASTE RADIOACTIVE MATERIALS
	SPONTANEOUSLY OR DANGEROUS WHEN WET	4827	WASTE RADIOACTIVE MATERIALS
48163	WAEN WEI WASTE FLAMMABLE SOLIDS	48272	WASTE RADIOACTIVE MATERIALS
40103	SPONTANEOUSLY OR DANGEROUS	48274	WASTE RADIOACTIVE MATERIALS
	WHEN WET	48277	WASTE RADIOACTIVE MATER- IALS, EMPTY CONTAINERS
48164	WASTE FLAMMABLE SOLIDS SPONTANEOUSLY OR DANGEROUS	4828	WASTE RADIOACTIVE MATERIALS
	WHEN WET	48281	WASTE RADIOACTIVE MATERIALS
48166	WASTE FLAMMABLE SOLIDS SPONTANEOUSLY OR DANGEROUS	48282	WASTE RADIOACTIVE MATERIALS
	WHEN WET	4829	WASTE RADIOACTIVE MATERIALS
48167	WASTE FLAMMABLE SOLIDS	48292	WASTE RADIOACTIVE MATERIALS
	SPONTANEOUSLY OR DANGEROUS WHEN WET	4830	WASTE CORROSIVE
4817	WASTE FLAMMABLE SOLIDS	48300	WASTE CORROSIVE MATERI- ALS,
48171	WASTE FLAMMABLE SOLIDS		ACIDIC, POISONOUS
	SPONTANEOUSLY OR DANGEROUS WHEN WET	48302	WASTE CORROSIVE MATERIALS, ACIDIC
48173	WASTE FLAMMABLE SOLIDS SPONTANEOUSLY OR DANGEROUS	4831	WASTE CORROSIVE
	WHEN WET	48313	WASTE CORROSIVE
4818	WASTE OXIDIZING	48314	WASTE CORROSIVE
48181	WASTE OXIDIZING	48317	WASTE CORROSIVE
48183	WASTE OXIDIZING	4832	WASTE CORROSIVE
48185	WASTE OXIDIZING	48323	WASTE CORROSIVE
48187	WASTE OXIDIZING	4833	WASTE CORROSIVE
4821	WASTE POISONOUS	48330	WASTE CORROSIVE



48333	WASTE CORROSIVE
4834	WASTE CORROSIVE
48342	WASTE CORROSIVE
4835	WASTE CORROSIVE
48350	WASTE CORROSIVE
48352	WASTE CORROSIVE
48355	WASTE CORROSIVE
48356	WASTE CORROSIVE
4836	WASTE CORROSIVE
48360	WASTE CORROSIVE
48363	WASTE CORROSIVE
48365	WASTE CORROSIVE
4840	WASTE MISCELLANEOUS HAZARDOUS MATERIALS
48403	WASTE MISCELLANEOUS HAZARDOUS MATERIALS
4841	WASTE MISCELLANEOUS HAZARDOUS MATERIALS
48411	WASTE MISCELLANEOUS HAZARDOUS MATERIALS
48412	WASTE MISCELLANEOUS HAZARDOUS MATERIALS
4844	WASTE MISCELLANEOUS HAZARDOUS MATERIALS
48441	WASTE MISCELLANEOUS HAZARDOUS MATERIALS
48443	WASTE MISCELLANEOUS HAZARDOUS MATERIALS
4845	WASTE MISCELLANEOUS HAZARDOUS MATERIALS
48455	WASTE MISCELLANEOUS HAZARDOUS MATERIALS
48457	WASTE MISCELLANEOUS HAZARDOUS MATERIALS
4850	WASTE MIXED FREIGHT
48501	WASTE MIXED FREIGHT
4860	WASTE MISCELLANEOUS HAZARDOUS MATERIALS
19601	MACHE MICCELLANEOUS HAZADDOUS

48601 WASTE MISCELLANEOUS HAZARDOUS MATERIALS

40000	MATERIALS	HAZARDOU5
4861	WASTE MISCELLANEOUS MATERIALS	HAZARDOUS
48611	WASTE MISCELLANEOUS MATERIALS	HAZARDOUS
48613	WASTE MISCELLANEOUS MATERIALS	HAZARDOUS
48616	WASTE MISCELLANEOUS MATERIALS	HAZARDOUS
4862	WASTE MISCELLANEOUS MATERIALS	HAZARDOUS
48621	WASTE MISCELLANEOUS MATERIALS	HAZARDOUS
48623	WASTE MISCELLANEOUS MATERIALS	HAZARDOUS
48625	WASTE MISCELLANEOUS MATERIALS	HAZARDOUS
48626	WASTE MISCELLANEOUS MATERIALS	HAZARDOUS
4863	WASTE MISCELLANEOUS MATERIALS	HAZARDOUS
48631	WASTE MISCELLANEOUS MATERIALS	HAZARDOUS
48633	WASTE MISCELLANEOUS MATERIALS	HAZARDOUS
48637	WASTE MISCELLANEOUS MATERIALS	HAZARDOUS
48638	WASTE MISCELLANEOUS MATERIALS	HAZARDOUS
4866	WASTE MISCELLANEOUS MATERIALS	HAZARDOUS
48661	WASTE MISCELLANEOUS MATERIALS	HAZARDOUS
48663	WASTE MISCELLANEOUS	HAZARDOUS

MATERIALS

MATERIALS

MATERIALS

MATERIALS

WASTE MISCELLANEOUS HAZARDOUS

WASTE MISCELLANEOUS HAZARDOUS

WASTE MISCELLANEOUS HAZARDOUS

WASTE STREAM FLAMMABLE

48666

48667

48669

4871

WASTE MISCELLANEOUS HAZARDOUS

48606



48712	WASTE STREAM FLAMMABLE	48755	WASTE STREAM OTHER REGULATED
	LIQUIDS		MATERIALS

- 48717WASTE STREAM COMBUSTIBLE48756WASTE STREAM OTHER REGU LATEDLIQUIDSMATERIALS
- 4875 WASTE STREAM OTHER REGULATED



Surface Transportation Board Car Types

Table 4-9. STB Car Types

Schedule 710 Line Number	Description	Car Type Code
36	Plain Box Cars 40'	B1 B2
37	Plain Box Cars 50' and longer	B3_0 -7, B4_0-7, B5_, B6_, B7_, B8_
38	Equipped Box Cars	All Code A
39	Plain Gondola Cars	All Code G and J_1, J_2, J _3, and J_4
40	Equipped Gondola Cars	All Code E
41	Covered Hopper Cars	All Code C1
42	Open Top Hopper Cars–General Service	All Code H
43	Open Top Hopper Cars–Special Service	All Code K, J_0
44	Refrigerator Cars–Mechanical	R_6_, R_7_, and R_9_
45	Refrigerator Cars–Non-Mechanical	R_0_ and R_1_
46	Flat Cars TOFC/COFC	All Code P and Q and S except Q8
47	Flat Cars–Multi-Level	All Code V
48	Flat Cars–General Service	F10_, F20_, and F30_
49	Flat Cars–Other	F_1_, F_2_, F_3_, F_4_, F_5_, F_6_, F_8_, and F40_
50	Tank Cars–Under 22,000 Gallons	T_0, T_1, T_2, T_3, T_4, and T_5
51	Tanks Cars-22,000 Gallons And Over	T6, T7, T8, and T9
52	All Other Freight Cars	All Code L, Q8, andF_7_
54	Caboose	Code M930



Umler Field Descriptions—Data Layout Detail

Table 4-10. Umler Field Descriptions–Data Layout Detail

Description	Field Length	Format	Equipment Type
1) AAR Equipment Type Code	4	Α	All

Alphanumeric, report the Equipment Type Code that corresponds to the car's Mechanical Designation and special attributes.

For articulated/multi-units, when the Equipment Type Code requires a load limit, the Equipment Type Code must correspond to the total load limit of the unit.

2) Cubic Feet Capacity-Actual		Ν	All
Numeric actual is drawing dimension inside volume of car in cubic feet and to end side to side and			

Numeric actual, i.e., drawing dimension, inside volume of car in cubic feet—end to end, side to side, and from floor to carline.

- Box: Minimum 02000 to 11000 Maximum
 Note: If automobile parts box cars equipped with loading racks and can be loaded with other commodities, report a cubic capacity reduced the amount corresponding to the overall depth of the racks when raised in a stored position against roof of car.)
- *Gondola, Covered Hopper & Hopper:* Minimum 00400 to 08500 Maximum Note: For covered hoppers this field must agree with Equipment Type Code.)
- *Refrigerator:* Minimum 01400 to 06700 Maximum

Note: For ARTICULATED/MULTI-UNIT SETS, report the sum of the units' cubic capacity.

3) Zer	ros (Formerly	Umler Nominal Capacity)	3	Ν	All
Notes	Demont range	If blanks are reported they will be output a			

Note: Report zeros. If blanks are reported they will be output as zeros.

4) Tare Weight (00)	4	Ν	All
Numeric the estual light weight (tere) in hundreds of nounds for	anah ann If		TED moment in

Numeric, the actual light weight (tare) in hundreds of pounds for each car. If ARTICULATED, report in hundreds of pounds the sum of the lightweight, for the total number of units of the consist. Rounding instructions, e.g., actual 17550 report as 0175; actual 17551 report as 0176.

Note: When reporting new cars (except advance registration) and cars that have been reweighed, the Weighing Road (Data No. 46) and Weighing Date (Data No, 47) must be reported.

• <i>Box:</i>	Minimum 0160 to 1600 Maximum
• Gondola:	Minimum 0300 to 1100 Maximum
• Covered Hopper and Hopper:	Minimum 0230 to 1200 Maximum
Refrigerator:	Minimum 0160 to 1400 Maximum



Description	Field Length	Format	Equipment Type
5) Outside Dimensions—Length	5	Ν	All

Numeric distance over pulling faces of couplers in normal positions. For ARTICULATED/MULTI-UNIT sets report the maximum coupled length of the set. (For ARTICULATION see Section VII). *- Must be between 2 and 16 feet greater than inside length. Feet in Pos. 20-22, inches in Pos. 23-24. Round fraction to the higher inch, e.g., $05 \frac{1}{4}$ = 06.

•	Box:	Minimum 03000 to 09811 Maximum
	Gondola:	Minimum 02500 to 09500 Maximum
	Exception: GT ore jenny (Equipment Type Code J_00)	Minimum 02400 to 05111 Maximum
•	<i>Covered Hopper and Hopper:</i> Exception: HMA ore jenny (Equipment Type Code K _8_):	Minimum 02000 to 08011 Maximum Minimum 02000 to 05111 Maximum
•	Refrigerator:	Minimum 03000 to 09811 Maximum

Refrigerator:

Note 1: Articulated/Multi-Unit sets in excess of 1,000 feet, report 99911.

- Note2: Cars having a Gross Rail Load (GRL) of 286,000 lbs. must have minimum outside length greater than 41' 11".
- Note 3: The edit criteria for Articulated/Multi-Unit sets for the outside length is equal to or greater than the number of articulated units x the minimum edit parameter for the equipment type. Ex: Box—5 x 03000 = 15000.

6) Outside Dimensions/Upper Eaves Width	4	Ν	All
Numeric measurement over top of eques at side of car			

Numeric, measurement over top of eaves at side of car.

Must: (1) not exceed the outside extreme width, (2) not be greater than lower eaves width if lower eaves width is reported, (3) agree relationally with height from rail to upper eaves for clearance code reported. Feet in Pos. 37-38, inches in Pos. 39-40. Round fraction to the higher inch, e.g., 05 ¹/₄" = 06.

If clearance is B	Minimum—04 00 to Maximum—10 08
If clearance is C	Minimum—04 00 to Maximum—10 08
If clearance is E	Minimum—04 00 to Maximum—10 08
If clearance is F	Minimum—04 00 to Maximum—10 08
If clearance exceeds plates B, C, E, F (Code G)	Minimum—04 00 to Maximum—10 11

For ARTICULATED/MULTI-UNIT SETS, report the dimension of the largest UNIT in the set. (For ARTICULATION see Section VII).



Description	Field Length	Format	Equipment Type
7) Upper Eaves—Height	4	Ν	All

Numeric, measurement is from rail to top of eaves at side of car.

Must: (1) not exceed extreme height, (2) not be less than the lower eaves height, if lower eaves height is reported, (3) agree relationally with upper eaves width for clearance code reported. Feet in Pos. 41-42, inches in Pos. 43-44. Round fraction to the higher inch, e.g., $05 \frac{1}{4}$ " = 06.

Box, Stock, Refrigerator:	
If clearance is B	Minimum—08 00 to Maximum—15 01
If clearance is C	Minimum—08 00 to Maximum—15 06
If clearance is E	Minimum—08 00 to Maximum—15 09
If clearance is F	Minimum—08 00 to Maximum—17 00
If clearance exceeds plates B, C, E, F (Code G)	Minimum—08 00 to Maximum—17 11
• <i>Gondola, Covered Hopper & Hopper:</i> If clearance is B If clearance is C If clearance is E If clearance is F If clearance exceeds plates B, C, E, F (Code G)	Minimum—02 00 to Maximum—15 01 Minimum—02 00 to Maximum—15 06 Minimum—02 00 to Maximum—15 09 Minimum—02 00 to Maximum—17 00 Minimum—02 00 to Maximum—17 11

For ARTICULATED/MULTI-UNIT SETS, report the dimension of the largest UNIT in the set.

8) Outside Dimensions-Extreme Height	4	Ν	All		
Numeric, height from top of rail to extreme projection height, Feet in Pos. 33-34, inches in Pos. 35					
Round fraction to the higher inch, e.g., $05 \frac{1}{4} = 06$.					
If clearance is B	Minimum—(02 00 to Max	ximum—15 01		
If clearance is C	Minimum—(02 00 to Ma	ximum—15 06		
If clearance is E	Minimum—(02 00 to Max	ximum—15 09		
If clearance is F	Minimum—(02 00 to Max	ximum—17 00		
If clearance exceeds plates B, C, E, F (Code G)	Minimum—(02 00 to Ma	ximum—18 01		
For ARTICULATED/MULTI-UNIT SETS, report the dimension of the largest UNIT in the set.					



Description	Field Length	Format	Equipment Type
9) Bearing & Brake Shoe Type	1	Α	All

Alphabetic code indicating the type of journal bearings and brake shoes.

- (A) Plain bearings and composition brake shoes
- (B) Roller bearings and composition brake shoes
- (C) Plain bearings and cast iron brake shoes
- (D) Roller bearings and cast iron brake shoes
- (E) Roller bearings, composition brake shoes and constant contact side bearings
- (F) Roller bearings, cast iron brake shoes and constant contact side bearings
- (G) Roller bearings, composition brake shoes and empty/load brake system
- (H) Roller bearings, composition brake shoes, constant contact side bearings and empty/load brake system
- (I) Roller bearings, cast iron brake shoes and empty/load brake system
- (J) Roller bearings, cast iron brake shoes, constant contact side bearings and empty/load brake system
- (K) Roller bearings, composition brake shoes and designed for high speed train operations
- (L) Roller bearings, composition brake shoes, empty/load brake system and designed for high speed train operations
- **Note 1:** Cars having plain bearing codes A or C will be edited to ensure compliance with AAR interchange Rules. The code A or C may be present in the record if the transportation codes are equal to XJ.

10) Axles 1 A All	
-------------------	--

Report the applicable alphanumeric code indicating the number of axles per car.

Note 1: Mandatory for cars with 286,000 - pound total weight on rail.

Note 2: For ARTICULATED/MULTI-UNIT SETS, axles reported must be equal to or greater than: (2 x nbr. artic. Units) + 2.

Unit	t A	Uni	it D	Uni	it C	Uni	t B
2	1	1	1	1	1	1	2

(For ARTICULATION see Section VII).

Axle Code	Axles per Car						
2	2	C	13	K	21	S	29
4	4	D	14	L	22	Т	30
6	6	E	15	Μ	23	U	31
8	8	F	16	Ν	24	V	32
9	9	G	17	0	25	W	33
0	10	Н	18	Р	26	Х	34
А	11	Ι	19	Q	27	Y	35
В	12	J	20	R	28	Ζ	36 or more



Description	Field Length	Format	Equipment Type
11) Draft Gear/Coupler	2	Ν	All

Numeric, report the code indicating the type of draft gear and coupler.

- 55 Solid drawbar on both ends.
- 56 Articulated connector at intermediate connection.
- 57 Standard Draft Gear with solid drawbar rotary at the other end.
- 58 Solid drawbar one end with solid drawbar rotary at the other end.
- 59 Solid drawbar one end with draft gear rotary other end.
- 60 Solid drawbar one end E, F or E/F coupler.
- 66 Standard Draft Gear (24-5/8" pocket) with E, F or E/F bottom shelf coupler.
- 67 Hydraulic Draft Gear (3.25" to 6" stroke) with E, F or E/F bottom shelf coupler.
- 57 Standard Draft Gear (24-5/8" pocket) with E, F or E/F double (top and bottom) shelf coupler.
- 78 Hydraulic Draft Gear (3.25" to 6" stroke) with E, F or E/F double (top and bottom) shelf coupler.
- 88 Standard Draft Gear (24-5/8" pocket) with E or E/F coupler.
- 89 Hydraulic Draft Gear (3.25" to 6" stroke) with E or E/F coupler.
- 94 Hydraulic Draft Gear (3.25" to 6" stroke) with single rotary coupler at the B end.
- 95 Standard Draft Gear (24-5/8" pocket) with single rotary coupler at the B end.
- 96 Standard Draft Gear (24-5/8" pocket) with two rotary couplers.
- 97 Hydraulic Draft Gear (3.25" to 6" stroke) with two rotary couplers.
- 98 Hydraulic Draft Gear (3.25" to 6" stroke) with one rotary coupler at the A end.
- 99 Standard Draft Gear (24-5/8" pocket) with one rotary coupler at the A end.

Car equipped with sliding center sills or cushioned draft gear, report the inches of travel from normal position to maximum position to maximum extension for one end of car.

Inches of Travel Minimum 05 to 36 Maximum

Note 1: Equipment with rotary couplers, codes 57 through 59 and 95 through 99 must have the codes FROTARY or EROTARY reported accordingly in Coupler A-End and Coupler B-End (Data Nos. 41 and 42).

AAR Equipment Type Code

The current equipment type codes and descripons can be viewed on Railinc's website at Railinc.com.

https://www.railinc.com/rportal/alf_docs/UmlerReference/UmlerDataSpecs.pdf



U.S. Census Bureau

Census Bureau Regions and Divisions with State FIPS Codes

Region I:	Northeast
-----------	-----------

Division I: New England

Connecticut (09) Maine (23) Massachusetts (25) New Hampshire (33) Rhode Island (44) Vermont (50)

Division 2: Middle Atlantic

New Jersey (34) New York (36) Pennsylvania (42)

Division 4:

West North Central

Nebraska (31)

Division 7:

West South Central

Arkansas (05)

Louisiana (22)

Oklahoma (40)

Texas (48)

North Dakota (38)

South Dakota (46)

lowa (19)

Kansas (20)

Minnesota (27)

Missouri (29)

Region 2: Midwest*

Division 3: East North Central

Indiana (18) Illinois (17) Michigan (26) Ohio (39) Wisconsin (55)

Division 5: South Atlantic

Delaware (10) District of Columbia (11) Florida (12) Georgia (13) Maryland (24) North Carolina (37) South Carolina (45) Virginia (51) West Virginia (54)

Region 3: South

Division 6: East South Central

> Alabama (01) Kentucky (21) Mississippi (28) Tennessee (47)

Region 4: West

Division 8: Mountain

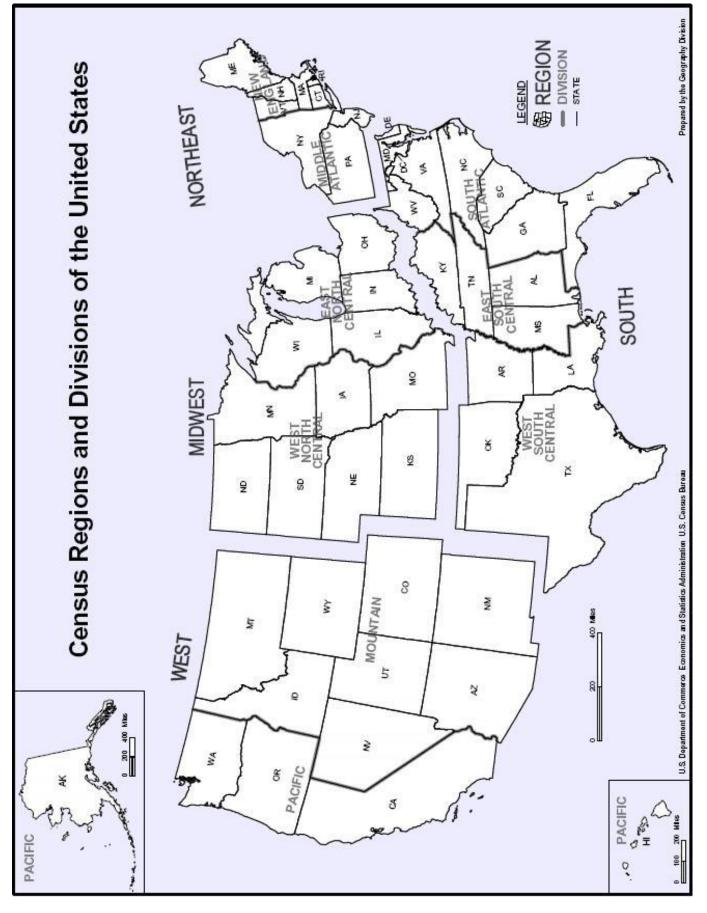
Arizona (04) Colorado (08) Idaho (16) New Mexico (35) Montana (30) Utah (49) Nevada (32) Wyoming (56)

Division 9: Pacific

Alaska (02) California (06) Hawaii (15) Oregon (41) Washington (53)

*Prior to June 1984, the Midwest Region was designated as the North Central Region.







CS54 Group Codes

- 1. Railroads in the *Weekly Railroad Traffic* report originated approximately 87 percent of U.S. freight carloads, and 97 percent of intermodal units, during 2010. When the U.S. operations of the Canadian railroads are included, the figures increase to 96 percent and 100 percent. The Canadian railroads in the Weekly Railroad Traffic report accounted for 96 percent of Canadian traffic in 2002.
- 2. U.S Class I railroads are those earning revenues of at least 398.7 million in 2010, as defined bt the Surface Transportation Board.
- 3. Individual week comparisons to the prior year are made to the week which ended 52 weeks earlier.
- 4. Revisions to the traffic data may be submitted by reporting railroads through the end of the following calendar year. When a railroad is unable to submit its traffic figures for the current week, the AAR repeats the figures from the prior year. These figures are replaced with carrier-reported figures as soon as possible, and cumulative figures and weekly data for the previous year incorporate these changes.

1.	Grain	STCC 0113 and 01144—includes grains (wheat, corn, oats, sorghum, etc.) and soybeans.
2.	Farm Products, Ex. Grain	STCC 01, except 0113 and 01144—includes all farm products except grains and soybeans.
3.	Metallic Ores	STCC 10—includes all metallic ores, such as iron, copper, lead, zinc, gold, silver, bauxite or aluminum, manganese, tungsten, and chromium ores.
4.	Coal	STCC 11-includes anthracite, bituminous, and lignite coal.
5.	Crushed Stone, Sand and Gravel	STCC 142 and 144—includes crushed or broken stone or riprap and sand or gravel.
6.	Nonmetallic Minerals	STCC 14, except 142 and 144—includes nonmetallic minerals (clay, phosphate rock, rock salt, etc.), except fuel, and crushed stone, sand and gravel.
7.	Grain Mill Products	STCC 204 and 20923—includes flour, prepared feed, cereal preparations, milled rice, wet corn milling or sorghum products, soybean cake.
8.	Food and Kindred Products	STCC 20, except 204 and 20923—includes all food and feed products, except grain mill products (distillers, dried grains).
9.	Primary Forest Products	STCC 241—includes primary forest or wood raw materials, except sawmill products.
10.	Lumber and Wood Products	STCC 24, except 241—includes all lumber and wood products, except furniture, and primary forest products.
11.	Pulp, Paper, and Allied Products	STCC 26—includes all products from pulp mills, paper, paperboard or fiberboard, containers or boxes, and building paper or board.
12.	Chemicals	STCC 28 and 49—includes all chemicals and allied products, and hazardous materials.
13.	Petroleum Products	STCC 291—includes crude and all products of petroleum refining, such as gasoline, jet or high volatile fuels, kerosene, distillate fuel oil, lubricating oils and greases, asphalt pitches or tars, residual fuel oils, and liquefied gases.
14.	Stone, Clay and Glass Products	STCC 32—includes all types of glass products, hydraulic cement, structural clay products, pottery or related products, concrete, gypsum or plaster products, cut stone or stone products, and abrasives or asbestos products.
15.	Coke	STCC 29911, 29913 and 29914—includes coal or coke briquettes, petroleum coke, and coke produced from coal.
16.	Metals and Products	STCC 33 and 34—includes primary metal products, including galvanized, and fabricated metal products, except ordnance materials, machinery and transportation equipment.
17.	Motor Vehicles and Equipment	STCC 371—includes motor vehicles, passenger car bodies, motor bus or truck bodies, motor vehicle parts and accessories, and truck trailers.
18.	Iron and Steel Scrap	STCC 40-includes waste and,or scrap material not identified by product
19.	Waste, Nonferrous scrap	STCC 40-48 includes waste, nonferrous scrap, and all waste and scrap materials and hazardous waste.
20.	All Other Carloads	All carload and less than carload traffic not identified above, excluding intermodal traffic.

5. The following commodity groups are used for reporting carload traffic in Part A:



Appendix A

THE CARLOAD WAYBILL STATISTICS: USEFULNESS FOR ECONOMIC ANALYSIS*



INTRODUCTION

In recent years, before major reductions in governmental economic regulation of the railroad and motor carrier industries, a wide variety of transportation-related data bases were publicly available. These data bases encompassed annual reports, traffic flow samples, financial reports, equipment utilization studies and many other types of data and analyses generated from the government mandated data provided by private sector firms. The combination of deregulation, governmental budget cuts, and the Federal Paperwork Reduction Act of 1980 have reduced or eliminated the availability of the timely and expansive data bases which prevailed before 1980. For example, the Commodity Transportation Survey of the 1977 Census of Transportation was not fully redone until the 1993 Commodity Flow Survey. Concurrently, 1980 marked the last year where the inland water carriers and non-class I railroads were required to file annual reports with the Interstate Commerce Commission (ICC)¹. Publications by private sector firms such as TRINCS and Transportation Facts and Trends have either been reduced in scope or eliminated due, in part, to a lack of information.² With the advent of deregulation, collection of data for many regulatory purposes was no longer necessary. Although in recent years the government has generally reduced data reporting requirements, the railroad Waybill Sample has actually been expanded. Beginning in mid-1981, the railroad industry, in return for the ability to provide this traffic sample on computer tape, was required to provide additional information.

The history of the Waybill Sample dates to the late 1800's, when data for specific shippers' freight movements were collected and analyzed for proceedings before the ICC. The first all commodity annual Waybill Sample was conducted in 1939, but it was not until 1946 that the continuous sample was initiated. Since that time, the continuous sample has undergone significant changes in submission methods and sampling rates. Although generally referred to as the "one percent" Waybill Sample, the overall sampling rate today is close to three percent.³

Waybill data have been used by shippers, consultants, railroads, and various federal and state governmental agencies in a wide array of cases before the ICC (now the STB), state regulatory bodies, and the courts. Aside from these judicial or regulatory uses, the Waybill Sample is utilized as a tool for market research and analysis. The Waybill is also used in the annual calculation of the statutorily-mandated Cost Recovery Percentage⁴ and as the basis for the Productivity Adjustment Factor for the Rail Cost Adjustment Factor.⁵ In addition, the Waybill has been used to: develop the multi-level (auto flatcar) reload program, perform market-share analyses, equipment utilization studies, car cycle analyses, and hazardous material flow and risk cost assessment as well as to evaluate other rail data bases such as the TeleRail Automated Information Network (TRAIN II) and the Freight Commodity Statistics (FCS).

While the STB provides a precise set of instructions for the sampling and reporting of the Waybill Sample, there exists a flexibility in the billing methods authorized in the Official Railway Accounting Rules which can produce subtle nuances in the sample data. One example is the rebilling of interline received or bridge traffic as local traffic. This rebilling tends to understate the actual length of haul for the movement. Unless these nuances in the Waybill Sample are fully understood, the use of these data and the ensuing conclusions from their analysis may be flawed. The remainder of this paper addresses several major waybill data concepts which, in some recent applications, appear to have been discounted or ignored, and provides guidelines for their interpretation.

MAJOR WAYBILL ISSUES

Waybill Sampling Rate

While intended to be a "one percent" sample, in reality the Waybill Sample was closer to an 0.7 to 0.9 percent sample of waybills during the years 1946 to 1980 (see Table 1).⁶ Since adoption of Ex Parte No. 385 dual sampling procedures in 1981, the exact sampling rate has been a function not only of the waybill



submission method used, but also the billing method chosen by the railroad. If the railroad chose the "hardcopy" method of reporting, the sampling rate would range between one and twenty percent. If the railroad chose the Machine-Readable-Input (MRI) submission method, the sampling rate would vary between 2.5 and 50 percent.

The billing method is also a determinant of sample size. As a railroad may bill local (or rebill interline received) multiple car movements as a series of single car moves, the sampling rate may be reduced. The reduction in the sampling rate will have no impact upon the quality of the population estimate, since the exact sampling rate for each record (population of the stratum from which the sample was drawn, divided by the sample count) is used. If the road, by virtue of its billing procedures, increases the population of a stratum, a larger sample will be drawn. Nevertheless, the proper population estimate can still be computed. Single car billing of multiple carload movements may alter calculated individual Waybill movement costs (as these single-car waybills will not receive multiple car costing adjustments).

While the "hardcopy" Waybill Sample is heavily comprised of single car waybills which produce a sampling rate of a little over 1.1 percent, the MRI roads collectively report a sample of nearly 3 percent (see Tables 2 and 3). As the percentage of MRI waybills increases, the overall Waybill sampling rate also increases.

Hardcopy to MRI conversion has had several positive effects upon the Waybill Sample, aside from the reduction in reporting costs borne by the railroad industry. Generally speaking, MRI waybills are more error free due to internal editing of the data by the railroads before the sample is submitted to the STB. Another effect of this MRI conversion has been a denser and more representative sample. In addition, the number of waybills in each year's sample was increased, due mainly to the more intensive sampling rates of the MRI waybills. During the period 1980 to 1995, the Waybill Sample size increased by nearly 175 percent, to over 495,000 waybills. Concurrently, the incidence of multiple car waybill reporting grew dramatically (see Figure 1).

The impact of the improved sample is also evident in the Waybill-to-FCS comparison. While the Waybill had fallen short in the past, it now exceeds the FCS total car loading and tonnage figures by a logical magnitude (see Figure 2). Due to this historical shortcoming, it was common practice to expand the 1972 to 1980 Samples by first multiplying them by 100 (the theoretical inverse of the "1 percent" Waybill sampling rate) and then create a second "FCS expansion" factor by comparing the expanded car loading, tonnage, and revenue figures from the Sample with those reported in the FCS data base by the Class I carriers. With the introduction of the MRI Sample, calculation of the FCS expansion factor was no longer necessary.

Another benefit of the new sampling methodology was the inclusion of data on each observation in the Sample which enables calculation of the exact sampling rate for each waybill movement. Comparison of the population count (from which the Sample was chosen) and the total number of records in each strata enable the user of the Sample to calculate the specific sampling rate rather than using the theoretical sampling rate which might lead to non-sampling bias when investigating small subsamples of the data.

Multiple Car Reporting

As illustrated in Figure 1, multiple car movements were often reported on a "per car" basis prior to imposition of Ex Parte 385. This was due to the ICC's desire to obtain data (during the period of extensive railroad regulation) on a prorated per-car basis to more easily facilitate regulatory oversight. Prior to 1980, it was uncommon for two or more cars to be shown as billed on the one waybill in the Sample. Consequently, due to the changes in sampling methodology explained here and in the previous section, Sample data from 1972 through 1980 are not strictly comparable, in regards to shipment sizes, with data collected after 1981 under Ex Parte 385.



Reported Revenues

The ICC states: "The Waybill Sample is a source of reliable and comprehensive information on rail carload freight traffic flows and characteristics."⁷ Although the Sample is employed in a variety of planning studies, regulatory oversight is the prime purpose behind its collection. Both the Cost Recovery Percentage, required under Section 202 of the Staggers Act, and the output measure employed in the productivity adjustment to the Rail Cost Adjustment Factor, required under Ex Parte 290, are calculated from the Sample.

Within regulatory proceedings, while the ICC and STB have repeatedly allowed access to confidential Sample data, they have made it clear that the data's confidentiality must be maintained. While the ICC established a "Public Use" file, a truncated version of the Master Waybill Sample that excludes fields showing railroad, detailed equipment ownership, and detailed geographic information, they reaffirmed the necessity to retain any and all information which is confidential. Been focused on railroad rate changes.⁸ In many of these analyses, revenue data from the STB's Waybill Sample have been employed. While significant changes occurred in the Sample in 1986 with respect to the reported revenue field, these events have not been generally reflected in recent literature.⁹

In response to railroad industry concerns regarding the potential release of sensitive contract rate information at a time when the ICC desired continued accuracy in revenue related data, the ICC altered its method of contract revenue data collection. Beginning with the 1986 Sample, railroads were allowed to disguise their contract revenues through factoring them by a scalar value at the three digit STCC level.¹⁰ Carriers employing this contract revenue masking technique provide the STB with a table indicating that all waybills with a "calculated rate flag" have their revenues scaled up or down by the table factor corresponding to the waybill three digit STCC.

These contract revenue factor tables are highly confidential -- known only between the reporting railroad and the STB. Moreover, these data are utilized by the STB only for internal analyses. These factored values are never provided to the Sample contractor and are not reflected in reported revenues in either the Master or Public Use files. While carriers are not required to universally employ the contract confidentiality factor, it has been estimated that about two-thirds of all waybills in the Sample make use of this confidentiality mechanism. Hence, failure to understand the nature of revenues reported in the Sample may lead to erroneous conclusions.

In essence, the calculated rate flag method of data security allows railroads to mask contract revenues, while allowing the STB to internally utilize the most accurate contract rate data available in its calculation of the Cost Recovery Percentage and the Productivity Adjustment Factor to the Rail Cost Adjustment Factor. As a result, and based on one author's experience in working with railroads on reported revenues for contract traffic, revenue data derived from Sample files since 1986 are generally overstated due to use of this confidentiality mechanism. Coupled with rounded mileages, revenue per ton-mile figures for the period 1986 to date are not strictly comparable with those obtained from the period 1982-1985.¹¹

Reported revenues can lead to serious shortcomings in analyses that process individual waybill records, as in shipment specific mode-choice models. As shown in Table 4, nearly identical movements of rail grain traffic can show very different implied rates. In the single-line, unit-train sample records of STCC 01137 from Oklahoma City BEA to Houston BEA shown in the table, revenues per car mile range from over \$3.00 to less than 10 cents.¹² The wide range of revenues for this traffic cannot be explained away by possibilities of differences in cost structures across railroads carrying the traffic, private car ownership for some of the moves, rate seasonality, or additional services performed for some of the moves -- the lower range revenues are not sufficient to cover crew, locomotive, and fuel costs. Although the movements shown in the table were selected from the Public Use File, freight revenue and carloads values from this version of the sample are identical to those of the corresponding records in the Master File. Only the



short-line rail distance differs across the two files - the Public Use File rounds to the nearest 10 miles while the Master File rounds to the nearest mile.

Mode-choice models that include freight rates as a factor affecting the choice, and use individual waybill record reported revenues as a rate proxy for the rail shipment, may get unrealistic results in mode selection, especially when the alternative mode's rate is calculated by formula. In models where that is the case, rail rates for the records described above would have the variability described above, while the alternative mode rate, calculated by formula, would have little or no variability.

One such mode-choice model is the Truck-Rail, Rail-Truck Diversion Model developed by Transmode Consultants, Inc. for the U.S. Department of Transportation (USDOT). This model can be used to estimate diversion from rail to truck using waybill sample records as inputs. As originally developed, the model estimates diversion by reading in selected fields from the Waybill Sample, selecting a rail rate proxy (reported revenue for carload traffic, calculated by a rate algorithm for intermodal), computing a truck rate proxy for the shipment, and computing both rail and truck non-transport logistics cost for the shipment. Total logistics cost for each mode are calculated as the sum of the freight charges and the non-transport logistics cost. The mode with the lowest total logistics cost is chosen as the winning mode.

The 1994 users manual for this model suggests ways to calibrate the model if there is diversion in the base case, that is, if traffic diverts to truck under existing truck costs. The suggestions, however deal only with the rail movements that appear over-priced to the point of diverting, not recognizing that there is also a rate problem with the under-priced traffic which was retained in the base case. The failure to adjust rates on the under-priced traffic along with the over-priced traffic could lead to scenario results that under-state diversion. Since its original development, USDOT has recognized that revenues on some traffic are understated and has calibrated the model to account for understated revenues on those waybill records as well as the original calibration for records with overstated revenues.

Billed Versus Actual Weight

Freight weight statistics from the Waybill are based on billed rather than actual lading weights. Carloads may be weighed for a variety of reasons: for example, to ensure that minimum tariff weights are met, that equipment is not overloaded, and that the shipper receives a full load. However, in an increasing number of cases, weighing today is not required as other methods (i.e., shipment conditions) are available to ensure the requirements for proper rate application have been made.¹³ Consequently, the STB has not required that actual weights be provided on all waybills as mandatory. While the absolute incidence of reporting actual weights fell from 23.9 percent of the waybills in the 1984 Sample to 17.4 percent in the 1994 Sample, the number of useable responses actually fell to slightly less than 14 percent of the 1994 Sample.¹⁴ While the overall difference between billed and actual weights may be small, there does exist statistically significant variation among many individual commodities (see Table 5).¹⁵ Consequently, the use of billed weights in certain types of waybill analysis can lead to biased conclusions for a variety of reasons. For one, tariff weight structures may change without a corresponding alteration in actual weight.

What is at issue is the degree to which Waybill Sample data may be utilized and still accurately reflect aggregate industry-wide activity. While it is clear that differences between actual and billed weight are minor, it is unwise to extrapolate weight related calculations to multiple decimal point levels of precision. Overall, failure to recognize issues related to billed versus actual weights may result in analysis measuring changes in billing methods and price application across time rather than the topic originally focused upon.



Freight Mandatory Rule 11

With the cancellation of joint rates and the desire to receive quicker revenue settlements and remain competitive, railroads are increasingly making use of this accounting rule which allows them to rebill deregulated traffic. Apart from the rebill designation on the waybill, these waybills appear to be "local" movements. Use of rebilling can be illustrated in the high portion of waybill movements which appear to originate or terminate in the state of Illinois. Over the years, Illinois appeared to originate and terminate more carloads than the west coast states of California, Oregon, and Washington combined. In actuality, many of these movements involved long-distance traffic which was rebilled in Chicago. However, estimates of true commodity length of haul may be understated. As transcontinental shipments are often billed as two or more separate waybills, the Waybill Sample will not indicate a true representation of mini-bridge movements, although it will provide accurate estimates of import or export traffic.

Freight Mandatory Rule 11 rebilling has the effect of overstating tonnage and units (car loads and intermodal boxes) and understating the length of haul in the Waybill Sample. Each rebilled waybill record in the sample double counts the tonnage and units of the originating waybill. Although the total distance moved by rebilled traffic is captured in full, length-of-haul statistics are understated by showing a single shipment as two, shorter-haul, shipments. Ton-mile statistics from the sample, however, are not affected by rebilled traffic.

In order to determine the extent to which rebilling affects Waybill summary statistics, a methodology for determining what traffic in the sample is rebilled must be devised. To this end, we extended a methodology used by Manalytics, Inc. in a 1991 study on rubber-tired interchange.¹⁶ Preliminary analysis using this methodology indicate that rebilling of intermodal units increased from 351,000 units in 1984 to 1,146,000 in 1994 (see Table 6). Over the same period, rebilled carload tonnage increased from five million tons in 1984 to forty-five million tons in 1994 (see Table 7).

The implications of rebilled traffic in the Waybill Samples must be considered when using them for analyses. For example, preliminary analysis of intermodal traffic from waybill samples for 1984 and 1994 indicates that the number of intermodal units moving 500 miles or less, increased by 1,006,000 units between the two years. After adjusting for apparent rebilling, however, the volume increase in this mileage block falls to 607,000 units. The same analysis shows that before adjusting for rebilling, the number of intermodal units moving 2,500 miles and over, decreased by 42,000 units between 1984 and 1994. When adjusted for rebilling, the data indicate an increase in volume for this mileage block of 273,000 units (see Table 8).

Without recognizing, and adjusting for, an increase in rebilled traffic over time, growth and modal share analyses will be biased, overstating growth and modal share in shorter lengths of haul and in total and understating growth and modal share in longer lengths of haul. (Modal shares measured in boxes or tonnage will be misstated whether classified by length-of-haul or in total. Measured in ton-miles, modal share will be misstated when classified by length-of-haul, but not in total.) Conversely, should railroad billing practices change due to mergers or changes in interline billing agreements and the trend in rebilling reversed, growth for shorter lengths of haul and in total would be understated and growth for longer lengths of haul would be overstated. Analyses that do not address the issue of rebilled traffic in the Waybill Sample are likely to lead to erroneous conclusions.

Adjustment for Intermodal Carloadings

Intermodal traffic records captured in the Waybill Sample contain the number of intermodal units (boxes) and the number of cars for the waybills sampled. Because much of intermodal traffic is billed at single unit prices, some 90 percent of the intermodal records in the 1992 Sample were one box/one car combinations, even where the car contained multiple platforms. Because of the one-to-one box-to-car



billing demographics of intermodal traffic, the Waybill Sample overstates the number of intermodal cars moved during the sample period. Given the high incidence of one box/one car billing for intermodal traffic, analysis of the Waybill Sample to determine intermodal car utilization or intermodal car costing will be inaccurate. In order to address the overstatement of intermodal cars in the sample, a logical adjustment should be made for restating the number of intermodal cars in the sample before analysis is undertaken.

One methodology to adjust the number of intermodal cars in the sample was developed as part of a long term planning project for the Association of American Railroad's Research and Test Department. This methodology, applied to the 1992 Waybill Sample, adjusted the number of intermodal carloads by using the Universal Machine Language Equipment Register (Umler) car-type in the Waybill record and applying the number of platforms from the Umler Specification Manual. The number of cars on the waybill were adjusted to reflect the assignment of boxes to platforms rather than to cars. The adjustment assumed a platform utilization factor provided by the Research and Test Department and was applied only to the one box/one car intermodal records from the sample. The number of platforms assigned to each intermodal car was based on the Umler car-type specification of the waybill record. For records with Umler car-type 'P' (conventional intermodal cars) or 'Q' (lighter weight, low profile intermodal cars) showing more than one platform, an 80 percent platform utilization rate was assumed. Records with Umler car-type 'S' (double stack cars) were assigned an 88 percent platform utilization rate.

The effect of the adjustment methodology was to reduce 'P' cars in the Sample by 30 percent, 'Q' cars by 60 percent and 'S' cars by 70 percent.¹⁷ Overall, intermodal carloads in the Sample were reduced by 43 percent. With the adjustment, statistics for number of boxes per car went from 1.07 to 1.53 for Umler 'P' cars, from 1.01 to 2.53 for Umler 'Q' cars and from 1.34 to 4.54 for Umler 'S' cars (see table 9).

To test the validity of the adjustment process, sample data for unadjusted and adjusted car-miles were compared with data reported in railroad 1992 R-1 reports to the ICC. Table 10 shows how the intermodal car count adjustment affected the number of carloads in the sample and how the adjusted numbers compare with data reported in the R-1 annual reports. Before adjustment, intermodal car-miles accounted for 42 percent of total car-miles in the sample. After adjustment, intermodal car-miles accounted for 28 percent of total car-miles. The percentage of intermodal car-miles reported by Class I railroads in R-1 annual reports to the ICC for 1992 was 26 percent of total car-miles.

CONCLUSIONS

Collected for regulatory purposes by the ICC (now the STB), the Carload Waybill Sample receives broad application of use in rate cases, development of costing systems, productivity studies, market dominance and merger studies, and deregulatory evaluations. In addition, the sample is often used as a tool for studies of rail traffic demographics. Due to flexibility in billing methods and reporting procedures for contract rates, results of these secondary type of analyses can be misleading if the analyst does not recognize the effects that reporting procedures may have on the data integrity of the fields being analyzed.

Waybill samples have been collected for nearly a century. Since 1946, a continuous sample of all carload traffic has been taken on an annual basis. Beginning in 1981, the Waybill sampling methodology was modified to improve the sample's quality with respect to the regulatory purposes for which it is collected. In addition to providing more expansive and higher quality data, the improvements from Ex Parte No. 385 allowed both the rail industry and the ICC (and STB) to reduce costs associated with this data collection process.

Although the Waybill Sample contains a plethora of rail demographic data, care must exercised in its use beyond the primary reason for its collection. When properly interpreted, the data can be helpful in detailing the current rail industry and general trends in the industry when compared across years.¹⁸



However, due to variations in billing and submission methods which may occur across years, studies requiring extreme precision and consistency, such as those related to productivity analyses, do not lend themselves to use of the Waybill Statistics. Common areas of misunderstanding in applying the sample to analyses include: the effects of calculated rate flag reporting on freight revenue analysis; the effects of Freight Mandatory Rule 11 rebilling on volume and flow analyses; and the effects of intermodal billing practices on carload volumes of intermodal traffic.

TABLE 1

YEAR	SAMPLING RATE (In Percent)
1972 - 1980	0.72 - 0.90
1981	1.8
1982	2.3
1983	2.46
1984	2.81
1985	2.88
1986	2.95
1987	2.93
1988	2.91
1989	2.95
1990	2.95
1991	2.94
1992	2.92
1993	2.90
1994	2.83

ESTIMATED CARLOAD WAYBILL SAMPLING RATES

Source: STB Waybill Samples for Involved Years.

TABLE 2

HARDCOPY SAMPLING STRATA

NUMBER OF			
CARLOADS	ENDING	SAMPLING	SAMPLE
LISTED ON THE	WAYBILL SERIAL	RATE	PERCENT
WAYBILL	NUMBER		
1 - 5	01 or just "1"	1 of 100	1.0%
6 - 25	1	1 of 10	10.0%
26 or greater	1 or 7	1 of 5	20.0%

Source: Hardcopy Sample submission (OPAD-1) form.



MRI SAMPLING STRATA

# OF CARLOADS ON WAYBILL	SAMPLING RATE	SAMPLE PERCENT
1 - 2	1 in 40 waybills	2.50%
3 - 15	1 in 12 waybills	8.33%
16 - 60	1 in 4 waybills	25.0%
60 - 100	1 in 3 waybills	33.3%
101 and greater	1 in 2 waybills	50.0%

Source: MRI Sample submission (OPAD-2) form.

TABLE 4

1988 UNIT TRAIN RECORDS (50+ CARLOADS) OF STCC 01137 630 Mile Movement From Oklahoma City BEA To Houston BEA

Freight <u>Revenue</u> \$ 257,656 \$ 257,410 \$ 175,308 \$ 82,127	<u>Carloads</u> 120 120 120 65	Tons Per <u>Car</u> 100 100 95 100	Revenue Per <u>Carmile</u> \$ 3.41 \$ 3.40 \$ 2.32 \$ 2.01
24 records wit	h revenue per carmile		\$2.00 inclusive
\$ 135,571 \$ 129,602 \$ 127,910 \$ 127,830 \$ 123,029 \$ 123,428 \$ 121,729 \$ 113,673 \$ 106,517 \$ 106,688 \$ 109,479 \$ 105,718 \$ 105,427 \$ 104,614 \$ 103,863 \$ 96,334 \$ 182,948 \$ 93,850 \$ 92,750 \$ 89,535 \$ 84,611 \$ 84,106 \$ 81,470 \$ 57,876 \$ 54,713 \$ 5,579 \$ 1,976 \$ 0	120 120 120 120 120 120 120 120 120 120	100 100 100 100 100 100 100 100 100 100	\$ 1.79 \$ 1.71 \$ 1.69 \$ 1.64 \$ 1.63 \$ 1.61 \$ 1.50 \$ 1.41 \$ 1.40 \$ 1.40 \$ 1.39 \$ 1.38 \$ 1.37 \$ 1.26 \$ 1.24 \$ 1.23 \$ 1.11 \$ 1.08 \$ 0.77 \$ 0.72
\$ 5,579 \$ 1,976 \$ 0	120 120 120 120	100 100 100	\$ 0.07 \$ 0.03 \$ 0.00

Source: 1988 ICC Public Use Waybill Sample



STC CODE	ACTUAL WEIGHT (1984)	BILLED WEIGHT (1984)	SIGNIFICANT DIFFERENCE (1984)	ACTUAL WEIGHT (1994)	BILLED WEIGHT (1994)	SIGNIFICANT DIFFERENCE (1994)
01	82.24	83.36	0.05	67.13	73.39	0.01
10	81.60	81.78		74.57	76.37	0.01
11	91.44	92.43	0.01	93.87	99.76	0.01
13	59.08	59.08		48.94	82.30	0.01
14	88.32	90.08	0.01	83.05	88.46	0.01
20	57.70	59.33	0.01	58.10	61.52	0.01
24	59.78	64.19	0.01	59.31	69.63	0.01
26	51.13	53.88	0.01	52.32	58.33	0.01
28	79.76	83.09	0.01	79.56	85.38	0.01
29	60.82	68.29	0.01	57.47	70.98	0.01
32	76.75	79.57	0.01	67.79	76.02	0.01
33	74.19	75.09		75.12	78.75	0.01
37	21.51	23.04	0.01	22.88	23.03	
40	57.77	59.43	0.05	60.59	63.06	0.01
42	10.70	10.87		7.69	8.23	0.05
49	69.29	72.72	0.01	55.50	59.90	0.01
ALL	61.00	62.62	0.01	49.34	53.07	0.01

BILLED VERSUS ACTUAL TONNAGE PER CARLOAD TERMINATED

Source: STB Carload Waybill Samples for 1984 and 1994.

TABLE 6

WAYBILL SAMPLE INTERMODAL TRAFFIC: SAMPLE TONNAGE AND UNIT TOTALS - POTENTIAL REBILLED VOLUMES

Year	Waybill Sample Total Tonnage	Potential Rebill Tonnage	Rebill Percent of Total	Waybill Sample Total Units	Potential Rebill Units	Rebill Percent of Total
1984	65,709,569	5,884,253	8.95%	4,380,059	350,540	8.00%
1986	71,753,167	9,051,980	12.62%	4,865,057	542,094	11.14%
1988	84,867,760	7,771,731	9.16%	5,770,674	531,444	9.21%
1990	92,203,975	7,756,192	8.41%	6,112,315	504,848	8.26%
1992	107,379,069	9,956,560	9.27%	7,207,637	772,039	10.71%
1994	131,588,149	17,395,251	13.22%	8,812,037	1,145,686	13.00%

SOURCE: STB Waybill Sample for selected years.



Year	Waybill Sample Total Tonnage	Potential Rebill Tonnage	Rebill Percent of Total	Waybill Sample Total Cars	Potential Rebill Cars	Rebill Percent of Total
1984	1,434,453,461	4,786,593	0.33%	18,189,281	64,297	0.35%
1986	1,405,012,392	18,093,804	1.29%	17,373,740	208,971	1.20%
1988	1,580,679,998	20,799,542	1.32%	19,153,156	238,110	1.24%
1990	1,579,341,368	19,219,260	1.22%	18,896,039	238,516	1.26%
1992	1,543,389,810	26,051,117	1.69%	18,418,596	487,499	2.65%
1994	1,650,150,770	44,518,645	2.70%	19,632,555	761,552	3.88%

WAYBILL SAMPLE CARLOAD TRAFFIC: SAMPLE TONNAGE AND CAR TOTALS AND POTENTIAL REBILLED VOLUMES

SOURCE: STB WAYBILL SAMPLE FOR SELECTED YEARS

TABLE 8

LENGTH OF HAUL BLOCK	UN- ADJUSTE D	REBILL DOUBL E COUNT	LINKE D REBIL	ADJUSTE D	UN- ADJUSTE D	REBILL DOUBLE COUNT (-)	LINKED REBILL (†)	ADJUSTE D	UN- ADJUSTED 1984-1994 CHANGE	ADJUSTED 1984-1994 CHANGE
0-500	634,611	98,560	0	536,051	1,640,812	501,446	3,200	1,142,566	1,006,201	606,515
500-1000	1,377,278	274,540	5,600	1,108,338	2,312,735	790,736	52,960	1,574,959	935,457	466,621
1000-1500	624,747	112,800	44,960	556,907	1,193,780	225,160	176,000	1,144,620	569,033	587,713
1500-2000	387,380	34,400	75,200	428,180	1,220,854	230,230	118,696	1,109,320	833,474	681,140
2000-2500	871,030	152,940	13,600	731,690	2,000,518	465,400	218,166	1,753,284	1,129,468	1,021,594
2500-UP	485,013	27,840	211,180	668,353	443,338	78,400	576,664	941,602	(41,675)	273,249
TOTAL	4,380,059	701,080	350,540	4,029,519	8,812,037	2,291,372	1,145,686	7,666,351	4,431,978	3,636,832

INTERMODAL UNITS BY LENGTH OF HAUL: UNADJUSTED AND ADJUSTED FOR REBILLING

SOURCE: ICC WAYBILL SAMPLE FOR SELECTED YEARS



INTERMODAL BOXES PER CAR UNADJUSTED CARS AND ADJUSTED CARS

UMLER CARTYPE	INTERMODAL BOXES	UNADJUSTED CARS	UNADJUSTED BOXES PER	ADJUSTED CARS	ADJUSTED BOXES PER
P	4,420,129	4,130,822	1.07	2,893,948	1.53
Q	1,097,246	1,088,202	1.01	433,417	2.53
S	1,681,982	1,255,178	1.34	370,727	4.54
ALL P,Q,S	7,199,357	6,474,202	1.11	3,698,092	1.95

SOURCE: 1992 ICC WAYBILL SAMPLE AND UMLER SPECIFICATION MANUAL

TABLE 10

RAIL CARMILES BY CAR TYPE COMPARISON OF UNADJUSTED WAYBILL WITH ADJUSTED WAYBILL AND ANALYSIS OF CLASS I RAILROADS DATA

(in thousands)

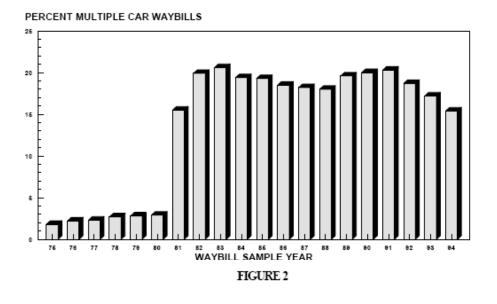
CAR TYPE	UN- ADJUSTED WAYBILL SAMPLE CARMILES	% OF TOTAL	ADJUSTED WAYBILL SAMPLE CARMILES	% OF TOTAL	ANALYSIS OF CLASS I's LOADED CARMILES	% OF TOTAL
AUTOFLAT	950,645	4.76%	950,645	5.88%	971,583	7.58%
BOXCAR.	1,717,094	8.60%	1,717,094	10.61%	1,644,445	12.83%
G.S. FLAT	11,762	0.06%	11,762	0.07%	15,774	0.12%
GONDOLA	2,206,144	11.05%	2,206,144	13.64%	1,095,624	8.55%
HOPPER	4,460,889	22.34%	4,460,889	27.57%	3,845,404	30.00%
OTHER	42,244	0.21%	42,244	0.26%	173,108	1.35%
OTHER FLAT	456,279	2.29%	456,279	2.82%	363,241	2.83%
REFRIG.	489,242	2.45%	489,242	3.02%	513,134	4.00%
TANKER	1,171,885	5.87%	1,171,885	7.24%	892,059	6.96%
CARLESS	91,688	0.46%	91,688	0.57%	NOT SEPARATEL	Y LISTED
STACK	1,938,716	9.71%	633,906	3.92%	INCLUDED IN TOFC/COFC	
TOFC/COFC	6,428,937	32.20%	3,947,637	24.40%	3,302,350	25.77%
TOTAL	19,965,525	100.00%	16,179,414	100.00%	12,816,722	100.00%

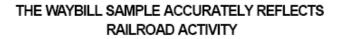
SOURCE: 1992 ICC WAYBILL SAMPLE AND '1992 ANALYSIS OF CLASS I RAILROADS'

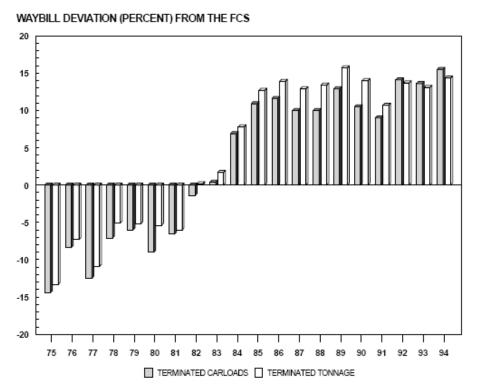




DECREASED USE OF SINGLE CAR BILLING HAS INCREASED THE INCIDENCE OF MULTIPLE CAR WAYBILLS SINCE 1980









REFERENCES

- Association of American Railroads, "Analysis of Class I Railroads 1992". Babcock, M.W., "Potential Impact of Railroad Deregulation in the Kansas Wheat Market", J. Econ. 7(1981); 93-98.
- Babcock, M.W., L.O. Sorenson, M.H. Chow, and K.A. Klindworth, "Impact of the Staggers Act on Agriculture: A Kansas Case Study", Proceedings of the Transp. Res. Forum, 26(1985); 364-372.
- Chow, M.H., "Interrail Competition in Rail Grain Rates on the Central Plains", Proceedings of the Transp. Res. Forum, 27(1986); 164-171. Fuller, S.W., L. Makus, and M. Taylor, "Effects of Railroad Deregulation on Export Grain Rates", N. Cent. J. Agr. Econ, 5(1983); 51-63.
- Fuller, S.W., D. Bessler, J. MacDonald, and M. Wohlgenant, "Effects of Deregulation on Export-Grain Rail Rates in the Plains and Corn Belt", Proceedings of the Transp. Res. Forum, 28(1987); 160-167.
- Fuller, S.W., F. J. Ruppel, and D.A. Bessler, "Effect of Contract Disclosure on Price: Railroad Grain Contracting in the Plains", W. J. of Ag. Econ, 15(2)(1990); 265-271.
- MacDonald, J.M., "Competition and Rail Rates for the Shipment of Corn, Soybeans, and Wheat", Rand J. Econ, 18(1)(1987); 151-163.
- Manalytics, Inc., "Rubber-Tired Interchange: Report to the Association of American Railroads", July 26, 1991.
- Satterthwaite, F.W., "An Approximate Distribution of Estimates of Variance Components," Biometrics Bulletin, No. 2, (1946), 110-114.
- Transmode Consultants, Inc., "Truck-Rail, Rail-Truck Diversion Model: Users Manual", prepared for the U.S. Department of Transportation, December 1994.
- Wolfe, K. E., "The Carload Waybill Statistics: A Content Analysis", Proceedings of the Transp. Res. Forum, 27(1986); 244-256.
- Wolfe, K. E., "The Interstate Commerce Commission's Public Use Waybill File: Concerns For Mis-Interpretation", Journal of the Transp. Res. Forum, 32(1)(1991); 263-265.



ENDNOTES

- * The views expressed in this paper are solely those of the authors and may not reflect the views of the Association of American Railroads or its members.
- 1. The Surface Transportation Board assumed responsibility for collection of the Waybill Sample from the Interstate Commerce Commission on January 1, 1996.
- 2. The last TRINCS was published in 1984 and contained 1983 data.
- 3. For an extensive discussion of the Waybill Sample, see Wolfe (1986).
- 4. Section 202 of the Staggers Act.
- 5. The Waybill is employed to create a revenue weighted output index. Refer to Ex Parte 290 (Sub-No. 4) Railroad Cost Recovery Procedures - Productivity Adjustment; served March 24, 1989, decided March 22, 1989.
- 6. Estimated from comparisons between Freight Commodity Statistics and expanded Waybill Sample data (for Class I carriers only) for involved years.
- 7. ICC, Ex Parte 385 (Sub-No. 3) p. 1. Service date, January 31, 1990.
- 8. Refer to Babcock (1981), Babcock et. al. (1985), Chow (1986), Fuller et. al. (1983, 1987), and MacDonald (1987)
- 9. For example, Fuller et. al. (1990) made use of 1983 to 1988 data (p. 267)
- 10. ICC, Ex Parte 385 (Sub-No. 2). Service date, January 8, 1986. The same procedure applies to line haul, miscellaneous, and transit revenues.
- 11. The Sample's collection methodology was substantially altered in July of 1981. Data from before that time tended to exclude multiple car movements. Masking of contract rates through confidential scalar factors began in 1986. Refer to Wolfe (1986, 1991).
- 12. There are more extreme ranges of grain movement revenue-per-car-mile by origin-destination pair, with spreads exceeding \$10.00, in waybill samples than presented in the table. The traffic included in the table was selected because of the volume of traffic it represents, over 13,000 carloads.
- 13. Shipment conditions are standardized terminology employed to ensure that the circumstances required in the rate have been met (e.g., the movement took place in a particular type of car, owned by a particular party, interchanged at a particular gateway, etc.). In lieu of physically weighing the car, shipment conditions referring to loading a car "full visible capacity" are often employed to ensure proper rate application.
- 14. To facilitate a better comparison across years, multiple platform cars were excluded from this analysis. While only accounting for 56 instances (out of over 80,000) in the 1984 Sample where both actual and billed weights were provided, they accounted for 16,734 instances (out of 82,769) in the 1994 Sample. Exclusion was necessary as several carriers either bill or rebill intermodal movements on the basis of one unit per car. Consequently, comparison of per "car" weights between waybills employing articulated intermodal equipment and those using other equipment (or billing practices) would lead to incorrect (downwardly biased) conclusions.



- 15. Results reported in Table 5 indicate where differences in group means were statistically significant at least at the .05 level (i.e., group means were statistically different at either the .01 or .05 level).
- 16. The methodology developed for this study involved matching waybill records moving within a 10 day spread of each other in the same intermodal box, of the same general commodity description and weight, which appeared to be a single movement which had been rebilled at a common interchange point. For this paper, the methodology has been extended to include carload traffic.
- 17. It should be noted that a number of intermodal records in the Sample have been assigned "dummy" car marks in lieu of the identifying mark for the car that the shipment actually moved on. In the 1992 Sample, 24% of the intermodal records showed one of four cars (TTX 000105, TTWX 971346, SOU 050100, TTWX 972800). All of these cars are 'P' cars with a first numeric between 5 and 8, and are thus assigned two platforms in the adjustment methodology.
- 18. Waybills collected during the period 1972 through 1981 are not strictly comparable with ones collected since Ex Parte No. 385 due to the under-reporting of multiple car shipments from the earlier years.

