

REFERENCE GUIDE FOR THE 2009 SURFACE TRANSPORTATION BOARD CARLOAD WAYBILL SAMPLE



Business Services Division

July 1, 2010

This publication is produced under contract to the Surface Transportation Board Contract DFTR 53-07-C-00002

TABLE OF CONTENTS

SECTION 1 Summary of 2009 Waybill Processing	
Waybills of US, Canadian & Mexican Origin	5
Waybills of US Origin	
Waybills of Canadian Origin	
Waybills of Mexican Origin	
SECTION 2 Error Analysis and Corrective Action	25
2009 Reporting Railroads	34
Proxy Equipment Types for the 2009 Carload Waybill Sample	
SECTION 3 Data Exceptions	36
Railinc Waybill Correction Process	
Railroad-Wide Corrections.	
Contract Rate Flag	
TTX Train Assignments	
SECTION 4 2009 Waybill Record Layouts and Waybill References	
900-Byte STB Waybill File Record Layout	
900-byte STB Waybill Data Element Descriptions	
Surface Transportation Board (STB) Codes	
Surface Transportation Codes (BEA County Listing)	
2009 Surface Transportation Board Public Use Waybill 247-Byte Record Layout	
2009 Surface Transportation Board Public Use Waybill 247-Byte Record Data Element Descriptions	103
STCC Headers	115
Surface Transportation Board Car Types	
Umler Field Descriptions—Data Layout Detail	
AAR Equipment Type	
CS54 Group Codes	174
Appendix A 175	
The Carload Waybill Statistics: Usefulness For Economic Analysis	175
LIST OF TABLES AND FIGURES	
LIST OF TABLES AND FIGURES	
Table 1.1. Construction Comment's Code Mains Labour Comment	2
Table 1-1. Standard Transportation Commodity Code Major Industry Group Numbers	5
Table 1-3. Carload 3-Year History from Waybill Samples—US, Canada & Mexico (by STCC Code)	
Table 1-4. Revenue 3-Year History from Waybill Samples—US, Canada & Mexico (by STCC Code)	
Table 1-5. Tonnage 3-Year History from Waybill Samples—US, Canada & Mexico (by STCC Code)	
Figure 1-1. Top Six Commodity Groups and All Others—for US, Canada, & Mexico (3-Year History by Can	
Revenue, and Tonnage)	
Table 1-6. US Origin 2009 Waybill Sample—Carloads, Revenue, and Tonnage (by STCC Code)	
Table 1-7. US Origin Carload 3-Year History from Waybill Samples (by STCC Code)	
Table 1-8. US Origin Revenue 3-Year History from Waybill Samples (by STCC Code)	
Table 1-9. US Origin Tonnage 3-Year History from Waybill Samples (by STCC Code)	
Figure 1-2. US Origin Top Six Commodity Groups and All Others (3-Year History by Carloads, Revenue, and	nd
Tonnage)	
Table 1-10. Canadian Origin 2009 Waybill Sample (Carloads, Revenue, and Tonnage by STCC Code)	
Table 1-11. Canadian Origin Carload 3-Year History from Waybill Samples (by STCC Code)	
Table 1-12. Canadian Origin Revenue 3-Year History from Waybill Samples (by STCC Code)	
Table 1-13. Canadian Origin Tonnage 3-Year History from Waybill Samples (by STCC Code)	
Figure 1-3. Canadian Origin Top Six Commodity Groups and All Others (3-Year History by Carloads, Reve	
Tonnage)	19



Table 1-14. Mexican Origin 2009 Waybill Sample (Carloads, Revenue, and Tonnage by STCC Code)	20
Table 1-15. Mexican Origin Carload 3-Year History from Waybill Samples (by STCC Code)	21
Table 1-16. Mexican Origin Revenue 3-Year History from Waybill Samples (by STCC Code)	22
Table 1-17. Mexican Origin Tonnage 3-Year History from Waybill Samples (by STCC Code)	
Figure 1-4. Mexican Origin Top Six Commodity Groups and All Others (3-Year History by Carloads, Revo	enue, and
Tonnage)	24
Table 2-1. Umler Error Codes and Messages	26
Table 2-2. Proxy Equipment Types—2009 Carload Waybill Sample	35
Table 4-1. 900-Byte STB Waybill File Record Layout	40
Table 4-2. 900-Byte Waybill File Record Data Element Descriptions	
Table 4-3. Revised Intermodal Service Plan Code Reporting	46
Table 4-4. STB BEA Codes	81
Table 4-5. Surface Transportation Codes (BEA County Listing)	83
Table 4-6. 247-Byte STB Public Use Waybill File Record Layout	101
Table 4-7. 247-Byte STB Public Use Waybill Data Element Descriptions	103
Table 4-8. Revised Intermodal Service Plan Code Reporting	104
Table 4-9. STB Car Types	166
Table 4-10. Umler Field Descriptions–Data Layout Detail	167
Figure 4-1. U.S. Census Bureau Regions	
Figure 4-2. U.S. Census Bureau Region Map	173



SECTION 1 SUMMARY OF 2009 WAYBILL PROCESSING

Railinc has collected and processed 518,607 waybills for inclusion in the 2009 Carload Waybill Sample. Of this total, 518,607 (99.95) percent) were submitted electronically. This 2009 figure is 103,931 waybills (or 16.7 percent) lower than 2008 levels.

As of the April 1, 2010 cutoff date for processing the 2009 Sample, there were no late reporting roads.

- *Table 1-2 provides a detailed breakdown of the total 2009 Waybill Statistics by two-digit Standard Transportation Commodity Code (STCC). Both raw and factored-to-population data for carloads, tonnage, and line-haul revenue are provided, in addition to a count of the number of waybills from which the data was derived.
- Table 1-3 provides a Three Year (2007–2009) **Carload** History from Waybill Statistics by two-digit Standard Transportation Commodity Code (STCC).US, Canadian and Mexican Origins.
- *Table 1-4 provides a Three Year (2007–2009) **Revenue** History from Waybill Statistics by two-digit Standard Transportation Commodity Code (STCC).US, Canadian and Mexican Origins.
- Table 1-5 provides a Three Year (2007–2009) **Tonnage** History from Waybill Statistics by two-digit Standard Transportation Commodity Code (STCC).US, Canadian and Mexican Origins.
- Figure 1-1 provides graphical views of the three-year history of the top six commodity groups and all others. Trending per STCC can be seen across those years.
- *Table 1-6 provides a breakdown similar to that of Table 1-2, for 2009 Waybills with United States origins only. U.S. origins accounted for 499,102 originated waybills (96.2 percent of those sampled).
- Table 1-7 provides a Three Year (2007–2009) **Carload** History from Waybill Statistics by two-digit Standard Transportation Commodity Code (STCC). US Origins Only.
- *Table 1-8 provides a Three Year (2007–2009) **Revenue** History from Waybill Statistics by two-digit Standard Transportation Commodity Code (STCC). US Origins Only.
- Table 1-9 provides a Three Year (2007–2009) **Tonnage** History from Waybill Statistics by two-digit Standard Transportation Commodity Code (STCC). US Origins Only.
- Figure 1-2 provides graphical views of the three-year history of the top six commodity groups and all others. US origins only. Trending per STCC can be seen across those years.
- *Table 1-10 provides a breakdown similar to that of Table 1-2, for 2009 Waybill traffic for Canadian originations only. Canadian originations were a smaller percent of the total sample than in 2009, accounting for 21,993 originated waybills, 4.24% of the total sample.
- Table 1-11 provides a Three Year (2007–2009) **Carload** History from Waybill Statistics by two-digit Standard Transportation Commodity Code (STCC). Canadian Origins Only.
- *Table 1-12 provides a Three Year (2007–2009) **Revenue** History from Waybill Statistics by two-digit Standard Transportation Commodity Code (STCC). Canadian Origins Only.



- Table 1-13 provides a Three Year (2007–2009) **Tonnage** History from Waybill Statistics by two-digit Standard Transportation Commodity Code (STCC). Canadian Origins Only.
- Figure 1-3 provides graphical views of the three-year history of the top six commodity groups and all others. Canadian origins only. Trending per STCC can be seen across those years.
- *Table 1-14 provides a breakdown similar to that of Table 1-2, for 2009 Waybill traffic for Mexican originations only. Mexican originations were a smaller percent of the total sample than in 2008, accounting for 512 originated waybills, 0.09% of the total sample.
- Table 1-15 provides a Three Year (2007–2009) **Carload** History from Waybill Statistics by two-digit Standard Transportation Commodity Code (STCC). Mexican Origins Only.
- *Table 1-16 provides a Three Year (2007–2009) **Revenue** History from Waybill Statistics by two-digit Standard Transportation Commodity Code (STCC). Mexican Origins Only.
- Table 1-17 provides a Three Year (2007–2009) **Tonnage** History from Waybill Statistics by two-digit Standard Transportation Commodity Code (STCC). Mexican Origins Only.
- Figure 1-4 provides graphical views of the three-year history of the top six commodity groups and all others. Mexican Origins Only. Trending per STCC can be seen across those years.
- *Railroads are permitted to "mask" contract revenue with a calculated figure. Because these figures may not represent actual revenue, use of this revenue data in any type of comparison may lead to wrong or misleading results.



Table 1-1. Standard Transportation Commodity Code Major Industry Group Numbers

GROUP	DESCRIPTION								
01	Farm Products								
08	Forest Products								
09	Fresh Fish or Other Marine Products								
10	Metallic Ores								
11	Coal								
13	Crude Petroleum, Natural Gas or Gasoline								
14	Nonmetallic Minerals; except Fuels								
19	Ordnance or Accessories								
20	Food or Kindred Products								
21	Tobacco Products; except Insecticides—see Major Industry Group 28								
22	Textile Mill Products								
23	Apparel, or Other Finished Textile Products or Knit Apparel								
24	Lumber or Wood Products; except Furniture—see Major Industry Group 25								
25	Furniture or Fixtures								
26	Pulp, Paper or Allied Products								
27	Printed Matter								
28	Chemicals or Allied Products								
29	Petroleum or Coal Products								
30	Rubber or Miscellaneous Plastics Products								
31	Leather or Leather Products								
32	Clay, Concrete, Glass or Stone Products								
33	Primary Metal Products, including Galvanized; except Coating or other Allied Processing—see Major Industry Group 34								
34	Fabricated Metal Products; except Ordnance—see Major Industry Groups 19, 35, 36 or 37								
35	Machinery; except Electrical—see Major Industry Group 36								
36	Electrical Machinery, Equipment or Supplies								
37	Transportation Equipment								



GROUP	DESCRIPTION
38	Instruments, Photographic Goods, Optical Goods, Watches or Clocks
39	Miscellaneous Products of Manufacturing
40	Waste or Scrap Materials Not Identified by Producing Industry
41	Miscellaneous Freight Shipments
42	Containers, Carriers or Devices, Shipping, Returned Empty
43	Mail, Express or Other Contract Traffic
44	Freight Forwarder Traffic
45	Shipper Association or Similar Traffic
46	Miscellaneous Mixed Shipments
47	Small Packaged Freight Shipments
48	Hazardous Wastes
49	Hazardous Materials
50	Bulk Commodity Shipments in Boxcars



Waybills of US, Canadian & Mexican Origin

Table 1-2. 2009 Waybill Sample—US, Canada & Mexico (Carloads, Revenue, and Tonnage by STCC Code)

			20	09						
	Mandaille	Estimates for Total Population								
2-Digit STCC	Waybills Sampled	Total Carloads	Percent of Population	Total Revenue	Percent of Population	Total Tonnage	Percent of Population			
01	19,308	1,849,157	6.11%	5,488,580,581	8.89%	171,448,323	8.839			
08	55	2,200	0.01%	7,630,760	0.01%	127,160	0.01			
09	49	1,960	0.01%	3,824,200	0.01%	48,400	0.00			
10	3,044	604,468	2.00%	453,445,693	0.73%	50,547,712	2.60			
11	30,771	7,554,711	24.97%	15,065,294,257	24.42%	866,350,228	44.63			
13	24	1,224	0.00%	4,718,340	0.01%	106,432	0.01			
14	10,093	1,140,379	3.77%	1,476,525,009	2.39%	112,035,290	5.77			
19	98	4,888	0.02%	43,720,172	0.07%	266,624	0.01			
20	39,677	1,759,413	5.82%	5,219,378,698	8.46%	123,271,992	6.35			
21	2	80	0.00%	79,960	0.00%	1,280	0.00			
22	617	24,680	0.08%	28,789,440	0.05%	332,400	0.02			
23	3,869	154,760	0.51%	174,015,160	0.28%	1,906,800	0.10			
24	10,652	436,736	1.44%	1,604,823,622	2.60%	34,074,706	1.76			
25	2,044	81,760	0.27%	104,124,200	0.17%	807,800	0.04			
26	18,020	721,280	2.38%	2,431,739,484	3.94%	40,814,680	2.10			
27	570	22,800	0.08%	24,602,040	0.04%	382,280	0.02			
28	28,676	1,284,484	4.25%	4,953,044,370	8.03%	113,322,040	5.84			
29	4,870	290,088	0.96%	842,526,873	1.37%	23,518,557	1.21			
30	3,383	135,320	0.45%	161,800,920	0.26%	1,839,280	0.09			
31	74	2,960	0.01%	6,851,600	0.01%	33,880	0.00			
32	10,072	462,897	1.53%	1,559,471,459	2.53%	44,041,976	2.27			
33	10,515	466,103	1.54%	1,784,319,069	2.89%	39,460,868	2.03			
34	1,736	69,804	0.23%	113,943,036	0.18%	932,020	0.05			
35	1,029	43,881	0.15%	155,752,141	0.25%	1,049,048	0.03			
36	3,216	128,644	0.43%	206,636,348	0.33%	1,591,908	0.08			
37	36,562	1,542,889	5.10%	3,915,034,845	7.66%	31,474,482	1.62			
38	281	11,240	0.04%	12,707,120	0.02%	152,040	0.0			
39	1,388	55,520	0.18%	65,862,880	0.11%	706,400	0.04			
40	13,212	605,292	2.00%	1,238,392,504	2.01%	38,599,352	1.99			
41	3,072	139,039	0.46%	254,757,917	0.41%	1,939,603	0.10			
42	29,846	1,193,868	3.95%	593,850,672	0.96%	8,290,884	0.4.			
43	808	32,320	0.11%	29,960,000	0.05%	364,920	0.02			
44	51	2,032	0.01%	4,463,532	0.01%	33,480	0.00			
45	19	760	0.00%	1,416,320	0.00%	16,160	0.00			
46	187,809	7,512,444	24.83%	7,222,876,168	11.71%	103,921,208	5.35			
47	2,659	106,360	0.35%	172,396,560	0.28%	1,073,000	0.00			
48	432	17,416	0.06%	112,465,364	0.18%	1,261,436	0.0			
49	39,997	1,789,573	5.92%	6,164,190,220	9.99%	125,150,417	6.45			
50	7	280	0.00%	402,400	0.00%	6,960	0.00			
Totals:	518,607	30,253,710	100.00%	61,704,413,934	100.00%	1,941,302,026	100.00			



Table 1-3. Carload 3-Year History from Waybill Samples—US, Canada & Mexico (by STCC Code)

Carload Estimates for Total Population										
	2009		200	-	2007					
2-Digit STCC	Total Carloads	Percent of Population	Total Carloads	Percent of Population	Total Carloads	Percent of Population				
01	1,849,157	6.10%	1,954,706	5.61%	1,948,628	5.21%				
80	2,200	0.00%	2,072	0.01%	2,160	0.01%				
09	1,960	0.00%	1,720	0.01%	2,400	0.01%				
10	604,468	2.00%	662,922	1.90%	776,156	2.08%				
11	7,554,711	25.00%	7,704,960	22.13%	8,240,977	22.05%				
13	1,224	0.00%	1,276	0.01%	1,216	0.00%				
14	1,140,379	3.80%	1,379,295	3.96%	1,613,676	4.32%				
19	4,888	0.00%	4,420	0.01%	3,740	0.01%				
20	1,759,413	5.80%	1,742,700	5.01%	1,702,082	4.55%				
21	80	0.00%	0	0.00%	0	0.00%				
22	24,680	0.01%	18,080	0.05%	14,560	0.04%				
23	154,760	0.50%	149,952	0.43%	136,120	0.36%				
24	436,736	1.40%	593,612	1.70%	748,428	2.00%				
25	81,760	0.30%	78,840	0.23%	69,800	0.19%				
26	721,280	2.40%	906,656	2.60%	896,164	2.40%				
27	22,800	0.10%	22,360	0.06%	20,680	0.06%				
28	1,284,484	4.20%	1,442,921	4.14%	1,515,619	4.06%				
29	290,088	1.00%	365,185	1.05%	459,742	1.23%				
30	135,320	0.40%	137,180	0.39%	132,120	0.35%				
31	2,960	0.00%	4,320	0.01%	3,480	0.01%				
32	462,897	1.50%	580,258	1.67%	662,409	1.77%				
33	466,103	1.50%	796,965	2.29%	823,610	2.20%				
34	69,804	0.20%	65,072	0.19%	62,336	0.179				
35	43,881	0.10%	52,636	0.15%	48,405	0.13%				
36	128,644	0.40%	148,388	0.43%	135,324	0.369				
37	1,542,889	5.10%	2,189,888	6.29%	2,795,443	7.48%				
38	11,240	0.00%	10,480	0.03%	8,080	0.029				
39	55,520	0.02%	45,200	0.13%	33,800	0.099				
40	605,292	2.00%	779,320	2.24%	796,212	2.139				
41	139,039	0.50%	172,522	0.50%	156,285	0.429				
42	1,193,868	3.90%	1,747,196	5.02%	2,030,484	5.439				
43	32,320	0.10%	50,396	0.14%	58,760	0.169				
44	2,032	0.00%	840	0.00%	2,000	0.019				
45	760	0.00%	3,720	0.01%	6,840	0.029				
46	7,512,444	24.80%	9,060,716	26.02%	9,492,052	25.409				
47	106,360	0.40%	85,720	0.25%	86,400	0.239				
48	17,416	0.10%	21,356	0.06%	19,920	0.059				
49	1,789,573	5.90%	1,833,648	5.27%	1,858,082	4.97%				
50	280	0.00%	360	0.00%	7,320	0.029				
Totals:	30,253,710	100%	34,817,858	100%	37,371,510	100%				



Table 1-4. Revenue 3-Year History from Waybill Samples—US, Canada & Mexico (by STCC Code)

Revenue Estimates for Total Population									
	200)9	200	08	200	7			
2-Digit STCC	Total Revenue	Percent of Population	Total Revenue	Percent of Population	Total Revenue	Percent of Population			
01	5,488,580,581	8.90%	4,964,464,450	7.88%	4,902,663,988	7.39%			
08	7,630,760	0.00%	6,415,360	0.01%	11,980,000	0.01%			
09	3,824,200	0.00%	4,641,520	0.01%	4,420,800	0.01%			
10	453,445,693	0.70%	573,137,364	0.87%	605,347,849	0.85%			
11	15,065,294,257	24.00%	13,517,632,340	22.21%	13,123,448,737	20.12%			
13	4,718,340	0.00%	2,917,880	0.01%	2,309,464	0.00%			
14	1,476,525,009	2.40%	1,659,193,619	2.48%	1,606,374,619	2.47%			
19	43,720,172	0.01%	31,710,292	0.06%	21,156,356	0.05%			
20	5,219,347,698	8.50%	4,695,927,287	7.39%	4,472,518,810	6.99%			
21	79,960	0.00%	0	0.00%	1,031,360	0.00%			
22	28,789,440	0.00%	21,520,000	0.03%	20,008,440	0.03%			
23	174,015,160	0.30%	169,224,960	0.29%	191,469,640	0.25%			
24	1,604,823,622	2.60%	2,870,196,992	3.19%	3,461,120,656	4.27%			
25	104,124,200	0.20%	97,138,240	0.16%	97,299,480	0.14%			
26	2,431,739,484	3.90%	3,006,695,524	4.57%	3,084,518,684	4.48%			
27	24,602,040	0.00%	22,794,720	0.04%	26,880,680	0.03%			
28	4,953,044,370	8.00%	5,405,437,567	7.98%	4,733,130,072	8.05%			
29	842,526,873	1.40%	1,035,163,428	1.49%	1,008,558,318	1.54%			
30	161,800,920	0.30%	177,324,080	0.25%	169,692,840	0.26%			
31	6,851,600	0.00%	6,607,800	0.01%	8,079,920	0.01%			
32	1,559,471,459	2.50%	1,958,516,071	2.77%	2,069,415,793	2.91%			
33	1,784,319,069	2.90%	2,865,015,344	4.44%	2,723,707,800	4.26%			
34	113,943,036	0.20%	120,001,328	0.16%	123,034,084	0.18%			
35	155,752,141	0.30%	175,196,295	0.28%	170,677,377	0.26%			
36	206,636,348	0.30%	228,568,756	0.35%	251,610,864	0.34%			
37	3,915,034,845	6.30%	6,352,098,900	7.66%	6,299,423,189	9.45%			
38	12,707,120	0.00%	10,016,960	0.02%	11,827,480	0.01%			
39	65,862,880	0.10%	51,482,720	0.09%	59,515,040	0.08%			
40	1,238,392,504	2.00%	1,532,070,449	2.31%	1,453,780,216	2.28%			
41	254,757,917	0.40%	253,624,011	0.41%	294,223,804	0.38%			
42	593,850,672	1.00%	1,002,379,428	1.29%	1,205,632,692	1.49%			
43	29,960,000	0.00%	51,588,080	0.06%	31,762,580	0.08%			
44	4,463,532	0.00%	3,310,200	0.00%	3,218,640	0.00%			
45	1,416,320	0.00%	10,421,440	0.01%	13,868,640	0.02%			
46	7,222,876,168	11.70%	8,447,144,016	12.03%	8,439,119,644	12.57%			
47	172,396,560	0.30%	123,522,680	0.17%	150,920,880	0.18%			
48	112,465,364	0.20%	106,902,200	0.19%	97,592,620	0.16%			
49	6,164,190,220	10.00%	5,621,904,230	8.82%	5,087,203,900	8.37%			
50	402,400	0.00%	6,794,200	0.01%	849,120	0.01%			
Totals:	61,704,382,934	100%	67,188,700,731	100%	66,039,395,076	100%			

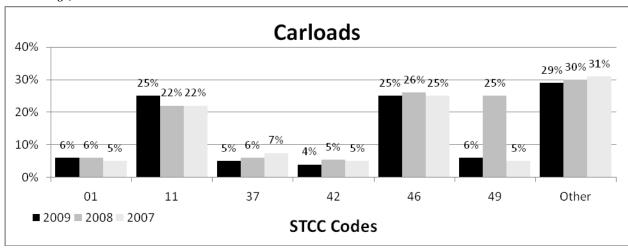


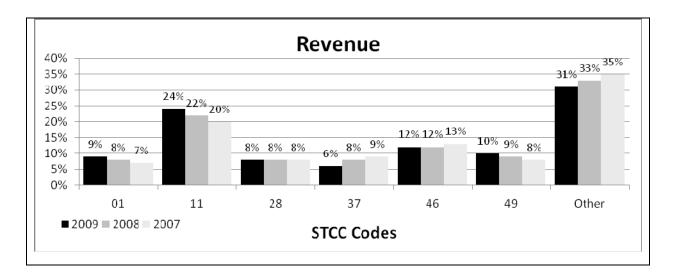
Table 1-5. Tonnage 3-Year History from Waybill Samples—US, Canada & Mexico (by STCC Code)

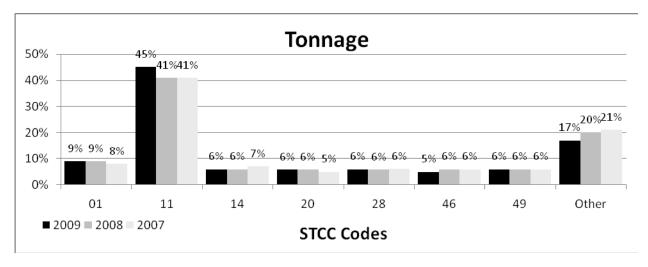
Tonnage Estimates for Total Population									
	200	9	200	08	2007				
2-Digit STCC	Total Tonnage	Percent of Population	Total Tonnage	Percent of Population	Total Tonnage	Percent of Population			
01	171,448,323	8.80%	182,850,775	8.52%	188,037,096	7.99%			
08	127,160	0.00%	101,200	0.01%	220,920	0.00%			
09	48,400	0.00%	72,640	0.00%	63,280	0.00%			
10	50,547,712	2.60%	68,338,003	2.82%	69,817,405	2.99%			
11	866,350,228	44.60%	932,699,866	40.96%	944,173,028	40.77%			
13	106,432	0.00%	97,904	0.01%	92,360	0.00%			
14	112,035,290	5.80%	160,968,593	6.38%	166,533,520	7.04%			
19	266,624	0.01%	217,028	0.01%	207,176	0.01%			
20	123,271,992	6.30%	121,500,213	5.78%	121,299,093	5.31%			
21	1,280	0.00%	0	0.00%	4,520	0.00%			
22	332,400	0.00%	232,160	0.01%	214,360	0.01%			
23	1,906,800	0.01%	1,755,920	0.09%	2,055,480	0.08%			
24	34,074,706	1.80%	61,006,220	2.22%	74,427,944	2.67%			
25	807,800	0.00%	751,720	0.04%	717,000	0.03%			
26	40,814,680	2.10%	52,667,296	2.38%	54,767,772	2.30%			
27	382,280	0.00%	364,960	0.02%	373,640	0.02%			
28	113,322,040	5.80%	134,198,506	5.98%	128,987,267	5.87%			
29	23,518,557	1.20%	39,042,373	1.37%	40,636,541	1.71%			
30	1,839,280	0.01%	1,881,080	0.09%	1,766,520	0.08%			
31	33,880	0.00%	50,200	0.00%	59,160	0.00%			
32	44,041,976	2.30%	62,491,156	2.60%	67,148,928	2.73%			
33	39,460,868	2.00%	70,118,735	3.19%	76,081,117	3.07%			
34	932,020	0.00%	997,036	0.04%	943,716	0.04%			
35	1,049,048	0.01%	1,435,909	0.07%	1,658,909	0.06%			
36	1,591,908	0.01%	1,746,412	0.09%	1,922,064	0.08%			
37	31,474,482	1.60%	59,929,471	2.17%	61,073,494	2.62%			
38	152,040	0.00%	101,680	0.01%	110,560	0.00%			
39	706,400	0.00%	478,400	0.03%	538,120	0.02%			
40	38,599,352	2.00%	53,790,048	2.41%	52,821,880	2.35%			
41	1,939,603	0.10%	2,156,307	0.11%	2,467,757	0.09%			
42	8,290,884	0.40%	13,203,888	0.55%	13,614,496	0.58%			
43	364,920	0.04%	763,920	0.03%	551,680	0.03%			
44	33,480	0.00%	37,760	0.00%	34,480	0.00%			
45	16,160	0.00%	105,440	0.00%	180,840	0.00%			
46	103,921,208	5.40%	130,080,232	5.93%	134,572,048	5.69%			
47	1,073,000	0.01%	981,920	0.04%	1,199,120	0.04%			
48	1,261,436	0.01%	1,402,320	0.07%	1,477,600	0.06%			
49	125,150,417	6.40%	128,905,502	5.99%	122,397,573	5.63%			
50	6,960	0.00%	169,080	0.00%	36,600	0.01%			
Totals:	1,941,302,026	100%	2,287,691,873	100%	2,333,285,064	100%			



Figure 1-1. Top Six Commodity Groups and All Others—for US, Canada, & Mexico (3-Year History by Carloads, Revenue, and Tonnage)









Waybills of US Origin

Table 1-6. US Origin 2009 Waybill Sample—Carloads, Revenue, and Tonnage (by STCC Code)

			20	09			
	Waybills			Estimates for To	otal Population		
2-Digit STCC	Sampled	Total Carloads	Percent of Population	Total Revenue	Percent of Population	Total Tonnage	Percent of Population
01	18,142	1,791,291	6.11%	5,252,993,415	9.06%	166,191,781	8.849
08	55	2,200	0.01%	7,630,760	0.01%	127,160	0.019
09	49	1,960	0.01%	3,824,200	0.01%	48,400	0.00
10	3,003	602,720	2.06%	446,622,153	0.77%	50,377,624	2.689
11	30,761	7,552,325	25.76%	15,054,161,377	25.97%	866,108,808	46.089
13	24	1,224	0.00%	4,718,340	0.01%	106,432	0.019
14	10,039	1,138,219	3.88%	1,465,799,209	2.53%	111,876,530	5.959
19	98	4,888	0.02%	43,720,172	0.08%	266,624	0.019
20	38,497	1,705,997	5.82%	4,960,785,378	8.56%	118,813,140	6.329
21	2	80	0.00%	79,690	0.00%	1,280	0.00
22	599	23,960	0.08%	25,194,280	0.04%	302,800	0.029
23	3,868	154,720	0.53%	173,927,480	0.30%	1,906,360	0.109
24	8,361	345,044	1.18%	990,488,976	1.71%	25,865,284	1.389
25	2,022	80,880	0.28%	102,960,080	0.18%	798,480	0.049
26	15,760	630,884	1.88%	1,891,561,328	3.26%	33,356,348	1.77
27	569	22,760	0.07%	24,571,800	0.04%	381,600	0.029
28	29,259	1,172,951	4.00%	4,405,688,919	7.60%	102,431,430	5.45
29	4,582	278,464	0.95%	784,085,317	1.35%	22,573,757	1.20
30	3,252	130,080	0.44%	151,894,040	0.26%	1,749,120	0.09
31	73	2,920	0.01%	6,777,200	0.01%	33,560	0.00
32	9,614	444,185	1.52%	1,491,406,567	2.57%	42,270,768	2.25
33	9,381	420,743	1.44%	1,525,246,309	2.63%	35,416,388	1.88
34	1,707	68,644	0.23%	106,937,916	0.18%	900,180	0.05
35	1,002	42,801	0.15%	153,017,821	0.26%	1,032,488	0.05
36	3,116	124,644	0.43%	190,555,468	0.33%	1,521,828	0.08
37	34,795	1,471,897	5.02%	3,741,629,013	6.46%	29,926,950	1.59
38	280	11,200	0.04%	12,676,920	0.02%	152,000	0.01
39	1,375	55,000	0.19%	64,990,040	0.11%	697,280	0.04
40	12,749	586,112	2.00%	1,188,317,404	2.05%	37,240,240	1.98
41	3,059	138,519	0.47%	251,261,037	0.43%	1,928,443	0.10
42	29,706	1,188,268	4.05%	590,780,392	1.02%	8,262,444	0.44
43	808	32,320	0.11%	29,960,000	0.05%	364,920	0.02
44	51	2,032	0.01%	4,463,532	0.01%	33,480	0.00
45	19	760	0.00%	1,416,320	0.00%	16,160	0.00
46	183,252	7,330,164	25.01%	7,062,794,368	12.18%	101,492,968	5.40
47	2,659	106,360	0.36%	172,396,560	0.30%	1,073,000	0.06
48	337	13,616	0.05%	95,900,684	0.17%	1,113,796	0.06
49	36,170	1,632,852	5.57%	5,481,824,199	9.46%	112,701,176	6.00
50	7	280	0.00%	402,400	0.00%	6,960	0.00
Totals:	499,102	29,313,964	100%	57,963,461,064	100%	1,879,467,987	100



Table 1-7. US Origin Carload 3-Year History from Waybill Samples (by STCC Code)

Carload Estimates for Total Population									
	200	9	200	8	200	7			
2-Digit STCC	Total Carloads	Percent of Population	Total Carloads	Percent of Population	Total Carloads	Percent of Population			
01	1,791,291	6.10%	1,882,319	6.11%	1,866,694	5.22%			
80	2,200	0.00%	2,160	0.01%	4,000	0.01%			
09	1,960	0.00%	2,400	0.01%	2,960	0.01%			
10	602,720	2.00%	772,636	2.06%	794,622	2.14%			
11	7,552,325	25.80%	8,235,585	25.76%	8,439,503	22.84%			
13	1,224	0.00%	1,216	0.00%	1,116	0.00%			
14	1,138,219	3.90%	1,609,396	3.88%	1,694,698	4.46%			
19	4,888	0.00%	3,740	0.02%	2,892	0.01%			
20	1,705,997	5.80%	1,647,878	5.82%	1,631,442	4.57%			
21	80	0.00%	0	0.00%	160	0.00%			
22	23,960	0.01%	13,520	0.08%	14,520	0.04%			
23	154,720	0.50%	135,640	0.53%	159,080	0.38%			
24	345,044	1.20%	542,856	1.18%	650,896	1.51%			
25	80,880	0.30%	67,480	0.28%	62,800	0.19%			
26	630,884	2.20%	761,280	2.15%	778,276	2.11%			
27	22,760	0.01%	20,440	0.08%	21,280	0.06%			
28	1,172,951	4.00%	1,349,841	4.00%	1,327,705	3.74%			
29	278,464	0.09%	451,086	0.95%	470,246	1.25%			
30	130,080	0.40%	125,240	0.44%	111,520	0.35%			
31	2,920	0.00%	3,480	0.01%	3,760	0.01%			
32	444,185	1.50%	632,229	1.52%	684,843	1.75%			
33	420,743	1.40%	763,730	1.44%	838,174	2.12%			
34	68,644	0.20%	60,356	0.23%	54,436	0.17%			
35	42,801	0.10%	46,405	0.15%	49,124	0.13%			
36	124,644	0.40%	131,684	0.43%	145,824	0.37%			
37	1,471,897	5.00%	2,641,037	5.02%	2,614,432	7.32%			
38	11,200	0.00%	8,040	0.04%	8,720	0.02%			
39	55,000	0.20%	33,040	0.19%	36,160	0.09%			
40	586,112	2.00%	770,160	2.00%	748,084	2.14%			
41	138,519	0.50%	155,965	0.47%	155,829	0.43%			
42	1,188,268	4.10%	2,021,484	4.05%	2,453,464	5.61%			
43	32,320,	0.10%	58,760	0.11%	37,064	0.16%			
44	2,032	0.00%	2,000	0.01%	2,040	0.01%			
45	760	0.00%	6,840	0.00%	9,280	0.02%			
46	7,330,164	25.00%	9,314,012	25.01%	9,537,508	25.83%			
47	106,360	0.40%	86,400	0.36%	110,880	0.24%			
48	13,616	0.00%	18,600	0.05%	17,008	0.05%			
49	1,632,852	5.60%	1,678,543	5.57%	1,614,595	4.65%			
50	280	0.00%	7,320	0.00%	440	0.02%			
Totals:	29,313,964	100%	36,064,798	100%	37,156,075	100%			



Table 1-8. US Origin Revenue 3-Year History from Waybill Samples (by STCC Code)

		Revenue	Estimates for Total	Population		
	200		200		2007	
2-Digit STCC	Total Revenue	Percent of Population	Total Revenue	Percent of Population	Total Revenue	Percent of Population
01	5,351,289,746	7.97%	4,727,201,461	7.60%	4,713,131,116	7.749
80	7,666,972	0.01%	6,415,360	0.01%	11,905,360	0.029
09	3,862,720	0.01%	4,641,520	0.01%	4,420,800	0.019
10	619,616,423	0.92%	562,982,336	0.90%	592,580,049	0.979
11	15,991,004,695	23.83%	13,499,326,964	21.69%	13,102,900,295	21.529
13	3,802,784	0.01%	2,917,880	0.00%	2,309,464	0.009
14	1,764,636,183	2.63%	1,641,744,619	2.64%	1,596,255,179	2.629
19	42,134,120	0.06%	31,710,292	0.05%	21,156,356	0.039
20	5,052,825,875	7.53%	4,480,313,139	7.20%	4,238,799,702	6.969
21	0	0.00%	0	0.00%	548,280	0.009
22	19,731,720	0.03%	15,900,960	0.03%	16,845,720	0.039
23	206,940,216	0.31%	168,224,120	0.27%	191,250,040	0.319
24	1,399,988,560	2.09%	1,590,852,892	2.56%	1,902,618,572	3.129
25	115,547,200	0.17%	92,658,400	0.15%	91,503,600	0.159
26	2,545,281,204	3.79%	2,300,163,644	3.70%	2,347,929,512	3.869
27	2,6454,040	0.04%	22,239,000	0.04%	26,764,200	0.049
28	4,986,736,754	7.43%	4,664,240,107	7.50%	4,104,534,185	6.74
29	1,007,485,836	1.50%	1,001,149,708	1.61%	970,646,742	1.599
30	162,787,020	0.24%	161,587,320	0.26%	153,104,240	0.259
31	10,240,280	0.02%	6,607,800	0.01%	7,947,280	0.019
32	1,892,529,190	2.82%	1,867,723,415	3.00%	1,953,395,137	3.21
33	2,807,451,672	4.18%	2,529,801,864	4.07%	2,442,491,960	4.01
34	109,962,756	0.16%	115,394,356	0.19%	103,505,404	0.17
35	184,481,726	0.27%	164,119,655	0.26%	167,505,417	0.28
36	243,836,092	0.36%	218,146,556	0.35%	244,648,384	0.40
37	5,252,826,181	7.83%	6,010,033,190	9.66%	5,941,114,129	9.76
38	13,593,920	0.02%	9,993,440	0.02%	11,398,080	0.029
39	65,984,400	0.10%	50,390,920	0.08%	58,218,840	0.10
40	1,609,389,730	2.40%	1,470,421,069	2.36%	1,385,751,136	2.289
41	293,219,194	0.44%	253,239,611	0.41%	291,540,964	0.48
42	924,133,604	1.38%	996,055,588	1.60%	1,202,179,692	1.97
43	46,592,388	0.07%	51,588,080	0.08%	31,762,580	0.05
44	715,200	0.00%	3,310,200	0.01%	3,218,640	0.019
45	5,563,480	0.01%	10,421,440	0.02%	13,868,640	0.029
46	8,472,368,636	12.62%	8,310,717,976	13.35%	8,299,760,644	13.639
47	124,440,720	0.19%	123,522,680	0.20%	150,920,880	0.259
48	117,236,908	0.17%	101,315,360	0.16%	91,028,300	0.15
49	5,634,114,227	8.39%	4,956,992,528	7.97%	4,409,769,406	7.249
50	349,880	0.00%	6,794,200	0.01%	849,120	0.009
Totals:	67,116,822,252	100%	62,230,859,650	100%	60,900,078,045	1009



Table 1-9. US Origin Tonnage 3-Year History from Waybill Samples (by STCC Code)

·			Estimates for Total			
	200	-	200		2007	
2-Digit STCC	Total Tonnage	Percent of Population	Total Tonnage	Percent of Population	Total Tonnage	Percent of Population
01	166,191,781	8.51%	173,904,806	8.51%	177,014,192	8.059
08	127,160	0.01%	109,436	0.00%	101,200	0.009
09	48,400	0.00%	48,480	0.00%	72,640	0.009
10	50,377,624	2.91%	59,459,600	2.91%	68,002,091	3.099
11	866,108,808	42.53%	869,541,346	42.53%	932,157,032	42.389
13	106,432	0.01%	109,588	0.01%	97,904	0.00
14	111,876,530	6.61%	135,118,201	6.61%	160,707,993	7.319
19	266,624	0.01%	196,584	0.01%	217,028	0.019
20	118,813,140	5.78%	118,133,116	5.78%	117,403,197	5.34
21	1,280	0.00%	0	0.00%	0	0.00
22	302,800	0.01%	210,080	0.01%	186,520	0.01
23	1,906,360	0.09%	1,931,400	0.09%	1,748,280	0.089
24	25,865,284	1.74%	35,657,996	1.74%	42,790,112	1.95
25	798,480	0.04%	790,240	0.04%	727,400	0.03
26	33,356,348	2.00%	40,938,324	2.00%	42,200,208	1.92
27	381,600	0.02%	379,640	0.02%	362,640	0.02
28	102,431,430	5.48%	112,134,441	5.48%	117,662,312	5.35
29	22,573,757	1.37%	27,975,199	1.37%	38,305,993	1.74
30	1,749,120	0.09%	1,815,460	0.09%	1,748,440	0.08
31	33,560	0.00%	54,720	0.00%	50,200	0.00
32	42,270,768	2.57%	52,503,746	2.57%	59,787,480	2.72
33	35,416,388	3.03%	62,029,232	3.03%	64,844,375	2.95
34	900,180	0.05%	925,288	0.05%	955,896	0.04
35	1,032,488	0.07%	1,330,771	0.07%	1,391,629	0.06
36	1,521,828	0.09%	1,768,048	0.09%	1,697,692	0.08
37	29,926,950	2.14%	43,691,038	2.14%	56,499,143	2.57
38	152,000	0.01%	128,840	0.01%	100,480	0.00
39	697,280	0.03%	575,680	0.03%	470,800	0.02
40	37,240,240	2.42%	49,521,053	2.42%	51,923,400	2.36
41	1,928,443	0.11%	2,303,118	0.11%	2,152,467	0.10
42	8,262,444	0.56%	11,505,752	0.56%	13,147,528	0.60
43	364,920	0.03%	624,560	0.03%	763,920	0.03
44	33,480	0.00%	13,480	0.00%	37,760	0.00
45	16,160	0.00%	68,160	0.00%	105,440	0.01
46	101,492,968	6.00%	122,614,100	6.00%	127,408,072	5.79
47	1,073,000	0.04%	909,280	0.04%	981,920	0.04
48	1,113,796	0.07%	1,344,820	0.07%	1,359,440	0.06
49	112,701,176	5.58%	114,149,915	5.58%	114,411,297	5.20
50	6,960	0.00%	7,600	0.00%	169,080	0.019
Totals:	1,879,467,987	100%	2,044,523,138	100%	2,199,594,121	1009



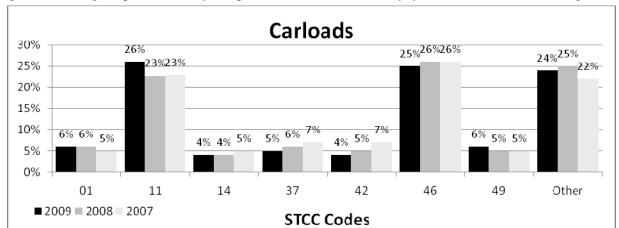
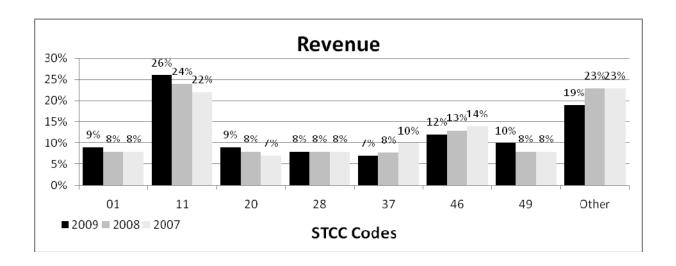
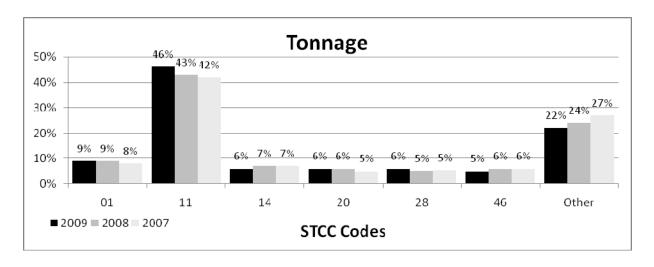


Figure 1-2. US Origin Top Six Commodity Groups and All Others (3-Year History by Carloads, Revenue, and Tonnage)







Waybills of Canadian Origin

Table 1-10. Canadian Origin 2009 Waybill Sample (Carloads, Revenue, and Tonnage by STCC Code)

			20					
	Waybills Estimates for Total Population							
2-Digit STCC	Sampled	Total Carloads	Percent of Population	Total Revenue	Percent of Population	Total Tonnage	Percent of Population	
01	1,162	57,706	6.28%	233,983,446	6.41%	5,244,222	8.60%	
08	0	0	0.00%	0	0.00%	0	0.00%	
09	0	0	0.00%	0	0.00%	0	0.00%	
10	41	1,748	0.19%	6,823,540	0.19%	170,088	0.289	
11	10	2,386	0.26%	11,132,880	0.30%	241,420	0.409	
14	43	1,720	0.19%	8,478,960	0.23%	120,760	0.209	
20	1,142	51,896	5.65%	251,271,520	6.88%	4,367,012	7.169	
21	0	0	0.00%	0	0.00%	0	0.00%	
22	18	720	0.08%	3,595160	0.10%	29,600	0.05%	
23	1	40	0.00%	87,680	0.00%	440	0.00%	
24	2,291	91,692	9.97%	614,334,646	16.82%	8,209,422	13.46%	
25	20	800	0.09%	1,106,920	0.03%	8,960	0.01%	
26	2,257	90,276	9.82%	539,600,356	14.77%	7,450,532	12.219	
27	1	40	0.00%	30,240	0.00%	680	0.009	
28	2,353	108,973	11.85%	532,290,811	14.57%	10,707,650	17.55%	
29	266	10,744	1.17%	55,664,676	1.52%	878,720	1.449	
30	124	4,960	0.54%	9,161,080	0.25%	86,400	0.149	
31	1	40	0.00%	74,400	0.00%	320	0.009	
32	422	17,272	1.88%	61,584,412	1.69%	1,691,928	39	
33	1,111	44,440	4.83%	254,093,560	6.96%	3,976,480	6.52%	
34	26	1,040	0.11%	6,824,360	0.19%	30,520	0.059	
35	15	600	0.07%	1,711,320	0.05%	11,080	0.029	
36	8	320	0.03%	436,120	0.01%	4,160	0.019	
37	1,621	65,152	7.09%	149,603,432	4.10%	1,420,132	2.339	
38	1	40	0.00%	30,200	0.00%	40	0.009	
39	13	520	0.06%	872,840	0.02%	9,120	0.019	
40	457	18,940	2.06%	49,326,500	1.35%	1,349,272	2.219	
41	12	480	0.05%	3,372,080	0.09%	10,360	0.029	
42	127	5,080	0.55%	2,830,720	0.08%	26,360	0.049	
44	0	0	0.00%	0	0.00%	0	0.009	
45	0	0	0.00%	0	0.00%	0	0.009	
46	4,546	181,840	19.78%	159,364,080	4.36%	2,419,200	3.979	
47	0	0	0.00%	0	0.00%	0	0.009	
48	95	3,800	0.41%	16,564,680	0.45%	147,640	0.249	
49	3,809	156,001	16.97%	678,488,541	18.57%	12,387,961	20.319	
50	0	0	0.00%	0	0.00%	0	0.009	
Totals:	21,993	919,266	100%	3,652,739,160	100%	61,000,479	100%	



Table 1-11. Canadian Origin Carload 3-Year History from Waybill Samples (by STCC Code)

	Carload Estimates for Total Population							
	200	9	200	8	2007			
2-Digit STCC	Total Carloads	Percent of Population	Total Carloads	Percent of Population	Total Carloads	Percent of Population		
01	57,706	6.27%	81,949	6.88%	65,869	5.149		
08	0	0.00%	0	0.00%	0	0.009		
09	0	0.00%	0	0.00%	0	0.009		
10	1,748	0.19%	3,376	0.28%	3,520	0.279		
11	2,386	0.25%	2,190	0.18%	5,392	0.429		
14	1,720	0.18%	3,960	0.33%	4,000	0.319		
20	51,896	5.64%	57,924	4.87%	53,364	4.169		
21	0	0.00%	0	0.00%	0	0.009		
22	720	0.07%	680	0.06%	1,040	0.089		
23	40	0.00%	40	0.00%	480	0.049		
24	91,692	9.97%	128,572	10.80%	205,572	16.049		
25	800	0.08%	960	0.08%	2,160	0.179		
26	90,276	10.14%	120,764	10.14%	134,724	10.519		
27	40	0.03%	360	0.03%	240	0.029		
28	108,973	11.85%	145,771	12.24%	162,738	12.70		
29	10,744	1.16%	13,636	1.15%	8,576	0.67		
30	4,960	0.53%	5,040	0.42%	5,760	0.45		
31	40	0.00%	80	0.01%	0	0.00		
32	17,272	1.87%	27,456	2.31%	27,820	2.17		
33	44,440	4.83%	62,360	5.24%	58,400	4.56		
34	1,040	0.11%	1,360	0.11%	1,740	0.14		
35	600	0.16%	1,920	0.16%	960	0.07		
36	320	0.06%	720	0.06%	1,280	0.10		
37	65,152	7.08%	102,498	8.61%	145,926	11.38		
38	40	0.00%	200	0.02%	40	0.00		
39	520	0.05%	600	0.05%	680	0.05		
40	18,940	2.06%	23,164	1.95%	25,972	2.03		
41	480	0.05%	440	0.04%	320	0.02		
42	5,080	0.55%	8,720	0.73%	8,720	0.68		
44	0	0.00%	0	0.00%	0	0.00		
45	0	0.00%	0	0.00%	0	0.00		
46	181,840	19.78%	227,880	19.14%	177,200	13.829		
47	0	0.00%	0	0.00%	0	0.00		
48	3,800	0.41%	3,680	0.31%	1,320	0.10		
49	156,001	16.97%	164,239	13.80%	177,939	13.889		
50	0	0.00%	0	0.00%	0	0.009		
Totals:	919,266	100%	1,190,539	100%	1,281,752	1009		



Table 1-12. Canadian Origin Revenue 3-Year History from Waybill Samples (by STCC Code)

	Revenue Estimates for Total Population							
	200	9	200	8	2007			
2-Digit STCC	Total Revenue	Percent of Population	Total Revenue	Percent of Population	Total Revenue	Percent of Population		
01	233,983,446	6.40%	325,671,458	6.75%	234,837,429	4.84		
08	0	0.00%	0	0.00%	0	0.00		
09	0	0.00%	0	0.00%	0	0.00		
10	6,823,540	0.18%	10,894,400	0.23%	10,155,028	0.21		
11	11,132,880	0.30%	12,712,320	0.26%	18,305,376	0.38		
14	8,478,960	0.23%	21,641,840	0.45%	15,779,520	0.33		
20	251,271,520	6.87%	254,891,348	5.28%	211,498,308	4.36		
21	0	0.00%	0	0.00%	0	0.00		
22	3,595,160	0.09%	4,023,280	0.08%	5,619,040	0.12		
23	87,680	0.00%	109,760	0.00%	1,000,840	0.0		
24	614,334,646	16.81%	896,336,852	18.56%	1,279,344,100	26.3		
25	1,106,920	0.03%	2,284,880	0.05%	4,172,480	0.0		
26	539,600,356	14.77%	746,081,992	15.45%	706,083,480	14.5		
27	30,240	0.00%	336,560	0.01%	555,720	0.0		
28	532,290,811	14.57%	735,483,620	15.23%	721,796,180	14.8		
29	55,664,676	1.52%	67,424,116	1.40%	33,415,840	0.6		
30	9,161,080	0.25%	12,340,680	0.26%	12,610,640	0.2		
31	74,400	0.00%	54,040	0.00%	0	0.0		
32	61,584,412	1.68%	94,101,832	1.95%	81,768,216	1.6		
33	254,093,560	6.95%	384,674,920	7.97%	326,074,680	6.7		
34	6,824,360	0.18%	3,111,360	0.06%	3,703,852	0.0		
35	1,711,320	0.04%	5,932,960	0.12%	9,811,160	0.2		
36	436,120	0.01%	7,035,640	0.15%	4,827,360	0.1		
37	149,603,432	4.09%	249,309,818	5.16%	305,343,350	6.2		
38	30,200	0.00%	363,800	0.01%	23,520	0.0		
39	872,840	0.02%	978,200	0.02%	1,049,760	0.0		
40	49,326,500	1.35%	57,216,464	1.19%	60,849,500	1.2		
41	3,372,080	0.09%	527,040	0.01%	384,400	0.0		
42	2,830,720	0.07%	7,152,360	0.15%	6,150,640	0.1		
44	0	0.00%	0	0.00%	0	0.0		
45	0	0.00%	0	0.00%	0	0.0		
46	159,364,080	4.36%	199,673,920	4.14%	134,846,000	2.7		
47	0	0.00%	0	0.00%	0	0.0		
48	16,564,680	0.45%	19,644,840	0.41%	5,586,840	0.1		
49	678,488,541	18.57%	708,319,347	14.67%	656,839,142	13.5		
50	0	0.00%	0	0.00%	0	0.0		
Totals:	3,652,739,160	100%	4,828,329,647	100%	4,852,432,401	10		

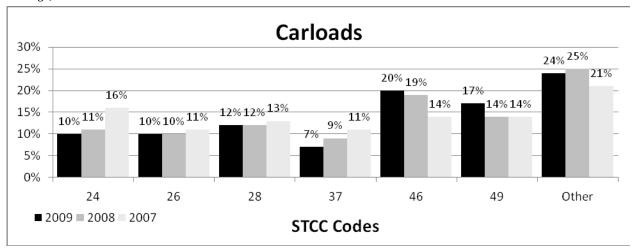


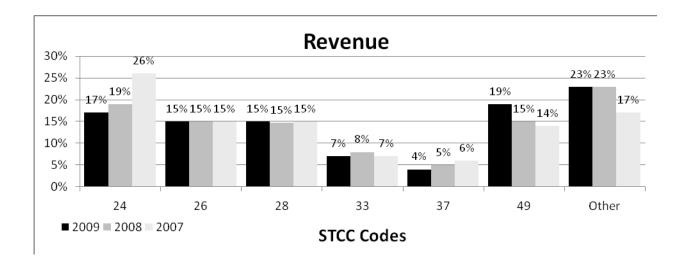
Table 1-13. Canadian Origin Tonnage 3-Year History from Waybill Samples (by STCC Code)

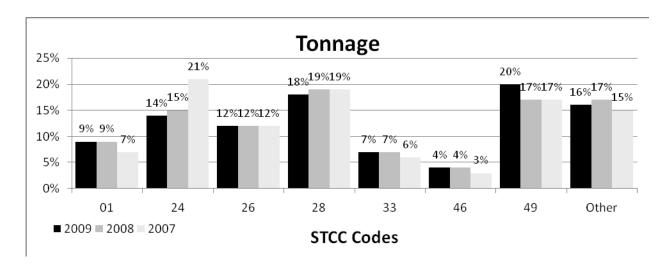
Tonnage Estimates for Total Population							
	200	9	200	8	2007		
2-Digit STCC	Total Tonnage	Percent of Population	Total Tonnage	Percent of Population	Total Tonnage	Percent of Population	
01	5,244,222	8.59%	7,116,545	9.11%	5,809,823	6.699	
08	0	0.00%	0	0.00%	0	0.00	
09	0	0.00%	0	0.00%	0	0.00	
10	170,088	0.27%	337,728	0.43%	335,912	0.39	
11	241,420	0.39%	224,962	0.29%	542,834	0.62	
14	120,760	0.19%	305,240	0.39%	241,800	0.28	
20	4,367,012	7.15%	4,554,604	5.83%	4,058,696	4.67	
21	0	0.00%	0	0.00%	0	0.00	
22	29,600	0.04%	25,000	0.03%	45,640	0.05	
23	440	0.00%	640	0.00%	7,640	0.00	
24	8,209,422	19.92%	11,449,604	14.66%	18,216,108	20.96	
25	8,960	0.01%	12,040	0.02%	23,480	0.03	
26	7,450,532	13.45%	9,595,392	12.29%	10,462,768	12.04	
27	680	0.00%	5,160	0.00%	2,320	0.00	
28	10,707,650	17.55%	14,581,335	18.67%	16,330,554	18.79	
29	878,720	1.44%	1,168,600	1.50%	729,420	0.84	
30	86,400	0.14%	97,720	0.13%	118,080	0.14	
31	320	0.00%	920	0.00%	0	0.00	
32	1,691,928	2.77%	2,642,496	3.38%	2,561,516	2.9:	
33	3,976,480	6.51%	5,493,160	7.03%	5,154,240	5.9	
34	30,520	0.05%	26,400	0.03%	37,340	0.0	
35	11,080	0.01%	35,840	0.05%	34,640	0.0	
36	4,160	0.00%	21,480	0.03%	22,640	0.0	
37	1,420,132	2.32%	2,213,518	2.83%	3,165,208	3.6	
38	40	0.00%	4,080	0.01%	1,200	0.0	
39	9,120	0.01%	9,960	0.01%	7,040	0.0	
40	1,349,272	2.21%	1,675,716	2.15%	1,859,768	2.1	
41	10,360	0.01%	7,360	0.00%	3,840	0.0	
42	26,360	0.04%	68,960	0.09%	55,240	0.0	
44	0	0.00%	0	0.00%	0	0.0	
45	0	0.00%	0	0.00%	0	0.0	
46	2,419,200	3.96%	3,206,160	4.11%	2,658,040	3.0	
47	0	0.00%	0	0.00%	0	0.0	
48	147,640	0.24%	158,960	0.20%	42,880	0.0	
49	12,387,961	20.30%	13,051,815	16.71%	14,366,845	16.53	
50	0	0.00%	0	0.00%	0	0.00	
Totals:	61,000,479	100%	78,091,395	100%	86,895,512	100	



Figure 1-3. Canadian Origin Top Six Commodity Groups and All Others (3-Year History by Carloads, Revenue, and Tonnage)









Waybills of Mexican Origin

Table 1-14. Mexican Origin 2009 Waybill Sample (Carloads, Revenue, and Tonnage by STCC Code)

	2009									
	Waybills		Estimates for Total Population							
2-Digit STCC	Sampled	Total Carloads	Percent of Population	Total Revenue	Percent of Population	Total Tonnage	Percent of Population			
01	4	160	0.78%	1,603,720	1.82%	12,320	1.48%			
10	0	0	0.00%	0	0.00%	0	0.00%			
14	11	440	2.15%	2,246,840	2.55%	38,000	4.56%			
20	38	1,520	7.42%	7,290,800	8.27%	91,840	11.02%			
22	0	0	0.00%	0	0.00%	0	0.00%			
23	0	0	0.00%	0	0.00%	0	0.00%			
24	0	0	0.00%	0	0.00%	0	0.00%			
25	2	80	0.39%	57,200	0.06%	360	0.04%			
26	3	120	0.59%	577,800	0.66%	7,800	0.94%			
27	0	0	0.00%	0	0.00%	0	0.00%			
28	64	2,560	12.50%	15,064,640	17.08%	182,960	21.95%			
29	22	880	4.30%	2,776,880	3.15%	66,080	7.93%			
30	7	280	1.37%	745,800	0.85%	3,760	0.45%			
32	36	1,440	7.03%	6,480,480	7.35%	79,280	9.51%			
33	23	920	4.49%	4,979,200	5.65%	68,000	8.16%			
34	3	120	0.59%	180,760	0.20%	1,320	0.16%			
35	12	480	2.34%	1,023,000	1.16%	5,480	0.66%			
36	92	3,680	17.97%	15,644,760	17.74%	65,920	7.91%			
37	146	5,840	28.52%	23,802,400	26.99%	127,400	15.28%			
39	0	0	0.00%	0	0.00%	0	0.00%			
40	6	240	1.17%	748,600	0.85%	9,840	1.18%			
41	1	40	0.20%	124,800	0.14%	800	0.10%			
42	13	520	2.54%	239,560	0.27%	2,080	0.25%			
43	0	0	0.00%	0	0.00%	0	0.00%			
46	11	440	2.15%	717,720	0.81%	9,040	1.08%			
49	18	720	3.52%	3,877,480	4.40%	61,280	7.35%			
Totals:	512	20,480	100%	88,182,440	100%	833,560	100%			



Table 1-15. Mexican Origin Carload 3-Year History from Waybill Samples (by STCC Code)

	Carload Estimates for Total Population							
	20	09	200	08	2007			
2-Digit STCC	Total Carloads	Percent of Population	Total Carloads	Percent of Population	Total Carloads	Percent of Population		
01	160	1.09%	240	1.76%	440	0.14%		
10	0	0.00%	0	0.00%	0	0.00%		
14	440	2.18%	480	1.12%	280	0.28%		
20	1,520	10.54%	2,320	3.37%	840	8.05%		
22	0	0.36%	80	0.00%	0	0.55%		
23	0	0.00%	0	0.00%	0	0.00%		
24	0	0.00%	0	0.00%	0	0.00%		
25	80	0.36%	80	0.64%	160	1.66%		
26	120	0.36%	80	0.64%	160	0.41%		
27	0	0.00%	0	0.00%	0	0.14%		
28	2,560	14.92%	3,284	12.18%	3,040	14.24%		
29	880	0.36%	80	0.32%	80	0.00%		
30	280	5.09%	1,120	4.49%	1,120	2.77%		
32	1,440	12.36%	2,720	9.46%	2,360	4.98%		
33	920	8.18%	1,800	5.93%	1,480	8.02%		
34	120	0.18%	40	0.96%	240	0.69%		
35	480	3.27%	720	4.17%	1,040	2.63%		
36	3,680	4.73%	1,040	9.46%	2,360	4.84%		
37	5,840	23.81%	5,240	33.97%	8,480	34.15%		
39	0	0.73%	160	0.32%	80	0.00%		
40	240	0.91%	200	0.32%	80	1.52%		
41	40	0.00%	0	0.00%	0	4.01%		
42	520	0.73%	160	1.12%	280	1.94%		
43	0	0.00%	0	0.00%	0	0.00%		
46	440	4.18%	920	3.37%	840	2.63%		
49	720	5.64%	1,240	6.41%	1,600	6.36%		
Totals:	20,480	100%	22,004	100%	24,960	100%		



Table 1-16. Mexican Origin Revenue 3-Year History from Waybill Samples (by STCC Code)

	Revenue Estimates for Total Population							
	2009		200	8	2007			
2-Digit STCC	Total Revenue	Percent of Population	Total Revenue	Percent of Population	Total Revenue	Percent of Population		
01	1,603,720	1.81%	1,602,560	2.30%	2,425,560	0.16		
10	0	0.00%	0	0.00%	0	0.00		
14	2,246,840	2.54%	2,765,120	1.58%	1,669,480	0.10		
20	7,290,800	8.26%	19,731,480	3.90%	4,115,840	10.05		
22	0	0.00%	226,600	0.00%	0	0.24		
23	0	0.00%	0	0.00%	0	0.00		
24	0	0.00%	0	0.00%	0	0.00		
25	57,200	0.06%	114,360	0.29%	307,360	0.67		
26	577,800	0.65%	392,800	0.43%	448,400	0.35		
27	0	0.00%	0	0.00%	0	0.03		
28	15,064,640	17.08%	25,821,188	18.41%	19,401,280	19.3		
29	2,776,880	3.14%	300,200	0.57%	597,880	1.6		
30	745,800	0.84%	3,055,760	2.97%	3,126,120	0.0		
32	6,480,480	7.34%	12,990,680	8.56%	9,024,440	4.0		
33	4,979,200	5.64%	10,513,440	8.67%	9,138,800	9.6		
34	180,760	0.20%	188,240	0.86%	903,120	0.4		
35	1,023,000	8.37%	10,458,360	1.20%	1,265,480	0.5		
36	15,644,760	1.16%	2,216,200	5.31%	5,594,840	2.9		
37	23,802,400	26.99%	21,032,160	34.84%	36,722,360	36.9		
39	0	0.00%	94,680	0.04%	42,040	0.0		
40	748,600	0.84%	945,280	0.76%	799,880	1.3		
41	124,800	0.14%	0	0.00%	0	1.6		
42	239,560	0.27%	274,080	0.16%	173,200	0.5		
43	0	0.00%	0	0.00%	0	0.0		
46	717,720	0.81%	1,582,680	1.50%	1,580,040	1.3		
49	3,877,480	4.39%	10,652,600	7.66%	8,072,560	7.9		
Totals:	88,182,440	100%	124,958,468	100%	105,408,680	10		

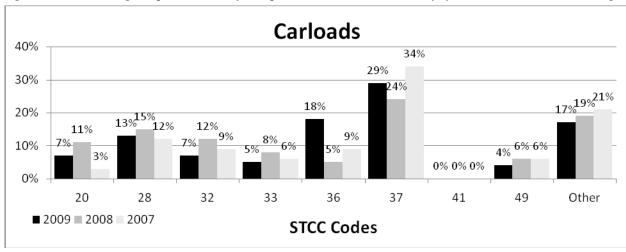


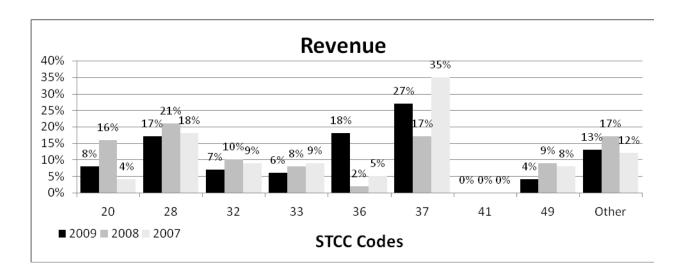
Table 1-17. Mexican Origin Tonnage 3-Year History from Waybill Samples (by STCC Code)

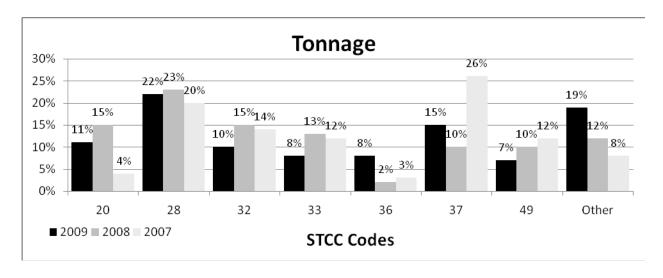
	Tonnage Estimates for Total Population							
	200	9	200	8	2007			
2-Digit STCC	Total Tonnage	Percent of Population	Total Tonnage	Percent of Population	Total Tonnage	Percent of Population		
01	12,320	2.59%	13,560	1.31%	26,760	2.59		
10	0	0.00%	0	0.00%	0	0.00		
14	38,000	1.82%	35,600	3.45%	18,800	1.82		
20	91,840	15.17%	156,520	15.17%	38,320	3.71		
22	0	0.00%	1,160	0.11%	0	0.00		
23	0	0.00%	0	0.00%	0	0.00		
24	0	0.00%	0	0.00%	0	0.00		
25	360	0.11%	1,120	0.11%	840	0.08		
26	7,800	0.28%	2,840	0.28%	4,320	0.42		
27	0	0.00%	0	0.00%	0	0.0		
28	182,960	23.15%	239,908	23.15%	205,640	19.9		
29	66,080	0.36%	3,760	0.36%	6,960	0.6		
30	3,760	1.55%	16,040	1.55%	14,560	1.4		
32	79,280	14.75%	152,240	14.75%	142,160	13.7		
33	68,000	12.53%	129,280	12.53%	120,120	11.6		
34	1,320	0.04%	400	0.04%	3,800	0.3		
35	5,480	2.63%	27,120	2.63%	9,640	0.9		
36	65,920	1.59%	16,400	1.59%	26,080	2.5		
37	127,400	10.32%	106,560	10.32%	265,120	25.6		
39	0	0.11%	1,120	0.11%	560	0.0		
40	9,840	0.50%	5,160	0.50%	6,800	0.6		
41	800	0.00%	0	0.00%	0	0.0		
42	2,080	0.19%	1,920	0.19%	1,120	0.1		
43	0	0.00%	0	0.00%	0	0.0		
46	9,040	1.61%	16,600	1.61%	14,120	1.3		
49	61,280	10.25%	105,800	10.25%	127,360	12.3		
Totals:	833,560	100%	1,033,108	100%	1,033,080	10		



Figure 1-4. Mexican Origin Top Six Commodity Groups and All Others (3-Year History by Carloads, Revenue, and Tonnage)









SECTION 2 ERROR ANALYSIS AND CORRECTIVE ACTION

During final editing stage, all data fields of the waybill are evaluated. In the case of missing or illogical data one of 71 error flags may be placed at the end of the waybill record to alert the data user to data exceptions. In addition, any data fields with a value beyond the normal range seen in the industry (e.g., cars loaded with excessively heavy weights or waybills with excessively high revenues per car), or those depicting out-of-the-ordinary movements (e.g., the movements of COFC containers in gondolas), will also be flagged. These error flags are used to mainly identify missing data and to alert the person costing the waybill to abnormalities not usually taken into account by default values in Rail Form A or UCRS costing.

Table 2-2 lists Proxy Equipment Types for the 2008 Carload Waybill Sample

Listed below are the types of errors found in the 2008 data. In each case, these "errors" are concerned with equipment registration in the Universal Machine Equipment Register (UMLER) file.

Error Code(s)	Explanation and Corrective Action to be Taken.
08 / 13	These errors are due to the fact that not all intermodal equipment (error code 13) and not all rail cars (error code 08) are listed in UMLER.
	In order to provide more complete data, Railinc has flagged privately owned intermodal units since 1994 thus accounting for the large increase in intermodal error. While there has been an increase in reporting of private intermodal units, many of these units are still not reported in UMLER.
	As the gross ton-mile is a dominant factor in rail costing, the type (and weight) of the car should be known. These equipment identification "errors" accounted for 100.0% of all primary waybill errors.
	Using the loading patterns exhibited in the 2005 data, the Surface Transportation Board has allowed Railinc/ALK processing team to use proxy container or trailer types when the reported car type is unknown or not listed in UMLER.



Table 2-1. Umler Error Codes and Messages

Code	Message
01	WAYBILL ID IS INVALID
	The waybill ID must be '1' if MRI, and 'blank' if Hardcopy. During each edit, the AAR/Railinc will calculate the proper waybill ID, based on the sampled waybill's stratum number. If the stratum number is 1, 2, 3, 4 or 5, the waybill is MRI and the ID should be '1'. If the stratum number is 6, 7 or 8, the waybill is hardcopy and the ID should be 'blank'. (See item 28)
	Note: The Waybill ID, wherever referenced, applies only to the record format of the 'raw' sampled waybill, and not to that of the final master file waybill.
02	INVALID WAYBILL NUMBER
	The waybill number must be numeric.
03	INVALID WAYBILL DATE
	The waybill date must fall before December 31, 1999. The waybill was not processed for the current waybill year if the date was out of bounds.
04	INVALID ACCOUNTING PERIOD
	The accounting period date must be numeric. The month must be greater than '0' and less than '17'.
	Note: Accounting period months 13, 14, 15 and 16 are valid if the road submits quarterly (13 = First Quarter, 14 = Second Quarter, etc.).
05	INVALID CARLOAD FIELD
	The carload field must be numeric and greater than zero.
06	INVALID CAR INITIAL
	The car initial cannot be blank or numeric.
07	INVALID CAR NUMBER
	The car number must be numeric.
08	UMLER RECORD NOT FOUND
	The car initial and number combination was not found in the UMLER Master File.
09	INVALID TOFC/COFC SERVICE CODE
	The TOFC/COFC Service Code (STB Alternate Code) specified is not a valid code.



Code	Message
10	INVALID TOFC/COFC LOAD COUNT
	If a TOFC/COFC move is indicated, the number of TOFC/COFC units (load count) must be numeric, and either (1) less than the sum of waybill carloads multiplied by three, or (2) identified as a valid stack train movement.
11	INVALID TOFC/COFC CAR INITIAL
	If a TOFC/COFC move is indicated, the TOFC/COFC car initial cannot be blank or numeric.
12	INVALID TOFC/COFC CAR NUMBER
	If a TOFC/COFC move is indicated, the TOFC/COFC car number must be numeric.
13	NO TC UMLER RECORD FOUND
	The TOFC/COFC car initial and number combination could not be found in the UMLER Master File.
14	UMLER CAR TYPE NOT P, Q OR S
	The car initial and number combination is not assigned to an intermodal TOFC/COFC flat car. If the car carrying TOFC/COFC is not a flat car of any type, flag 55 is placed in the error field.
15	INVALID STCC NUMBER
	The STCC number could not be found in the Master File.
16	BILLED WEIGHT STCC
	The billed weight ton equivalent, divided by the number of waybill carloads, cannot be less than or greater than the range specified in the table look-up (by two-digit STCC). The range represents positive values plus and minus 4 standard deviations from the mean.
17	INVALID ACTUAL WEIGHT
	If the actual weight field is not blank, it must be numeric.
18	INVALID FREIGHT REVENUE
	The freight revenue must be numeric. If the freight revenue amount is zero, the transit code must be either '1' or '9'. The freight revenue amount, divided by the number of waybill carloads, cannot be less than 1 or greater than the table look-up value (by two-digit STCC). The range represents positive values plus and minus 4 standard deviations from the mean.



Message
INVALID TRANSIT CHARGE
If the transit charge field is not blank, it must be numeric.
INVALID MISC CHARGE
If the miscellaneous charge field is not blank, it must be numeric.
INVALID TRANSIT CODE
The transit code must be either '0', '1' or '9'.
INVALID INTERMODAL CODE
The intermodal code must be either '1', '2' or '9'.
INVALID TYPE-MOVE CODE
The type-move code must be either '0', '1', '2', '3' or '9'.
INVALID TYPE-MOVE-BY-WATER
The type-move-by-water code must be either '0', '1', '2', '3', '4' or '5'.
INVALID TRUCK-FOR-RAIL CODE
The truck-for-rail code must be either '0', '1' or '9'.
INVALID REBILL CODE (MRI and Manual)
The rebill code must be either '0', '1', '2' or '3'.



Code Message

28 INVALID STRATUM ID

If the waybill was submitted by MRI means (i.e., the waybill ID is 1), the Stratum ID will be calculated based on the number of carloads on the waybill. If the MRI waybill has:

- 1-2 carloads, the stratum ID is 1.
- 3-15 carloads, the stratum ID is 2.
- 16-60 carloads, the stratum ID is 3.
- 61-100 carloads, the stratum ID is 4.
- 101-9999 carloads, the stratum ID is 5.

If the Hardcopy waybill (i.e. the waybill ID is blank) has:

- 1-5 carloads, the stratum ID is 6.
- 6-25 carloads, the stratum ID is 7.
- 26-9999 carloads, the stratum ID is 8.

These calculations are made each time the sample is edited. Please note that the 'Waybill ID' is only applicable to the record format for the 'raw' sampled waybill.

29 INVALID SUBSAMPLE ID (MRI only)

The subsample ID must be either '1', '2', '3' or '4'. At this stage in processing this field is blank for Hardcopy waybills. During final processing, ALK will calculate subsample codes for Hardcopy waybills.

31 INVALID REPORTING 260 NUMBER

The reporting 260 number was not found in the Railroad Register file.

32 ORIGIN FSAC NOT VALID

The Origin FSAC and 260 number combination could not be found in the CSM file.

33 INVALID ORIGIN 260 NUMBER

The Rule 260 number for the origin railroad could not be found in the Railroad Register file.

34 1ST RULE 260 ABBREV IS INVALID

The Rule 260 junction abbreviation could not be found in the Reload Location file.

35 1ST 260 NUMBER IS INVALID

The Rule 260 number for the 1st bridge railroad could not be found in the Railroad Register file.



Code	Message
36	2ND RULE 260 ABBREV IS INVALID
	The Rule 260 junction abbreviation could not be found in the Reload Location file.
37	2ND 260 NUMBER IS INVALID
	The Rule 260 number for the 2nd bridge railroad could not be found in the Railroad Register file.
38	3RD RULE 260 ABBREV IS INVALID
	The Rule 260 junction abbreviation could not be found in the Reload Location file.
39	3RD 260 NUMBER IS INVALID
	The Rule 260 number for the 3rd bridge railroad could not be found in the Railroad Register file.
40	4TH RULE 260 ABBREV IS INVALID
	The Rule 260 junction abbreviation could not be found in the Reload Location file.
41	4TH 260 NUMBER IS INVALID
	The Rule 260 number for the 4th bridge railroad could not be found in the Railroad Register file.
42	5TH RULE 260 ABBREV IS INVALID
	The Rule 260 junction abbreviation could not be found in the Reload Location file.
43	5TH 260 NUMBER IS INVALID
	The Rule 260 number for the 5th bridge railroad could not be found in the Railroad Register file.
44	6TH RULE 260 ABBREV IS INVALID
	The Rule 260 junction abbreviation could not be found in the Reload Location file.
45	6TH 260 NUMBER IS INVALID
	The Rule 260 number for the 6th bridge railroad could not be found in the Railroad Register file.
46	7TH RULE 260 ABBREV IS INVALID
	The Rule 260 junction abbreviation could not be found in the Reload Location file.



Code	Message
47	7TH 260 NUMBER IS INVALID
	The Rule 260 number for the 7th bridge railroad could not be found in the Railroad Register file.
48	8TH RULE 260 ABBREV IS INVALID
	The Rule 260 junction abbreviation could not be found in the Reload Location file.
49	8TH 260 NUMBER IS INVALID
	The Rule 260 number for the 8th bridge railroad could not be found in the Railroad Register file.
50	9TH RULE 260 ABBREV IS INVALID
	The Rule 260 junction abbreviation could not be found in the Reload Location file.
51	INVALID TERMINATION 260 NUMBER
	The Rule 260 number for the termination railroad could not be found in the Railroad Register file.
52	TERM FSAC NOT VALID
	The termination FSAC and Rule 260 railroad number combination could not be found in the CSM file.
53	INVALID INTER-INTRA STATE CODE
	If the origin state, destination state, and all states in the routing information are the same, the code must be '2'. If the states are different, the code must be '1'. This is calculated each time the waybill sample is edited.
54	REVENUE AMOUNT IS ZERO
	If the revenue amount is zero, the transit code must be '1' or '9'.
55	TC UMLER REC IS NOT A FLAT CAR
	The car carrying the TOFC/COFC unit is not a flat car of any type (i.e., Q, P, S or F). (Refer to error flag 14)
56	REVENUE PER TONMILE
	The revenue per ton mile is not in the range established for the 2-digit STCC.



Code	Message
57	BILLED WEIGHT CAPACITY
	Billed weight is greater than load limit.
58	TRANSBORDER
	Transborder code must be '0', '1', or '2'.
59	CONTRACT
	Contract code must be '0' or '1'.
60–63	NOT USED
64	INVALID NO OF WAYBILLS
	The number of waybills field must be numeric.
65	INVALID REPORTING FREQUENCY
	The reporting frequency must be either '1' or '2'.
66	INVALID SERIAL NUMBER
	The serial number must be numeric.
67	SAMPLE DENSITY CHECK
	The population count for each stratum is included in the JCL for each waybill sample edit. The AAR/Railinc checks the validity of the sample by comparing the expected sample density with the actual density.
	Note: This is not an error flag. If there is a discrepancy between the expected and actual sample densities, an error message is printed on the edit program output.
68	SAMPLE SIZE CHECK
	The reported sample size for each stratum is included in the JCL for each waybill sample edit. The AAR/Railinc checks the validity of the sample by comparing the expected sample size with the actual sample size.
	Note: This is not an error flag. If there is a discrepancy between the expected and actual sample sizes, an error message is printed on the edit program output.
69	FIRST RULE INTERCHANGE IS MISSING
	Although an interline shipment is indicated, no first junction information has been provided.



Code	Message
70	SECOND RULE INTERCHANGE IS MISSING
	Although an interline shipment is indicated, no second junction information has been provided.
71	THIRD RULE INTERCHANGE IS MISSING
	Although an interline shipment is indicated, no third junction information has been provided.



2009 Reporting Railroads

Apache Railway (APA-011)

Arkansas and Missouri Railroad (AM-906)

Arkansas, Louisiana & Mississippi (ALM-016)

Bay Line (BAYL-088)

Buffalo & Pittsburgh Railroad (BPRR-154)

BNSF Railway Company (BNSF-777)

Birmingham Southern (BS-065)

C P Rail System (CPRS-105)

Cedar Rapids & Iowa City Railway (CIC-111)

Chattahoochee Industrial Railroad (CIRR-222)

Chicago South Shore & South Bend (CSS-168)

Columbia & Cowlitz Railway (CLC-163)

Columbus & Greenville Railway (CAGY-177)

CSX Transportation Corp. (CSXT-712)

Dakota, Minnesota & Eastern Railroad (DME-912)

D&I Railroad Company (DAIR-211)

DeQueen & Eastern (DQE-200)

Elgin, Joliet & Eastern Railroad (EJE-238)

Escanaba & Lake Superior (ELS-241)

Florida East Coast Railway (FEC-263)

Georgia Central Railway (GC-395)

Illinois Midland Railroad (IMRR-361)

Indiana Rail Road Company (INRD-780)

Iowa Interstate Railroad (IAIS-316)

Iowa Chicago and Eastern Railroad (ICE-342)

Kansas City Southern Lines (KCS-400)

Lake Superior & Ishpeming Railroad (LSI-425)

Lake State Railway (LSRC-408)

Louisville & Indiana Railroad (LIRC-434)

M & B Railroad (MNBR-480)

Maryland Midland Railway (MMID-495)

Mississippi Export Railroad (MSE-506)

Montana Rail Link (MRL-871)

Montreal, Maine and Atlantic (MMA-334)

New England Central (NECR-496)

New York & Atlantic (NYA-501)

New York, Susquehanna & Western (NYSW-546)

Norfolk Southern Railway System (NS-555)

Paducah & Louisville Railway, Inc. (PAL-907)

Providence & Worcester Railroad (PW-631)

Rochester & Southern (RSR-941)

Rockdale, Sandow & Southern (RSS-675)

Sand Springs Railway (SS-707)

ST. Marys Railroad (SM-682)

ST Rail System (ST-746)

Toledo, Peoria & Western (TPW-769)

Transkentucky Transportation (TTIS-773)

Trona Railway (TRC-779)

Twin Cities & Western Railroad (TCWR-768)

Union Pacific System (UP-802)

Vermont Railway (VTR-817)

Wheeling & Lake Erie (WE-856)

Wisconsin & Southern (WSOR-879)



Proxy Equipment Types for the 2009 Carload Waybill Sample

The proxy car type codes are used to fill in waybill records with missing car type values. The car type fields are AAR Equipment Type (columns 298-301 in 432-byte file; 286-289 in 900-byte file) and Mechanical Designation (columns 302-305 in the 432-byte file; 290-293 in 900-byte file).

The proxy car type code for a 5-digit STCC code is the most popular car type for that STCC code in the current year waybill sample. If all waybills for that STCC are missing the car types in that year, the one from previous year's sample is chosen. If the STCC does not occur in the previous year's sample, the most popular car type for the closest STCC code is selected.

Table 2-2 Prove	Equipment Types-	_2009 Carload	Wayhill Sample
1 uvie 2-2. 1 loxy	Lautoment I voes-	—∠oo∍ Carioaa	mavviii samvie

0113110C113LO	2037315R660RP	2421446P435FC	2871236C113LO	3352910F126FMS	4904210T389T
0113210C113LO	2037361R660RP	2429110P435FC	2899113B314XM	3423927P435FC	4904350P435FC
0113215C113LO	2041110C614LO	2432158A403XP	2899885T106T	3429912P435FC	4904540P435FC
0113230C113LO	2041210C113LO	2439120F483FBC	2899980C713LO	3519952A603XP	4904587P435FC
0113310C113LO	2041953C114LO	2499110A606XP	2911791T106T	3534155P435FC	4905419T389T
0113655C114LO	2041983A302XP	2499238F483FBC	2952190P435FC	3633130A603XP	4905421T389T
0113710C113LO	2042175C114LO	2499610A606XP	2991314H351HT	3711120V411FA	4905709P435FC
0113930C114LO	2042179C113LO	2499615A403XP	2991315C113LO	3711215V971FA	4905716P435FC
0114110B314XM	2044310C313LO	2519990P435FC	2991425H350HT	3714720P435FC	4905752T389T
0114410C113LO	2046115T104T	2611135A302XP	3011110P435FC	3714920P435FC	4910185P435FC
0115110P435FC	2061930C113LO	2611137A432XL	3011115P435FC	3714995P435FC	4910242T389T
0115925P435FC	2062110C314LO	2621115A405XP	3021110P435FC	3729940F126FMS	4910280P435FC
0115970A302XP	2071110P435FC	2621216A405XP	3071145P435FC	3741110D113D	4910432P435FC
0115991P435FC	2082110R600RB	2621345A405XP	3071643P435FC	3742210R660RP	4912271P435FC
0119510R470RPL	2084120P435FC	2621912P435FC	3241110C112LO	3742213C214LO	4914205T105T
0134190C113LO	2085945C114LO	2631117A302XP	3241115C112LO	3742214C113LO	4917473T106T
0139990P435FC	2087150P435FC	2647110P435FC	3274110C113LO	3742217C214LO	4918689C113LO
1011310K180HMA	2092110T107T	2649990P435FC	3295231C113LO	3742239C214LO	4925202T375T
1011320K280HMA	2092314C114LO	2651157P435FC	3295232C113LO	3742263C214LO	4925212T106T
1121210J311GT	2093939C114LO	2731190P435FC	3295234C614LO	3742293T105T	4929119E534GBS
1121290J311GT	2099515P435FC	2741120P435FC	3295950C112LO	3742294H350HT	4930040T054T
1421930H350HT	2099520P435FC	2812190P435FC	3295956T104T	3742297H351HT	4930207P435FC
1421965K340HTS	2099991P435FC	2812358C112LO	3295960C113LO	3742298A806XP	4930216P435FC
1421990H340HM	2279940P435FC	2812518T104T	3311115E530GBS	3742299M110MWB	4930228T055T
1441190H340HM	2399989P435FC	2812534C113LO	3311116E530GBS	3914160P435FC	4931320T097T
1441230K380HMA	2399990P435FC	2812552C113LO	3312120E530GBS	4011208C112LO	4935225P435FC
1441290K344HTS	2411110F241FB	2812567C113LO	3312135E241GBSR	4021125E530GBS	4935230T104T
1441310C112LO	2411115F241FB	2812632T104T	3312140F411FMS	4022174P435FC	4935240T104T
1471110C612LO	2411165F472FL	2818170C113LO	3312150E531GBS	4024115A302XP	4935254P435FC
1471411K304HKS	2411210M190MWM	2818668T107T	3312253F443FB	4024150B314XM	4935601P435FC
1471510C113LO	2411410F241FB	2818671C414LO	3312265E231GBS	4029154E500GTS	4935640T107T
1491110C113LO	2411411F241FB	2818990T105T	3312332E241GBSR	4029173S101FC	4936015P435FC
1491415C113LO	2411515K340HTS	2819155C113LO	3312420E735GBS	4111190P435FC	4936344P435FC
1491820P435FC	2411570E500GTS	2821139C214LO	3312445E530GBS	4211299A806XP	4936540P435FC
2012910R470RPL	2411580E500GTS	2821140C214LO	3312468E730GBS	4221125P435FC	4936556P435FC
2012911P435FC	2411701E500GTS	2821144C214LO	3312528F443FB	4221130P435FC	4941104T105T
2016110R470RPL	2411923E507GTS	2821156C214LO	3312627E735GBS	4611110P435FC	4950130P435FC
2023325R410RBL	2421170F483FBC	2821163C214LO	3312653E530GBS	4621110P435FC	4950150P435FC
2033110P435FC	2421184F483FBC	2841915P435FC	3321120F126FMS	4711110P435FC	4960133P435FC
2033615B314XM	2421190F483FBC	2841990P435FC	3333115B314XM	4875648C113LO	4966110C114LO
2034220P435FC	2421195F483FBC	2871235C113LO	3333140A636XL	4903520P435FC	4966325H340HM



SECTION 3 DATA EXCEPTIONS

Overall, there were no major deviations in waybill data quality from specifications given by the Surface Transportation Board. The following tables detail all known data exceptions and sampling deviations in the 2009 Carload Waybill Sample. Efforts to correct these problems have already been made. Also detailed are a few potential problem areas dealt with by Railinc during the 2008 processing year.

As of December 31, 2005, all electronic waybill submitters whom Railinc was providing pre edit corrections have addressed their data quality. It is important to note that the high level of cooperation between the railroads and Railinc has resulted in the 2009 Waybill Sample being free of all but equipment registration related errors.

Railinc Waybill Correction Process

Due to the railroads ability to correct errors (or make program modifications), Railinc no longer makes these corrections for the submitting carriers. Other errors are individually validated, and all errors are thoroughly documented and returned to the carrier for correction and/or verification. The entire corrected file is then returned to Railinc for re-processing. If no errors are found the file is clean and the 432 byte file can be created. If errors are still in the file they are sent back to the carrier for correcting. Again the carrier will send back the entire file.



Railroad-Wide Corrections

- 1. Valid, UMLER-registered TOFC flat car initials and numbers are used to replace 'dummy' flat car initials and numbers on intermodal shipment waybills.
- 2. Specific rail-owned, UMLER-registered TOFC/COFC unit initials and numbers are used to replace 'dummy' TOFC/COFC unit initials and numbers on intermodal shipment waybills.
- 3. TOFC Plan code 'X' is placed on any intermodal shipment waybill whose TOFC Plan code is a blank or zero.
- 4. Junction abbreviation spellings are adjusted to comply with Accounting Rule 260 abbreviations.
- 5. Freight Station Accounting Codes (FSAC) are validated for accuracy against Railinc Business Services Division master files and the Waybill Section's database.
- 6. Standard Transportation Commodity Codes (STCC) are identified and adjusted to comply with Industry Reference Files.
- 7. Waybills which list very high or low billed weights are individually verified (e.g., heavy load capacity cars, or intermodal shipments with weights below one ton); if the weight is valid for the waybill, the billed weight error flag is removed after the final edit procedure.
- 8. Waybills which list high freight revenues are verified individually (e.g., trans-continental movements of hazardous materials); if the revenue is valid for the waybill, the revenue error flag is removed after the final edit procedure.
- 9. Intermodal waybills which were processed after September 1, 1995 used the dummy car initial number 'GBRX 091193'



Contract Rate Flag

Since the implementation of the Staggers Act in 1980, partial rail deregulation has allowed railroads and shippers to enter into contracts. Revenue-related information regarding these contracts is considered highly sensitive, and is often subject to confidentiality clauses within the contracts. As a result, it's apparent that, despite increases in the number of contracts (which in actuality reduced railroad revenues), data from the Waybill Sample indicated that the opposite had occurred. This was due to the reporting of 'normal' tariff rates instead of the lower contract rates in the Waybill Sample.

Recognizing this deficiency and the confidentiality concern put forth by a major Class I railroad, the ICC in 1986 instituted a pilot program whereby that road could report calculated or factored revenues in place of actual contract revenues. Although the railroad could report a tariff value in place of the contract rate, accurate estimation of the actual contract rate would still be required, as the relationship between the reported tariff rate and actual contract rate (at the three-digit STCC level) must be made available to the Surface Transportation Board for use in internal analysis.

These calculated revenues are constructed at the three-digit STCC level and are indicated by the use of one of the following numeric values in the Contract Rate Flag field of the sampled waybill record:

- (0) = Not specifically a contract rate.
- (1) = The freight revenue is a calculated figure which has been derived either from existing tariffs or from appropriate values if no tariff is in place (at the 3-digit STCC level).

TTX Train Assignments

The TTX Company assigns Car Initials and Car Type by the Car Number and, based upon need, frequently and repeatedly reassigns series of Car Numbers to different initials and car types. Due to the confusion that could be caused by this method, Railinc's UMLER database maintains only the most recent car initial/number/type assignments for TTX equipment. While the initial car initial/number assignment usually referred to intermodal flatcars, subsequent assignment often related to multi-level flatcars.

This impacted upon the Waybill Sample during Railinc's final edit procedures as the UMLER files locate the flat car by comparing the car number with its assigned car initial and car type. The car initial and car type currently assigned to the particular car number are written onto the edited waybill record, and error flag '14' is appended to the record if the car type is no longer 'P', 'Q' or 'S'. However, at the time of the waybill movement, the car number was most likely assigned to a different car initial, and car type 'P', 'Q' or 'S'.

To prevent this situation from resulting in a large number of waybill errors (Error Code 14 - INTERMODAL MOVEMENT NOT ON A FLATCAR), the standard dummy intermodal flatcar initial/number combination GBRX 091193 (effective September 1, 1995) was inserted in instances of traditional TOFC/COFC movements.



SECTION 4 2009 WAYBILL RECORD LAYOUTS AND WAYBILL REFERENCES

The following documentation is included in this section:

I. 2009 SURFACE TRANSPORTATION BOARD CARLOAD WAYBILL SAMPLE

- A. 900-byte STB Waybill File Record Layout
- B. 900-byte STB Waybill Data Element Descriptions

II. DEPARTMENT OF COMMERCE

- A. Business Economic Area (BEA) Codes (Revised 2006)
- B. Business Economic Area (BEA) Codes by County Listing

III. 2009 SURFACE TRANSPORTATION BOARD PUBLIC USE WAYBILL

- A. 247-byte Record Layout
- B. 247-byte Data Element Descriptions

IV. WAYBILL REFERENCES

- A. STCC[©] Headers
- B. Surface Transportation Board Car Type
- C. UMLER[©] Field Descriptions
- D. AAR Equipment Type (UMLER[©])
- E. US Census Regions
- F. CS54 Group Codes



900-Byte STB Waybill File Record Layout

Table 4-1. 900-Byte STB Waybill File Record Layout

Field	Data Description	Number of Positions	Form	Columns
1	Unique Serial Number	6	N	1–6
2	Waybill Number	6	N	7–12
3	Waybill Date (mmddccyy)	8	N	13–20
4	Accounting Period (mmccyy)	6	N	21–26
5	Number of Carloads	4	N	27–30
6	Car Initial	4	A	31–34
7	Car Number	6	N	35–40
8	Intermodal TOFC/COFC Service Code	3	A/N	41–43
9	Number of TOFC/COFCs	4	N	44–47
10	TOFC/COFC Initial	4	A	48–51
11	TOFC/COFC Number	6	N	52–57
12	Commodity Code (STCC)	7	N	58–64
13	Billed Weight	9	N	65–73
14	Actual Weight	9	N	74–82
15	Freight Revenue	9	N	83–91
16	Transit Charges	9	N	92-100
17	Miscellaneous Charges	9	N	101–109
18	Inter/Intra State Code	1	N	110
19	Transit Code	1	N	111
20	All Rail/Intermodal Code	1	N	112
21	Type Move (import/export)	1	N	113
22	Type Move Via Water	1	N	114
23	Substituted Truck for Rail	1	N	115
24	Shortline Miles	4	N	116–119
25	Rebill Code	1	N	120
26	Stratum Identification	1	N	121
27	Subsample Code	1	N	122
28	Intermodal Equipment Flag	1	N	123
29	Calculated Rate Flag	1	N	124
30	Waybill Identifier (MRI only)	25	A/N	125–149
31	Reporting Railroad	3	N	150–152
32	Origin FSAC	5	N	153–157
33	Origin Railroad	3	N	158–160
34	Interchange #1 Rule 260	5	A	161–165
35	First Bridge RR	3	N	166–168
36	Interchange #2 Rule 260	5	A	169–173
37	Second Bridge RR	3	N	174–176
38	Interchange #3 Rule 260	5	A	177–181
39	Third Bridge RR	3	N	182–184
40	Interchange #4 Rule 260	5	A	185–189
41	Fourth Bridge RR	3	N	190–192
42	Interchange #5 Rule 260	5	A	193–197
43	Fifth Bridge RR	3	N	198–200
44	Interchange #6 Rule 260	5	A	201–205



Field	Data Description	Number of Positions	Form	Columns
45	Sixth Bridge RR	3	N	206–208
46	Interchange #7 Rule 260	5	A	209-213
51	Termination Railroad	3	N	214–216
52	Termination FSAC	5	N	217–221
53	Population Count	8	N	222–229
54	Stratum Count	6	N	230–235
55	Reporting Period Length	1	N	236
56	Car Owner's Mark	4	A	237–240
57	Car Lessee's Mark	4	A	241–244
58	Car Capacity	5	N	245-249
59	Nominal Car Capacity	3	N	250-252
60	Tare Weight of Car	4	N	253-256
61	Outside Length	5	N	257-261
62	Outside Width	4	N	262–265
63	Outside Height	4	N	266–269
64	Extreme Outside Height	4	N	270–273
65	Type of Wheel Bearings and Brakes	1	A	274
66	Number of Axles	1	A/N	275
67	Draft Gear	2	N	276–277
68	Number of Articulated Units	1	N	278
69	Pool Code Number	7	N	279–285
70	AAR Equipment Type	4	A/N	286–289
71	Mechanical Designation	4	A	290–293
72	Licensing State (TOFC)	2	A	294–295
73	Maximum Weight on Rail	3	N	296–298
74	Origin SPLC	6	N	299–304
75	Destination SPLC	6	N	305–310
76	STCC w/o Hazardous (49) Codes	7	N	311–317
77	Origin Railroad Alpha	4	A	318–321
78	First Interchange RR Alpha	4	A	322–325
79	Second Interchange RR Alpha	4	A	326–329
80	Third Interchange RR Alpha	4	A	330–333
81	Fourth Interchange RR Alpha	4	A	334–337
82	Fifth Interchange RR Alpha	4	A	338–341
83	Sixth Interchange RR Alpha	4	A	342–345
86	Termination Railroad Alpha	4	A	346–349
87	Junction Frequency	1	N	350
88	Theoretical Expansion Factor	3	N	351–353
89	Routing Error Flag	1	A	354
90	STB Car Type	2	N	355–356
92	AAR/RAILINC Error Codes	6	N	357–362
93	Car Ownership	1	A	363
94	AAR TOFC/COFC Unit Type	4	A/N	364–367
95	Deregulation Date (ccyymmdd)	8	N	368–375
96	Deregulation Flag	1	A	376
97	Service Type	1	N	377
98	Expanded Carloads	6	N	378–383



Field	Data Description	Number of Positions	Form	Columns
99	Billed Weight in Tons	7	N	384–390
100	Expanded Tons	8	N	391–398
101	Expanded Trailer/Container Count	6	N	399–404
102	Expanded Total Revenue	10	N	405–414
103	Origin Railroad Split Revenue	10	N	415–424
104	First Interchange RR Split Revenue	10	N	425-434
105	Second Interchange RR Split Revenue	10	N	435–444
106	Third Interchange RR Split Revenue	10	N	445–454
107	Fourth Interchange RR Split Revenue	10	N	455-464
108	Fifth Interchange RR Split Revenue	10	N	465-474
109	Sixth Interchange RR Split Revenue	10	N	475–484
112	Termination Railroad Split Revenue	10	N	485–494
113	First Railroad Distance	5	N	495–499
114	Second Railroad Distance	5	N	500-504
115	Third Railroad Distance	5	N	505-509
116	Fourth Railroad Distance	5	N	510–514
117	Fifth Railroad Distance	5	N	515–519
118	Sixth Railroad Distance	5	N	520-524
119	Seventh Railroad Distance	5	N	525-529
122	Termination Railroad Distance	5	N	530–534
123	Total Distance	5	N	535–539
124	Origin State Alpha	2	A	540-541
125	First Junction State Alpha	2	A	542–543
126	Second Junction State Alpha	2	A	544–545
127	Third Junction State Alpha	2	A	546–547
128	Fourth Junction State Alpha	2	A	548–549
129	Fifth Junction State Alpha	2	A	550–551
130	Sixth Junction State Alpha	2	A	552–553
131	Seventh Junction State Alpha	2	A	554–555
134	Termination State Alpha	2	A	556–557
135	Origin BEA Area	3	N	558–560
136	Termination BEA Area	3	N	561–563
137	Origin FIPS Code	5	N	564–568
138	Termination FIPS Code	5	N	569–573
139	Origin Freight Area	2	N	574–575
140	Termination Freight Area	2	N	576–577
141	Origin Freight Territory	1	N	578
142	Termination Freight Territory	1	N	579
143	Origin SMSA	4	N	580–583
144	Termination SMSA	4	N	584–587
145	Origin NET3 Number	5	N	588–592
146	First Junction NET3 Number	5	N	593–597
147	Second Junction NET3 Number	5	N	598–602
148	Third Junction NET3 Number	5	N	603–607
149	Fourth Junction NET3 Number	5	N	608–612
150	Fifth Junction NET3 Number	5	N	613–617
151	Sixth Junction NET3 Number	5	N	618–622



Field	Data Description	Number of Positions	Form	Columns	
152	Seventh Junction NET3 Number	5	N	623–627	
155	Termination NET3 Number	5	N	628–632	
156	State Through Indicators	52	N	633–684	
	(1 = State Used in Waybill Routing)				
	Alabama	1		633	
	Arizona	1		634	
	Arkansas	1		635	
	California	1		636	
	Colorado	1	N	637	
	Connecticut	1	N	638	
	Delaware	1	N	639	
	District of Columbia	1	N	640	
	Florida	1	N	641	
	Georgia	1	N	642	
	Idaho	1	N	643	
	Illinois	1	N	644	
	Indiana	1	N N N N N N N N N N N N N N N N N N N	645	
	Iowa	1	N	646	
	Kansas	1	N	647	
	Kentucky	1	N	648	
	Louisiana	1	N	649	
	Maine	1	N	650	
	Maryland	1	N N	651	
	Massachusetts	1		652	
	Michigan	1		653	
	Minnesota	1		654	
	Mississippi	1		655	
	Missouri	1		656	
	Montana	1		657	
	Nebraska	1		658	
	Nevada	1	N N N N N N N N N N N N N N N N N N N	659	
	New Hampshire	1		660	
	New Jersey	1		661	
	New Mexico	1		662	
	New York	1		663	
	North Carolina	1		664	
	North Dakota	1		665	
	Ohio	1			
				666	
	Oklahoma	1		667	
	Oregon	1		668	
	Pennsylvania	1		669	
	Rhode Island	1		670	
	South Carolina	1	N	671	



Field	Data Description	Number of Positions	Form	Columns
	South Dakota	1	N	672
	Tennessee	1	N	673
	Texas	1	N	674
	Utah	1	N	675
	Vermont	1	N	676
	Virginia	1	N	677
	Washington	1	N	678
	West Virginia	1	N	679
	Wisconsin	1	N	680
	Wyoming	1	N	681
	Canada	1	N	682
	Mexico	1	N	683
1.57	All Other	1	N	684
157	International Harmonized Code	12	A	685–696
158	Standard Industrial Classification	4	A	697–700
159	International S. I. C.	4	A	701–704
160	Dominion of Canada Code	3 2	A	705–707
161 162	CS54 Group Code	4	A	708–709
163	Origin Freight Station Type Destination Freight Station Type	4	A	710–713 714–717
164	Origin Freight Station Rating ZIP	9	N	714–717
165	Dest. Freight Station Rating ZIP	9	N	718–720
166	Origin Rate Base SPLC	9	A	736–744
167	Destination Rate Base SPLC	9	A	745–753
168	Origin Switch Limit SPLC	9	A	754–762
169	Destination Switch Limit SPLC	9	A	763–771
170	Origin Customs Flag	1	A	772
171	Destination Customs Flag	1	A	773
172	Origin Grain Flag	1	A	774
173	Destination Grain Flag	1	A	775
174	Origin Automobile Ramp Facility Code	1	A	776
175	Dest. Automobile Ramp Facility Code	1	A	777
176	Origin Intermodal Flag	1	A	778
177	Destination Intermodal Flag	1	A	779
193	Transborder Flag	1	N	780
194	Origin Railroad Country Code	2	A	781-782
195	First Interchange Railroad Country Code	2	A	783-784
196	Second Interchange Railroad Country Code	2	A	785-786
197	Third Interchange Railroad Country Code	2	A	787-788
198	Fourth Interchange Railroad Country Code	2	A	789-790
199	Fifth Interchange Railroad Country Code	2	A	791-792
200	Sixth Interchange Railroad Country Code	2	A	793-794
201	Termination Railroad Country Code	2	A	795-796
202	Fuel Surcharge	9	N	797-805
179	Blank (Space reserved for future changes)	13	A/N	806-818



Field	Data Description	Number of Positions	Form	Columns
180	Origin Census Region	4	A	819-822
181	Termination Census Region	4	A	823-826
182	Exact Expansion Factor	7	N	827-833
183	Total Variable Cost	8	N	834-841
185	Railroad 1 Variable Cost	8	N	842-849
186	Railroad 2 Variable Cost	8	N	850-857
187	Railroad 3 Variable Cost	8	N	858–865
188	Railroad 4 Variable Cost	7	N	866–872
189	Railroad 5 Variable Cost	7	N	873-879
190	Railroad 6 Variable Cost	7	N	880-886
191	Railroad 7 Variable Cost	7	N	887–893
192	Railroad 8 Variable Cost	7	N	894–900

900-byte STB Waybill Data Element Descriptions

For fields 1 through 179 the following list describes the proper coding and interpretation of the Carload Waybill Statistics at the conclusion of processing by the AAR/Railinc and ALK Associates (hereafter referred to as ALK) for the Sample. Fields 180 through 192 are added to each record by the STB.

Table 4-2. 900-Byte Waybill File Record Data Element Descriptions

Field	Description
1	Unique Serial Number (6-digit numeric)
	To allow for unique identification of waybills, the AAR/Railinc assigns a six-digit number to all waybills processed. Hardcopy waybills are assigned serial numbers in the 100,000 to 199,999 range. MRI waybills are assigned serial numbers in the 200,000 to 999,999 range and 000,000 to 099,999 ⁵ .
2	Waybill Number (6-digit numeric)
	The waybill number is the number an originating railroad assigns to each waybill document ¹ .
3	Waybill Date (6-digit numeric)
	The waybill date is the date on which the originating railroad prepares the waybill (mmddccyy) where, mm = month, $dd = day$, $cc = century$, $yy = year^1$.



Field	Description				
4	Accounting Period (Month, Year) (4-digit numeric)				
•	The accounting period is the month and year during which the study waybill is entered into the railroad's revenue accounting system. This information is subsequently reflected in the net income statement of the company for the specified account month (mmccyy) where, mm = month, cc = century, yy = year ¹ .				
5	Number of Carloads (4-digit numeric)				
	The total number of carloads on the sampled waybill ¹ .				
6	Car Initials (4-character alpha)				
	The car initials are the identification of car ownership as recorded in The Official Railway Equipment Register, issued by the Association of American Railroads. If the waybill covers a multiple car movement, the initials of the first car are entered ¹ .				
7	Car Number (6-digit numeric)				
	The car number is assigned by the owner and, when combined with the owner's car initial code, uniquely identifies the freight car used in the move. If the waybill covers a multiple car movement, the number of the first car is entered ¹ .				
8	TOFC/COFC Service Code (3-digit alphanumeric, space fill)				
	The code for the Intermodal Service Code (ISC) must be entered in the first position of the field. If possible, when different ISCs are used during the course of the sampled				

The code for the Intermodal Service Code (ISC) must be entered in the first position of the field. If possible, when different ISCs are used during the course of the sampled waybill movement, enter the code for the applicable ISC at origination in the first position of the field, and the code for the applicable ISC at termination in the second position of the field. For example, 'B C' indicates that the TOFC movement started on ISC 20 and terminated on ISC 22.

Note: Three blanks in this field indicates the movement is not intermodal in nature. 'Unknown' ISCs are indicated by 'X'¹.

Table 4-3. Revised Intermodal Service Plan Code Reporting

Intermodal Service Code	Unit Owner	Service Provided by Carrier	Determination of Charges	STB Alternate Coding
15	Motor/Rail	R-R, Ramp to Ramp	Agreed between Trucker & Rail	A
20	Rail	T-R-T, Door to Door	Truck Competitive Rates	В
22	Rail	T-R, Door to Destination Ramp	Truck Competitive Rates	С
25	Rail	R-R, Ramp to Ramp	Special Mode of Code 20 Rates	D
27	Rail	R-T, Origin Ramp to Door	Truck Competitive Rates	E



Intermodal Service Code	Unit Owner	Service Provided by Carrier	Determination of Charges	STB Alternate Coding
40	Steamship/ Stack Operator	T-R-T, Door to Door	Domestic Container Movements Without Prior or Subsequent Waterborne Movement. Applies to U.S./Canada/Mexican Traffic. Equipment Supplied by Stack Operator or Steamship Line.	F
42	Steamship/ Stack Operator	T-R, Door to Destination Ramp	Domestic Container Movements Without Prior or Subsequent Waterborne Movement. Applies to U.S./Canada/Mexican Traffic. Equipment Supplied by Stack Operator or Steamship Line.	G
45	Steamship /Stack Operator	R-R, Ramp to Ramp	Domestic Container Movements Without Prior or Subsequent Waterborne Movement. Applies to U.S./Canada/Mexican Traffic. Equipment Supplied by Stack Operator or Steamship Line.	Н
47	Steamship/ Stack Operator	R-T, Origin Ramp to Door	Domestic Container Movements Without Prior or Subsequent Waterborne Movement. Applies to U.S./Canada/Mexican Traffic. Equipment Supplied by Stack Operator or Steamship Line.	I
60	Patron	T-R-T, Door to Door	Patron Supplied Equipment	K
62	Patron	T-R, Door to Destination Ramp	Patron Supplied Equipment	L
65	Patron	R-R, Ramp to Ramp	Patron Supplied Equipment	M
67	Patron	R-T, Origin Ramp to Door	Patron Supplied Equipment	N
80	Steamship/ Stack Operator	T-R-T, Door to Door	International Shipments With Prior or Subsequent Waterborne Movement. Includes Alaska, Hawaii, Puerto Rico. Equipment Supplied by Stack Operator or Steamship Line.	0
82	Steamship/ Stack Operator	T-R, Door to Destination Ramp	International Shipments With Prior or Subsequent Waterborne Movement. Includes Alaska, Hawaii, Puerto Rico. Equipment Supplied by Stack Operator or Steamship Line.	P
85	Steamship/ Stack Operator	R-R, Ramp to Ramp	International Shipments With Prior or Subsequent Waterborne Movement. Includes Alaska, Hawaii, Puerto Rico. Equipment Supplied by Stack Operator or Steamship Line.	Q
87	Steamship/ Stack Operator	R-T, Origin Ramp to Door	International Shipments With Prior or Subsequent Waterborne Movement. Includes Alaska, Hawaii, Puerto Rico. Equipment Supplied by Stack Operator or Steamship Line.	R
Unknown	Unknown	Unknown	Unknown	X

Field	Description
9	Number of TOFC/COFCs (4-digit numeric) The total number of TOFC/COFC units on the sample waybill ¹ .
10	Trailer or Container Initials (4-character alpha) The ownership of the trailer/container on flat car must be identified as recorded in the Intermodal Equipment Register. If the waybill covers a multiple TOFC/COFC unit movement, the initials of the first trailer/container are entered ¹ .
11	Trailer or Container Number (6-digit numeric)



the first trailer/container is entered¹.

The trailer/container number is assigned by the owner and, when combined with the owner's trailer/container initials, uniquely identifies the trailer/container used in the move. If the waybill covers a multiple TOFC/COFC unit movement, the number of

Field	Description		
12	Commodity Code (STCC-HAZMAT) (7-digit numeric)		
	The Standard Transportation Commodity Code (STCC) identifies the product designation for the commodity being transported. For hazardous materials only, the 49 series HAZMAT Code is used in lieu of the regular STCC. STCC 48 (hazardous waste) is part of the regular STCC code. The 50 series STCC is used for bulk commodities transported in box cars ¹ .		
13	Billed Weight (CWT) (9-digit numeric)		
	The total billed weight (in hundredweight) is the weight of the commodity being transported ¹ .		
14	Actual Weight of Lading (CWT) (9-digit numeric)		
	The total actual weight of lading (in hundredweight), if provided, is recorded for the commodity being transported ¹ .		
15	Freight Revenue (\$) (9-digit numeric)		
	The total freight line-haul revenue, from origin to destination, is shown in dollars ¹ .		
16	Transit Charges (\$) (9-digit numeric)		
	Transit charges, where applicable, shown in dollars ¹ .		
17	Miscellaneous Charges (\$) (9-digit numeric)		
	The total of all miscellaneous charges, excluding transit and freight revenue charges, shown in dollars ¹ .		
18	Interstate/Intrastate Code (inferred) (1-digit numeric)		
	Normally, an Intrastate routing is inferred if the origin and destination states are the same. However, an Interstate routing is inferred for routings where the origin and destination stations are within a state but the customary routing exits and re-enters the state. Interstate movements should also include import, export, ex-lake and lake cargo movements.		
	 (1) Interstate (2) Intrastate (9) Unknown¹ 		



Field **Description** 19 Transit Code (1-digit numeric) (0)Not a transit movement (1) Transit - indicates that the shipment is the outbound movement from a transit point, where some service has been performed, to the destination point (which can be another transit point). Unknown¹ (9) 20 All Rail/Intermodal Code (1-digit numeric) (1) All Rail (2) Intermodal - a continuous movement involving at least one railroad and another mode. Unknown¹ (9) 21 **Type of Move (inferred)** (1-digit numeric) Neither import nor export (0)Imported commodity (1) Exported commodity (2) (3) Commodity imported and exported, e.g., land bridge traffic Unknown¹ (9) 22 **Type of Move Via Water (inferred)** (1-digit numeric) (0)Not a water movement (1) Ex-Lake (from Great Lakes to reporting railroad) (2) Lake Cargo (Rail to Great Lakes) Intercoastal - a continuous movement by U.S. rail which is part of an (3) Atlantic Ocean (or Gulf) and Pacific Ocean movement, in either direction. **(4)** Coastwise - a continuous movement involving rail at either end of a coastwise movement between ports on the East Coast (including Gulf) or between ports on the West Coast. (5) Inland Waterways - a rail movement in combination with a barge movement on rivers and canals (other than the Great Lakes) that is not considered a part of the rail movement, e.g., rail car ferry. (9) Unknown¹ 23 **Substituted Truck-for-Rail Service** (1-digit numeric) (0)Not substituted truck-for-rail service (1) Study movement involves substituted truck-for-rail service (for example, a rail carrier may be authorized by the STB to institute truck for rail service when rail service is abandoned or a track is closed for various reasons). (9) Unknown¹



Field	Description	Description		
24	Shortline Miles	(4-digit numeric)		
		Shortline miles comprise the shortest rail route over which carload traffic can be moved without transfer of lading. For a complete explanation, see Docket No. 28300 ⁶ .		
25	Rebill Code (M	IRI and Hardcopy) (1-digit	numeric)	
	(0) Loc	al Shipment		
		ginated – Delivered		
	()	eived – Delivered		
	(3) Rec	eived – Terminated		
26	Stratum Identi	Stratum Identification (1-digit numeric)		
		Carloads per Waybill	Sampling Rate	
	(1) MRI	1–2	1 of 40	
	(2) MRI	3–15	1 of 12	
	(3) MRI	16–60	1 of 4	
	(4) MRI	61–100	1 of 3	
	(5) MRI	Over 100	1 of 2	
	(6) Hardcopy	1–5	1 of 100	
	(7) Hardcopy		1 of 10	
	(8) Hardcopy	26 or more	$1 \text{ of } 5^{1 \text{ or } 6}$	

27 Subsample Code Number (1-digit numeric)

For MRI waybills, this coding (1, 2, 3, or 4) identifies the individual subsamples obtained under the computerized sampling procedure. This field is initialized to a blank for Hardcopy waybills, but a replicate subsample code is added during completion of the master file, using the following formula:

Code = Serial Number - ((Serial Number / 4) * 4) + 1 truncated integer

These subsample code numbers are used in a statistical fashion to estimate the standard deviation, or accuracy, of any level for the particular sample⁵.



Intermodal Equipment Flag (1-digit numeric)

- (0) TOFC/COFC movement and non 'Road Railer' movement
- (1) "Might be TOFC/COFC" movement, where the following three criteria have been met:
 - a. The AAR equipment type is either 'P', 'Q' or 'S'.
 - b. The billed weight falls between either of these two weight ranges: 17-23 tons per car, or 34-46 tons per car.
 - c. All traditional TOFC/COFC fields are absent (i.e., the TOFC/COFC plan is ', the number of TOFC/COFC units is zero, the TOFC/COFC unit initial is blank, and the TOFC/COFC unit number is zero or blank).
- (2) "Road Railer" movement, the car is a special Bi-modal Highway/rail vehicle, commonly referred to as a 'Road Railer' van. Movement may be reported as either TOFC/COFC or as not a TOFC/COFC.
- (3) TOFC/COFC movement (not a 'Road Railer' movement)¹.

29 Calculated Rate Flag (1-digit numeric)

- (0) Not a calculated rate.
- (1) The freight revenue figure is a calculated number (which has been derived from existing tariffs at the three-digit STCC level) employed to protect confidential contract rate information¹.

Note: This field is only used by the STB for internal analysis and does not appear on the completed Master tape retained by the contractor (AAR/Railinc/ALK).

Waybill Identifier for Retrieval (MRI only) (25-character alpha-numeric)

The waybill identifier field is a set of codes or numbers, devised by the reporting railroad, meant to aid the reporting railroad in identifying and retrieving a copy of the study waybill, as required, for error checks or for an STB special study.

Note: This item appears on MRI records only¹.

Reporting Railroad (3-digit numeric)

The reporting railroad's Association of American Railroads (AAR) code must be identified. The reporting railroad's code might differ from the terminating railroad's code as shown in element 33 since the reporting railroad might be reporting for its subsidiary or for other railroads under interline settlement agreements¹.



900-Byte File Record Data Element Descriptions (Routing items 32–52)

The routing is reported by using alphabetic codes for interchanges (junctions) and numerical codes for railroads from the Freight Mandatory Rule 260, as published by the Association of American Railroads. The origin FSAC (Freight Station Accounting Code) must be the code for the originating railroad's actual origin station (not billing station); the termination FSAC must be the terminating railroad's code for the actual termination station (not billing station). A single-line movement requires the entry of the one railroad's code for the origin FSAC and the destination FSAC. A two carrier move requires the origin railroad code (field 33) for the origin FSAC (field 32), the alpha code for the interchange in field 34, and the terminating railroad code for the termination FSAC (field 52).

Field	Description
32	Origin FSAC (5-digit numeric)
	The Freight Station Accounting Code (FSAC) numeric designation of the origin station ¹ .
33	Origin Railroad (3-digit numeric)
	The Accounting Rule 260 numeric code for the origin railroad ¹ .
34	Interchange #1 Rule 260 (5-character alpha)
	The Accounting Rule 260 alpha code for the first interchange station. Traffic was either transferred to the terminating carrier or the first bridge railroad ¹ .
35	First Bridge Railroad (3-digit numeric)
	The Accounting Rule 260 numeric code for the first bridge railroad.
	Note: By definition, a bridge railroad cannot have originated or terminated the traffic movement ¹ .
36	Interchange #2 Rule 260 (5-character alpha)
	The Accounting Rule 260 alpha code for the second interchange station. Traffic was either transferred to the terminating carrier or the second bridge railroad ¹ .
37	Second Bridge Railroad (3-digit numeric)
	The Accounting Rule 260 numeric code for the second bridge railroad. Note: By definition, a bridge railroad cannot have originated or terminated the traffic movement ¹ .
38	Interchange #3 Rule 260 (5-character alpha)
	The Accounting Rule 260 alpha code for the third interchange station. Traffic was either transferred to the terminating carrier or the third bridge railroad ¹ .



Field	Description
39	Third Bridge Railroad (3-digit numeric)
	The Accounting Rule 260 numeric code for the third bridge railroad. Note: By definition, a bridge railroad cannot have originated or terminated the traffic movement ¹ .
40	Interchange #4 Rule 260 (5-character alpha)
	The Accounting Rule 260 alpha code for the fourth interchange station. Traffic was either transferred to the terminating carrier or the fourth bridge railroad ¹ .
41	Fourth Bridge Railroad (3-digit numeric)
	The Accounting Rule 260 numeric code for the fourth bridge railroad. Note: By definition, a bridge railroad cannot have originated or terminated the traffic movement ¹ .
42	Interchange #5 Rule 260 (5-character alpha)
	The Accounting Rule 260 alpha code for the fifth interchange station. Traffic was either transferred to the terminating carrier or the fifth bridge railroad ¹ .
43	Fifth Bridge Railroad (3-digit numeric)
	The Accounting Rule 260 numeric code for the fifth bridge railroad. Note: By definition, a bridge railroad cannot have originated or terminated the traffic movement ¹ .
44	Interchange #6 Rule 260 (5-character alpha)
	The Accounting Rule 260 alpha code for the sixth interchange station. Traffic was either transferred to the terminating carrier or the sixth bridge railroad ¹ .
45	Sixth Bridge Railroad (3-digit numeric)
	The Accounting Rule 260 numeric code for the sixth bridge railroad. Note: By definition, a bridge railroad cannot have originated or terminated the traffic movement ¹ .
46	Interchange #7 Rule 260 (5-character alpha)
	The Accounting Rule 260 alpha code for the seventh interchange station. Traffic was either transferred to the terminating carrier or the seventh bridge railroad ¹ .



Field	Description		
47	Seventh Bridge Railroad (3-digit numeric)		
	The Accounting Rule 260 numeric code for the seventh bridge railroad. Note: By definition, a bridge railroad cannot have originated or terminated the traffic movement ¹ .		
48	Interchange #8 Rule 260 (5-character alpha)		
	The Accounting Rule 260 alpha code for the eighth interchange station. Traffic was either transferred to the terminating carrier or the eighth bridge railroad ¹ .		
49	Eighth Bridge Railroad (3-digit numeric)		
	The Accounting Rule 260 numeric code for the eighth bridge railroad. Note: By definition, a bridge railroad cannot have originated or terminated the traffic movement ¹ .		
50	Interchange #9 Rule 260 (5-character alpha)		
	The Accounting Rule 260 alpha code for the ninth interchange station. Traffic was then transferred to the terminating carrier ¹ .		
51	Termination Railroad (3-digit numeric)		
	The Accounting Rule 260 numeric code for the termination railroad ¹ .		
52	Termination FSAC (5-digit numeric)		
	The Freight Station Accounting Code numeric designation of the termination station ¹ .		
53	Population Count (8-digit numeric)		
	The size of a stratum's population, from which the sample was selected ^{1 or 6} .		
54	Stratum Count (6-digit numeric)		
	The number of waybills (regardless of waybill year) that were chosen from a stratum's population ^{1 or 6} .		
55	55. Reporting Period Length (1-digit numeric)		
	(1) Monthly (2) Quarterly ⁵		



Field	Description
56	Car Owner's Mark (4-character alpha)
	The UMLER Uniform Alphabetic Code for railroad owning car, or assigned reporting mark of private car company owning car. Equipment trust holders are not identified ² .
57	Car Lessee's Mark (4-character alpha)
	The UMLER Uniform Alphabetic Code for railroad owning car, or assigned reporting mark of private car company owning car. Equipment trust holders are not identified ² .
58	Car Capacity (5-digit numeric)
	Cubic foot capacity of car (for all equipment types except flat) ² .
	(See UMLER Field Descriptions, <u>Cubic Feet Capacity-Actual</u>)
59	Nominal Capacity (3-digit numeric)
	Numeric capacity, in thousands of pounds, as stenciled on the car and defined in the AAR Interchange Rule 70^2 .
	(See UMLER Field Descriptions, <u>UMLER Nominal Capacity</u>)
60	Tare Weight of Car (4-digit numeric)
	The actual light weight (not an average), in hundredweight, for each car ² .
	(See UMLER Field Descriptions, <u>Tare Weight</u>)
61	Outside Length (5-digit numeric)
	Distance between pulling faces of the couplers in normal position. The first three-digits represent feet. The last 2 digits represent inches, rounded up to the next inch in the case of a fraction. Example: $5 \frac{1}{4}$ " = 6 ".
	(See UMLER Field Descriptions, Outside Dimensions-Length)
62	Outside Width (4-digit numeric)
	Measurement of outside width of car, including attachments projecting to greatest extent. The first two digits represent feet. The last two digits represent inches, rounded up to next inch in the case of a fraction ² .
	(See UMLER Field Descriptions, <u>Outside Dimensions/Upper Eaves Width</u>)



Field	Description			
63	Outside Height (4-digit numeric)			
	Measurement from top of rail to top of eaves at side of car. The first two digits represent feet. The last two digits represent inches, rounded up to the next inch in the case of a fraction ² .			
	(See UMLER Field Descriptions, <u>Upper Eaves-Height</u>)			
64	Extreme Outside Height (4-digit numeric)			
	Measurement from top of rail to location where extreme height occurs. The first two digits represent feet. The last two digits represent inches, rounded up to the next inch in the case of a fraction ² .			
	(See UMLER Field Descriptions, <u>Outside Dimensions-Extreme Height</u>)			
65	Type of Wheel Bearings and Brakes (1-character alpha)			
	 (A) Plain bearings and composition brake shoes (B) Roller bearings and composition brake shoes (C) Plain bearings and cast iron brake shoes (D) Roller bearings and cast iron brake shoes (E) Roller bearings, composition brake shoes and constant contact side bearings (F) Roller bearings, cast iron brake shoes and constant contact side bearings (G) Roller bearings, composition brake shoes, and empty/load brake system (H) Roller bearings, composition brake shoes, constant contact side bearings, and empty/load brake system (I) Roller bearings, cast iron shoes and empty/load brake system (J) Roller bearings, cast iron shoes, constant contact side bearings, and empty/load brake system (K) Roller bearings, composition brake shoes and designed for high speed train operations (L) Roller bearings, composition brake shoes, empty/load brake system and designed for high speed train operations² 			
	(See UMLER Field Descriptions, <u>Bearing & Brake Shoe Type</u>)			



Field	Description					
66	Number of Axles (1-character alphanumeric):					
	Code	Axles	Code	Axles	Code	Axles
	(2)	2	(F)	16	(Q)	27
	(4)	4	(G)	17	(R)	28
	(6)	6	(H)	18	(S)	29
	(8)	8	(I)	19	(T)	30
	(9)	9	(J)	20	(U)	31
	(0)	10	(K)	21	(V)	32
	(A)	11	(L)	22	(W)	33
	(B)	12	(M)	23	(X)	34
	(C)	13	(N)	24	(Y)	35
	(D)	14	(O)	25	(\mathbf{Z})	36 or more ²
	(E)	15	(P)	26		
	(See UML)	ER Field Descript	tions, Axle	<u>s</u>)		
67	Draft Gea	r (2-digit numeri	c)			
	Coding is 6 Manual ² .	equipment type de	ependent; r	efer to Section 1 of th	e UMLER	Specification
	(See UML)	ER Field Descript	tions, <u>Draf</u>	t Gear/Coupler)		
68	Number o	f Articulated Un	its (1-digi	t numeric)		
	manner that individual reporting n	at they cannot be s cars. Such cars w number. The repor	separated for ill be oper ted code in	ore cars permanently or operations in intercated under one reported indicates the number of indicates nine or more	hange serv ng mark a f units peri	vice as and one
	Note: '0'	indicates that the	car in not	articulated.		
69	Pool Code	Number (7-digi	t numeric)			
	accordance	-	ons of Car	ation of a specific ship Service Rule 16C for		
70	AAR Equi	ipment Type (4-	character a	lphanumeric)		
		eric code giving a of the UMLER S		nysical description of on Manual.)	the type of	f car ² . (Refer to



Field	Description
71	Mechanical Designation (4-character alpha)
	Mechanical designation is dependent on AAR equipment type ² . (Refer to <u>Section IX</u> of the UMLER Specification Manual.)
72	Licensing State (TOFC) (2-character alpha)
	An alphabetic code representing the Standard Alphabetic Abbreviation for state, province or foreign country. This is applicable only to rail-owned TOFC/COFC equipment ² .
73	Maximum Weight on Rail (3-digit numeric)
	The actual total weight allowable on rail based on journal size, wheel size, or car construction and wheel truck (assuming 4 axles per car), listed in thousands of pounds ² .
74	Origin SPLC (6-digit numeric)
	The Standard Point Location Code of the origin station ³ .
75	Destination SPLC (6-digit numeric)
	The Standard Point Location Code of the destination station ³ .
76	Commodity Code (non-HAZMAT STCC) (7-digit numeric)
	The commodity code, as reported in item 12, with hazardous codes (49xxxxx) and bulk codes (50xxxxx) translated to the actual product commodity code ⁸ .
77	Origin Railroad Alpha (4-character alpha)
	The Accounting Rule 260 alpha abbreviation for the origin railroad ³ .
78	First Interchange RR Alpha (4-character alpha)
	The Accounting Rule 260 alpha abbreviation for the first bridge railroad ³ .
79	Second Interchange RR Alpha (4-character alpha)
	The Accounting Rule 260 alpha abbreviation for the second bridge railroad ³ .
80	Third Interchange RR Alpha (4-character alpha)
	The Accounting Rule 260 alpha abbreviation for the third bridge railroad ³ .



Field	Description
81	Fourth Interchange RR Alpha (4-character alpha)
	The Accounting Rule 260 alpha abbreviation for the fourth bridge railroad ³ .
82	Fifth Interchange RR Alpha (4-character alpha)
	The Accounting Rule 260 alpha abbreviation for the fifth bridge railroad ³ .
83	Sixth Interchange RR Alpha (4-character alpha)
	The Accounting Rule 260 alpha abbreviation for the sixth bridge railroad ³ .
84	Seventh Interchange RR Alpha (4-character alpha)
	The Accounting Rule 260 alpha abbreviation for the seventh bridge railroad ³ . This field has been removed from the 900-byte file layout.
85	Eighth Interchange RR Alpha (4-character alpha)
	The Accounting Rule 260 alpha abbreviation for the eighth bridge railroad. ³ This field has been removed from the 900-byte file layout.
86	Termination Railroad Alpha (4-character alpha)
	The Accounting Rule 260 alpha abbreviation for the termination railroad ³ .
87	Junction Frequency (1-digit numeric)
	This figure represents the total number of junctions (between railroads) in the route ⁶ .
88	Theoretical Expansion Factor (3-digit numeric)
	The theoretical expansion factor is the inverse of the sampling rate, as indicated by the stratum identification in item 26, and is used to expand the car, ton, trailer/container and revenue statistics to 100% levels ⁶ .
89	Routing Error Flag (1-character alpha)
	This field contains either a 'T' (true) or an 'F' (false). An 'F' indicates that ALK was not able to sufficiently identify the actual origin or termination point of the route, so as to calculate a carrying distance for one or more railroads in the route. An 'F' in this field will be accompanied by a '99999' in the total distance field (and one or more railroad distance fields), and '99999' in all of the split revenue fields ⁶ .



Field	Description
90	STB Car Type (2-digit numeric)
	The STB car type is inferred from the AAR equipment type, as described in item 70, and corresponds to the line number on STB Form 710 for type of car ⁴ . (See <u>Table 4-9</u> . <u>STB Car Types</u>) ⁴
92	AAR/Railinc Error Codes (2-digit numeric, repeated 3 times)
	Up to 3 two-digit error codes are appended to the end of each waybill record. Refer to the following sub-section, entitled "Waybill Error Codes and Messages," for specific error code definitions ⁵ .
93	Car Ownership (1-character alpha)
	Alpha/numeric code which identifies the owner of the car:
	 (R) railroad owned; (P) Privately Owned; (T) Trailer Train²
94	AAR TOFC/COFC Unit Type (4-character alphanumeric)
	Alpha/numeric code giving a general physical description of the type of intermodal equipment ² . (Refer to Section IX of the UMLER Specification Manual.)
	Note: If TOFC/COFC Unit was not found in UMLER it has been given the most common trailer or container type for its STC Code.
95	Deregulation Date (8-digit numeric)
	The exact date (ccyymmdd) of the commodity's deregulation where, $cc = century$, $yy = year$, $mm = month$, $dd = day^8$.
	Note: Use of this flag will only be determined by commodity, not equipment type.
96	Deregulation Flag (1-character alpha)
	Identifies commodity movements which were exempt from regulation under Ex Parte 346. This flag is coded as '1' if the commodity was deregulated at any time during the waybill processing year. If the commodity was not deregulated during the waybill processing year, the field is coded as '2'.
	Note: Use of this flag will only be determined by commodity, not equipment type.



Field Description 97 **Service Type** (1-character numeric) This flag is used by ALK Associates for routing and calculating miles for each record. Different routing formulas are used for different service types, yielding mileage that more accurately reflects railroad operating patterns. (1) All other traffic not included in service types 2, 3 or 4. (2) Intermodal and finished automobiles, where the TOFC plan is non-zero or the AAR equipment type begins with P, Q, S, or Z. (3) Coal, coke, iron ore and bulk grain, where service type is not 2, and the 2-digit STCC is 11, or the 5-digit STCC is 29913-29914, or the 3-digit STCC is 101, or the 5-digit STCC is 01130-01139 and the AAR equipment type begins with C (designating a covered hopper). Auto Racks/Finished Automobiles where AAR equipment type is V⁶. (4) 98 **Expanded Carloads** (6-digit numeric) The number of carloads (item 5) multiplied by the expansion factor (item 88)⁶. 99 **Billed Weight in Tons** (7-digit numeric) The billed weight (item 13) calculated in tons⁶. 100 **Expanded Tons** (8-digit numeric) The billed weight in tons (item 99) multiplied by the expansion factor (item 88)⁶. 101 **Expanded Trailer/Container Count** (6-digit numeric) The number of TOFC/COFC units (item 9) multiplied by the expansion factor (item $88)^{6}$. 102 **Expanded Total Revenue** (10-digit numeric) The total freight revenue (item 15) multiplied by the expansion factor (item 88). Revenue splits are calculated by ALK in the following manner: the waybill's expanded freight revenue figure is divided by the number of 100 mile blocks traveled by each railroad in the route. The origin railroad is apportioned revenue for an additional block, to allow for pick-up and switching expenses. Likewise, the termination railroad is credited with revenue for an additional block, to allow for delivery expenses⁶. 103 Origin Railroad Split Revenue (10-digit numeric) That portion of the total expanded revenue (item 102) assigned to the origin railroad⁶.



Field	Description
104	First Interchange RR Split Revenue (10-digit numeric)
	That portion of the total expanded revenue (item 102) assigned to the second rail carrier in the route ⁶ .
105	Second Interchange RR Split Revenue (10-digit numeric)
	That portion of the total expanded revenue (item 102) assigned to the third rail carrier in the route ⁶ .
106	Third Interchange RR Split Revenue (10-digit numeric)
	That portion of the total expanded revenue (item 102) assigned to the fourth rail carrier in the route ⁶ .
107	Fourth Interchange RR Split Revenue (10-digit numeric)
	That portion of the total expanded revenue (item 102) assigned to the fifth rail carrier in the route ⁶ .
108	Fifth Interchange RR Split Revenue (10-digit numeric)
	That portion of the total expanded revenue (item 102) assigned to the sixth rail carrier in the route ⁶ .
109	Sixth Interchange RR Split Revenue (10-digit numeric)
	That portion of the total expanded revenue (item 102) assigned to the seventh rail carrier in the route ⁶ .
112	Termination Railroad Split Revenue (10-digit numeric)
	That portion of the total expanded revenue (item 102) assigned to the termination rail carrier in the route ⁶ .
113	First Railroad Distance (5-digit numeric, implied nnnn.n)
	The actual distance traveled by the first carrier in the route, as calculated by ALK, using the Princeton Transportation Network Model. If, due to deficiencies in the route information, ALK was unable to calculate a distance for the first carrier, this field will contain the number '99999', as indicated by the Routing Error Flag (item 89) ⁶ .



Field	Description
114	Second Railroad Distance (5-digit numeric, implied nnnn.n)
	The actual distance traveled by the second carrier in the route, as calculated by ALK, using the Princeton Transportation Network Model. If, due to deficiencies in the route information, ALK was unable to calculate a distance for the second carrier, this field will contain the number '99999', as indicated by the Routing Error Flag (item 89) ⁶ .
115	Third Railroad Distance (5-digit numeric, implied nnnn.n)
	The actual distance traveled by the third carrier in the route, as calculated by ALK, using the Princeton Transportation Network Model. If, due to deficiencies in the route information, ALK was unable to calculate a distance for the third carrier, this field will contain the number '99999', as indicated by the Routing Error Flag (item 89) ⁶ .
116	Fourth Railroad Distance (5-digit numeric, implied nnnn.n)
	The actual distance traveled by the fourth carrier in the route, as calculated by ALK, using the Princeton Transportation Network Model. If, due to deficiencies in the route information, ALK was unable to calculate a distance for the third carrier, this field will contain the number '99999', as indicated by the Routing Error Flag (item 89) ⁶ .
117	Fifth Railroad Distance (5-digit numeric, implied nnnn.n)
	The actual distance traveled by the fifth carrier in the route, as calculated by ALK, using the Princeton Transportation Network Model. If, due to deficiencies in the route information, ALK was unable to calculate a distance for the third carrier, this field will contain the number '99999', as indicated by the Routing Error Flag (item 89) ⁶ .
118	Sixth Railroad Distance (5-digit numeric, implied nnnn.n)
	The actual distance traveled by the sixth carrier in the route, as calculated by ALK, using the Princeton Transportation Network Model. If, due to deficiencies in the route information, ALK was unable to calculate a distance for the third carrier, this field will contain the number '99999', as indicated by the Routing Error Flag (item 89) ⁶ .
119	Seventh Railroad Distance (5-digit numeric, implied nnnn.n)
	The actual distance traveled by the seventh carrier in the route, as calculated by ALK, using the Princeton Transportation Network Model. If, due to deficiencies in the route information, ALK was unable to calculate a distance for the third carrier, this field will contain the number '99999', as indicated by the Routing Error Flag (item 89) ⁶ .



Field	Description
122	Termination Railroad Distance (5-digit numeric, implied nnnn.n)
	The actual distance traveled by the termination carrier in the route, as calculated by ALK, using the Princeton Transportation Network Model. If, due to deficiencies in the route information, ALK was unable to calculate a distance for the termination carrier, this field will contain the number '99999', as indicated by the Routing Error Flag (item 89) ⁶ .
123	Total Distance (5-digit numeric, implied nnnn.n)
	The actual distance traveled by all carriers in the route, as calculated by ALK, using the Princeton Transportation Network Model. This field will contain the arithmetic sum of the previous ten fields. If, due to deficiencies in the route information, ALK was unable to calculate a distance for one or more carriers in the route, this field will contain the number '99999', as indicated by the Routing Error Flag (item 89) ⁶ .
124	Origin State Alpha (2-character alpha)
	The two-character abbreviation for the state in which the reported waybill movement originated ³ .
125	First Junction State Alpha (2-character alpha)
	The two-character abbreviation for the state in which the reported waybill's first junction interchange station is located ³ .
126	Second Junction State Alpha (2-character alpha)
	The two-character abbreviation for the state in which the reported waybill's second junction interchange station is located ³ .
127	Third Junction State Alpha (2-character alpha)
	The two-character abbreviation for the state in which the reported waybill's third junction interchange station is located ³ .
128	Fourth Junction State Alpha (2-character alpha)
	The two-character abbreviation for the state in which the reported waybill's fourth junction interchange station is located ³ .
129	Fifth Junction State Alpha (2-character alpha)
	The two-character abbreviation for the state in which the reported waybill's fifth junction interchange station is located ³ .



Field	Description
130	Sixth Junction State Alpha (2-character alpha)
	The two-character abbreviation for the state in which the reported waybill's sixth junction interchange station is located ³ .
131	Seventh Junction State Alpha (2-character alpha)
	The two-character abbreviation for the state in which the reported waybill's seventh junction interchange station is located ³ .
134	Termination State Alpha (2-character alpha)
	The two-character abbreviation for the state in which the reported waybill movement terminated ³ .
135	Origin BEA Area (3-digit numeric)
	The Business Economic Area code for the reported waybill movement's origin location. (See <u>Table 4-4</u> and <u>Table 4-5</u> for "Department of Commerce - Bureau of Economic Analysis, Business Economic Area Codes") ⁷
136	Termination BEA Area (3-digit numeric)
	The Business Economic Area code for the reported waybill movement's termination location. (See <u>Table 4-4</u> and <u>Table 4-5</u> for "Department of Commerce - Bureau of Economic Analysis, Business Economic Area Codes") ⁷
137	Origin FIPS Code (5-digit numeric)
	The Federal Information Processing Standard code for the county in which the reported waybill movement originated ⁷ .
138	Termination FIPS Code (5-digit numeric)
	The Federal Information Processing Standard code for the county in which the reported waybill movement terminated ⁷ .



139 Origin Freight Rate Area (2-digit numeric)

The freight rate area, as defined by the STB (and imputed from the Standard Point Location Code (SPLC)), in which the reported waybill movement originated. The freight rate areas are defined below⁴:

- (1) Kewaunee, Wisconsin, Sheboygan, Wisconsin; stations on the North Western Railway between Sheboygan and Milwaukee; stations on the Milwaukee Railway from Sheboygan to Milwaukee, thence Wisconsin and Southern to Rugby Junction, Wisconsin; stations on the Soo Line from Rugby Junction to Duplainville, Wisconsin; stations on the Milwaukee Railway from Duplainville to Madison, Wisconsin; stations on the North Western Railway from Madison, Wisconsin, through Montfort Junction, Wisconsin, to Benton, Wisconsin; Mississippi River crossings in Iowa; all stations in Wisconsin south and east of the border of Official Territory; stations in Indiana in the Chicago Switching district; and all stations in Illinois except east bank Mississippi River crossings south of the Missouri/Iowa state line and except north bank Ohio River crossings.
- Ohio River crossings on both banks of the Ohio River between Cairo, Illinois, and Cincinnati, Ohio, inclusive; stations on the C&O Railway between Cincinnati, Ohio, and Kenova, West Virginia; stations on the Norfolk and Western between Kenova and the intersection with the Virginian Railway west of Roanoke, Virginia; stations on the Virginian Railway from the foregoing point of intersection of Suffolk, Virginia, stations on the Norfolk and Western between Suffolk and Norfolk, Virginia; stations in Virginia north of the eastwest line across Virginia, just described, except those on the "Eastern Shore" but including Washington, D.C.; stations on the branch lines of the Norfolk and Western extending south of its main line (except those stations between Abingdon, Virginia, and West Jefferson, North Carolina, those between Roanoke, Virginia, and Winston-Salem, North Carolina, and those between Brookneal, Virginia, and Durham, North Carolina); and stations on the C&O Railway in Kentucky.
- (3) Mississippi River crossings on both banks of the river between the Missouri/Iowa state line and Cairo, Illinois.
- (4) All points in Official Territory other than those included in 1, 2, and 3 above.
- (5) Mississippi River crossings on both banks of the river south of Cairo, Illinois.
- (6) All points in Southern Territory other than those included in 2 and 5 above.



Origin Freight Rate Area (2-digit numeric) (cont'd)

- (7) All stations on the Burlington Northern, North Western and C&S railways in Wyoming south and east of Sheridan and Casper, Wyoming; stations in Larimer and Boulder Counties, Colorado; stations on the railroads directly connecting Denver and Pueblo, Colorado; stations on the D&RGW Railway between Pueblo and Huerfano County, Colorado; and stations in Huerfano and Las Animas Counties, Colorado.
- (8) Stations in Kansas and Missouri except those included in 3 above.
- (9) Stations in Western Trunk Line Territory except those included in 1, 3, and 7 above.
- (10) El Paso, Texas, and all stations in New Mexico on the east of the line of the Santa Fe Railway extending northward from El Paso through Belen, New Mexico, to the New Mexico/Colorado boundary and, in addition, Santa Fe, New Mexico, and all stations in Colfax County, New Mexico.
- (11) All stations in Southwestern Territory except those described in 5 and 10 above.
- (12) All stations in Mountain-Pacific Territory except those included in 7 and 10 above.

Termination Freight Rate Area (2-digit numeric)

The freight rate area, as defined by the STB (and imputed from the Standard Point Location Code (SPLC)), in which the reported waybill movement terminated. The freight rate areas are defined in item 139⁴.



141 Origin Freight Rate Territory (1-digit numeric)

The freight rate territory, as defined by the STB, in which the reported waybill movement originated. Freight rate territories are imputed from the freight rate areas, and are coded as follows⁴:

- (0) Cannot be Determined
- (1) Official Territory: Commencing at the eastern terminus of the United States/Canadian boundary on the Atlantic Ocean and proceeding westwardly along the border to the Straits of Mackinac, thence southwestwardly across Lake Michigan to Kewaunee, Wisconsin, thence southward along the shore of Lake Michigan to Manitowoc, Wisconsin, thence southward along the line of the Chicago and North Western Railway to Milwaukee, Wisconsin, thence northwest along the Milwaukee Railway to Rugby Junction, Wisconsin, thence south along the Soo Line to Duplainville, Wisconsin, thence west along the Milwaukee Railway through Montfort Junction, Wisconsin, to Benton, Wisconsin, thence southwest by air line to the intersection of the Wisconsin-Illinois boundary with the Mississippi River, thence south along the Mississippi River to the mouth of the Ohio River, thence eastward along the Ohio to Cincinnati, Ohio, thence eastward along the Chesapeake and Ohio Railway to Kenova, West Virginia, thence eastward along the Norfolk and Western Railway to its intersection with the former Virginian Railway (now Norfolk and Western) west of Roanoke, Virginia, thence east along the former Virginian Railway to Suffolk, Virginia, thence northeast along the Norfolk and Western Railway to Norfolk, Virginia, and then northeastward along the Atlantic Coast to the point of beginning.
- (2) Southern Territory: Commencing at Norfolk, Virginia, and proceeding westwardly along the southern border of Official Territory as described in (1) above, to the mouth of the Ohio River, thence south along the Mississippi River to its mouth, and thence east and north along the Gulf and Atlantic Coast to the point of beginning.
- (3) Western Trunk Line Territory: Commencing at the Straits of Mackinac and following the international boundary northeastward and thence westward to the western boundary of North Dakota, thence south along the North Dakota and South Dakota/Montana line to Sheridan, Wyoming, thence southward along the line of the Burlington system to the Colorado/New Mexico line, thence eastward following the northern boundary of New Mexico, Oklahoma, and Arkansas to the Mississippi River, thence northward along the Mississippi River to the Wisconsin/Illinois line, and thence back to the point of beginning following the northwest boundary of Official Territory, as described in (1) above.



141 Origin Freight Rate Territory (1-digit numeric) (cont'd)

- (4) Southwestern Territory: Commencing at the intersection of the Missouri/Arkansas boundary with the Mississippi River and proceeding westward along the southern boundary of Missouri, Kansas and Colorado to the point where the Santa Fe Railway crosses the Colorado/New Mexico line, thence southward along the Santa Fe Railway to El Paso, Texas, thence following the international boundary to the mouth of the Rio Grande River, thence along the Gulf Coast to the mouth of the Mississippi River, and thence northward along the Mississippi River to the point of beginning.
- (5) Mountain-Pacific Territory: That portion of the United States which lies west of the western boundaries of Western Trunk Line and Southwestern Territories as described in (3) and (4) above.

Termination Freight Rate Territory (1-digit numeric)

The freight rate territory, as defined by the STB, in which the reported waybill movement terminated. Freight rate territories are imputed from the freight rate areas. See item 141 for full descriptions.

- (0) Cannot be Determined
- (1) Official Territory
- (2) Southern Territory
- (3) Western Trunk Line Territory
- (4) Southwestern Territory
- (5) Mountain-Pacific Territory⁴

Origin SMSA (4-digit numeric)

The Standard Metropolitan Statistical Area code for the reported waybill movement's origin location⁷.

Termination SMSA (4-digit numeric)

The Standard Metropolitan Statistical Area code for the reported waybill movement's termination location⁷.

145 Origin NET3 Number (5-digit numeric)

The Princeton Transportation Network Model number for the node to which the waybill movement's origin location is assigned⁶.

146 First Junction NET3 Number (5-digit numeric)

The Princeton Transportation Network Model number for the node to which the waybill route's first junction location is assigned⁶.



Field	Description
147	Second Junction NET3 Number (5-digit numeric)
	The Princeton Transportation Network Model number for the node to which the waybill route's second junction location is assigned ⁶ .
148	Third Junction NET3 Number (5-digit numeric)
	The Princeton Transportation Network Model number for the node to which the waybill route's third junction location is assigned ⁶ .
149	Fourth Junction NET3 Number (5-digit numeric)
	The Princeton Transportation Network Model number for the node to which the waybill route's fourth junction location is assigned ⁶ .
150	Fifth Junction NET3 Number (5-digit numeric)
	The Princeton Transportation Network Model number for the node to which the waybill route's fifth junction location is assigned ⁶ .
151	Sixth Junction NET3 Number (5-digit numeric)
	The Princeton Transportation Network Model number for the node to which the waybill route's sixth junction location is assigned ⁶ .
152	Seventh Junction NET3 Number (5-digit numeric)
	The Princeton Transportation Network Model number for the node to which the waybill route's seventh junction location is assigned ⁶ .
155	Termination NET3 Number (5-digit numeric)
	The Princeton Transportation Network Model number for the node to which the waybill movement's termination location is assigned ⁶ .
156	State Through Flags (1-digit numeric, repeated 52 times)
	A '1' indicates that the reported waybill route passes through the particular state ⁶ .
157	International Harmonized Code (12-character alpha)
	The International Harmonized Code is a twelve-digit code in the following format; XXXX.XXXXXX. It contains a description derived from the conversion of the Harmonized Tariff Schedule of the <i>United States - Trade Policy Staff Committee</i> , <i>Office of the U.S. Trade Representative</i> , Washington, D.C. 20506 ⁸ .
	Note: 'XXXX.XXXXX' indicates no data is available.



Field Description 158 **Standard Industrial Classification** (4-character alpha) The Standard Industrial Classification (SIC) is a four-character code that contains the statistical classification standard underlying all establishment-based federal economic statistics classified by industry. Standard Industrial Classification Manual 1978 -Executive Office of the President, Office of Management and Budget⁸. **Note:** 'XXXX' indicates no data is available. 159 **International Standard Industrial Classification** (4-character alpha) The International Standard Industrial Classification is a four-character code containing the statistical classification standard underlying all establishment-based international economic statistics classified by industry. International Standard Industrial Classification - Executive Office of the President, Office of Management and Budget⁸. **Note:** 'XXXX' indicates no data is available. 160 **Dominion of Canada Code** (3-character alpha) The Dominion of Canada Code is a three-character code and is used in the monthly Canadian "Railway Transport-Revenue Freight Traffic" publication and in Schedule 35 of the Canadian "Annual Railway Transport" report⁸. **Note:** 'XXX' indicates no data is available. 161 **CS54 Group Code** (2-character alpha) The CS54 Group Code is a two-character code and is based on commodity classifications used in the weekly car loading report form CS54. (See CS54 Group Codes "CS54 Group Codes")8 162 **Origin Freight Station Type** (1-character alpha; repeated up to 4 times) The type of station, where: (R) Railroad Freight Tariff Location Motor Freight Tariff Location (M) (I) Interchange point (H) Haulage point (J) Junction Settlement point Switching point (W) Railroad Operating Location³ (O) 'X' indicates no data is available.



Destination Freight Station Type (1-character alpha; repeated up to 4 times)

The type of station, where:

- (R) Railroad Freight Tariff Location
- (M) Motor Freight Tariff Location
- (I) Interchange point
- (H) Haulage point
- (J) Junction Settlement point
- (W) Switching point
- (O) Railroad Operating Location³

Note: 'X' indicates no data is available.

Origin Freight Station Rating ZIP (9-character numeric)

The ZIP Code used to represent the geographic area covered for rating purposes. Normally, only a three, four or five-digit ZIP Code is provided³.

Destination Freight Station Rating ZIP (9-character numeric)

The ZIP Code used to represent the geographic area covered for rating purposes. Normally, only a three, four or five-digit ZIP Code is provided³.

Origin Rate Base SPLC (9-digit numeric)

The Standard Point Location Code (SPLC) of the rate base. The SPLC data base, copyrighted by the National Motor Freight Traffic Association (NMFTA), is designed to provide each point originating freight and each point receiving freight with a unique code number so constructed as to identify the point as a geographic location. SPL Codes are based on a six-digit system of nesting recognized entities and numbering them in a standard geographic pattern. The nesting system is STATE - COUNTY - CITY (POINT), using two digits to identify each. Although not currently in use by the rail industry, an additional three-digit code may be added to each six-digit SPLC to further identify specific rate base locations³.

Destination Rate Base SPLC (9-digit numeric)

The Standard Point Location Code (SPLC) of the rate base. The SPLC data base, copyrighted by the National Motor Freight Traffic Association (NMFTA), is designed to provide each point originating freight and each point receiving freight with a unique code number so constructed as to identify the point as a geographic location. SPL Codes are based on a six-digit system of nesting recognized entities and numbering them in a standard geographic pattern. The nesting system is STATE - COUNTY - CITY (POINT), using two digits to identify each. Although not currently in use by the rail industry, an additional three-digit code may be added to each six-digit SPLC to further identify specific rate base locations³.



168 Origin Switch Limit SPLC (9-digit numeric)

The Standard Point Location Code (SPLC) of the switch limit. The SPLC data base, copyrighted by the National Motor Freight Traffic Association (NMFTA), is designed to provide each point originating freight and each point receiving freight with a unique code number so constructed as to identify the point as a geographic location. SPL Codes are based on a six-digit system of nesting recognized entities and numbering them in a standard geographic pattern. The nesting system is STATE - COUNTY - CITY (POINT), using two digits to identify each. Although not currently in use by the rail industry, an additional three-digit code may be added to each six-digit SPLC to further identify specific rate base locations³.

Destination Switch Limit SPLC (9-digit numeric)

The Standard Point Location Code (SPLC) of the switch limit. The SPLC data base, copyrighted by the National Motor Freight Traffic Association (NMFTA), is designed to provide each point originating freight and each point receiving freight with a unique code number so constructed as to identify the point as a geographic location. SPL Codes are based on a six-digit system of nesting recognized entities and numbering them in a standard geographic pattern. The nesting system is STATE - COUNTY - CITY (POINT), using two digits to identify each. Although not currently in use by the rail industry, an additional three-digit code may be added to each six-digit SPLC to further identify specific rate base locations³.

Origin Customs Flag (1-character alpha)

Whether U.S. Customs will inspect cars and intermodal equipment requiring customs clearance at this station.

- (Y) Cars and trailers/containers can be inspected at this station.
- (N) Customs inspections are not made here³.

Note: "X" indicates no data is available.

Destination Customs Flag (1-character alpha)

Whether U.S. Customs will inspect cars and intermodal equipment requiring customs clearance at this station.

- (Y) Cars and trailers/containers can be inspected at this station.
- (N) Customs inspections are not made here³.

Note: "X" indicates no data is available.



Field **Description** 172 **Origin Grain Flag** (1-character alpha) Whether recognized grain inspection authorities inspect grain at this station. Grain can be inspected at this station. (Y) (N) Grain inspections are not made at this station³. "X" indicates no data is available. Note: 173 **Destination Grain Flag** (1-character alpha) Whether recognized grain inspection authorities inspect grain at this station. (Y) Grain can be inspected at this station. Grain inspections are not made at this station³. (N) **Note:** "X" indicates no data is available. 174 Origin Automobile Ramp Facility Code (1-character alpha) Whether automobiles can be physically loaded/unloaded from multilevel cars at this station. (N) No auto unloading facilities exist at the station Fixed Ramp(s) are located at station (F) (P) Portable Ramp(s) are located at station Traversing (T) Both fixed and portable ramps (B) All types of ramps³ (A) Note: "X" indicates no data is available. 175 **Destination Automobile Ramp Facility Code** (1-character alpha) Whether automobiles can be physically loaded/unloaded from multilevel cars at this station. (N) No auto unloading facilities exist at the station Fixed Ramp(s) are located at station (F) Portable Ramp(s) are located at station (P) Traversing (T) Both fixed and portable ramps (B) All types of ramps³ (A) "X" indicates no data is available. Note:



Field Description 176 **Origin Intermodal Flag** (1-character alpha) Whether facilities exist to physically load/unload trailer/containers from rail cars at this station, where: No intermodal loading/unloading facilities exist at the station (0)(1) Circus type ramp Overhead crane (2) Side lifter (3) (5) Stack Train Facility has been closed³ (C) "X" indicates no data is available. Note: 177 **Destination Intermodal Flag** (1-character alpha) Whether facilities exist to physically load/unload trailer/containers from rail cars at this station, where: (0)No intermodal loading/unloading facilities exist at the station (1) Circus type ramp Overhead crane (2) (3) Side lifter Stack Train (5) Facility has been closed³ (C) Note: "X" indicates no data is available. 179 **Blank Space reserved for future changes** (22- characters) 180 **Origin Census Region** (4-character alpha) (See Figure 4-1, U.S. Census Regions.)⁹ 181 **Termination Census Region** (4-character alpha) (See Figure 4-1, U.S. Census Regions.)⁹ 182 **Exact Expansion Factor** (7-digit numeric) The exact expansion factor is calculated for each waybill, according to the formula shown below, and is used to expand the car, ton, trailer/container and revenue statistics to 100% levels. The format of this factor is 'nnn.nn' with an implied decimal point⁴. Factor = (Population count / Sample count)



Field Description 183 **Total Variable Cost** (8-digit numeric) The expanded variable cost for all railroads in the waybill computed using the Uniform Railroad Costing System (URCS). URCS produces an average variable costs for Class I railroads using railroad specific accounting and operating data. Costs for local and regional railroads use URCS regional data. Ex Parte 270 (Sub 4) multiple car and unit train cost reductions are applied to multiple car shipment costs to reflect economies of scale. The costs removed from multiple car shipments are apportioned back to single car traffic using railroad specific "make whole" values. URCS costs are computed by the Surface Transportation Board⁴. 185 Railroad 1 Variable Cost (8-digit numeric) The portion of the total variable cost (item 183) for the first rail carrier in the route. Includes multiple car and unit train cost reductions or a railroad specific, single car "make whole" cost, as appropriate⁴. 186 Railroad 2 Variable Cost (8-digit numeric) The portion of the total variable cost (item 183) for the second rail carrier in the route. Includes multiple car and unit train cost reductions or a railroad specific, single car "make whole" cost, as appropriate⁴. 187 Railroad 3 Variable Cost (8-digit numeric) The portion of the total variable cost (item 183) for the third rail carrier in the route. Includes multiple car and unit train cost reductions or a railroad specific, single car "make whole" cost, as appropriate⁴. 188 Railroad 4 Variable Cost (8-digit numeric) The portion of the total variable cost (item 183) for the fourth rail carrier in the route. Includes multiple car and unit train cost reductions or a railroad specific, single car "make whole" cost, as appropriate⁴. 189 Railroad 5 Variable Cost (8-digit numeric) The portion of the total variable cost (item 183) for the fifth rail carrier in the route. Includes multiple car and unit train cost reductions or a railroad specific, single car "make whole" cost, as appropriate⁴. 190 Railroad 6 Variable Cost (8-digit numeric) The portion of the total variable cost (item 183) for the sixth rail carrier in the route. Includes multiple car and unit train cost reductions or a railroad specific, single car "make whole" cost, as appropriate⁴.



Field	Description
191	Railroad 7 Variable Cost (8-digit numeric)
	The portion of the total variable cost (item 183) for the seventh rail carrier in the route. Includes multiple car and unit train cost reductions or a railroad specific, single car "make whole" cost, as appropriate ⁴ .
192	Railroad 8 Variable Cost (8-digit numeric)
	The portion of the total variable cost (item 183) for the eighth rail carrier in the route. Includes multiple car and unit train cost reductions or a railroad specific, single car "make whole" cost, as appropriate ⁴ .
193	Transborder Flag (1-digit numeric)
	STB requires railroads to report information on either the entire international movement or treat the US portion of the movement as terminating at or near the border. Near the border is defined as either the last station or interchange point in the US that is within approximately 10 miles of the border, or the first station or interchange point in Canada or Mexico.
	 (0) Normal Transborder (1) Near the Border (2) Not a Transborder
194	Origin Railroad Country Code (2-character alpha)
	Country code for the origin railroad.
	"US" = United States
	"CA" = Canada
	"MX" = Mexico
	Routes on Canadian Pacific and Canadian National are split into US and Canada portions - CNUS/CPUS for US operations and CN/ CPRS for Canadian operations. The country codes for CNUS/CPUS will be "US" and CPRS/CN will be "CA"



195 First Interchange Railroad Country Code (2-character alpha)

Country code for the first bridge railroad.

"US" = United States

"CA" = Canada

"MX" = Mexico

Routes on Canadian Pacific and Canadian National are split into US and Canada portions - CNUS/CPUS for US operations and CN/ CPRS for Canadian operations. The country codes for CNUS/CPUS will be "US" and CPRS/CN will be "CA"

196 Second Interchange Railroad Country Code (2-character alpha)

Country code for the second bridge railroad.

"US" = United States

"CA" = Canada

"MX" = Mexico

Routes on Canadian Pacific and Canadian National are split into US and Canada portions - CNUS/CPUS for US operations and CN/ CPRS for Canadian operations. The country codes for CNUS/CPUS will be "US" and CPRS/CN will be "CA"

197 Third Interchange Railroad Country Code (2-character alpha)

Country code for the third bridge railroad.

"US" = United States

"CA" = Canada

"MX" = Mexico

Routes on Canadian Pacific and Canadian National are split into US and Canada portions - CNUS/CPUS for US operations and CN/ CPRS for Canadian operations. The country codes for CNUS/CPUS will be "US" and CPRS/CN will be "CA"



198 Fourth Interchange Railroad Country Code (2-character alpha)

Country code for the fourth bridge railroad.

"US" = United States

"CA" = Canada

"MX" = Mexico

Routes on Canadian Pacific and Canadian National are split into US and Canada portions - CNUS/CPUS for US operations and CN/ CPRS for Canadian operations. The country codes for CNUS/CPUS will be "US" and CPRS/CN will be "CA"

199 Fifth Interchange Railroad Country Code (2-character alpha)

Country code for the fifth bridge railroad.

"US" = United States

"CA" = Canada

"MX" = Mexico

Routes on Canadian Pacific and Canadian National are split into US and Canada portions - CNUS/CPUS for US operations and CN/ CPRS for Canadian operations. The country codes for CNUS/CPUS will be "US" and CPRS/CN will be "CA"

200 Sixth Interchange Railroad Country Code (2-character alpha)

Country code for the sixth bridge railroad.

"US" = United States

"CA" = Canada

"MX" = Mexico

Routes on Canadian Pacific and Canadian National are split into US and Canada portions - CNUS/CPUS for US operations and CN/ CPRS for Canadian operations. The country codes for CNUS/CPUS will be "US" and CPRS/CN will be "CA"



Field	Description
201	Termination Railroad Country Code (2-character alpha)
	Country code for the termination railroad.
	"US" = United States
	"CA" = Canada
	"MX" = Mexico
202	Fuel Surcharge (9-digit numeric)
	Show any fuel surcharge in dollars for the study waybill. This field should not be masked.

Sources: 1 Reported by Railroad

- Universal Machine Language Equipment Register (UMLER) function of Car Initial (item 6) and Car Number (item 7) Centralized Station Master (CSM) function of Railroad (item 33, 51) and Freight Station (item 32, 52) Surface Transportation Board (STB) Uniform Rail Costing System (URCS)
 Association of American Railroads

- ALK Associates, Inc.
 US Department of Commerce 6 7
- Standard Transportation Commodity Code (STCC)
- 8 9 US Census Bureau



Surface Transportation Board (STB) Codes

Table	4-4. STB BEA Codes	034	Tampa-St. Petersburg-Clearwater, FL
001	Bangor, ME	035	Tallahassee, FL-GA
002	Portland, ME	036	Dothan, AL-FL-GA
003	Boston-Worcester-Lawrence-Lowell-	037	Albany, GA
	Brockton, MA-NH-RI-VT	038	Macon, GA
004	Burlington, VT-NY	039	Columbus, GA-AL
005	Albany-Schenectady-Troy, NY	040	Atlanta, GA-AL-NC
006	Syracuse, NY-PA	041	Greenville-Spartanburg-Anderson, SC-
007	Rochester, NY-PA		NC
008	Buffalo-Niagara Falls, NY-PA	042	Asheville, NC
009	State College, PA	043	Chattanooga, TN-GA
010	New York-No. New Jersey-Long Island,	044	Knoxville, TN
011	NY-NJ-CT-PA-MA-VT	045	Johnson City-Kingsport-Bristol, TN-VA
011	Harrisburg-Lebanon-Carlisle, PA	046	Hickory-Morganton, NC-TN
012	Philadelphia-Wilmington-Atlantic City, PA-NJ-DE-MD	047	Lexington, KY-TN-VA-WV
013	Washington-Baltimore, DC-MD-VA-	048	Charleston, WV-KY-OH
013	WV-PA	049	Cincinnati-Hamilton, OH-KY-IN
014	Salisbury, MD-DE-VA	050	Dayton-Springfield, OH
015	Richmond-Petersburg, VA	051	Columbus, OH
016	Staunton, VA-WV	052	Wheeling, WV-OH
017	Roanoke, VA-NC-WV	053	Pittsburgh, PA-WV
018	Greensboro-Winston-Salem-High Point,	054	Erie, PA
	NC-VA	055	Cleveland-Akron, OH-PA
019	Raleigh-Durham-Chapel Hill, NC	056	Toledo, OH
020	Norfolk-Virginia Beach-Newport News,	057	Detroit-Ann Arbor-Flint, MI
	VA-NC	058	Northern Michigan, MI
021	Greenville, NC	059	Green Bay, WI-MI
022	Fayetteville, NC	060	Appleton-Oshkosh-Neenah, WI
023	Charlotte-Gastonia-Rock Hill, NC-SC	061	Traverse City, MI
024	Columbia, SC	062	Grand Rapids-Muskegon-Holland, MI
025	Wilmington, NC-SC	063	Milwaukee-Racine, WI
026	Charleston-North Charleston, SC	064	Chicago-Gary-Kenosha, IL-IN-WI
027	Augusta-Aiken, GA-SC	065	Elkhart-Goshen, IN-MI
028	Savannah, GA-SC	066	Fort Wayne, IN
029	Jacksonville, FL-GA	067	Indianapolis, IN-IL
030	Orlando, FL	068	Champaign-Urbana, IL
031	Miami-Fort Lauderdale, FL	069	Evansville-Henderson, IN-KY-IL
032	Fort Myers-Cape Coral, FL	070	Louisville, KY-IN
033	Sarasota-Bradenton, FL	071	Nashville, TN-KY



- 072 Paducah, KY-IL
- 073 Memphis, TN-AR-MS-KY
- 074 Huntsville, AL-TN
- 075 Tupelo, MS-AL-TN
- **076** Greenville, MS
- 077 Jackson, MS-AL-LA
- 078 Birmingham, AL
- 079 Montgomery, AL
- 080 Mobile, AL
- 081 Pensacola, FL
- 082 Biloxi-Gulfport-Pascagoula, MS
- 083 New Orleans, LA-MS
- **084** Baton Rouge, LA-MS
- 085 Lafayette, LA
- 086 Lake Charles, LA
- **087** Beaumont-Port Arthur, TX
- **088** Shreveport-Bossier City, LA-AR
- 089 Monroe, LA
- **090** Little Rock-North Little Rock, AR
- **091** Fort Smith, AR-OK
- **092** Fayetteville-Springdale-Rogers, AR-MO-OK
- 093 Joplin, MO-KS-OK
- 094 Springfield, MO
- 095 Jonesboro, AR-MO
- 096 St. Louis, MO-IL
- **097** Springfield, IL-MO
- 098 Columbia, MO
- 099 Kansas City, MO-KS
- 100 Des Moines, IA-IL-MO
- 101 Peoria-Pekin, IL
- 102 Davenport-Moline-Rock Island, IA-IL
- 103 Cedar Rapids, IA
- 104 Madison, WI-IL-IA
- 105 La Crosse, WI-MN
- 106 Rochester, MN-IA-WI
- 107 Minneapolis-St. Paul, MN-WI-IA
- 108 Wausau, WI
- 109 Duluth-Superior, MN-WI
- 110 Grand Forks, ND-MN
- 111 Minot, ND

- 112 Bismarck, ND-MT-SD
- 113 Fargo-Moorhead, ND-MN
- 114 Aberdeen, SD
- 115 Rapid City, SD-MT-NE-ND
- 116 Sioux Falls, SD-IA-MN-NE
- 117 Sioux City, IA-NE-SD
- 118 Omaha, NE-IA-MO
- 119 Lincoln, NE
- 120 Grand Island, NE
- 121 North Platte, NE-CO
- 122 Wichita, KS-OK
- 123 Topeka, KS
- 124 Tulsa, OK-KS
- 125 Oklahoma City, OK
- 126 Western Oklahoma, OK
- 127 Dallas-Fort Worth, TX-AR-OK
- **128** Abilene, TX
- 129 San Angelo, TX
- 130 Austin-San Marcos, TX
- 131 Houston-Galveston-Brazoria, TX
- 132 Corpus Christi, TX
- 133 McAllen-Edinburg-Mission, TX
- 134 San Antonio, TX
- 135 Odessa-Midland, TX
- 136 Hobbs, NM-TX
- 137 Lubbock, TX
- 138 Amarillo, TX-NM
- 139 Santa Fe, NM
- 140 Pueblo, CO-NM
- 141 Denver-Boulder-Greeley, CO-KS-NE
- 142 Scottsbluff, NE-WY
- 143 Casper, WY-ID-UT
- 144 Billings, MT-WY
- 145 Great Falls, MT
- 146 Missoula, MT
- 147 Spokane, WA-ID
- 148 Idaho Falls, ID-WY
- 149 Twin Falls, ID
- 150 Boise City, ID-OR
- 151 Reno, NV-CA
- 152 Salt Lake City-Ogden, UT-ID



- 153 Las Vegas, NV-AZ-UT
- 154 Flagstaff, AZ-UT
- 155 Farmington, NM-CO
- 156 Albuquerque, NM-AZ
- 157 El Paso, TX-NM
- 158 Phoenix-Mesa, AZ-NM
- 159 Tucson, AZ
- 160 Los Angeles-Riverside-Orange County, CA-AZ
- 161 San Diego, CA
- 162 Fresno, CA
- 163 San Francisco-Oakland-San Jose, CA
- 164 Sacramento-Yolo, CA
- 165 Redding, CA-OR
- 166 Eugene-Springfield, OR-CA
- 167 Portland-Salem, OR-WA
- 168 Pendleton, OR-WA
- 169 Richland-Kennewick-Pasco, WA
- 170 Seattle-Tacoma-Bremerton, WA
- 171 Anchorage, AK
- 172 Honolulu, HI

Note: Codes are assigned, beginning with 001 in northern Maine, continuing south to Florida, then north to the Great Lakes, and continuing in

a serpentine pattern to the West Coast. Except for the Western Oklahoma economic area (126), the Northern Michigan economic area (058), and the 17 economic areas mainly corresponding to CMSA's, each economic area is named for the metropolitan area or city that is the node of its largest CEA and that is usually, but not always, the largest metropolitan area or city in the economic area. The name of each economic area includes each State that contains counties in that economic area.

Note: The following "BEA" Codes were created by the AAR/ALK processing team in order to maintain uniformity in this data field. These Codes are NOT recognized by the Department of Commerce.

- 173 Newfoundland
- 174 Nova Scotia
- 175 Prince Edward Island
- 176 New Brunswick
- 177 Quebec
- 178 Ontario
- 179 Manitoba
- 180 Saskatchewan
- 181 Alberta
- 182 British Columbia
- 183 Yukon/Northwest Territories
- 184 Puerto Rico
- 185 Mexico

Surface Transportation Codes (BEA County Listing)

Table 4-5. Surface Transportation Codes (BEA County Listing)

BEA	COUNTY	ST	BEA	COUNTY	ST	BEA	COUNTY	ST
001	AROOSTOOK	ME	003	BELKNAP	NH	003	ORANGE	VT
001	HANCOCK	ME	003	BRISTOL	MA	003	PLYMOUTH	MA
001	KENNEBEC	ME	003	BRISTOL	RI	003	PROVIDENCE	RI
001	PENOBSCOT	ME	003	CARROLL	NH	003	ROCKINGHAM	NH
001	PISCATAQUIS	ME	003	CHESHIRE	NH	003	STRAFFORD	NH
001	SOMERSET	ME	003	COOS	NH	003	SUFFOLK	MA
001	WALDO	ME	003	DUKES	MA	003	SULLIVAN	NH
001	WASHINGTON	ME	003	ESSEX	MA	003	WASHINGTON	RI
002	ANDROSCOGGIN	ME	003	ESSEX	VT	003	WINDHAM	VT
002	CUMBERLAND	ME	003	GRAFTON	NH	003	WINDSOR	VT
002	FRANKLIN	ME	003	HILLSBORO	NH	003	WORCESTER	MA
002	KNOX	ME	003	KENT	RI	004	ADDISON	VT
002	LINCOLN	ME	003	MERRIMACK	NH	004	CALEDONIA	VT
002	OXFORD	ME	003	MIDDLESEX	MA	004	CHITTENDEN	VT
002	SAGADAHOC	ME	003	NANTUCKET	MA	004	CLINTON	NY
002	YORK	ME	003	NEWPORT	RI	004	ESSEX	NY
003	BARNSTABLE	MA	003	NORFOLK	MA	004	FRANKLIN	NY



BEA	COUNTY	ST	BEA	COUNTY	ST	BEA	COUNTY	ST
004	FRANKLIN	VT	009	ELK	PA	010	WYOMING	PA
004	GRAND ISLE	VT	009	HUNTINGDON	PA	011	ADAMS	PA
004	LAMOILLE	VT	009	JEFFERSON	PA	011	CUMBERLAND	PA
004	ORLEANS	VT	009	MIFFLIN	PA	011	DAUPHIN	PA
004	RUTLAND	VT	009	SOMERSET	PA	011	JUNIATA	PA
004	WASHINGTON	VT	010	BENNINGTON	VT	011	LEBANON	PA
005	ALBANY	NY	010	BERGEN	NJ	011	PERRY	PA
005	COLUMBIA	NY	010	BERKSHIRE	MA	011	YORK	PA
005	FULTON	NY	010	BRONX	NY	011	ATLANTIC	NJ
005	GREENE	NY	010	CARBON	PA	012	BERKS	PA
005	HAMILTON	NY	010	CLINTON	PA	012	BUCKS	PA
005	MONTGOMERY	NY	010	COLUMBIA	PA PA	012	BURLINGTON	NJ
005		NY	010			012		
	RENSSELAER			DUTCHESS	NY		CAMDEN MAY	NJ
005	SARATOGA	NY	010	ESSEX	NJ	012	CAPE MAY	NJ
005	SCHENECTADY	NY	010	FAIRFIELD	CT	012	CECIL	MD
005	SCHOHARIE	NY	010	FRANKLIN	MA	012	CHESTER	PA
005	WARREN	NY	010	HAMPDEN	MA	012	CUMBERLAND	NJ
005	WASHINGTON	NY	010	HAMPSHIRE	MA	012	DELAWARE	PA
006	BROOME	NY	010	HARTFORD	CT	012	GLOUCESTER	NJ
006	CAYUGA	NY	010	HUDSON	NJ	012	KENT	DE
006	CHENANGO	NY	010	HUNTERDON	NJ	012	LANCASTER	PA
006	CORTLAND	NY	010	KINGS	NY	012	MONTGOMERY	PA
006	DELAWARE	NY	010	LACKAWANNA	PA	012	NEW CASTLE	DE
006	HERKIMER	NY	010	LEHIGH	PA	012	PHILADELPHIA	PA
006	JEFFERSON	NY	010	LITCHFIELD	CT	012	SALEM	NJ
006	LEWIS	NY	010	LUZERNE	PA	012	SCHUYLKILL	PA
006	MADISON	NY	010	LYCOMING	PA	013	ALLEGANY	MD
006	ONEIDA	NY	010	MERCER	NJ	013	ANNE ARUNDEL	MD
006	ONONDAGA	NY	010	MIDDLESEX	CT	013	ARLINGTON	VA
006	OSWEGO	NY	010	MIDDLESEX	NJ	013	BALT CITY	MD
006	OTSEGO	NY	010	MONMOUTH	NJ	013	BALTIMORE	MD
006	SCHUYLER	NY	010	MONROE	PA	013	BERKELEY	WV
006	ST LAWRENCE	NY	010	MONTOUR	PA	013	CALVERT	MD
006	SUSQUEHANNA	PA	010	MORRIS	NJ	013	CAROLINE	MD
006	TIOGA	NY	010	NASSAU	NY	013	CAROLINE	VA
006	TOMPKINS	NY	010	NEW HAVEN	CT	013	CARROLL	MD
007	BRADFORD	PA	010	NEW LONDON	CT	013	CHARLES	MD
007	CHEMUNG	NY	010	NEW YORK	NY	013	CLARKE	VA
007	GENESEE	NY	010	NORTHAMPTON	PA	013	CULPEPER	VA
007	LIVINGSTON	NY	010	NORTHUMBERLAN	PA	013	DIST OF COLUMBIA	DC
007	MONROE	NY	010	OCEAN	NJ	013	DORCHESTER	MD
007	ONTARIO	NY	010	ORANGE	NY	013	FAIRFAX	VA
007	ORLEANS	NY	010	PASSAIC	NJ	013	FAUQUIER	VA
007	SENECA	NY	010	PIKE	PA	013	FRANKLIN	PA
007	STEUBEN	NY	010	PUTNAM	NY	013	FREDERICK	MD
007	TIOGA	PA	010	QUEENS	NY	013	FREDERICK	VA
007	WAYNE	NY	010	RICHMOND	NY	013	FULTON	PA
007	WYOMING	NY	010	ROCKLAND	NY	013	GARRETT	MD
007	YATES	NY	010	SNYDER	PA	013	GRANT	WV
008	ALLEGANY	NY	010	SOMERSET	NJ	013	HAMPSHIRE	WV
008	CATTARAUGUS	NY	010	SUFFOLK	NY	013	HARDY	WV
008	CHAUTAUOUA	NY	010	SULLIVAN	NY	013	HARFORD	MD
008	ERIE	NY	010	SULLIVAN	PA	013	HOWARD	MD
008	MCKEAN	PA	010	SUSSEX	NJ	013	JEFFERSON	WV
008	NIAGARA	NY	010	TOLLAND	CT	013	KENT	MD
008	POTTER	PA	010	ULSTER	NY	013	KING GEORGE	VA
009	BEDFORD	PA	010	UNION	NJ	013	LOUDON	VA
009	BLAIR	PA	010	UNION	PA	013	MADISON	VA
009	CAMBRIA	PA	010	WARREN	NJ	013	MINERAL	WV
009	CAMERON	PA	010	WAYNE	PA	013	MONTGOMERY	MD
009	CENTRE	PA PA	010	WESTCHESTER	NY	013	MORGAN	WV
009	CLEARFIELD	PA PA	010	WINDHAM	CT	013	ORANGE	w v VA
009	CHEWKI TEHN	ΓA	010	AA TIADIIWIA	CI	0 T 2	OVANGE	٧A



DEA	COLINARY	ST	DEV	COLINTY	CT	DEA	COLINTY	ST
BEA 013	COUNTY PAGE	VA	BEA 017	COUNTY ALLEGHANY	ST NC	BEA 020	COUNTY ISLE OF WIGHT	VA
013	PRINCE GEORGE	MD	017	AMHERST	VA	020	JAMES CITY	VA
013	PRINCE WILLIA	VA	017	APPOMATTOX	VA	020	MATHEWS	VA
013	QUEEN ANNES	MD	017	BEDFORD	VA	020	NEWPORT NEWS	VA
013	RANDOLPH	WV	017	BOTETOURT	VA	020	NORFOLK	VA
013	RAPPAHANNOCK	VA	017	CAMPBELL	VA	020	PASQUOTANK	NC
013	SAINT MARYS	MD	017	CARROLL	VA	020	PERQUIMANS	NC
013	SHENANDOAH	VA	017	CRAIG	VA	020	SOUTHAMPTON	VA
013	SPOTSYLVANIA	VA	017	FLOYD	VA	020	SUFFOLK	VA
013	STAFFORD	VA	017	FRANKLIN	VA	020	SURRY	VA
013	TALBOT	MD	017	GILES	VA	020	VIRGINIA BCH	VA
013	TUCKER	VW	017	GRAYSON	AV	020	YORK	VA
013 013	WARREN WASHINGTON	VA MD	017 017	HALIFAX MONROE	VA WV	021 021	BEAUFORT CARTERET	NC NC
013	WESTMORELAND	VA	017	MONTGOMERY	VA	021	CRAVEN	NC
013	ACCOMACK	VA	017	PULASKI	VA	021	DARE	NC
014	NORTHAMPTON	VA	017	ROANOKE	VA	021	DUPLIN	NC
014	SOMERSET	MD	017	WYTHE	VA	021	GREENE	NC
014	SUSSEX	DE	018	ALAMANCE	NC	021	HYDE	NC
014	WICOMICO	MD	018	CASWELL	NC	021	JONES	NC
014	WORCESTER	MD	018	DAVIDSON	NC	021	LENOIR	NC
015	ALBEMARLE	VA	018	DAVIE	NC	021	MARTIN	NC
015	AMELIA	VA	018	FORSYTH	NC	021	ONSLOW	NC
015	BRUNSWICK	VA	018	GUILFORD	NC	021	PAMLICO	NC
015	BUCKINGHAM	VA	018	HENRY	VA	021	PITT	NC
015	CHARLES CITY	VA	018	MONTGOMERY	NC	021	TYRRELL	NC
015	CHARLOTTE	VA	018	MOORE	NC	021	WASHINGTON	NC
015 015	CHESTERFIELD CUMBERLAND	VA VA	018 018	PATRICK PITTSYLVANIA	VA VA	021 022	WAYNE BLADEN	NC NC
015	DINWIDDIE	VA VA	018	RANDOLPH	NC	022	CUMBERLAND	NC NC
015	ESSEX	VA VA	018	RICHMOND	NC	022	HOKE	NC
015	FLUVANNA	VA	018	ROCKINGHAM	NC	022	ROBESON	NC
015	GOOCHLAND	VA	018	STOKES	NC	022	SCOTLAND	NC
015	GREENE	VA	018	SURRY	NC	023	ANSON	NC
015	GREENSVILLE	VA	018	WILKES	NC	023	CABARRUS	NC
015	HANOVER	VA	018	YADKIN	NC	023	CHESTER	SC
015	HENRICO	VA	019	CHATHAM	NC	023	CHESTERFIELD	SC
015	KING > QUEEN	VA	019	DURHAM	NC	023	CLEVELAND	NC
015	KING WILLIAM	VA	019	EDGECOMBE	NC	023	GASTON	NC
015	LANCASTER	VA	019	FRANKLIN	NC	023	IREDELL	NC
015	LOUISA	VA	019	GRANVILLE	NC	023	LANCASTER	SC
015	LUNENBURG	VA	019	HALIFAX	NC	023	LINCOLN	NC
015 015	MECKLENBURG MIDDLESEX	VA VA	019 019	HARNETT JOHNSTON	NC NC	023 023	MARLBORO MECKLENBURG	SC NC
015	NELSON	VA VA	019	LEE	NC	023	ROWAN	NC
015	NEW KENT	VA	019	NASH	NC	023	RUTHERFORD	NC
015	NORTHUMBERLAN	VA	019	NORTHAMPTON	NC	023	STANLY	NC
015	NOTTOWAY	VA	019	ORANGE	NC	023	UNION	NC
015	POWHATAN	VA	019	PERSON	NC	023	YORK	SC
015	PRINCE EDWARD	VA	019	SAMPSON	NC	024	CALHOUN	SC
015	PRINCE GEORGE	VA	019	VANCE	NC	024	CLARENDON	SC
015	RICHMOND	VA	019	WAKE	NC	024	FAIRFIELD	SC
015	SUSSEX	VA	019	WARREN	NC	024	KERSHAW	SC
016	ALLEGHANY	VA	019	WILSON	NC	024	LEE	SC
016	AUGUSTA	VA	020	BERTIE	NC	024	LEXINGTON	SC
016	BATH	VA	020	CAMDEN	NC	024	NEWBERRY	SC
016	GREENBRIER	WV	020	CHOWAN	NC	024	ORANGEBURG	SC
016 016	HIGHLAND	VA WV	020 020	CURRITUCK	NC NC	024	RICHLAND	SC
016	PENDLETON POCAHONTAS	WV WV	020	GATES GLOUCESTER	NC VA	024 024	SALUDA SUMTER	SC SC
016	ROCKBRIDGE	w v VA	020	HAMPTON	VA VA	024	BRUNSWICK	NC
016	ROCKINGHAM	VA	020	HERTFORD	NC	025	COLUMBUS	NC
0 _ 0			1 220		110	525		1.0



ע ש ט	COLINERY	CTT	ר ש כו	COLINITY	CT	חדיא	COLINITY	CITT
BEA 025	COUNTY DARLINGTON	ST SC	BEA 029	COUNTY NASSAU	ST FL	BEA 036	COUNTY GENEVA	ST AL
025	DILLON	SC	029	PIERCE	GA	036	HENRY	AL
025	FLORENCE	SC	029	PUTNAM	FL	036	HOLMES	FL
025	GEORGETOWN	SC	029	SAINT JOHNS	FL	036	HOUSTON	AL
025	HORRY	SC	029	SUWANNEE	${ t FL}$	036	QUITMAN	GA
025	MARION	SC	029	UNION	${ t FL}$	036	WASHINGTON	FL
025	NEW HANOVER	NC	029	WARE	GA	037	BAKER	GA
025	PENDER	NC	030	BREVARD	${ t FL}$	037	BEN HILL	GA
025	WILLIAMSBURG	SC	030	CITRUS	FL	037	BERRIEN	GA
026	BERKELEY	SC	030	FLAGLER	FL	037	BROOKS	GA
026	CHARLESTON	SC	030	HARDEE	FL	037	CALHOUN	GA
026	COLLETON	SC	030	HIGHLANDS	FL	037	CLAY	GA
026	DORCHESTER	SC	030	LAKE	FL	037	COLQUITT	GA
027 027	AIKEN ALLENDALE	SC SC	030 030	MARION ORANGE	FL FL	037 037	COOK DOUGHERTY	GA GA
027	BAMBERG	SC	030	OSCEOLA	FL	037	ECHOLS	GA GA
027	BARNWELL	SC	030	POLK	FL	037	IRWIN	GA GA
027	BURKE	GA	030	SEMINOLE	FL	037	LANIER	GA
027	COLUMBIA	GA	030	SUMTER	FL	037	LEE	GA
027	EDGEFIELD	SC	030	VOLUSIA	FL	037	LOWNDES	GA
027	GLASCOCK	GA	031	BROWARD	FL	037	MITCHELL	GA
027	JEFFERSON	GA	031	DADE	FL	037	RANDOLPH	GA
027	JENKINS	GA	031	GLADES	FL	037	TERRELL	GA
027	LINCOLN	GA	031	HENDRY	${ t FL}$	037	TIFT	GA
027	MCDUFFIE	GA	031	INDIAN RIVER	FL	037	TURNER	GA
027	RICHMOND	GA	031	MARTIN	${ t FL}$	037	WORTH	GA
027	WARREN	GA	031	MONROE	${ t FL}$	038	APPLING	GA
027	WILKES	GA	031	OKEECHOBEE	${ t FL}$	038	BALDWIN	GA
028	BEAUFORT	SC	031	PALM BEACH	FL	038	BIBB	GA
028	BRYAN	GA	031	SAINT LUCIEN	${ t FL}$	038	BLECKLEY	GA
028	BULLOCH	GA	032	COLLIER	${ t FL}$	038	CRAWFORD	GA
028	CANDLER	GA	032	LEE	${ t FL}$	038	CRISP	GA
028	CHATHAM	GA	033	CHARLOTTE	FL	038	DODGE	GA
028	EFFINGHAM	GA	033	DE SOTO	${ t FL}$	038	DOOLY	GA
028	EVANS	GA	033	MANATEE	${ m FL}$	038	EMANUEL	GA
028	HAMPTON	SC	033	SARASOTA	${ m FL}$	038	HANCOCK	GA
028	JASPER	SC	034	HERNANDO	${ t FL}$	038	HOUSTON	GA
028	LIBERTY	GA	034	HILLSBOROUGH	FL	038	JEFF DAVIS	GA
028	LONG	GA	034	PASCO	FL	038	JOHNSON	GA
028	SCREVEN	GA	034	PINELLAS	FL	038	JONES	GA
028	TATTNALL	GA GA	035	BAY	FL	038	LAURENS	GA
028	WAYNE	_	035	CALHOUN	FL	038	MACON	GA
029 029	ALACHUA ATKINSON	FL GA	035 035	DECATUR EARLY	GA GA	038 038	MONROE MONTGOMERY	GA GA
029	BACON	GA GA	035	FRANKLIN	FL	038	PEACH	GA GA
029	BAKER	FL	035	GADSDEN	FL	038	PULASKI	GA
029	BRADFORD	FL	035	GRADY	GA	038	PUTNAM	GA
029	BRANTLEY	GA	035	GULF	FL	038	SCHLEY	GA
029	CAMDEN	GA	035	JACKSON	FL	038	SUMTER	GA
029	CHARLTON	GA	035	JEFFERSON	FL	038	TAYLOR	GA
029	CLAY	${ t FL}$	035	LEON	FL	038	TELFAIR	GA
029	CLINCH	GA	035	LIBERTY	${ t FL}$	038	TOOMBS	GA
029	COFFEE	GA	035	MADISON	${ t FL}$	038	TREUTLEN	GA
029	COLUMBIA	${ t FL}$	035	MILLER	GA	038	TWIGGS	GA
029	DIXIE	${ t FL}$	035	SEMINOLE	GA	038	WASHINGTON	GA
029	DUVAL	${ t FL}$	035	TAYLOR	FL	038	WHEELER	GA
029	GILCHRIST	${ t FL}$	035	THOMAS	GA	038	WILCOX	GA
029	GLYNN	GA	035	WAKULLA	FL	038	WILKINSON	GA
029	HAMILTON	${ t FL}$	036	BARBOUR	AL	039	CHATTAHOOCHEE	GA
029	LAFAYETTE	${ t FL}$	036	COFFEE	AL	039	CLAY	AL
029	LEVY	FL	036	COVINGTON	AL 	039	COOSA	AL
029	MCINTOSH	GA	036	DALE	AL	039	HARRIS	GA



BEA	COUNTY	ST	BEA	COUNTY	ST	BEA	COUNTY	ST
039	LEE	AL	040	RANDOLPH	AL	045	HAWKINS	TN
039	MACON	AL	040	ROCKDALE	GA	045	SCOTT	VA
039	MARION	GA	040	SPALDING	GA	045	SMYTH	VA
039	MUSCOGEE	GA	040	STEPHENS	GA	045	SULLIVAN	TN
039	RUSSELL	AL	040	TALBOT	GA	045	UNICOI	TN
039	STEWART	GA	040	TALIAFERRO	GA	045	WASHINGTON	TN
039	TALLAPOOSA	AL	040	TOWNS	GA	045	WASHINGTON	VA
039	WEBSTER	GA	040	TROUP	GA	046	ALEXANDER	NC
040	BANKS	GA	040	UNION	GA	046	ASHE	NC
040	BARROW	GA	040	UPSON	GA	046	AVERY	NC
040	BARTOW	GA	040	WALTON	GA	046	BURKE	NC
040	BUTTS	GA	040	WHITE	GA	046	CALDWELL	NC
040	CARROLL	GA	040	WHITFIELD	GA	046	CATAWBA	NC
040	CHAMBERS	AL	041	ABBEVILLE	SC	046	JOHNSON	TN
040	CHATTOOGA	GA	041	ANDERSON	SC	046	MCDOWELL	NC
040	CHEROKEE	AL	041	CHEROKEE	SC	046	MITCHELL	NC
040	CHEROKEE	GA	041	GREENVILLE	SC	046	WATAUGA	NC
040	CHEROKEE	NC	041	GREENWOOD	SC	046	YANCEY	NC
040	CLARKE	GA	041	LAURENS	SC	047	ADAIR	KY
040	CLAY	NC	041	MCCORMICK	SC	047	ANDERSON	KY
040	CLAYTON	GA	041	OCONEE	SC	047	BATH	ΚY
040	CLEBURNE	AL	041	PICKENS	SC	047	BELL	KY
040	COBB	GA	041	POLK	NC	047	BLAND	VA
040	COWETA	GA	041	SPARTANBURG	SC	047	BOURBON	KY
040	DAWSON	GA	041	UNION	SC	047	BOYLE	KY
040	DE KALB	GA	042	BUNCOMBE	NC	047	BREATHITT	KY
040	DOUGLAS	GA	042	HAYWOOD	NC	047	BUCHANAN	VA
040	ELBERT	GA	042	HENDERSON	NC	047	CASEY	KY
040	FANNIN	GA	042	JACKSON	NC	047	CLAIBORNE	TN
040	FAYETTE	GA	042	MADISON	NC	047	CLARK	KY
040	FLOYD	GA	042	SWAIN	NC	047	CLAY	KY
040	FORSYTH	GA	042	TRANSYLVANIA	NC	047	CLINTON	KY
040	FRANKLIN	GA	043	BLEDSOE	TN	047	DICKENSON	VA
040	FULTON	GA	043	BRADLEY	TN	047	ESTILL	KY
040	GILMER GORDON	GA	043	CATOOSA	GA	047	FAYETTE	KY
040 040		GA NC	043 043	DADE	GA TN	047 047	FLEMING	KY
040	GRAHAM GREENE		043	HAMILTON		047	FLOYD	KY
040	GWINNETT	GA GA	043	MARION MCMINN	TN TN	047	FRANKLIN GARRARD	KY KY
040	HABERSHAM	GA GA	043	MEIGS	TN	047	GREEN	KY
040	HALL	GA	043	MONROE	TN	047	HARLAN	KY
040	HARALSON	GA	043	POLK	TN	047	HARRISON	KY
040	HART	GA	043	RHEA	TN	047	JACKSON	KY
040	HEARD	GA	043	SEQUATCHIE	TN	047	JESSAMINE	KY
040	HENRY	GA	043	WALKER	GA	047	JOHNSON	KY
040	JACKSON	GA	044	ANDERSON	TN	047	KNOTT	KY
040	JASPER	GA	044	BLOUNT	TN	047	KNOX	KY
040	LAMAR	GA	044	CAMPBELL	TN	047	LAUREL	KY
040	LUMPKIN	GA	044	COCKE	TN	047	LAWRENCE	KY
040	MACON	NC	044	GRAINGER	TN	047	LEE	KY
040	MADISON	GA	044	HAMBLEN	TN	047	LEE	VA
040	MERIWETHER	GA	044	HANCOCK	TN	047	LESLIE	KY
040	MORGAN	GA	044	JEFFERSON	TN	047	LETCHER	KY
040	MURRAY	GA	044	KNOX	TN	047	LINCOLN	KY
040	NEWTON	GA	044	LOUDON	TN	047	MADISON	KY
040	OCONEE	GA	044	MORGAN	TN	047	MAGOFFIN	KY
040	OGLETHORPE	GA	044	ROANE	TN	047	MARTIN	KY
040	PAULDING	GA	044	SCOTT	TN	047	MCCREARY	KY
040	PICKENS	GA	044	SEVIER	TN	047	MCDOWELL	WV
040	PIKE	GA	044	UNION	TN	047	MENIFEE	KY
040	POLK	GA	045	CARTER	TN	047	MERCER	KY
040	RABUN	GA	045	GREENE	TN	047	MERCER	WV



DEA	COLDIENT	C/FI	DEA	COLDIENT	CIT!	D = 3	COLDIENT	CIT.
BEA 047	COUNTY MINGO	ST WV	BEA 049	COUNTY	ST OH	BEA 053	COUNTY	ST
047	MONTGOMERY	w v KY	049	CLINTON DEARBORN	IN	053	DODDRIDGE FAYETTE	WV PA
047	MORGAN	KY	049	FRANKLIN	IN	053	GREENE	PA
047	NICHOLAS	KY	049	GALLATIN	KY	053	HARRISON	WV
047	OWEN	KY	049	GRANT	KY	053	INDIANA	PA
047	OWSLEY	KY	049	HAMILTON	ОН	053	LAWRENCE	PA
047	PERRY	KY	049	HIGHLAND	ОН	053	LEWIS	WV
047	PIKE	KY	049	KENTON	KY	053	MARION	WV
047	POWELL	KY	049	LEWIS	KY	053	MONONGALIA	WV
047	PULASKI	KY	049	MASON	KY	053	PRESTON	WV
047	ROBERTSON	KY	049	OHIO	IN	053	TAYLOR	WV
047	ROCKCASTLE	KY	049	PENDLETON	KY	053	UPSHUR	WV
047	ROWAN	KY	049	RIPLEY	IN	053	WASHINGTON	PA
047	RUSSELL	KY	049	SWITZERLAND	IN	053	WESTMORELAND	PA
047	RUSSELL	VA	049	WARREN	OH	054	CLARION	PA
047	SCOTT	KY	050	CHAMPAIGN	OH	054	CRAWFORD	PA
047	TAYLOR	KY	050	CLARK	OH	054	ERIE	PA
047	TAZEWELL	VA	050	DARKE	OH	054	FOREST	PA
047	WAYNE	KY	050	GREENE	OH	054	VENANGO	PA
047 047	WHITLEY WISE	KY VA	050 050	MIAMI MONTGOMERY	OH OH	054 055	WARREN ASHLAND	PA OH
047	WOLFE	VA KY	050	PREBLE	OH	055	ASHTABULA	OH
047	WOODFORD	KY	050	SHELBY	OH	055	CARROLL	OH
048	BOONE	WV	051	ATHENS	OH	055	COLUMBIANA	OH
048	BOYD	KY	051	COSHOCTON	OH	055	CRAWFORD	OH
048	BRAXTON	WV	051	DELAWARE	OH	055	CUYAHOGA	OH
048	CABELL	WV	051	FAIRFIELD	OH	055	ERIE	OH
048	CALHOUN	WV	051	FAYETTE	OH	055	GEAUGA	OH
048	CARTER	KY	051	FRANKLIN	ОН	055	HARRISON	OH
048	CLAY	WV	051	GUERNSEY	OH	055	HOLMES	OH
048	ELLIOTT	KY	051	HOCKING	OH	055	HURON	OH
048	FAYETTE	WV	051	JACKSON	OH	055	LAKE	OH
048	GALLIA	OH	051	KNOX	OH	055	LORAIN	OH
048	GILMER	WV	051	LICKING	OH	055	MAHONING	OH
048	GREENUP	KY	051	LOGAN	OH	055	MEDINA	OH
048	JACKSON	WV	051	MADISON	OH	055	MERCER	PA
048	KANAWHA	WV	051	MARION	OH	055	PORTAGE	OH
048	LAWRENCE	OH	051	MORGAN	OH	055	RICHLAND	OH
048	LINCOLN	WV	051	MORROW	OH	055	STARK	OH
048	LOGAN	WV	051	MUSKINGUM	OH	055	SUMMIT	OH
048 048	MASON MEIGS	WV OH	051 051	NOBLE PERRY	OH OH	055 055	TRUMBULL TUSCARAWAS	OH OH
048	NICHOLAS	WV	051	PICKAWAY	OH	055	WAYNE	OH
048	PLEASANTS	WV	051	PIKE	OH	056	ALLEN	OH
048	PUTNAM	WV	051	ROSS	OH	056	AUGLAIZE	OH
048	RALEIGH	WV	051	SCIOTO	OH	056	DEFIANCE	OH
048	RITCHIE	WV	051	UNION	OH	056	FULTON	OH
048	ROANE	WV	051	VINTON	ОН	056	HANCOCK	OH
048	SUMMERS	WV	052	BELMONT	OH	056	HARDIN	OH
048	WASHINGTON	OH	052	BROOKE	WV	056	HENRY	OH
048	WAYNE	WV	052	HANCOCK	WV	056	LUCAS	OH
048	WEBSTER	WV	052	JEFFERSON	OH	056	MERCER	OH
048	WIRT	WV	052	MARSHALL	WV	056	OTTAWA	OH
048	WOOD	WV	052	MONROE	OH	056	PAULDING	OH
048	WYOMING	WV	052	OHIO	WV	056	PUTNAM	OH
049	ADAMS	OH	052	TYLER	WV	056	SANDUSKY	OH
049	BOONE	KY	052	WETZEL	WV	056	SENECA	OH
049	BRACKEN	KY	053	ALLEGHENY	PA	056	VAN WERT	OH
049	BROWN	OH	053	ARMSTRONG	PA	056	WILLIAMS	OH
049 049	BUTLER CAMPBELL	OH KY	053 053	BARBOUR BEAVER	WV PA	056 056	WOOD WYANDOT	OH OH
049	CLERMONT	OH	053	BUTLER	PA PA	056	ALCONA	MI
しせり	CTITIVIONI	ОП	1 000	THEK	PA	007	VICOINY	IvI⊥



	GOLDIEN	C.T.		COLDIENT	C.F.		COLLIER	C.F.
BEA	COUNTY	ST	BEA	COUNTY	ST	BEA	COUNTY	ST
057 057	ARENAC	MI	059	SHAWANO	WI	064	LIVINGSTON	IL
057	BAY CLARE	MI MI	060 060	CALUMET	WI	064	MCHENRY	IL
057	CLINTON	MI	060	OUTAGAMIE WAUPACA	WI WI	064 064	MCLEAN NEWTON	IL IN
057	EATON	MI	060	WAUSHARA	WI	064	OGLE	IL
057	GENESEE	MI	060	WINNEBAGO	WI	064	PORTER	IN
057	GLADWIN	MI	061	ANTRIM	MI	064	PUTNAM	IL
057	GRATIOT	MI	061	BENZIE	MI	064	ROCK	WI
057	HILLSDALE	MI	061	GRAND TRAVERS	MI	064	STEPHENSON	IL
057	HURON	MI	061	KALKASKA	MI	064	WILL	IL
057	INGHAM	MI	061	LAKE	MI	064	WINNEBAGO	IL
057	IOSCO	MI	061	LEELANAU	MI	065	BERRIEN	MI
057	ISABELLA	MI	061	MANISTEE	MI	065	CASS	MI
057	JACKSON	MI	061	MASON	MI	065	ELKHART	IN
057	LAPEER	MI	061	MISSAUKEE	MI	065	FULTON	IN
057	LENAWEE	MI	061	OSCEOLA	MI	065	KOSCIUSKO	IN
057	LIVINGSTON	MI	061	WEXFORD	MI	065	LAGRANGE	IN
057	MACOMB	MΙ	062	ALLEGAN	MI	065	MARSHALL	IN
057	MIDLAND	MΙ	062	BARRY	MI	065	PULASKI	IN
057	MONROE	MI	062	BRANCH	MI	065	SAINT JOSEPH	MΙ
057	OAKLAND	MI	062	CALHOUN	MI	065	ST JOSEPH	IN
057	OGEMAW	MI	062	IONIA	MI	065	STARKE	IN
057	SAGINAW	MI	062	KALAMAZOO	MI	066	ADAMS	IN
057	SAINT CLAIR	MI	062	KENT	MI	066	ALLEN	IN
057	SANILAC	MI	062	MECOSTA	MI	066	BLACKFORD	IN
057	SHIAWASSEE	ΜI	062	MONTCALM	MI	066	DE KALB	IN
057	TUSCOLA	MI	062	MUSKEGON	MI	066	GRANT	IN
057	WASHTENAW	MI	062	NEWAYGO	MI	066	HUNTINGTON	IN
057	WAYNE	ΜI	062	OCEANA	MI	066	JAY	IN
058	ALPENA	MΙ	062	OTTAWA	MI	066	NOBLE	IN
058	CHARLEVOIX	MI	062	VAN BUREN	MI	066	STEUBEN	IN
058	CHEBOYGAN	ΜI	063	DODGE	WI	066	WABASH	IN
058	CHIPPEWA	ΜI	063	FOND DU LAC	WI	066	WELLS	IN
058	CRAWFORD	MI	063	GREEN LAKE	WI	066	WHITLEY	IN
058	EMMET	MI	063	JEFFERSON	WI	067	BARTHOLOMEW	IN
058	LUCE	MI	063	MANITOWOC	WI	067	BENTON	IN
058	MACKINAC	MΙ	063	MILWAUKEE	WI	067	BOONE	IN
058	MONTMORENCY	MI	063	OZAUKEE	WI	067	BROWN	IN
058	OSCODA	MI	063	RACINE	WI	067	CARROLL	IN
058	OTSEGO	MΙ	063	SHEBOYGAN	WI	067	CASS	IN
058	PRESQUE ISLE	MΙ	063	WALWORTH	WI	067	CLARK	$_{ m IL}$
058	ROSCOMMON	MI	063	WASHINGTON	WI	067	CLAY	IN
059	ALGER	MΙ	063	WAUKESHA	WI	067	CLINTON	IN
059	BARAGA	MI	064	BOONE	IL	067	DECATUR	IN
059	BROWN	WI	064	BUREAU	IL	067	DELAWARE	IN
059	DELTA	MΙ	064	CARROLL	IL	067	FAYETTE	IN
059	DICKINSON	MI	064	COOK	IL	067	FOUNTAIN	IN
059	DOOR	WI	064	DE KALB	IL	067	GREENE	IN
059	FLORENCE	WI	064	DE WITT	IL	067	HAMILTON	IN
059	GOGEBIC	MI	064	DU PAGE	IL	067	HANCOCK	IN
059	HOUGHTON	MI	064	GRUNDY	IL	067	HENDRICKS	IN
059	IRON	MI	064	IROQUOIS	IL	067	HENRY	IN
059	IRON	WI	064	JASPER	IN	067	HOWARD	IN
059	KEWAUNEE	WI	064	KANE	IL	067	JACKSON	IN
059	KEWEENAW	MI	064	KANKAKEE	IL	067	JENNINGS	IN
059	MARINETTE	WI	064	KENDALL	IL	067	JOHNSON	IN
059	MARQUETTE	MI	064	KENOSHA	WI	067	LAWRENCE	IN
059	MENOMINEE	MI	064	LA PORTE	IN	067	MADISON	IN
059	MENOMINEE	WI	064	LA SALLE	IL	067	MARION	IN
059	OCONTO	WI	064	LAKE	IL	067	MIAMI	IN
059	ONTONAGON	MI	064	LAKE	IN	067	MONROE	IN
059	SCHOOLCRAFT	MI	064	LEE	$_{ m IL}$	067	MONTGOMERY	IN



BEA	COUNTY	ST	BEA	COUNTY	ST	BEA	COUNTY	ST
067	MORGAN	IN	070	CARROLL	KY	071	SMITH	TN
067	ORANGE	IN	070	CLARK	IN	071	STEWART	TN
067	OKANGE	IN	070	CRAWFORD	IN	071	SUMNER	TN
067	PARKE	IN	070	FLOYD	IN	071	TODD	KY
067	PUTNAM	IN	070	GRAYSON	KY	071	TRIGG	KY
	-							
067	RANDOLPH	IN	070	HARDIN	KY	071	TROUSDALE	TN
067	RUSH	IN	070	HARRISON	IN	071	VAN BUREN	TN
067	SHELBY	IN	070	HENRY	KY	071	WARREN	KY
067	SULLIVAN	IN	070	JEFFERSON	IN	071	WARREN	TN
067	TIPPECANOE	IN	070	JEFFERSON	KY	071	WAYNE	TN
067	TIPTON	IN	070	LARUE	KY	071	WHITE	TN
067	UNION	IN	070	MARION	KY	071	WILLIAMSON	TN
067	VERMILLION	IN	070	MEADE	KY	071	WILSON	TN
067	VIGO	IN	070	NELSON	KY	072	BALLARD	KY
067	WARREN	IN	070	OLDHAM	KY	072	CALDWELL	KY
067	WAYNE	IN	070	SCOTT	IN	072	CALLOWAY	KY
067	WHITE	IN	070	SHELBY	KY	072	CARLISLE	KY
068	CHAMPAIGN	$_{ m IL}$	070	SPENCER	KY	072	GRAVES	KY
068	CLAY	$_{ m IL}$	070	TRIMBLE	KY	072	LIVINGSTON	KY
068	COLES	IL	070	WASHINGTON	IN	072	LYON	KY
068	CUMBERLAND	IL	070	WASHINGTON	KY	072	MARSHALL	KY
068	DOUGLAS	IL	071	ALLEN	KY	072	MASSAC	IL
068	EDGAR	IL	071	BARREN	KY	072	MCCRACKEN	KY
068	EFFINGHAM	IL	071	BEDFORD	TN	073	BENTON	MS
068	FAYETTE	IL	071	BUTLER	KY	073	BENTON	TN
068	FORD	IL	071	CANNON	TN	073	CARROLL	TN
068	JASPER	IL	071	CHEATHAM	TN	073	CHESTER	TN
068	MACON	IL	071	CHRISTIAN	KY	073	CRITTENDEN	AR
068	MOULTRIE	IL	071	CLAY	TN	073	CROCKETT	TN
068	PIATT	IL	071	COFFEE	TN	073	CROSS	AR
068	SHELBY	IL	071	CUMBERLAND	KY	073	DE SOTO	MS
068	VERMILION	$_{ m IL}$	071	CUMBERLAND	TN	073	DECATUR	TN
069	CRAWFORD	IL	071	DAVIDSON	TN	073	DYER	TN
069	CRITTENDEN	KY	071	DEKALB	TN	073	FAYETTE	TN
069	DAVIESS	IN	071	DICKSON	TN	073	FULTON	KY
069	DAVIESS	KY	071	EDMONSON	KY	073	GIBSON	TN
069	DUBOIS	IN	071	FENTRESS	TN	073	HARDEMAN	TN
069	EDWARDS	IL	071	FRANKLIN	TN	073	HAYWOOD	TN
069	GIBSON	IN	071	GILES	TN	073	HENDERSON	TN
069	HANCOCK	KY	071	GRUNDY	TN	073	HENRY	TN
069	HENDERSON	KY	071	HART	KY	073	HICKMAN	KY
069	HOPKINS	KY	071	HICKMAN	TN	073	LAFAYETTE	MS
069	KNOX	IN	071	HOUSTON	TN	073	LAKE	TN
069	LAWRENCE	IL	071	HUMPHREYS	TN	073	LAUDERDALE	TN
069	MARTIN	IN	071	JACKSON	TN	073	LEE	AR
069	MCLEAN	KY	071	LAWRENCE	TN	073	MADISON	TN
069	MUHLENBERG	KY	071	LEWIS	TN	073	MARSHALL	MS
069	OHIO	KY	071	LOGAN	KY	073	OBION	TN
069	PERRY	IN	071	MACON	TN	073	PANOLA	MS
069	PIKE	IN	071	MARSHALL	TN	073	PHILLIPS	AR
069	POSEY	IN	071	MAURY	TN	073	QUITMAN	MS
069	RICHLAND	IL	071	METCALFE	KY	073	SHELBY	TN
069	SPENCER	IN	071	MONROE	KY	073	ST FRANCIS	AR
069	UNION	KY	071	MONTGOMERY	TN	073	TATE	MS
069	VANDERBURGH	IN	071	MOORE	TN	073	TIPTON	TN
069		IL	071		TN	073		
069	WABASH	IN	071	OVERTON	TN	073	TUNICA	MS TN
069	WARRICK	IL	071	PERRY	TN	073	WEAKLEY	
069	WAYNE	KY	071	PICKETT	TN	073	YALOBUSHA COLBERT	MS AL
	WEBSTER			PUTNAM				
069	WHITE	IL	071	ROBERTSON	TN	074	DE KALB	AL
070	BRECKINRIDGE	KY	071	RUTHERFORD	TN	074	ETOWAH	AL
070	BULLITT	KY	071	SIMPSON	KY	074	FRANKLIN	AL



BEA	COUNTY	ST	BEA	COUNTY	ST	BEA	COUNTY	ST
074	JACKSON	AL	077	KEMPER	MS	082	HANCOCK	MS
074	LAUDERDALE	AL	077	LAMAR	MS	082	HARRISON	MS
074	LAWRENCE	AL	077	LAUDERDALE	MS	082	JACKSON	MS
074	LIMESTONE	AL	077	LAWRENCE	MS	082	STONE	MS
074	LINCOLN	TN	077	LEAKE	MS	083	JEFFERSON	LA
074	MADISON	AL	077	LINCOLN	MS	083	LAFOURCHE	LA
074	MARSHALL	AL	077	MADISON	LA	083	ORLEANS	LA
074	MORGAN	AL	077	MADISON	MS	083	PEARL RIVER	MS
075	ALCORN	MS	077	MARENGO	AL	083	PLAQUEMINES	LA
075		MS	077	MARION	MS	083		LA
075	CALHOUN						ST BERNARD	
	CHICKASAW	MS	077	NESHOBA	MS	083	ST CHARLES	LA
075	CHOCTAW	MS	077	NEWTON	MS	083	ST JAMES	LA
075	CLAY	MS	077	PERRY	MS	083	ST JOHN	LA
075	GRENADA	MS	077	PIKE	MS	083	ST TAMMANY	LA
075	HARDIN	TN	077	RANKIN	MS	083	TANGIPAHOA	LA
075	ITAWAMBA	MS	077	SCOTT	MS	083	TERREBONNE	LA
075	LAMAR	AL	077	SIMPSON	MS	083	WASHINGTON	LA
075	LEE	MS	077	SMITH	MS	084	ASCENSION	LA
075	LOWNDES	MS	077	SUMTER	AL	084	ASSUMPTION	LA
075	MCNAIRY	TN	077	TENSAS	LA	084	E BATON ROUGE	LA
075	MONROE	MS	077	WALTHALL	MS	084	EAST FELICIAN	LA
075	MONTGOMERY	MS	077	WARREN	MS	084	IBERVILLE	LA
075	NOXUBEE	MS	077	WAYNE	MS	084	LIVINGSTON	LA
075	OKTIBBEHA	MS	077	YAZOO	MS	084	POINTE COUPEE	LA
075	PICKENS	AL	078	BIBB	AL	084	ST HELENA	LA
075	PONTOTOC	MS	078	BLOUNT	AL	084	W BATON ROUGE	LA
075	PRENTISS	MS	078	CALHOUN	AL	084	WEST FELICIAN	LA
075	TIPPAH	MS	078	CHILTON	AL	084	WILKINSON	MS
075	TISHOMINGO	MS	078	CULLMAN	AL	085	ACADIA	LA
075	UNION	MS	078	FAYETTE	AL	085	EVANGELINE	LA
075	WEBSTER	MS	078	HALE	AL	085	IBERIA	LA
075	WINSTON	MS	078	JEFFERSON	AL	085	LAFAYETTE	LA
076	BOLIVAR	MS	078	MARION	AL	085	ST LANDRY	LA
076	CARROLL	MS	078	SHELBY	AL	085	ST MARTIN	LA
076	COAHOMA	MS	078	ST CLAIR	AL	085	ST MARY	LA
076	HUMPHREYS	MS	078	TALLADEGA	AL	085	VERMILION	LA
076	ISSAQUENA	MS	078	TUSCALOOSA	AL	086	ALLEN	LA
076	LEFLORE	MS	078	WALKER	AL	086	AVOYELLES	LA
076	SHARKEY	MS	078	WINSTON	AL	086	BEAUREGARD	LA
076	SUNFLOWER	MS	079	AUTAUGA	AL	086	CALCASIEU	LA
076	TALLAHATCHIE	MS	079	BULLOCK	AL	086	CAMERON	LA
076	WASHINGTON	MS	079	BUTLER	AL	086	GRANT	LA
077	ADAMS	MS	079	CRENSHAW	AL	086	JEFF DAVIS	LA
077		MS	079	DALLAS	AL	086	LA SALLE	LA
077	AMITE ATTALA	MS	079	ELMORE	AL	086	RAPIDES	LA
077		LA	079		AL	086		LA
077	CATAHOULA	AL	079	LOWNDES	AL	087	VERNON	
	CHOCTAW			MONTGOMERY			HARDIN	TX
077	CLAIBORNE	MS	079	PERRY	AL	087	JASPER	TX
077	CLARKE	MS	079	PIKE	AL	087	JEFFERSON	TX
077	CONCORDIA	LA	080	BALDWIN	AL	087	NEWTON	TX
077	COPIAH	MS	080	CLARKE	AL	087	ORANGE	TX
077	COVINGTON	MS	080	CONECUH	AL	087	TYLER	TX
077	FORREST	MS	080	ESCAMBIA	AL	088	BIENVILLE	LA
077	FRANKLIN	MS	080	MOBILE	AL	880	BOSSIER	LA
077	GREENE	AL	080	MONROE	AL	088	CADDO	LA
077	GREENE	MS	080	WASHINGTON	AL	088	CLAIBORNE	LA
077	HINDS	MS	080	WILCOX	AL 	088	COLUMBIA	AR
077	HOLMES	MS	081	ESCAMBIA	FL 	088	DE SOTO	LA
077	JASPER	MS	081	OKALOOSA	FL	088	LAFAYETTE	AR
077	JEFFERSON	MS	081	SANTA ROSA	FL	880	NATCHITOCHES	LA
077	JEFFERSON DAV	MS	081	WALTON	FL	088	RED RIVER	LA
077	JONES	MS	082	GEORGE	MS	880	SABINE	LA



DEA	COLINERY	CIT	ר ש כו	COLINITIN	CIT	ר בי ע	COLINITY	CIT
BEA 088	COUNTY WEBSTER	ST LA	BEA 091	COUNTY FRANKLIN	ST AR	BEA 096	COUNTY CLINTON	ST IL
088	WINN	LA	091	HASKELL	OK	096	CRAWFORD	MO
089	CALDWELL	LA	091	LATIMER	OK	096	FRANKLIN	IL
089	EAST CARROLL	LA	091	LE FLORE	OK	096	FRANKLIN	MO
089	FRANKLIN	LA	091	LOGAN	AR	096	GALLATIN	IL
089	JACKSON	LA	091	SCOTT	AR	096	GASCONADE	MO
089	LINCOLN	LA	091	SEBASTIAN	AR	096	HAMILTON	$_{ m IL}$
089	MOREHOUSE	LA	091	SEQUOYAH	OK	096	HARDIN	$_{ m IL}$
089	OUACHITA	LA	092	ADAIR	OK	096	IRON	MO
089	RICHLAND	LA	092	BENTON	AR	096	JACKSON	$_{ m IL}$
089	UNION	LA	092	DELAWARE	OK	096	JEFFERSON	IL
089	WEST CARROLL	LA	092	MADISON	AR	096	JEFFERSON	MO
090 090	ARKANSAS ASHLEY	AR AR	092 092	MCDONALD WASHINGTON	MO AR	096 096	JERSEY JOHNSON	$_{\rm IL}^{}$
090	BAXTER	AR	092	BARTON	MO	096	LINCOLN	MO
090	BOONE	AR	093	CHEROKEE	KS	096	MACOUPIN	IL
090	BRADLEY	AR	093	CRAWFORD	KS	096	MADISON	IL
090	CALHOUN	AR	093	JASPER	MO	096	MADISON	MO
090	CARROLL	AR	093	NEWTON	MO	096	MARION	IL
090	CHICOT	AR	093	OTTAWA	OK	096	MISSISSIPPI	MO
090	CLARK	AR	094	BARRY	MO	096	MONROE	IL
090	CLEBURNE	AR	094	CAMDEN	MO	096	MONTGOMERY	MO
090	CLEVELAND	AR	094	CHRISTIAN	MO	096	NEW MADRID	MO
090	CONWAY	AR	094	DADE	MO	096	PERRY	$_{ m IL}$
090	DALLAS	AR	094	DALLAS	MO	096	PERRY	MO
090	DESHA	AR	094	DENT	MO	096	PIKE	MO
090	DREW	AR	094	DOUGLAS	MO	096	POPE	IL
090 090	FAULKNER FULTON	AR AR	094 094	GREENE HICKORY	MO MO	096 096	PULASKI RANDOLPH	$_{\rm IL}^{}$
090	GARLAND	AR AR	094	HOWELL	MO	096	REYNOLDS	MO
090	GRANT	AR	094	LACLEDE	MO	096	RIPLEY	MO
090	HEMPSTEAD	AR	094	LAWRENCE	MO	096	SALINE	IL
090	HOT SPRING	AR	094	MARIES	MO	096	SCOTT	MO
090	HOWARD	AR	094	MILLER	MO	096	ST CHARLES	MO
090	INDEPENDENCE	AR	094	MORGAN	MO	096	ST CLAIR	$_{ m IL}$
090	IZARD	AR	094	OREGON	MO	096	ST FRANCOIS	MO
090	JACKSON	AR	094	OZARK	MO	096	ST LOUIS	MO
090	JEFFERSON	AR	094	PHELPS	MO	096	ST LOUIS CITY	MO
090	JOHNSON	AR	094	POLK	MO	096	STE GENEVIEVE	MO
090	LINCOLN	AR	094	PULASKI	MO	096	STODDARD	MO
090	LONOKE	AR	094	SHANNON	MO	096	UNION	IL
090	MARION	AR	094	STONE	MO	096	WARREN	MO
090 090	MONROE MONTGOMERY	AR AR	094 094	TANEY TEXAS	MO MO	096 096	WASHINGTON WASHINGTON	IL MO
090	NEVADA	AR	094	WEBSTER	MO	096	WAYNE	MO
090	NEWTON	AR	094	WRIGHT	MO	096	WILLIAMSON	IL
090	OUACHITA	AR	095	CLAY	AR	097	ADAMS	IL
090	PERRY	AR	095	CRAIGHEAD	AR	097	BROWN	IL
090	PIKE	AR	095	DUNKLIN	MO	097	CASS	IL
090	POPE	AR	095	GREENE	AR	097	CHRISTIAN	$_{ m IL}$
090	PRAIRIE	AR	095	LAWRENCE	AR	097	GREENE	IL
090	PULASKI	AR	095	MISSISSIPPI	AR	097	LEWIS	MO
090	SALINE	AR	095	PEMISCOT	MO	097	LOGAN	$_{ m IL}$
090	SEARCY	AR	095	POINSETT	AR	097	MARION	MO
090	SHARP	AR	095	RANDOLPH	AR	097	MENARD	IL
090	STONE	AR	096	ALEXANDER	IL	097	MONTGOMERY	IL
090	UNION	AR	096	BOLLINGER	MO	097	MORGAN	IL
090 090	VAN BUREN	AR	096 096	BOND	IL MO	097 097	PIKE	IL MO
090	WHITE WOODRUFF	AR AR	096	BUTLER CALHOUN	MO IL	097	RALLS SANGAMON	MO IL
090	YELL	AR AR	096	CALHOUN CAPE GIRARDEA	MO	097	SCHUYLER	IL
091	CRAWFORD	AR	096	CARTER	MO	097	SCOTT	IL



BEA	COUNTY	ST	BEA	COUNTY	ST	BEA	COUNTY	ST
098	AUDRAIN	MO	100	BLACK HAWK	IA	100	WRIGHT	IA
098	BOONE	MO	100	BOONE	IA	101	FULTON	IL
098	CALLAWAY	MO	100	BREMER	IA	101	KNOX	IL
098	COLE	MO	100	BUCHANAN	IA	101	MARSHALL	IL
098	COOPER	MO	100	BUENA VISTA	IA	101	MASON	IL
098	HOWARD	MO	100	BUTLER	IA	101	MCDONOUGH	IL
098	MONITEAU	MO	100	CALHOUN	IA	101	PEORIA	IL
098	MONROE	MO	100	CARROLL	IA	101	STARK	IL
098	OSAGE	MO	100	CERRO GORDO	IA	101	TAZEWELL	IL
098	RANDOLPH	MO	100	CHICKASAW	IA	101	WARREN	IL
098	SHELBY	MO	100	CLARK	MO	101	WOODFORD	IL
098	ADAIR	MO MO	100	CLARK	MO IA	101	CEDAR	IA
099	ANDERSON	KS	100	CLARRE	IA	102	CLINTON	IA
099	ANDREW	MO	100	CRAWFORD	IA	102	HENRY	IL
099	ATCHISON	KS	100	DALLAS	IA	102	LOUISA	IA
099	BATES	MO	100	DAVIS	IA	102		IL
099	BENTON	MO MO	100	DECATUR	IA	102	MERCER MUSCATINE	IA
099	BOURBON	KS	100	DES MOINES	IA	102	ROCK ISLAND	IL
099	BUCHANAN	MO	100	DICKINSON	IA	102	SCOTT	IA
099	CALDWELL	MO	100	EMMET	IA	102	WHITESIDE	IL
099	CARROLL	MO MO	100	FAYETTE	IA	102	BENTON	IA
099	CASS		100					
099		MO		FLOYD	IA	103	IOWA	IA
099	CEDAR	MO	100 100	FRANKLIN	IA	103	JOHNSON	IA
099	CHARITON CLAY	MO MO	100	GREENE GRUNDY	IA IA	103 103	JONES	IA IA
099		MO MO	100		IA	103	LINN	
099	CLINTON		100	GUTHRIE HAMILTON	IA		WASHINGTON	IA
099	DAVIESS	MO		-		104	ADAMS	IW
099	DE KALB	MO	100	HANCOCK	IA	104	ALLAMAKEE	IA
099	DONIPHAN	KS KS	100 100	HANCOCK HARDIN	IL IA	104 104	CLAYTON	IA WI
099	DOUGLAS FRANKLIN	KS KS	100	HENDERSON	IL	104	COLUMBIA CRAWFORD	WI
099	GENTRY	MO	100	HENRY	IA	104	DANE	WI
099		MO MO	100	HUMBOLDT	IA	104	DELAWARE	WI IA
099	GRUNDY HARRISON	MO MO	100	JASPER	IA	104	DUBUQUE	IA
099	HENRY	MO	100	JEFFERSON	IA	104	GRANT	WI
099	HOLT	MO	100	KEOKUK	IA	104	GREEN	WI
099	JACKSON	MO	100	KOSSUTH	IA	104	IOWA	WI
099	JOHNSON	KS	100	LEE	IA	104	JACKSON	IA
099	JOHNSON	MO	100	LUCAS	IA	104	JO DAVIESS	IL
099	KNOX	MO	100	MADISON	IA	104	JUNEAU	WI
099	LAFAYETTE	MO	100	MAHASKA	IA	104	LAFAYETTE	WI
099	LEAVENWORTH	KS	100	MARION	IA	104	MARQUETTE	WI
099	LINN	KS	100	MARSHALL	IA		RICHLAND	WI
099	LINN	MO	100	MITCHELL	IA	104	SAUK	WI
099	LIVINGSTON	MO	100	MONROE	IA	105	HOUSTON	MN
099	MACON	MO	100	PALO ALTO	IA	105	JACKSON	WI
099	MERCER	MO	100	POCAHONTAS	IA	105	LA CROSSE	WI
099	MIAMI	KS	100	POLK	IA	105	MONROE	WI
099	NODAWAY	MO	100	POWESHIEK	IA	105	TREMPEALEAU	WI
099	PETTIS	MO	100	RINGGOLD	IA	105	VERNON	WI
099	PLATTE	MO	100	SAC	IA	106	BUFFALO	WI
099	PUTNAM	MO	100	SCOTLAND	MO	106	DODGE	MN
099	RAY	MO	100	STORY	IA	106	FILLMORE	MN
099	SALINE	MO	100	TAMA	IA	106	HOWARD	IA
099	SCHUYLER	MO	100	UNION	IA	106	MOWER	MN
099	ST CLAIR	MO	100	VAN BUREN	IA	106	OLMSTED	MN
099	SULLIVAN	MO	100	WAPELLO	IA	106	WABASHA	MN
099	VERNON	MO	100	WARREN	IA	106	WINNESHIEK	IA
099	WORTH	MO	100	WAYNE	IA	106	WINONA	MN
099	WYANDOTTE	KS	100	WEBSTER	IA	107	AITKIN	MN
100	ADAIR	IA	100	WINNEBAGO	IA	107	ANOKA	MN
100	APPANOOSE	IA	100	WORTH	IA	107	BARRON	WI
		J			· ·			



DEA	COLINTY	СTT	DEA	COLINITY	СTT	DEA	COUNTY	ST
BEA 107	COUNTY BELTRAMI	ST MN	BEA 107	COUNTY WASHBURN	ST WI	BEA 112	COUNTY	ND
107	BENTON	MN	107	WASHINGTON	MN	112	LOGAN	ND
107	BLUE EARTH	MN	107	WATONWAN	MN	112	MCINTOSH	ND
107	BROWN	MN	107	WRIGHT	MN	112	MCLEAN	ND
107	BURNETT	WI	107	YELLOW MED	MN	112	MERCER	ND
107	CARVER	MN	108	ASHLAND	WI	112	MORTON	ND
107	CASS	MN	108	BAYFIELD	WI	112	OLIVER	ND
107	CHIPPEWA	MN	108	CLARK	WI	112	SIOUX	ND
107	CHIPPEWA	WI	108	FOREST	WI	112	SLOPE	ND
107	CHISAGO	MN	108	LANGLADE	WI	112	STARK	ND
107	CLEARWATER	MN	108	LINCOLN	WI	112	WIBAUX	MT
107	COTTONWOOD	MN	108	MARATHON	WI	113	BARNES	ND
107 107	CROW WING DAKOTA	MN MN	108 108	ONEIDA PORTAGE	WI WI	113 113	BECKER CASS	MN ND
107	DOUGLAS	MN	108	PRICE	WI	113	CLAY	MN
107	DUNN	WI	108	TAYLOR	WI	113	DICKEY	ND
107	EAU CLAIRE	WI	108	VILAS	WI	113	FOSTER	ND
107	FARIBAULT	MN	108	WOOD	WI	113	GRIGGS	ND
107	FREEBORN	MN	109	CARLTON	MN	113	LA MOURE	ND
107	GOODHUE	MN	109	COOK	MN	113	MAHNOMEN	MN
107	GRANT	MN	109	DOUGLAS	WI	113	NORMAN	MN
107	HENNEPIN	MN	109	ITASCA	MN	113	OTTER TAIL	MN
107	HUBBARD	MN	109	KOOCHICHING	MN	113	PIERCE	ND
107	ISANTI	MN	109	LAKE	MN	113	RANSOM	ND
107	JACKSON	MN	109	ST LOUIS	MN	113	RICHLAND	ND
107	KANABEC	MN	110	BENSON	ND	113	SARGENT	ND
107	KANDIYOHI	MN	110	CAVALIER	ND	113	SHERIDAN	ND
107	LAC QUI PARLE	MN	110	EDDY	ND	113	STUTSMAN	ND
107	LE SUEUR	MN	110	GRAND FORKS	ND	113	WELLS	ND
107	LINCOLN	MN	110	KITTSON	MN	113	WILKIN	MN
107	LYON	MN	110	LAKE IN WOODS	MN	114	BROWN	SD
107	MARTIN	MN	110	MARSHALL	MN	114	CAMPBELL	SD
107	MCLEOD	MN	110	NELSON	ND	114	DAY	SD
107 107	MEEKER	MN	110	PEMBINA	ND MN	114	DEWEY	SD
107	MILLE LACS MORRISON	MN MN	110 110	PENNINGTON POLK	MN MN	114 114	EDMUNDS FAULK	SD SD
107	MURRAY	MN	110	RAMSEY	ND	114	MARSHALL	SD
107	NICOLLET	MN	110	RED LAKE	MN	114	MCPHERSON	SD
107	NOBLES	MN	110	ROLETTE	ND	114	POTTER	SD
107	OSCEOLA	IA	110	ROSEAU	MN	114	SPINK	SD
107	PEPIN	WI	110	STEELE	ND	114	WALWORTH	SD
107	PIERCE	WI	110	TOWNER	ND	114	ZIEBACH	SD
107	PINE	MN	110	TRAILL	ND	115	ADAMS	ND
107	POLK	WI	110	WALSH	ND	115	BENNETT	SD
107	POPE	MN	111	BOTTINEAU	ND	115	BUTTE	SD
107	RAMSEY	MN	111	BURKE	ND	115	CARTER	MT
107	REDWOOD	MN	111	DIVIDE	ND	115	CHERRY	NE
107	RENVILLE	MN	111	MCHENRY	ND	115	CUSTER	SD
107	RICE	MN	111	MCKENZIE	ND	115	FALL RIVER	SD
107	RUSK	WI	111	MOUNTRAIL	ND	115	GRANT	NE
107	SAWYER	WI	111	RENVILLE	ND	115	HAAKON	SD
107	SCOTT	MN	111	WARD	ND	115	HARDING	SD
107	SHERBURNE	MN	111	WILLIAMS	ND	115	JACKSON	SD
107	SIBLEY	MN	112	BILLINGS	ND	115	JONES	SD
107	ST CROIX	WI	112	BOWMAN	ND	115	LAWRENCE	SD
107	STEARNS	MN	112	BURLEIGH	ND	115	MEADE	SD
107	STEELE	MN	112	CORSON	SD	115	MELLETTE	SD
107 107	STEVENS	MN	112 112	DUNN	ND ND	115	PENNINGTON	SD
107	SWIFT TODD	MN MN	112	EMMONS GOLDEN VALLEY	ND ND	115 115	PERKINS	SD SD
107	WADENA	MN	112	GRANT	ND ND	115	SHANNON SHERIDAN	NE
107	WASECA	MN	112	HETTINGER	ND ND	115	TODD	SD
10/	111011011	T-TTA	1		עויי	110	1000	טט



DEA	COLDIENT	O.T.	D	COLDINA	C/FI	DHA	COLLEGE	CIT.
BEA 115	COUNTY	ST SD	BEA 118	COUNTY BUTLER	ST	BEA 120	COUNTY NUCKOLLS	ST
116	WASHABAUGH AURORA	SD SD	118	CASS	NE IA	120	PHELPS	NE NE
116	BEADLE	SD	118	CASS	NE	120	RED WILLOW	NE
116	BIG STONE	MN	118	COLFAX	NE	120	ROCK	NE
116	BON HOMME	SD	118	CUMING	NE	120	SHERMAN	NE
116	BROOKINGS	SD	118	DODGE	NE	120	VALLEY	NE
116	BRULE	SD	118	DOUGLAS	NE	120	WEBSTER	NE
116	BUFFALO	SD	118	FREMONT	IA	120	WHEELER	NE
116	CEDAR	NE	118	HARRISON	IA	121	ARTHUR	NE
116	CHARLES MIX	SD	118	MADISON	NE	121	BLAINE	NE
116	CLARK	SD	118	MILLS	IA	121	CHASE	NE
116	CLAY	SD	118	MONTGOMERY	IA	121	DEUEL	NE
116	CODINGTON	SD	118	NANCE	NE	121	GARDEN	NE
116	DAVISON	SD	118	PAGE	IA	121	HOOKER	NE
116	DEUEL	SD	118	PIERCE	NE	121	KEITH	NE
116	DOUGLAS	SD	118	PLATTE	NE	121	LINCOLN	NE
116	GRANT GREGORY	SD	118 118	POLK POTTAWATTAMIE	NE	121	LOGAN	NE
116 116	HAMLIN	SD SD	118	SARPY	IA NE	121 121	MCPHERSON PERKINS	NE NE
116	HAND	SD	118	SAUNDERS	NE NE	121	SEDGWICK	CO
116	HANSON	SD	118	SHELBY	IA	121	THOMAS	NE
116	HUGHES	SD	118	STANTON	NE	122	BARBER	KS
116	HUTCHINSON	SD	118	TAYLOR	IA	122	BARTON	KS
116	HYDE	SD	118	WASHINGTON	NE	122	BEAVER	OK
116	JERAULD	SD	118	WAYNE	NE	122	BUTLER	KS
116	KINGSBURY	SD	119	FILLMORE	NE	122	CIMARRON	OK
116	KNOX	NE	119	GAGE	NE	122	CLARK	KS
116	LAKE	SD	119	JEFFERSON	NE	122	CLOUD	KS
116	LINCOLN	SD	119	JOHNSON	NE	122	COMANCHE	KS
116	LYMAN	SD	119	LANCASTER	NE	122	COWLEY	KS
116	LYON	IA	119	NEMAHA	NE	122	DECATUR	KS
116	MCCOOK	SD	119	OTOE	NE	122	EDWARDS	KS
116	MINER	SD	119	PAWNEE	NE	122	ELK	KS
116 116	MINNEHAHA MOODY	SD SD	119 119	RICHARDSON SALINE	NE NE	122 122	ELLIS ELLSWORTH	KS KS
116	PIPESTONE	MN	119	SEWARD	NE NE	122	FINNEY	KS
116	ROBERTS	SD	119	THAYER	NE	122	FORD	KS
116	ROCK	MN	119	YORK	NE	122	GRAHAM	KS
116	SANBORN	SD	120	ADAMS	NE	122	GRANT	KS
116	STANLEY	SD	120	BOYD	NE	122	GRAY	KS
116	SULLY	SD	120	BROWN	NE	122	GREELEY	KS
116	TRAVERSE	MN	120	BUFFALO	NE	122	GREENWOOD	KS
116	TRIPP	SD	120	CLAY	NE	122	HAMILTON	KS
116	TURNER	SD	120	CUSTER	NE	122	HARPER	KS
116	YANKTON	SD	120	DAWSON	NE	122	HARVEY	KS
117	CHEROKEE	IA	120	FRANKLIN	NE	122	HASKELL	KS
117	DAKOTA	NE	120	FRONTIER	NE	122	HODGEMAN	KS
117	DIXON	NE	120	FURNAS	NE	122	JEWELL	KS
117 117	IDA	IA	120	GARFIELD	NE	122 122	KEARNY	KS
117	MONONA O BRIEN	IA IA	120 120	GOSPER GREELEY	NE NE	122	KINGMAN KIOWA	KS KS
117	PLYMOUTH	IA	120	HALL	NE	122	LANE	KS
117	SIOUX	IA	120	HAMILTON	NE	122	LINCOLN	KS
117	THURSTON	NE	120	HARLAN	NE	122	MARION	KS
117	UNION	SD	120	HAYES	NE	122	MCPHERSON	KS
117	WOODBURY	IA	120	HITCHCOCK	NE	122	MEADE	KS
118	ADAMS	IA	120	HOLT	NE	122	MITCHELL	KS
118	ANTELOPE	NE	120	HOWARD	NE	122	MORTON	KS
118	ATCHISON	MO	120	KEARNEY	NE	122	NESS	KS
118	AUDUBON	IA	120	KEYAPAHA	NE	122	NORTON	KS
118	BOONE	NE	120	LOUP	NE	122	OSBORNE	KS
118	BURT	NE	120	MERRICK	NE	122	OTTAWA	KS



BEA	COUNTY	ST	BEA	COUNTY	ST	BEA	COUNTY	ST
122	PAWNEE	KS	124	WASHINGTON	OK	127	COMANCHE	TX
122	PHILLIPS	KS	124	WILSON	KS	127	COOKE	TX
122	PRATT	KS	124	WOODSON	KS	127	CORYELL	TX
122	RAWLINS	KS	125	ALFALFA	OK	127	DALLAS	TX
122	RENO	KS	125	ATOKA	OK	127	DELTA	TX
122	REPUBLIC	KS	125	BLAINE	OK	127	DENTON	TX
122	RICE	KS	125	CADDO	OK	127	EASTLAND	TX
122	ROOKS	KS	125	CANADIAN	OK	127	ELLIS	TX
122	RUSH	KS	125	CARTER	OK	127	ERATH	TX
122	RUSSELL	KS	125	CLEVELAND	OK	127	FALLS	TX
122	SALINE	KS	125	COAL	OK	127	FANNIN	TX
122	SCOTT	KS	125	COMANCHE	OK	127	FOARD	TX
122	SEDGWICK	KS	125	COTTON	OK	127	FRANKLIN	TX
122 122	SEWARD	KS	125	GARFIELD	OK	127 127	GRAYSON	TX
122	SMITH STAFFORD	KS KS	125 125	GARVIN GRADY	OK OK	127	GREGG HAMILTON	TX TX
122	STANTON	KS KS	125	GRANT	OK OK	127	HARDEMAN	TX
122	STEVENS	KS	125	HUGHES	OK	127	HARRISON	TX
122	SUMNER	KS	125	JEFFERSON	OK	127	HENDERSON	TX
122	TEXAS	OK	125	JOHNSTON	OK	127	HILL	TX
122	TREGO	KS	125	KINGFISHER	OK	127	HOOD	TX
122	WICHITA	KS	125	LINCOLN	OK	127	HOPKINS	TX
123	BROWN	KS	125	LOGAN	OK	127	HUNT	TX
123	CHASE	KS	125	LOVE	OK	127	JACK	TX
123	CLAY	KS	125	MAJOR	OK	127	JOHNSON	TX
123	COFFEY	KS	125	MARSHALL	OK	127	KAUFMAN	TX
123	DICKINSON	KS	125	MCCLAIN	OK	127	LAMAR	TX
123	GEARY	KS	125	MURRAY	OK	127	LAMPASAS	TX
123	JACKSON	KS	125	OKFUSKEE	OK	127	LITTLE RIVER	AR
123 123	JEFFERSON LYON	KS KS	125 125	OKLAHOMA PONTOTOC	OK OK	127 127	MARION MCCURTAIN	TX OK
123	MARSHALL	KS	125	POTTAWATOMIE	OK OK	127	MCLENNAN	TX
123	MORRIS	KS	125	SEMINOLE	OK	127	MILLER	AR
123	NEMAHA	KS	125	STEPHENS	OK	127	MILLS	TX
123	OSAGE	KS	125	WOODS	OK	127	MONTAGUE	TX
123	POTTAWATOMIE	KS	126	BECKHAM	OK	127	MORRIS	TX
123	RILEY	KS	126	CUSTER	OK	127	NAVARRO	TX
123	SHAWNEE	KS	126	DEWEY	OK	127	PALO PINTO	TX
123	WABAUNSEE	KS	126	ELLIS	OK	127	PANOLA	TX
123	WASHINGTON	KS	126	GREER	OK	127	PARKER	TX
124	ALLEN	KS	126	HARMON	OK	127	POLK	AR
124	CHAUTAUQUA	KS	126	HARPER	OK	127	PUSHMATAHA	OK
124	CHEROKEE	OK	126	JACKSON	OK	127	RAINS	TX
124 124	CRAIG CREEK	OK OK	126 126	KIOWA ROGER MILLS	OK OK	127 127	RED RIVER ROCKWALL	TX TX
124	KAY	OK OK	126	WASHITA	OK	127	RUSK	TX
124	LABETTE	KS	126	WOODWARD	OK	127	SAN SABA	TX
124	MAYES	OK	127	ANDERSON	TX	127	SEVIER	AR
124	MCINTOSH	OK	127	ARCHER	TX	127	SMITH	TX
124	MONTGOMERY	KS	127	BAYLOR	TX	127	SOMERVELL	TX
124	MUSKOGEE	OK	127	BELL	TX	127	STEPHENS	TX
124	NEOSHO	KS	127	BOSQUE	TX	127	TARRANT	TX
124	NOBLE	OK	127	BOWIE	TX	127	THROCKMORTON	TX
124	NOWATA	OK	127	BROWN	TX	127	TILLMAN	OK
124	OKMULGEE	OK	127	BRYAN	OK	127	TITUS	TX
124	OSAGE	OK	127	CAMP	TX	127	UPSHUR	TX
124 124	PAWNEE PAYNE	OK OK	127 127	CASS CHEROKEE	TX TX	127 127	VAN ZANDT WICHITA	TX TX
124	PITTSBURG	OK OK	127	CHOCTAW	OK	127	WILBARGER	TX
124	ROGERS	OK	127	CLAY	TX	127	WISE	TX
124	TULSA	OK	127	COLEMAN	TX	127	WOOD	TX
124	WAGONER	OK	127	COLLIN	TX	127	YOUNG	TX



ת שוכו	COLINERY	CTT	ר ש כו	COLINITY	CTT	חביא	COLINERY	CIT
BEA 128	COUNTY CALLAHAN	ST TX	BEA 131	COUNTY NACOGDOCHES	ST TX	BEA 135	COUNTY MARTIN	ST TX
128	FISHER	TX	131	POLK	TX	135	MIDLAND	TX
128	HASKELL	TX	131	ROBERTSON	TX	135	PECOS	TX
128	JONES	TX	131	SABINE	TX	135	PRESIDIO	TX
128	KING	TX	131	SAN AUGUSTINE	TX	135	REAGAN	TX
128	KNOX	TX	131	SAN JACINTO	TX	135	REEVES	TX
128	MITCHELL	TX	131	SHELBY	TX	135	TERRELL	TX
128	NOLAN	TX	131	TRINITY	TX	135	UPTON	TX
128	SCURRY	TX	131	VICTORIA	TX	135	WARD	TX
128	SHACKLEFORD	TX	131	WALKER	TX	135	WINKLER	TX
128	STONEWALL	TX	131	WALLER	TX	136	CHAVES	NM
128	TAYLOR	TX	131	WASHINGTON	TX	136	EDDY	NM
129 129	COKE CONCHO	TX TX	131 132	WHARTON ARANSAS	TX TX	136 136	GAINES LEA	TX NM
129	EDWARDS	TX	132	BEE	TX	136	YOAKUM	TX
129	IRION	TX	132	BROOKS	TX	137	BRISCOE	TX
129	KIMBLE	TX	132	DUVAL	TX	137	COCHRAN	TX
129	KINNEY	TX	132	JIM WELLS	TX	137	CROSBY	TX
129	MASON	TX	132	KENEDY	TX	137	DICKENS	TX
129	MCCULLOCH	TX	132	KLEBERG	TX	137	FLOYD	TX
129	MENARD	TX	132	LIVE OAK	TX	137	GARZA	TX
129	RUNNELS	TX	132	MC MULLEN	TX	137	HALE	TX
129	SCHLEICHER	TX	132	NUECES	TX	137	HOCKLEY	TX
129	STERLING	TX	132	REFUGIO	TX	137	KENT	TX
129	SUTTON	TX	132	SAN PATRICIO	TX	137	LAMB	TX
129	TOM GREEN	TX	133	CAMERON	TX	137	LUBBOCK	TX
129	VAL VERDE	TX	133	HIDALGO	TX	137	LYNN	TX
130 130	BASTROP BLANCO	TX TX	133 133	STARR WILLACY	TX TX	137 137	MOTLEY SWISHER	TX TX
130	BURNET	TX	134	ATASCOSA	TX	137	TERRY	TX
130	CALDWELL	TX	134	BANDERA	TX	138	ARMSTRONG	TX
130	HAYS	TX	134	BEXAR	TX	138	BAILEY	TX
130	LEE	TX	134	COMAL	TX	138	CARSON	TX
130	LLANO	TX	134	DIMMIT	TX	138	CASTRO	TX
130	MILAM	TX	134	FRIO	TX	138	CHILDRESS	TX
130	TRAVIS	TX	134	GILLESPIE	TX	138	COLLINGSWORTH	TX
130	WILLIAMSON	TX	134	GONZALES	TX	138	COTTLE	TX
131	ANGELINA	TX	134	GUADALUPE	TX	138	CURRY	MM
131	AUSTIN	TX	134	JIM HOGG	TX	138	DALLAM	TX
131	BRAZORIA	TX	134	KARNES	TX	138	DE BACA	MM
131	BRAZOS	TX	134	KENDALL	TX	138	DEAF SMITH	TX
131	BURLESON	TX	134	KERR	TX	138	DONLEY	TX
131 131	CALHOUN CHAMBERS	TX TX	134 134	LA SALLE MAVERICK	TX TX	138 138	GRAY HALL	TX TX
131	COLORADO	TX	134	MEDINA	TX	138	HANSFORD	TX
131	DE WITT	TX	134	REAL	TX	138	HARDING	NM
131	FAYETTE	TX	134	UVALDE	TX	138	HARTLEY	TX
131	FORT BEND	TX	134	WEBB	TX	138	HEMPHILL	TX
131	FREESTONE	TX	134	WILSON	TX	138	HUTCHINSON	TX
131	GALVESTON	TX	134	ZAPATA	TX	138	LIPSCOMB	TX
131	GOLIAD	TX	134	ZAVALA	TX	138	MOORE	TX
131	GRIMES	TX	135	ANDREWS	TX	138	OCHILTREE	TX
131	HARRIS	TX	135	BORDEN	TX	138	OLDHAM	TX
131	HOUSTON	TX	135	BREWSTER	TX	138	PARMER	TX
131	JACKSON	TX	135	CRANE	TX	138	POTTER	TX
131	LAVACA	TX	135	CROCKETT	TX	138	QUAY	NM
131 131	LEON	TX	135	DAWSON	TX TX	138	RANDALL	TX
131	LIBERTY LIMESTONE	TX TX	135 135	ECTOR GLASS COCK	TX	138 138	ROBERTS ROOSEVELT	TX NM
131	MADISON	TX	135	HOWARD	TX	138	SHERMAN	TX
131	MATAGORDA	TX	135	JEFF DAVIS	TX	138	UNION	NM
131	MONTGOMERY	TX	135	LOVING	TX	138	WHEELER	TX
		ļ		-	ļ			



DEA	COLINEX	CIT	ר יו כו	COLINITRY	CTT	חביא	COLINITY	CIT.
BEA 139	COUNTY GUADALUPE	ST NM	BEA 141	COUNTY ROUTT	ST CO	BEA 144	COUNTY ROSEBUD	ST MT
139	LOS ALAMOS	NM	141	SAN MIGUEL	CO	144	SHERIDAN	MT
139	MORA	NM	141	SHERIDAN	KS	144	SHERIDAN	WY
139	RIO ARRIBA	NM	141	SHERMAN	KS	144	STILLWATER	MT
139	SAN MIGUEL	NM	141	SUMMIT	CO	144	SWEET GRASS	MT
139	SANTA FE	NM	141	TELLER	CO	144	TREASURE	MT
139	TAOS	NM	141	THOMAS	KS	144	VALLEY	MT
140	ALAMOSA	CO	141	WALLACE	KS	144	YELLOWSTONE	MT
140	BACA	CO	141	WASHINGTON	CO	144	YELLOWSTONE P	MT
140	BENT	CO	141	WELD	CO	145	BLAINE	MT
140	CHEYENNE	CO	141	YUMA	CO	145	CASCADE	MT
140	COLFAX	NM	142	BANNER	NE	145	CHOUTEAU	MT
140	CONEJOS	CO	142	BOX BUTTE	NE	145	FERGUS	MT
140	COSTILLA	CO	142	CHEYENNE	NE	145	GLACIER	MT
140	CROWLEY	CO	142	DAWES	NE	145	HILL	MT
140	HUERFANO	CO	142	GOSHEN	WY	145	JUDITH BASIN	MT
140	KIOWA	CO	142	KIMBALL	NE	145	LIBERTY	MT
140	LAS ANIMAS	CO	142	MORRILL	NE	145	MEAGHER	MT
140	MINERAL	CO	142 142	SCOTTS BLUFF	NE	145	PHILLIPS	MT
140 140	OTERO PROWERS	CO CO	143	SIOUX ALBANY	NE WY	145 145	PONDERA TETON	MT MT
140	PUEBLO	CO	143	BEAR LAKE	ID	145	TOOLE	МТ
140	RIO GRANDE	CO	143	CAMPBELL	WY	145	WHEATLAND	МТ
140	SAGUACHE	CO	143	CARBON	WY	146	BEAVERHEAD	MT
141	ADAMS	CO	143	CARIBOU	ID	146	BROADWATER	MT
141	ARAPAHOE	CO	143	CONVERSE	WY	146	DEER LODGE	MT
141	BOULDER	CO	143	CROOK	WY	146	FLATHEAD	MT
141	CHAFFEE	CO	143	DAGGETT	UT	146	GRANITE	MT
141	CHEYENNE	KS	143	FREMONT	WY	146	JEFFERSON	MT
141	CLEAR CREEK	CO	143	HOT SPRINGS	WY	146	LAKE	MT
141	CUSTER	CO	143	LARAMIE	WY	146	LEWIS & CLARK	MT
141	DELTA	CO	143	LINCOLN	WY	146	LINCOLN	MT
141	DENVER	CO	143	NATRONA	WY	146	MINERAL	MT
141	DOUGLAS	CO	143	NIOBRARA	WY	146	MISSOULA	MT
141	DUNDY	NE	143	PLATTE	WY	146	POWELL	MT
141	EAGLE	CO	143	RICH	UT	146	RAVALLI	MT
141	EL PASO	CO	143	SUBLETTE	WY	146	SANDERS	MT
141	ELBERT	CO	143	SWEETWATER	WY	146	SILVER BOW	MT
141	FREMONT	CO	143	UINTA	WY	147	ASOTIN	WA
141	GARFIELD	CO	143	WASHAKIE	WY	147	BENEWAH	ID
141	GILPIN	CO	143 144	WESTON	WY	147 147	BONNER	ID
141	GOVE	KS		BIG HORN	MT		BOUNDARY	ID
141 141	GRAND GUNNISON	CO CO	144 144	BIG HORN CARBON	WY MT	147 147	CLEARWATER FERRY	ID WA
141	HINSDALE	CO	144	CUSTER	MT	147	GARFIELD	WA
141	JACKSON	CO	144	DANIELS	MT	147	IDAHO	ID
141	JEFFERSON	CO	144	DAWSON	MT	147	KOOTENAI	ID
141	KIT CARSON	CO	144	FALLON	MT	147	LATAH	ID
141	LAKE	CO	144	GALLATIN	MT	147	LEWIS	ID
141	LARIMER	CO	144	GARFIELD	MT	147	LINCOLN	WA
141	LINCOLN	CO	144	GOLDEN VALLEY	MT	147	NEZ PERCE	ID
141	LOGAN	CO	144	JOHNSON	WY	147	PEND OREILLE	WA
141	LOGAN	KS	144	MADISON	MT	147	SHOSHONE	ID
141	MESA	CO	144	MCCONE	MT	147	SPOKANE	WA
141	MOFFAT	CO	144	MUSSELSHELL	MT	147	STEVENS	WA
141	MONTROSE	CO	144	PARK	MT	147	WHITMAN	WA
141	MORGAN	CO	144	PARK	WY	148	BANNOCK	ID
141	OURAY	CO	144	PETROLEUM	MT	148	BINGHAM	ID
141	PARK	CO	144	POWDER RIVER	MT	148	BONNEVILLE	ID
141	PHILLIPS	CO	144	PRAIRIE	MT	148	BUTTE	ID
141	PITKIN	CO	144	RICHLAND	MT	148	CLARK	ID
141	RIO BLANCO	CO	144	ROOSEVELT	MT	148	CUSTER	ID



BEA	COUNTY	ST	BEA	COUNTY	ST	BEA	COUNTY	ST
148	FREMONT	ID	152	UINTAH	UT	160	YUMA	AZ
148	JEFFERSON	ID	152	UTAH	UT	161	SAN DIEGO	CA
148	LEMHI	ID	152	WASATCH	UT	162	FRESNO	CA
148	MADISON	ID	152	WAYNE	UT	162	KINGS	CA
148	POWER	ID	152	WEBER	UT	162	MADERA	CA
148	TETON	ID	153	BEAVER	UT	162	TULARE	CA
148	TETON	WY	153	CLARK	NV	163	ALAMEDA	CA
149	BLAINE	ID	153	ESMERALDA	NV	163	CALAVERAS	CA
149	CAMAS	ID	153	GARFIELD	UT	163	CONTRA COSTA	CA
149	CASSIA	ID	153	IRON	UT	163	HUMBOLDT	CA
149	GOODING	ID	153	LINCOLN	NV	163	LAKE	CA
149	JEROME	ID	153	MINERAL	NV	163	MARIN	CA
149	LINCOLN	ID	153	MOHAVE	AZ	163	MARIPOSA	CA
149	MINIDOKA	ID	153	NYE	NV	163	MENDOCINO	CA
149	TWIN FALLS	ID	153	PIUTE	UT	163	MERCED	CA
150	ADA	ID	153	WASHINGTON	UT	163	MONTEREY	CA
150	ADAMS	ID	154	COCONINO	AZ	163	NAPA	CA
150	BOISE	ID	154	KANE	UT	163	SAN BENITO	CA
150 150	CANYON	ID	154 154	NAVAJO SAN JUAN	AZ	163 163	SAN FRANCISCO	CA CA
150	ELMORE GEM	ID ID	154	YAVAPAI	UT AZ	163	SAN JOAQUIN SAN MATEO	CA
150	HARNEY	OR	155	ARCHULETTA	CO	163	SANTA CLARA	CA
150	MALHEUR	OR	155	DOLORES	CO	163	SANTA CLARA SANTA CRUZ	CA
150	OWYHEE	ID	155	LA PLATA	CO	163	SOLANO	CA
150	PAYETTE	ID	155	MONTEZUMA	CO	163	SONOMA	CA
150	VALLEY	ID	155	SAN JUAN	CO	163	STANISLAUS	CA
150	WASHINGTON	ID	155	SAN JUAN	NM	163	TRINITY	CA
151	ALPINE	CA	156	APACHE	AZ	163	TUOLUMNE	CA
151	CHURCHILL	NV	156	BERNALILLO	NM	164	AMADOR	CA
151	DOUGLAS	NV	156	CATRON	NM	164	BUTTE	CA
151	ELKO	NV	156	MCKINLEY	NM	164	COLUSA	CA
151	EUREKA	NV	156	SANDOVAL	NM	164	EL DORADO	CA
151	HUMBOLDT	NV	156	SOCORRO	NM	164	GLENN	CA
151	INYO	CA	156	TORRANCE	NM	164	NEVADA	CA
151	LANDER	NV	156	VALENCIA	NM	164	PLACER	CA
151	LASSEN	CA	157	CULBERSON	TX	164	SACRAMENTO	CA
151	LYON	NV	157	DONA ANA	MM	164	SUTTER	CA
151	MONO	CA	157	EL PASO	TX	164	YOLO	CA
151	ORMSBY	NV	157	HUDSPETH	TX	164	YUBA	CA
151	PERSHING	NV	157	LINCOLN	NM	165	KLAMATH	OR
151 151	PLUMAS SIERRA	CA CA	157 157	OTERO	NM	165 165	MODOC	CA CA
	·=			SIERRA	NM		SHASTA	
151 151	STOREY WASHOE	NV NV	158 158	GILA GRAHAM	AZ AZ	165 165	SISKIYOU TEHAMA	CA CA
151	WHITE PINE	NV	158	GRANT	NM	166	COOS	OR
152	BOX ELDER	UT	158	GREENLEE	AZ	166	CURRY	OR
152	CACHE	UT	158	HIDALGO	NM	166	DEL NORTE	CA
152	CARBON	UT	158	LUNA	NM	166	DOUGLAS	OR
152	DAVIS	UT	158	MARICOPA	AZ	166	JACKSON	OR
152	DUCHESNE	UT	158	PINAL	AZ	166	JOSEPHINE	OR
152	EMERY	UT	159	COCHISE	AZ	166	LANE	OR
152	FRANKLIN	ID	159	PIMA	AZ	167	BENTON	OR
152	GRAND	UT	159	SANTA CRUZ	AZ	167	CLACKAMAS	OR
152	JUAB	UT	160	IMPERIAL	CA	167	CLARK	WA
152	MILLARD	UT	160	KERN	CA	167	CLATSOP	OR
152	MORGAN	UT	160	LOS ANGELES	CA	167	COLUMBIA	OR
152	ONEIDA	ID	160	ORANGE	CA	167	COWLITZ	WA
152	SALT LAKE	UT	160	RIVERSIDE	CA	167	CROOK	OR
152	SANPETE	UT	160	SAN BERNARDIN	CA	167	DESCHUTES	OR
152	SEVIER	UT	160	SAN LUIS OBIS	CA	167	HOOD RIVER	OR
152	SUMMIT	UT	160	SANTA BARBARA	CA	167	JEFFERSON	OR
152	TOOELE	UT	160	VENTURA	CA	167	KLICKITAT	WA



BEA	COUNTY	ST	BEA	COUNTY	ST	BEA	COUNTY	ST
167	LAKE	OR	168	MORROW	OR	170	ISLAND	WA
167	LINCOLN	OR	168	UMATILLA	OR	170	JEFFERSON	WA
167	LINN	OR	168	UNION	OR	170	KING	WA
167	MARION	OR	168	WALLA WALLA	WA	170	KITSAP	WA
167	MULTNOMAH	OR	168	WALLOWA	OR	170	LEWIS	WA
167	POLK	OR	168	WHEELER	OR	170	MASON	WA
167	SHERMAN	OR	169	ADAMS	WA	170	PACIFIC	WA
167	SKAMANIA	WA	169	BENTON	WA	170	PIERCE	WA
167	TILLAMOOK	OR	169	CHELAN	WA	170	SAN JUAN	WA
167	WAHKIAKUM	WA	169	DOUGLAS	WA	170	SKAGIT	WA
167	WASCO	OR	169	FRANKLIN	WA	170	SNOHOMISH	WA
167	WASHINGTON	OR	169	GRANT	WA	170	THURSTON	WA
167	YAMHILL	OR	169	KITTITAS	WA	170	WHATCOM	WA
168	BAKER	OR	169	OKANOGAN	WA	171	ANCHORAGE	AK
168	COLUMBIA	WA	169	YAKIMA	WA	172	HONOLULU	HI
168	GILLIAM	OR	170	CLALLAM	WA			
168	GRANT	OR	170	GRAYS HARBOR	WA			



2009 Surface Transportation Board Public Use Waybill 247-Byte Record Layout

Table 4-6. 247-Byte STB Public Use Waybill File Record Layout

Item	Name	Number of Positions	Form	Columns
1	Waybill Date (mm/dd/yy)	6	N	1–6
2	Accounting Period (mm/yy)	4	N	7–10
3	Number of Carloads	4	N	11–14
4	Car Ownership Code	1	A	15
5	AAR Equipment Type	4	A/N	16–19
6	AAR Mechanical Designation	4	Α	20–23
7	STB Car Type	2	N	24–25
8	TOFC/COFC Service Code	3	A/N	26–28
9	Number of TOFC/COFC Units	4	N	29–32
10	TOFC/COFC Unit Ownership Code	1	A	33
11	TOFC/COFC Unit Type Code	1	A	34
12	Hazardous/Bulk Material in Boxcar	1	A	35
13	Commodity Code (STCC)	5	N	36–40
14	Billed Weight in Tons	7	N	41–47
15	Actual Weight in Tons	7	N	48–54
16	Freight Revenue (\$)	9	N	55–63
17	Transit Charges (\$)	9	N	64–72
18	Miscellaneous Charges (\$)	9	N	73–81
19	Inter/Intra State Code	1	N	82
20	Type of Move	1	N	83
21	All Rail/Intermodal Code	1	N	84
22	Type of Move via Water	1	N	85
23	Transit Code	1	N	86
24	Substituted Truck for Rail Service	1	N	87
25	Rebill Code	1	N	88
26	Estimated Short Line Miles	4	N	89–92
27	Stratum Identification	1	N	93
28	Subsample Code	1	N	94
29	Exact Expansion Factor	5	N	95–99
30	Theoretical Expansion Factor	3	N	100–102
31	Number of Interchanges	1	N	103
32	Origin BEA Area	3	N	104–106
33	Origin Freight Rate Territory	1	N	107
34	Interchange State #1	2	Α	108–109
35	Interchange State #2	2	Α	110–111
36	Interchange State #3	2	Α	112–113
37	Interchange State #4	2	A	114–115
38	Interchange State #5	2	Α	116–117
39	Interchange State #6	2	Α	118–119
40	Interchange State #7	2	Α	120–121
41	Interchange State #8	2	A	122–123
42	Interchange State #9	2	Α	124–125



Item	Name	Number of Positions	Form	Columns
43	Termination BEA Area	3	N	126-128
44	Termination Freight Rate Territory	1	N	129
45	Waybill Reporting Period Length	1	N	130
46	Car Capacity	5	N	131–135
47	Nominal Car Capacity	3	N	136–138
48	Tare Weight of Car	4	N	139–142
49	Outside Length	5	N	143–147
50	Outside Width	4	N	148–151
51	Outside Height	4	N	152–155
52	Extreme Outside Height	4	N	156–159
53	Type of Wheel Bearings and Brakes	1	A	160
54	Number of Axles	1	A/N	161
55	Draft Gear	2	N	162–16
56	Number of Articulated Units	1	A/N	164
57	AAR Error Codes	4	N	165–168
57-A	Blank	46	N	169–214
58	Routing Error Flag	1	A	215
59	Expanded Carloads	6	N	216–221
60	Expanded Tons	9	N	222–230
61	Expanded Freight Revenue	11	N	231–241
62	Expanded Trailer/Container Count	6	N	242-247



2009 Surface Transportation Board Public Use Waybill 247-Byte Record Data Element Descriptions

Table 4-7. 247-Byte STB Public Use Waybill Data Element Descriptions

Field	Description		
1	Waybill Date (Month, Day, Year) (6-digit numeric)		
	The waybill date is the date on which the originating railroad prepares the waybill ¹ .		
2	Accounting Period (Month, Year) (4-digit numeric)		
	The accounting period is the month and year during which the study waybill is entered into the railroad's revenue accounting system. This information is subsequently reflected in the net income statement of the company for the specified account month ¹ .		
3	Number of Carloads (4-digit numeric)		
	The total number of carloads on the sampled waybill ¹ .		
4	Car Ownership Code (1-character alpha)		
	 (P) Privately-owned car (R) Railroad-owned car² 		
5	AAR Equipment Type (4-character alphanumeric)		
	Alpha-numeric code giving a general physical description of the type of equipment ² .		
	(See UMLER Field Descriptions, <u>AAR Equipment Type</u>)		
6	AAR Mechanical Designation (4-character alpha)		
	Mechanical designation is dependent on AAR equipment type ² .		
	(See UMLER Data Specification Manual, <u>Section IX</u>)		
7	STB Car Type (2-digit numeric)		
	The STB car type is inferred from the AAR equipment type, as described in item 5, and corresponds to the line number on STB Form 710 for type of car ⁴ .		
	(See <u>Table 4-9</u> . <u>STB Car Types</u>)		



8 Intermodal (TOFC/COFC) Service Code (3-character alphanumeric, space fill)

The code for the Intermodal Service Code (ISC) must be entered in the first position of the field. If possible, when different ISC's are used during the course of the sampled waybill movement, enter the code for the applicable ISC at termination in the first position of the field, and the code for the applicable ISC at origination in the second position of the field. For example, 'B C' indicates that the TOFC movement started on ISC 20 and terminated on ISC 22.

Note: Three blanks in this field will indicate the movement is not intermodal in nature. 'Unknown' ISCs are indicated by 'X'¹.

Table 4-8. Revised Intermodal Service Plan Code Reporting

Intermodal Service Code	Unit Owner	Service Provided by Carrier	Determination of Charges	STB Alternate Coding
15	Motor/Rail	R-R, Ramp to Ramp	Agreed between Trucker & Rail	A
20	Rail	T-R-T, Door to Door	Truck Competitive Rates	В
22	Rail	T-R, Door to Destination Ramp	Truck Competitive Rates	C
25	Rail	R-R, Ramp to Ramp	Special Mode of Code 20 Rates	D
27	Rail	R-T, Origin Ramp to Door	Truck Competitive Rates	E
40	Steamship/ Stack Operator	T-R-T, Door to Door	Domestic Container Movements Without Prior or Subsequent Waterborne Movement. Applies to U.S./Canada/Mexican Traffic. Equipment Supplied by Stack Operator or Steamship Line.	F
42	Steamship/ Stack Operator	T-R, Door to Destination Ramp	Domestic Container Movements Without Prior or Subsequent Waterborne Movement. Applies to U.S./Canada/Mexican Traffic. Equipment Supplied by Stack Operator or Steamship Line.	G
45	Steamship /Stack Operator	R-R, Ramp to Ramp	Domestic Container Movements Without Prior or Subsequent Waterborne Movement. Applies to U.S./Canada/Mexican Traffic. Equipment Supplied by Stack Operator or Steamship Line.	Н
47	Steamship/ Stack Operator	R-T, Origin Ramp to Door	Domestic Container Movements Without Prior or Subsequent Waterborne Movement. Applies to U.S./Canada/Mexican Traffic. Equipment Supplied by Stack Operator or Steamship Line.	I
60	Patron	T-R-T, Door to Door	Patron Supplied Equipment	K
62	Patron	T-R, Door to Destination Ramp	Patron Supplied Equipment	L
65	Patron	R-R, Ramp to Ramp	Patron Supplied Equipment	M
67	Patron	R-T, Origin Ramp to Door	Patron Supplied Equipment	N
80	Steamship/ Stack Operator	T-R-T, Door to Door	International Shipments With Prior or Subsequent Waterborne Movement. Includes Alaska, Hawaii, Puerto Rico. Equipment Supplied by Stack Operator or Steamship Line.	О
82	Steamship/ Stack Operator	T-R, Door to Destination Ramp	International Shipments With Prior or Subsequent Waterborne Movement. Includes Alaska, Hawaii, Puerto Rico. Equipment Supplied by Stack Operator or Steamship Line.	P
85	Steamship/ Stack Operator	R-R, Ramp to Ramp	International Shipments With Prior or Subsequent Waterborne Movement. Includes Alaska, Hawaii, Puerto Rico. Equipment Supplied by Stack Operator or Steamship Line.	Q
87	Steamship/ Stack Operator	R-T, Origin Ramp to Door	International Shipments With Prior or Subsequent Waterborne Movement. Includes Alaska, Hawaii, Puerto Rico. Equipment Supplied by Stack Operator or Steamship Line.	R
Unknown	Unknown	Unknown	Unknown	X



Field	Description			
9	Number of TOFC/COFC Units (4-digit numeric)			
	The total number of TOFC/COFC units reported on the sampled waybill ¹ .			
10	TOFC/COFC Unit Ownership Code (1-character alpha)			
	 (P) Privately-owned Trailer/Container (R) Railroad-owned Trailer/Container² 			
11	TOFC/COFC Unit Type Code (1-character alpha)			
	(T) TOFC Trailer (C) COFC Container (U) Unknown ²			
12	Hazardous/Bulk Material in Boxcar (1-character alpha)			
	(B) Bulk, non-hazardous material (STCC 50 series), moved in a Boxcar			
	(H) Hazardous material (STCC 49 series) moved in any type of car (blank) neither of the above ⁸			
13	Commodity Code (STCC / non-HAZMAT) (5-digit numeric)			
	The Standard Transportation Commodity Code (STCC) identifies the product designation for the transported commodity. This field includes the first five digits of the seven-digit STCC; however, STCC 19 series commodities are reported only at the 2-digit level. See <u>STCC Headers</u> for list of two to five digit STCC headers ¹ .			
	Note: This field does not include Hazardous materials (series 49xxx) or Bulk materials in Boxcars (series 50xxx). All STCC 49 and 50 series codes have been translated to actual product commodity codes.			
14	Billed Weight in Tons (7-digit numeric)			
	The billed weight of lading, calculated in tons ¹ .			
15	Actual Weight in Tons (7-digit numeric)			
	The actual weight of lading (if provided), calculated in tons ¹ .			
16	Freight Revenue (\$) (9-digit numeric)			
	The total line-haul freight revenue, from origin to destination, shown in dollars ¹ .			
17	Transit Charges (\$) (9-digit numeric)			
	Transit charges, where applicable, shown in dollars ¹ .			



Field	Description			
18	Miscellaneous Charges (\$) (9-digit numeric)			
	The total of all miscellaneous charges (excluding transit charges and freight revenue) shown in dollars ¹ .			
19	Inter/Intra State Code (inferred) (1-digit numeric)			
	Normally, an Intrastate routing is inferred if the origin and destination states are the same. However, an Interstate routing is inferred in cases where the origin and destination stations are within a state but the customary routing exits and re-enters the state. Interstate movements also include import, export, ex-lake and lake cargo movements.			
	 (1) Interstate (2) Intrastate (9) Unknown¹ 			
20	Type of Move (inferred) (1-digit numeric)			
	 (0) Neither import nor export (1) Imported commodity (2) Exported commodity (3) Commodity imported and exported, e.g., land bridge type traffic (9) Unknown¹ 			
21	All Rail/Intermodal Code (1-digit numeric)			
	(1) All Rail			
	(2) Intermodal - a continuous movement involving at least one railroad and another mode.			
	(9) Unknown			
	(X) Not reported on hardcopy waybills ¹ .			



Field Description 22 Type of Move Via Water (inferred) (1-digit numeric) (0)Not a water movement (1) Ex-Lake (from Great Lakes to reporting railroad) (2) Lake Cargo (Rail to Great Lakes) (3) Intercoastal - a continuous movement by U.S. rail which is part of an Atlantic Ocean (or Gulf) and Pacific Ocean movement, in either direction. (4) Coastwise - a continuous movement involving rail at either end of a coastwise movement between ports on the East Coast (including Gulf) or between ports on the West Coast. Inland Waterways - a rail movement in combination with a barge movement (5) on rivers and canals (other than the Great Lakes) that is not considered a part of the rail movement, e.g., rail car ferry. (9) Unknown Not reported on hardcopy waybills¹. (X) 23 **Transit Code** (1-digit numeric) (0)Not a transit movement (1) Transit—indicates that the shipment is the outbound movement from a transit point, where some service has been performed, to the destination point (which can be another transit point). (9) Unknown1 24 **Substituted Truck-for-Rail Service** (1-digit numeric) (0)Not substituted truck-for-rail service (1)Study movement involves substituted truck-for-rail service. (For example, a rail carrier may be authorized by the STB to institute truck for rail service when rail service is abandoned or a track is closed for various reasons.) (9)Unknown (X) Not reported on hardcopy waybills¹. 25 **Rebill Code** (1-digit numeric) (0)local shipment originated—delivered (1) received—delivered (2) received—terminated (3) **26 Estimated Short Line Miles (rounded)** (4-digit numeric) The short line miles (shortest rail distance between origin and destination), rounded up



to the nearest ten miles⁶.

Field	Description				
27	Stratum Identification (1-digit numeric)				
	Carloads per Waybill Sampling Rate (1) MRI 1–2 1 of 40 (2) MRI 3–15 1 of 12 (3) MRI 16–60 1 of 4				
	(4) MRI 61–100 1 of 3 (5) MRI Over 100 1 of 2 (6) Hardcopy 1–5 1 of 100 (7) Hardcopy 6–25 1 of 10 (8) Hardcopy 26 or more 1 of 5 ^{1 or 6}				
28	Subsample Code Number (1-digit numeric)				
	For MRI waybills, this coding (1, 2, 3, or 4) identifies the individual subsamples obtained under the computerized sampling procedure. This field is initialized to a blank for Hardcopy waybills, but a replicate subsample code is added during completion of the master file, using the following formula:				
	ated integer				
	These subsample code numbers are used in a statistical fashion deviation, or accuracy, of any level for the particular sample ⁵ .	to estimate the standard			
29	Exact Expansion Factor (7-digit numeric)				
	The exact expansion factor is calculated for each waybill, according to the formula shown below, and is used to expand the car, ton, trailer/container and revenue statistic to 100% levels. The format of this factor is 'nnn.nn' with an implied decimal point Factor = (Population count / Sample count)				
30	Theoretical Expansion Factor (3-digit numeric)				
	The theoretical expansion factor is the inverse of the sampling rate, as indicated by the Stratum Identification number (item 27), and is used to expand the car, ton, trailer/container and revenue statistics to 100% levels. The format of this factor is an integer value ⁶ .				
31	Number of Interchanges (1-digit numeric)				
	This figure represents the total number of interchanges between	railroads in the route ¹ .			
32	Origin BEA Area (3-digit numeric)				
	The Business Economic Area code for the reported waybill movlocation. (See "Department of Commerce - Bureau of Economic Economic Area Codes" revised for 1997) ⁷	_			



Field Description

33 Origin Freight Rate Territory (1-digit numeric)

The freight rate territory, as defined by the STB, in which the reported waybill movement originated. Freight rate territories are imputed from the freight rate areas, and are coded as follows⁴:

- (0) Cannot be Determined
- (1) Official Territory: Commencing at the eastern terminus of the United States/Canadian boundary on the Atlantic Ocean and proceeding westwardly along the border to the Straits of Mackinac, thence southwestwardly across Lake Michigan to Kewaunee, Wisconsin, thence southward along the shore of Lake Michigan to Manitowoc, Wisconsin, thence southward along the line of the Chicago and North Western Railway to Milwaukee, Wisconsin, thence northwest along the Milwaukee Railway to Rugby Junction, Wisconsin, thence south along the Soo Line to Duplainville, Wisconsin, thence west along the Milwaukee Railway through Montfort Junction, Wisconsin, to Benton, Wisconsin, thence southwest by air line to the intersection of the Wisconsin-Illinois boundary with the Mississippi River, thence south along the Mississippi River to the mouth of the Ohio River, thence eastward along the Ohio to Cincinnati, Ohio, thence eastward along the Chesapeake and Ohio Railway to Kenova, West Virginia, thence eastward along the Norfolk and Western Railway to its intersection with the former Virginian Railway (now Norfolk and Western) west of Roanoke, Virginia, thence east along the former Virginian Railway to Suffolk, Virginia, thence northeast along the Norfolk and Western Railway to Norfolk, Virginia, and then northeastward along the Atlantic Coast to the point of beginning.
- (2) Southern Territory: Commencing at Norfolk, Virginia, and proceeding westwardly along the southern border of Official Territory as described in (1) above, to the mouth of the Ohio River, thence south along the Mississippi River to its mouth, and thence east and north along the Gulf and Atlantic Coast to the point of beginning.
- (3) Western Trunk Line Territory: Commencing at the Straits of Mackinac and following the international boundary northeastward and thence westward to the western boundary of North Dakota, thence south along the North Dakota and South Dakota/Montana line to Sheridan, Wyoming, thence southward along the line of the Burlington system to the Colorado/New Mexico line, thence eastward following the northern boundary of New Mexico, Oklahoma, and Arkansas to the Mississippi River, thence northward along the Mississippi River to the Wisconsin/Illinois line, and thence back to the point of beginning following the northwest boundary of Official Territory, as described in (1) above.



Field Description 33 Origin Freight Rate Territory (1-digit numeric) (cont'd) (4) Southwestern Territory: Commencing at the intersection of the Missouri/Arkansas boundary with the Mississippi River and proceeding westward along the southern boundary of Missouri, Kansas and Colorado to the point where the Santa Fe Railway crosses the Colorado/New Mexico line. thence southward along the Santa Fe Railway to El Paso, Texas, thence following the international boundary to the mouth of the Rio Grande River, thence along the Gulf Coast to the mouth of the Mississippi River, and thence northward along the Mississippi River to the point of beginning. Mountain-Pacific Territory: That portion of the United States which lies west (5) of the western boundaries of Western Trunk Line and Southwestern Territories as described in (3) and (4) above. 34 **Interchange State #1** (2-character alpha) The two-character abbreviation for the state in which the reported waybill's first junction interchange station is located¹. 35 **Interchange State #2** (2-character alpha) The two-character abbreviation for the state in which the reported waybill's second junction interchange station is located¹. 36 **Interchange State #3** (2-character alpha) The two-character abbreviation for the state in which the reported waybill's third junction interchange station is located¹. 37 **Interchange State #4** (2-character alpha) The two-character abbreviation for the state in which the reported waybill's fourth junction interchange station is located¹. 38 **Interchange State #5** (2-character alpha) The two-character abbreviation for the state in which the reported waybill's fifth junction interchange station is located¹. **39 Interchange State #6** (2-character alpha) The two-character abbreviation for the state in which the reported waybill's sixth junction interchange station is located¹. 40 **Interchange State #7** (2-character alpha) The two-character abbreviation for the state in which the reported waybill's seventh junction interchange station is located¹.



Field	Description
41	Interchange State #8 (2-character alpha)
	The two-character abbreviation for the state in which the reported waybill's eighth junction interchange station is located ¹ .
42	Interchange State #9 (2-character alpha)
	The two-character abbreviation for the state in which the reported waybill's ninth junction interchange station is located ¹ .
43	Termination BEA Area (3-digit numeric)
	The Business Economic Area code for the reported waybill movement's termination location. (See <u>Table 4-4</u> and <u>Table 4-5</u> for "Department of Commerce - Bureau of Economic Analysis, Business Economic Area Codes") ⁷
44	Termination Freight Rate Territory (1-digit numeric)
	The freight rate territory, as defined by the STB, in which the reported waybill movement terminated. See Field 33 for full descriptions.
	 (0) Unknown (1) Official Territory (2) Southern Territory (3) Western Trunk Line Territory (4) Southwestern Territory (5) Mountain-Pacific Territory⁴
45	Reporting Period Length (1-digit numeric)
	 (1) Monthly (2) Quarterly¹
46	Car Capacity (5-digit numeric)
	Cubic foot capacity of car (for all equipment types except flat) ² .
	(See UMLER Field Descriptions, <u>Cubic Feet Capacity-Actual</u>)
47	Nominal Capacity (3-digit numeric)
	Numeric capacity, in thousands of pounds, as stenciled on the car and defined in the AAR Interchange Rule 70^2 .
	(See UMLER Field Descriptions, <u>UMLER Nominal Capacity</u>)



Field	Description
48	Tare Weight of Car (4-digit numeric)
	The actual light weight (not an average), in hundredweight, for each car ² .
	(See UMLER Field Descriptions, <u>Tare Weight</u>)
49	Outside Length (5-digit numeric)
	Distance between pulling faces of the couplers in normal position. The first three-digits represent feet. The last 2 digits represent inches, rounded up to the next inch in the case of a fraction. Example: $5 \frac{1}{4}$ " = 6 ".
	(See UMLER Field Descriptions, Outside Dimensions-Length)
50	Outside Width (4-digit numeric)
	Measurement of outside width of car, including attachments projecting to greatest extent. The first two digits represent feet. The last two digits represent inches, rounded up to next inch in the case of a fraction ² .
	(See UMLER Field Descriptions, Outside Dimensions/Upper Eaves Width)
51	Outside Height (4-digit numeric)
	Measurement from top of rail to top of eaves at side of car. The first two digits represent feet. The last two digits represent inches, rounded up to the next inch in the case of a fraction ² .
	(See UMLER Field Descriptions, <u>Upper Eaves-Height</u>)
52	Extreme Outside Height (4-digit numeric)
	Measurement from top of rail to location where extreme height occurs. The first two digits represent feet. The last two digits represent inches, rounded up to the next inch in the case of a fraction ² .
	(See UMLER Field Descriptions, Outside Dimensions-Extreme Height)



Field Description

Type of Wheel Bearings and Brakes (1-character alpha)

- (A) Plain bearings and composition brake shoes
- (B) Roller bearings and composition brake shoes
- (C) Plain bearings and cast iron brake shoes
- (D) Roller bearings and cast iron brake shoes
- (E) Roller bearings, composition brake shoes and constant contact side bearings
- (F) Roller bearings, cast iron brake shoes and constant contact side bearings
- (G) Roller bearings, composition brake shoes, and empty/load brake system
- (H) Roller bearings, composition brake shoes, constant contact side bearings, and empty/load brake system
- (I) Roller bearings, cast iron shoes and empty/load brake system
- (J) Roller bearings, cast iron shoes, constant contact side bearings, and empty/load brake system
- (K) Roller bearings, composition brake shoes and designed for high speed train operations
- (L) Roller bearings, composition brake shoes, empty/load brake system and designed for high speed train operations²

(See UMLER Field Descriptions, Bearing & Brake Shoe Type)

Number of Axles (1-character alphanumeric):

Code	Axles	Code	Axles	Code	Axles
(2)	2	(F)	16	(Q)	27
(4)	4	(G)	17	(R)	28
(6)	6	(H)	18	(S)	29
(8)	8	(I)	19	(T)	30
(9)	9	(J)	20	(U)	31
(0)	10	(K)	21	(V)	32
(A)	11	(L)	22	(W)	33
(B)	12	(M)	23	(X)	34
(C)	13	(N)	24	(Y)	35
(D)	14	(O)	25	(Z)	36 or more ²
(E)	15	(P)	26		

(See UMLER Field Descriptions, Axles)

Draft Gear (2-digit numeric)

Coding is equipment type dependent; refer to Section 1 of the UMLER Specification Manual².

(See UMLER Field Descriptions, Draft Gear/Coupler)



Field	Description
56	Number of Articulated Units (1-digit numeric)
	An articulated car consists of two or more cars permanently coupled together in such a manner that they cannot be separated for operations in interchange service as individual cars. Such cars will be operated under one reporting mark and one reporting number. The reported code indicates the number of units permanently attached. The minimum is 2, while 9 indicates nine or more units ² .
	Note: '0' indicates that the car in not articulated.
57	AAR Error Codes (4-digit numeric)
	Two two-digit error codes are appended to the end of each waybill record. Refer to the 900-Byte layout section entitled "Error Codes and Messages," for specific error code definitions ⁵ .
58	Routing Error Flag (1-character alpha)
	This field contains either a 'T' (true) or an 'F' (false). An 'F' indicates that ALK was not able to sufficiently identify the actual origin or termination point of the route, so as to calculate a carrying distance for one or more railroads in the route. An 'F' in this field will be accompanied by a '99999' in the total distance field (and one or more railroad distance fields), and '99999' in all of the split revenue fields ⁶ .
59	Expanded Carloads (6-digit numeric)
	The number of carloads (item 3) multiplied by the expansion factor (item 30) ⁶ .
60	Expanded Tons (9-digit numeric)
	The billed weight in tons (item 14) multiplied by the expansion factor (item 30) ⁶ .
61	Expanded Freight Revenue (11-digit numeric)
	The total freight revenue (item 16) multiplied by the expansion factor (item 30) ⁶ .
62	Expanded Trailer/Container Count (6-digit numeric)
	The number of TOFC/COFC units (item 9) multiplied by the expansion factor (see <u>Field 30</u>) ⁶ .

Sources:

- 1 Reported by Railroad
- 2 Universal Machine Language Equipment Register (UMLER) function of Car Initial (item 6) and Car Number (item 7)
- 3 Centralized Station Master (CSM) function of Railroad (item 33, 51) and Freight Station (item 32, 52)
- 4 Surface Transportation Board (STB) Uniform Rail Costing System (URCS)
- 5 Association of American Railroads
- 6 ALK Associates, Inc.
- 7 US Department of Commerce
- 8 Standard Transportation Commodity Code (STCC)
- 9 US Census Bureau



STCC Headers

01129 RAW COTTON, NEC 01197 SUGAR BEETS 01991 01129 RAW COTTON, NEC 01198 SUGAR CANE 01131 GRAIN 01199 FIELD CROPS, NEC 01132 CORN EXC. POPCORN SEE 01152 012 PRESH FRUITS OR TREE 01133 OATS 0121 CITRUS FRUITS 01134 RICE, ROUGH 01212 LEMONS 01135 RYE 01212 LEMONS 01136 SORGHUM GRAINS 01214 ORANGES 01137 WHEAT EXC. BUCKNHEAT SEE 01219 CITRUS FRUITS, NEC 01139 GRAIN, NEC 01229 DECIDUOUS FRUITS 01140 OIL KERNELS, NUTS OR SEEDS 01221 APPLES 01141 COTTONSEEDS 01222 APRICOTS 01141 COTTONSEEDS 01224 GRAPES 01140 PLAXSEEDS 01224 GRAPES 01141 COTTONSEEDS 01224 GRAPES 01140 PEANUTS 01226 PEACHES 01140 <td< th=""><th>011</th><th>FIELD CROPS</th><th>01196</th><th>STRAW EXC. CHOPPED, GROUND OR</th></td<>	011	FIELD CROPS	01196	STRAW EXC. CHOPPED, GROUND OR
0113 GRAIN 01198 SUGAR CANE 01131 BARLEY 01199 FIELD CROPS, NEC 01132 CORN EXC. POPCORN SEE 01152 012 FRESH FRUITS OR TREE 01133 OATS 0121 CITRUS FRUITS 01134 RICE, ROUGH 01211 GRAPEFRUIT 01135 RYE 01212 LEMONS 01136 SORGHUM GRAINS 01214 ORANGES 01137 WHEAT EXC. BUCKWHEAT SEE 01215 TANGERINES 01139 GRAIN, NEC 01229 DECIDUOUS FRUITS, NEC 01139 GRAIN, NEC 01221 APPLES 0114 OIL KERNELS, NUTS OR SEEDS 01221 APPLES 0129 02 2071 APPLES APPLES 01140 COTTONSEEDS 01222 APRICOTS 01141 COTTONSEEDS 01224 GRAPES 01142 FLAXSEEDS 01224 GRAPES 01143 PEANUTS 01224 GRAPES 01144 SOYBEANS (SOYA BEANS) 01225 <td>0112</td> <td>COTTON, RAW</td> <td></td> <td></td>	0112	COTTON, RAW		
01131 GRAIN 01199 FIELD CROPS, NEC 01132 CORN EXC. POPCORN SEE 01152 012 FRESH FRUITS OR TREE 01133 OATS 0121 CITRUS FRUITS 01134 RICE, ROUGH 01211 GRAPEFRUIT 01135 RYE 01212 LEMONS 01136 SORGHUM GRAINS 01214 ORANGES 01137 WHEAT EXC. BUCKWHEAT SEE 01215 TANGERINES 01139 GRAIN, NEC 01229 CITRUS FRUITS, NEC 0114 OIL KERNELS, NUTS OR SEEDS EXC. EDIBLE TREE NUTS SEE 01221 APPLES 01141 COTTONSEEDS 01222 APRICOTS 01141 COTTONSEEDS 01224 GRAPES 01141 COTTONSEEDS 01224 GRAPES 01143 PEANUTS 01225 NECTARINES 01144 SOYBEANS (SOYA BEANS) 01225 NECTARINES 01144 SOYBEANS (SOYA BEANS) 01225 PEARS 01144 SOYBEANS (SOYA BEANS) 01225 PEARS <t< td=""><td>01129</td><td>RAW COTTON, NEC</td><td>01197</td><td></td></t<>	01129	RAW COTTON, NEC	01197	
01131 BARLEY 01132 CORN EXC. POPCORN SEE 01152 012 FRESH FRUITS OR TREE 01133 OATS 0121 CITRUS FRUITS 01134 RICE, ROUGH 01211 GRAPEFRUIT 01135 RYE 01212 LEMONS 01136 SORGHUM GRAINS 01214 ORANGES 01137 WHEAT EXC. BUCKWHEAT SEE 01219 CITRUS FRUITS, NEC 01139 GRAIN, NEC 0122 DECIDUOUS FRUITS 0114 OIL KERNELS, NUTS OR SEEDS EXC. EDISHLE TREE NUTS SEE O129 OR 2071 01221 APPLES 01141 COTTONSEEDS 01223 CHERRIES 01142 FLAXSEEDS 01224 GRAPES 01143 PEANUTS 01225 NECTARINES 01144 SOYBEANS (SOYA BEANS) 01225 NECTARINES 01144 SOYBEANS (SOYA BEANS) 01225 PEARS 01144 SOYBEANS (SOYA BEANS) 01225 PEARS 01240 PEARS NEC EXC. EDIBLE TREE NUTS SEE 01227 PEARS 0	0113	GRAIN	01198	SUGAR CANE
01132 CORN EXC. POPCORN SEE 01152 0121 CITRUS FRUITS 01134 RICE, ROUGH 01211 GRAPEFRUIT 01135 RYE 01212 LEMONS 01136 SORGHUM GRAINS 01214 ORANGES 01137 WHEAT EXC. BUCKWHEAT SEE 01219 01219 CITRUS FRUITS, NEC 01139 GRAIN, NEC 0122 DECIDUOUS FRUITS 0114 OIL KERNELS, NUTS OR SEEDS EXC. EDIBLE TREE NUTS SEE O1222 APRICOTS 01141 COTTONSEEDS 01223 CHERRIES 01142 FLAXSEEDS 01224 GRAPES 01143 PEANUTS 01225 NECTARINES 01144 SOYBEANS (SOYA BEANS) 01226 PEACHES 01144 SOYBEANS (SOYA BEANS) 01226 PEACHES 01149 OIL KERNELS, NUTS OR SEEDS, NEC EXC. EDIBLE TREE NUTS SEE O1227 PEARS 01149 OIL KERNELS, NUTS OR SEEDS 01227 PEARS 0115 FIELD SEEDS EXC. OIL SEEDS 01229 DECIDUOUS FRUITS, NEC 0125 SEE 0121 AVOCADOS	01131	BARLEY	01199	FIELD CROPS, NEC
01133 OATS 01211 GRAPEFRUIT 01135 RYE 01212 LEMONS 01136 SORGHUM GRAINS 01214 ORANGES 01137 WHEAT EXC. BUCKWHEAT SEE 01219 01215 TANGERINES 01139 GRAIN, NEC 0122 DECIDUOUS FRUITS 0114 OIL KERNELS, NUTS OR SEEDS EXC. EDIBLE TREE NUTS SEE O1222 APRICOTS 01141 COTTONSEEDS 01223 CHERRIES 01142 FLAXSEEDS 01224 GRAPES 01143 PEANUTS 01225 NECTARINES 01144 SOYBEANS (SOYA BEANS) 01226 PEACHES 01144 SOYBEANS (SOYA BEANS) 01226 PEACHES 01149 OIL KERNELS, NUTS OR SEEDS, NEC EXC. EDIBLE TREE NUTS SEE 01227 PEARS 01149 OIL KERNELS, NUTS OR SEEDS, NEC EXC. SEEDS 01227 PEARS 0115 FIELD SEEDS EXC. OIL SEEDS 01229 DECIDUOUS FRUITS, NEC 0129 DECIDUOUS FRUITS EXC. CITRUS SEE 01239 CERTURES 0121 0115 LAWN GRASS SEEDS 01231 AVOCAD	01132	CORN EXC. POPCORN SEE 01152	012	FRESH FRUITS OR TREE
01134 RICE, ROUGH 01212 LEMONS 01136 SORGHUM GRAINS 01214 ORANGES 01137 WHEAT EXC. BUCKWHEAT SEE 01219 CITRUS FRUITS, NEC 01139 GRAIN, NEC 0122 DECIDUOUS FRUITS 0114 OIL KERNELS, NUTS OR SEEDS EXC. EDIBLE TREE NUTS SEE 0129 OR 2071 01222 APPLES EXC. EDIBLE TREE NUTS SEE 01223 01141 COTTONSEEDS 01224 GRAPES 01142 FLAXSEEDS 01224 GRAPES 01143 PEANUTS 01225 NECTARINES 01144 SOYBEARS (SOYA BEANS) 01226 PEACHES 01149 OIL KERNELS, NUTS OR SEEDS, NEC EXC. EDIBLE TREE NUTS SEE 01229 DECIDUOUS FRUITS, NEC SEE 01239 0115 FIELD SEEDS EXC. OIL SEEDS SEED 01228 DILUNS OR PRUNES EXC. MARMALADE PLUMS SEE 01239 0115 FIELD SEEDS, NEC EXC. SEEDS SEE 01221 TROPICAL FRUITS EXC. CITRUS SEE 01231 01152 POPCORN 01231 AVOCADOS 01159 FIELD SEEDS, NEC EXC. SEEDS SEE 01231 BANANAS SEE 01241-01249 0119 MISCELLANEOUS FIELD 01233 TROPICAL FRUITS, NEC CITRUS	01133	OATS	0121	CITRUS FRUITS
01135 RYE 01136 SORGHUM GRAINS 01214 ORANGES 01137 WHEAT EXC. BUCKWHEAT SEE 01219 CITRUS FRUITS, NEC 01139 GRAIN, NEC 0122 DECIDUOUS FRUITS 0114 OIL KERNELS, NUTS OR SEEDS EXC. EDIBLE TREE NUTS SEE 0122 01221 APPLES APRICOTS 01141 COTTONSEEDS 01222 APRICOTS 01142 FLAXSEEDS 01224 GRAPES 01143 PEANUTS 01225 NECTARINES 01144 SOYBEANS (SOYA BEANS) 01226 PEACHES 01149 OIL KERNELS, NUTS OR SEEDS, NEC EXC. EDIBLE TREE NUTS SEE 0129 01226 PEANS 01249 OIL KERNELS, NUTS OR SEEDS, NEC EXC. EDIBLE TREE NUTS SEE 01239 DECIDUOUS FRUITS, NEC SEE 01239 0115 FIELD SEEDS EXC. OIL SEEDS SEE 01229 DECIDUOUS FRUITS, NEC SEE 01239 0115 FIELD SEEDS, NEC EXC. SEEDS SEE 01221 DI233 TROPICAL FRUITS EXC. CITRUS SEE 01221 01152 POPCORN 01231 AVOCADOS 01159 FIELD SEEDS, NEC EXC. SEEDS SEE 01221 BANANAS 0129 TROPICAL FRUI	01134	RICE, ROUGH	01211	GRAPEFRUIT
01136 SORGHUM GRAINS 01215 TANGERINES 01137 WHEAT EXC. BUCKWHEAT SEE 01219 CITRUS FRUITS, NEC 01139 GRAIN, NEC 0122 DECIDUOUS FRUITS 0114 OIL KERNELS, NUTS OR SEEDS EXC. EDIBLE TREE NUTS SEE 0129 OR 2071 01222 APPLES 01141 COTTONSEEDS 01223 CHERRIES 01142 FLAXSEEDS 01224 GRAPES 01143 PEANUTS 01225 NECTARINES 01144 SOYBEANS (SOYA BEANS) 01226 PEACHES 01144 SOYBEANS (SOYA BEANS) 01227 PEARS 01149 OIL KERNELS, NUTS OR SEEDS, NEC EXC. EDIBLE TREE NUTS SEE 01227 PEARS 01290 PLUMS OR PRUNES EXC. MARMALADE PLUMS SEE 01239 0115 FIELD SEEDS EXC. OIL SEEDS 01228 DECIDUOUS FRUITS, NEC 01151 LAWN GRASS SEEDS 01229 DECIDUOUS FRUITS, NEC 01152 POPCORN 01231 AVOCADOS 01159 FIELD SEEDS, NEC EXC. SEEDS 01232 BANANAS 01291 MISCELLANEOUS FIELD	01135	RYE	01212	LEMONS
O1137	01136	SORGHUM GRAINS	01214	ORANGES
01139 GRAIN, NEC 0122 DECIDUOUS FRUITS 0114 OIL KERNELS, NUTS OR SEEDS EXC. EDIBLE TREE NUTS SEE O129 OR 2071 01221 APPLES 01141 COTTONSEEDS 01222 APRICOTS 01141 COTTONSEEDS 01223 CHERRIES 01142 FLAXSEEDS 01224 GRAPES 01143 PEANUTS 01225 NECTARINES 01144 SOYBEANS (SOYA BEANS) 01226 PEACHES 01149 OIL KERNELS, NUTS OR SEEDS, NEC EXC. EDIBLE TREE NUTS SEE 01227 PEARS 01298 OR 20712 01226 PEACHES 0115 FIELD SEEDS EXC. OIL SEEDS 01229 DECIDUOUS FRUITS, NEC 0115 FIELD SEEDS EXC. OIL SEEDS 0123 TROPICAL FRUITS EXC. CITRUS SEE 0121 01151 LAWN GRASS SEEDS 01231 AVOCADOS 01159 FIELD SEEDS, NEC EXC. SEEDS SEE 01231 01231 AVOCADOS 01159 FIELD SEEDS, NEC EXC. SEEDS SEE 01231 01233 PINEAPPLES 0119 MISCELLANEOUS FIELD 01231 AVOCADOS 0119 <td>01137</td> <td></td> <td>01215</td> <td>TANGERINES</td>	01137		01215	TANGERINES
Oll KERNELS, NUTS OR SEEDS EXC. EDIBLE TREE NUTS SEE 0129 OR 2071 01221 01222 01223 01224 01223 01224 01224 01224 01225 01226 01227 01226 01227 01227 01227 01228 01228 01229 01229 01229 01229 01229 01226 01229 01226 01229 01226 01229 01228 01229 01228 01229 01228 01229 01228 01229 01228 01229 01228 01229 01228 01229 01228 01229 01228 01229 01228 01229 01228 01229 01228 01229 01228 01229 01228 01229 01228 01229 01228 01229 01228 01232 01232 0125 0125 0125 0126 0127 0128 0129 01200US FRUITS, NEC 0129 01291 01200 0121 01200 0121 01200 0121 01200 01201 012			01219	CITRUS FRUITS, NEC
EXC. EDIBLE TREE NUTS SEE 0129 OR 2071 01141 COTTONSEEDS 01224 CHERRIES 01142 FLAXSEEDS 01124 FLAXSEEDS 01124 FEANUTS 01125 NECTARINES 01144 SOYBEANS (SOYA BEANS) 01226 PEACHES 01149 OIL KERNELS, NUTS OR SEEDS, NEC EXC. EDIBLE TREE NUTS SEE 01298 OR 20712 01228 PLUMS OR PRUNES EXC. 01298 OR 20712 01229 DECIDUOUS FRUITS, NEC SEE 0114 01151 LAWN GRASS SEEDS 01231 01152 POPCORN 01231 AVOCADOS 01159 FIELD SEEDS, NEC EXC. SEEDS SEE 01141-01149 0119 MISCELLANEOUS FIELD 01191 FODDER, HAY OR ROUGHAGE EXC. CHOPPED, GROUND OR PULVERIZED SEE 01291 01192 HOPS 01193 LEAF TOBACCO 01194 POTATOES, SWEET 01195 POTATOES, OTHER THAN SWEET 01223 CHERRIES 01224 GRAPES O1224 GRAPES O1225 RECAGNAMAS PLUMS OR PRUNES EXC. MARMALADE PLUMS SEE 01239 DECIDUOUS FRUITS, NEC MARMALADE PLUMS SEE 01239 DECIDUOUS FRUITS, NEC SEE 01211 AVOCADOS DECIDUOUS FRUITS EXC. CITRUS SEE 0121 AVOCADOS 11231 AVOCADOS 11232 BANANAS SEE 01211 TROPICAL FRUITS, NEC CITRUS SEE 01211-01219 SEE NUTS SEE 01141 SEE NUTS SEE 01141 SITRUPTICAL FRUITS OR TREE NUTS SEE 01141-01149 SEE 01211-01219 SEE 0121-01219 SEE 012	01139	GRAIN, NEC	0122	DECIDUOUS FRUITS
0129 OR 2071 01222 APRICOTS 01141 COTTONSEEDS 01223 CHERRIES 01142 FLAXSEEDS 01224 GRAPES 01143 PEANUTS 01225 NECTARINES 01144 SOYBEANS (SOYA BEANS) 01226 PEACHES 01149 OIL KERNELS, NUTS OR SEEDS, NEC EXC. EDITALE TREE NUTS SEE O1227 01228 PEARS 01150 FIELD SEEDS EXC. OIL SEEDS SEE O1228 01229 DECIDUOUS FRUITS, NEC SEE O1239 01151 LAWN GRASS SEEDS 01231 AVOCADOS 01159 FIELD SEEDS, NEC EXC. SEEDS SEE O121 01231 AVOCADOS 01159 FIELD SEEDS, NEC EXC. SEEDS SEE O1231 AVOCADOS 01232 BANANAS 0119 MISCELLANEOUS FIELD 01232 BANANAS 01191 MISCELLANEOUS FIELD 01233 PINEAPPLES 01191 FODDER, HAY OR ROUGHAGE EXC. CHOPPED, GROUND OR PULVERIZED SEE 01231—01219 TROPICAL FRUITS, NEC CITRUS SEE 01211—01219 01192 HOPS 01291 BUSH OR CANE BERRIES 01193 LEAF TOBACCO 01291 BUSH OR CANE BERRIES 01194 POTATOES, OTHER THAN SWEET 01293 STRAWBERRIES	0114	•	01221	APPLES
01141 COTTONSEEDS 01224 GRAPES 01143 PEANUTS 01225 NECTARINES 01144 SOYBEANS (SOYA BEANS) 01226 PEACHES 01149 OIL KERNELS, NUTS OR SEEDS, NEC EXC. EDIBLE TREE NUTS SEE O1227 01228 PLUMS OR PRUNES EXC. MARMALADE PLUMS SEE O1239 0115 FIELD SEEDS EXC. OIL SEEDS MARMALADE PLUMS SEE O1239 01229 DECIDUOUS FRUITS, NEC 01151 LAWN GRASS SEEDS 0123 TROPICAL FRUITS EXC. CITRUS SEE O121 01152 POPCORN 01231 AVOCADOS 01159 FIELD SEEDS, NEC EXC. SEEDS SEE O1231 01232 BANANAS 0119 MISCELLANEOUS FIELD 01233 PINEAPPLES 01191 FODDER, HAY OR ROUGHAGE EXC. CHOPPED, GROUND OR PULVERIZED SEE 01211-01219 TROPICAL FRUITS, NEC CITRUS SEE 01211-01219 01192 HOPS 0129 MISCELLANEOUS FRESH FRUITS OR TREE NUTS 01193 LEAF TOBACCO 01291 BUSH OR CANE BERRIES 01194 POTATOES, SWEET 01292 CRANBERRIES 01195 POTATOES, OTHER THAN SWEET 01293 STRAWBERRIES			01222	APRICOTS
01142 FLAKASELIS 01144 PEANUTS 01226 PEACHES 01144 SOYBEANS (SOYA BEANS) 01226 PEACHES 01149 OIL KERNELS, NUTS OR SEEDS, NEC EXC. EDIBLE TREE NUTS SEE 01227 PEARS 01298 OR 20712 01228 PLUMS OR PRUNES EXC. MARMALADE PLUMS SEE 01239 0115 FIELD SEEDS EXC. OIL SEEDS 01229 DECIDUOUS FRUITS, NEC SEE 0114 01151 LAWN GRASS SEEDS 01231 TROPICAL FRUITS EXC. CITRUS SEE 01212 01152 POPCORN 01231 AVOCADOS 01159 FIELD SEEDS, NEC EXC. SEEDS 01232 BANANAS 01190 MISCELLANEOUS FIELD 01233 PINEAPPLES 01191 FODDER, HAY OR ROUGHAGE EXC. CHOPPED, GROUND OR PULVERIZED SEE 01211-01219 01192 HOPS 01193 LEAF TOBACCO 01291 MISCELLANEOUS FRESH FRUITS OR TREE NUTS 01194 POTATOES, SWEET 01293 STRAWBERRIES 01295 STRAWBERRIES	01141	COTTONSEEDS	01223	CHERRIES
01144 SOYBEANS (SOYA BEANS) 01126 PEACHES 01149 OIL KERNELS, NUTS OR SEEDS, NEC EXC. EDIBLE TREE NUTS SEE 01298 OR 20712 0115 FIELD SEEDS EXC. OIL SEEDS SEE 0114 01151 LAWN GRASS SEEDS 01152 POPCORN 01152 POPCORN 01153 FIELD SEEDS, NEC EXC. SEEDS SEE 01141-01149 01154 MISCELLANEOUS FIELD 01155 FODDER, HAY OR ROUGHAGE EXC. CHOPPED, GROUND OR PULVERIZED SEE 01291 01192 HOPS 01193 LEAF TOBACCO 01194 POTATOES, SWEET 01195 POTATOES, OTHER THAN SWEET 01227 PEACH 01228 PLUMS OR PRUNES EXC. MARMALADE PLUMS SEXC. MARMALADE PLUMS SEXC. MARMALADE PLUMS SEXC. MARMALADE PLUMS OR PRUNES EXC. MARMALADE PLUMS OR PRUNES EXC. MARMALADE PLUMS OR PRUNES EXC. O1229 DECIDUOUS FRUITS, NEC SEE 01239 01231 AVOCADOS 01232 BANANAS SEE 01211-01219 01233 PINEAPPLES 01239 TROPICAL FRUITS, NEC CITRUS SEE 01211-01219 01299 MISCELLANEOUS FRESH FRUITS OR TREE NUTS 01291 BUSH OR CANE BERRIES 01292 CRANBERRIES 01293 STRAWBERRIES	01142	FLAXSEEDS	01224	GRAPES
Oli Solberns (Sola Berns) Oli Kernels, Nuts or Seeds, NEC EXC. EDIBLE TREE NUTS SEE Oli 1298 OR 20712 Oli Seeds EXC. Oll Seeds Oli Seeds EXC. Oll Seeds Oli See Oli Seeds Oli Seeds Oli See Oli Seeds Oli See Oli Seeds Oli See Oli Seeds Oli Seed Oli See	01143	PEANUTS	01225	NECTARINES
NEC EXC. EDIBLE TREE NUTS SEE 01298 OR 20712 0115 FIELD SEEDS EXC. OIL SEEDS SEE 0114 01151 LAWN GRASS SEEDS 01231 TROPICAL FRUITS EXC. CITRUS SEE 0121 01152 POPCORN 01159 FIELD SEEDS, NEC EXC. SEEDS SEE 01141-01149 0119 MISCELLANEOUS FIELD 01191 FODDER, HAY OR ROUGHAGE EXC. CHOPPED, GROUND OR PULVERIZED SEE 01991-01992 01192 HOPS 01193 LEAF TOBACCO 01194 POTATOES, SWEET 01195 POTATOES, OTHER THAN SWEET	01144	SOYBEANS (SOYA BEANS)	01226	PEACHES
01298 OR 20712 0115 FIELD SEEDS EXC. OIL SEEDS SEE 0114 01151 LAWN GRASS SEEDS 0123 TROPICAL FRUITS EXC. CITRUS SEE 0121 01152 POPCORN 01159 FIELD SEEDS, NEC EXC. SEEDS SEE 01141-01149 01190 MISCELLANEOUS FIELD 01191 FODDER, HAY OR ROUGHAGE EXC. CHOPPED, GROUND OR PULVERIZED SEE 01991-01992 01192 HOPS 01193 LEAF TOBACCO 01194 POTATOES, SWEET 01298 DRAWALADE PLUMS SEE 01239 DECIDUOUS FRUITS, NEC SEE 01211 01231 AVOCADOS 01232 BANANAS 01233 PINEAPPLES 01239 TROPICAL FRUITS, NEC CITRUS SEE 01211-01219 01290 MISCELLANEOUS FRESH FRUITS OR TREE NUTS 01291 BUSH OR CANE BERRIES 01292 CRANBERRIES 01293 STRAWBERRIES	01149	OIL KERNELS, NUTS OR SEEDS,	01227	PEARS
SEE 0114 01151 LAWN GRASS SEEDS 0123 TROPICAL FRUITS EXC. CITRUS SEE 0121 01152 POPCORN 01159 FIELD SEEDS, NEC EXC. SEEDS SEE 01232 01190 MISCELLANEOUS FIELD 01191 FODDER, HAY OR ROUGHAGE EXC. CHOPPED, GROUND OR PULVERIZED SEE 01211-01219 01192 HOPS 01193 LEAF TOBACCO 01194 POTATOES, SWEET 01195 POTATOES, OTHER THAN SWEET			01228	
O1151 LAWN GRASS SEEDS O1152 POPCORN O1231 AVOCADOS O1159 FIELD SEEDS, NEC EXC. SEEDS SEE 01141-01149 O119 MISCELLANEOUS FIELD O1191 FODDER, HAY OR ROUGHAGE EXC. CHOPPED, GROUND OR PULVERIZED SEE 01991-01992 O1192 HOPS O1193 LEAF TOBACCO O1194 POTATOES, SWEET O1195 POTATOES, OTHER THAN SWEET SEE 01211 O1231 BANANAS O1232 BANANAS O1233 PINEAPPLES O1239 TROPICAL FRUITS, NEC CITRUS SEE 01211-01219 O1299 MISCELLANEOUS FRESH FRUITS OR TREE NUTS O1291 BUSH OR CANE BERRIES O1292 CRANBERRIES O1293 STRAWBERRIES	0115		01229	DECIDUOUS FRUITS, NEC
01159 FIELD SEEDS, NEC EXC. SEEDS SEE 01141-01149 0119 MISCELLANEOUS FIELD 01191 FODDER, HAY OR ROUGHAGE EXC. CHOPPED, GROUND OR PULVERIZED SEE 01991-01992 01192 HOPS 01193 LEAF TOBACCO 01194 POTATOES, SWEET 01195 POTATOES, OTHER THAN SWEET 01232 BANANAS 01232 BANANAS 01233 PINEAPPLES 01239 TROPICAL FRUITS, NEC CITRUS SEE 01211-01219 MISCELLANEOUS FRESH FRUITS OR TREE NUTS 01291 BUSH OR CANE BERRIES 01292 CRANBERRIES 01293 STRAWBERRIES	01151	LAWN GRASS SEEDS	0123	
SEE 01141-01149 01191 MISCELLANEOUS FIELD 01191 FODDER, HAY OR ROUGHAGE EXC. CHOPPED, GROUND OR PULVERIZED SEE 01991-01992 01192 HOPS 01193 LEAF TOBACCO 01194 POTATOES, SWEET 01195 POTATOES, OTHER THAN SWEET 01232 BANANAS 01233 PINEAPPLES 01239 TROPICAL FRUITS, NEC CITRUS SEE 01211-01219 MISCELLANEOUS FRESH FRUITS OR TREE NUTS 01291 BUSH OR CANE BERRIES 01292 CRANBERRIES 01293 STRAWBERRIES	01152	POPCORN	01231	AVOCADOS
01191 MISCELLANEOUS FIELD 01191 FODDER, HAY OR ROUGHAGE EXC. CHOPPED, GROUND OR PULVERIZED SEE 01991-01992 01192 HOPS 01193 LEAF TOBACCO 01194 POTATOES, SWEET 01195 POTATOES, OTHER THAN SWEET 01233 PINEAPPLES 01239 TROPICAL FRUITS, NEC CITRUS SEE 01211-01219 MISCELLANEOUS FRESH FRUITS OR TREE NUTS 01291 BUSH OR CANE BERRIES 01292 CRANBERRIES 01293 STRAWBERRIES	01159		01232	BANANAS
Oll91 FODDER, HAY OR ROUGHAGE EXC. CHOPPED, GROUND OR PULVERIZED SEE 01211-01219 Oll92 HOPS Oll93 LEAF TOBACCO Oll94 POTATOES, SWEET Oll95 POTATOES, OTHER THAN SWEET Oll96 PODDER, HAY OR ROUGHAGE EXC. SEE 01211-01219 Oll29 MISCELLANEOUS FRESH FRUITS OR TREE NUTS Oll291 BUSH OR CANE BERRIES Oll292 CRANBERRIES Oll293 STRAWBERRIES	0119		01233	PINEAPPLES
SEE 01991-01992 0129 MISCELLANEOUS FRESH FRUITS OR TREE NUTS 01192 HOPS 01291 BUSH OR CANE BERRIES 01194 POTATOES, SWEET 01292 CRANBERRIES 01195 POTATOES, OTHER THAN SWEET 01293 STRAWBERRIES		FODDER, HAY OR ROUGHAGE EXC.	01239	•
01193 LEAF TOBACCO 01194 POTATOES, SWEET 01195 POTATOES, OTHER THAN SWEET 01291 BUSH OR CANE BERRIES 01292 CRANBERRIES 01293 STRAWBERRIES		SEE 01991-01992	0129	
01194 POTATOES, SWEET 01195 POTATOES, OTHER THAN SWEET 01292 CRANBERRIES 01293 STRAWBERRIES		HOPS	01291	BUSH OR CANE BERRIES
01194 POTATOES, SWEET 01293 STRAWBERRIES 01195 POTATOES, OTHER THAN SWEET		LEAF TOBACCO		
01195 POTATOES, OTHER THAN SWEET		•		
	01195	POTATOES, OTHER THAN SWEET	01294	COCOA BEANS



01295	COFFEE, GREEN	01392	WATERMELONS
01298	NUTS, EDIBLE, IN THE SHELL	01393	SWEET CORN
	EXC. PEANUTS SEE 01143	01394	TOMATOES
01299	FRESH FRUITS OR TREE NUTS, NEC	01395	CUCUMBERS
013	FRESH VEGETABLES	01396	PEPPERS
0131	BULBS, ROOTS OR TUBERS, WITH	01397	PUMPKINS OR SQUASH
	OR WITHOUT TOPS POTATOES SEE 0119	01398	CANTALOUPES, MELONS OR MUSKMELONS EXC. WATERMELONS SEE 01392
01311	BEETS EXC. SUGAR BEETS SEE 01197	01399	FRESH VEGETABLES, NEC
01312	CARROTS	014	LIVESTOCK OR LIVESTOCK
01313	ONIONS, GREEN		PRODUCTS
01315	RADISHES	0141	LIVESTOCK EXC. HORSES OR MULES SEE 0192
01317	TURNIPS	01411	CATTLE VIZ. BULLS, COWS,
01318	ONIONS, DRY		HEIFERS, OXEN OR STEERS
01319	BULBS, ROOTS OR TUBERS, WITH	01412	CALVES
	OR WITHOUT TOPS, EXC. POTATOES, SWEET SEE 01194 OR OTHER THAN SEE 01195	01413	SWINE VIZ. BARROWS, BOARS, HOGS, PIGS OR
0133	LEAFY FRESH VEGETABLES	01414	SHEEP VIZ. EWES, LAMBS, RAMS OR WETHERS
01331	BROCCOLI	01415	GOATS OR KIDS
01332	BRUSSELS SPROUTS	01419	LIVESTOCK, NEC EXC. HORSES OR
01333	CABBAGE		MULES SEE
01334	CELERY	0142	DAIRY FARM PRODUCTS EXC. PASTEURIZED SEE 2026
01335	LETTUCE	01421	DAIRY FARM PRODUCTS EXC.
	CHARD, KALE OR SPINACH		PASTEURIZED SEE 20251-20264
01337		0143	ANIMAL FIBRES
01339	LEAFY FRESH VEGETABLES, NEC	01431	WOOL EXC. SCOURED SEE 22971
0134	FIELD DRY RIPE VEGETABLE FOOD SEEDS EXC. ARTIFICIALLY DRIED SEE 2034	01432	MOHAIR (ANGORA GOAT EXC. SCOURED SEE 22971 FIBRES, NEC
01341	BEANS, DRY RIPE	015	POULTRY OR POULTRY PRODUCTS
01342	PEAS, DRY	0151	LIVE POULTRY
01343	COWPEAS, LENTILS OR LUPINES	01511	LIVE CHICKENS EXC. BABY SEE 01513
01349	FIELD DRY RIPE VEGETABLE FOOD SEEDS, NEC EXC. ARTIFICIALLY DRIED SEE 20342-20343	01512	LIVE TURKEYS EXC. BABY SEE 01513
0139	MISCELLANEOUS FRESH TABLES	01513	LIVE BABY POULTRY
01391	BEANS, STRING, LIMA OR WAX,	01519	LIVE POULTRY, NEC
	OR PEAS, GREEN OR FRESH	0152	POULTRY EGGS



01521	EGGS, MARKET	08423	LATEX GUMS (CRUDE RUBBER) OR ALLIED GUMS
01522	HATCHING EGGS, CHICKEN	086	MISCELLANEOUS FOREST PRODUCTS
01523 01529	HATCHING EGGS, TURKEY	0861	MISCELLANEOUS FOREST PRODUCTS
01529	POULTRY EGGS, NEC MISCELLANEOUS FARM PRODUCTS	08611	CHRISTMAS TREES EXC. ARTIFICIAL SEE 39621
0191	HORTICULTURAL	08612	DECORATIVE EVERGREENS, HOLLY
01912	NURSERY STOCK VIZ. BULBS, PLANTS OR TUBERS, SHRUBS, OR		OR MISTLETOE EXC. ARTIFICIAL SEE 39621
	TREES, FRUIT OR SHADE, OR VINES, ETC.	08613	FERNS EXC. ARTIFICIAL 39621
01915	HERBS (SEEDS, LEAVES, ROOTS, ETC.)	08619	FOREST PRODUCTS, NEC, OR TREE SEEDS, INEDIBLE OIL SEEDS SEE 01141-01149
01916	MUSHROOMS, FRESH	09	FRESH FISH OR OTHER MARINE
01917	VEGETABLE OR BERRY		PRODUCTS
01918	FLOWER OR VEGETABLE	091	FRESH FISH OR OTHER MARINE PRODUCTS EXC. PROCESSED SEE
01919	HORTICULTURAL SPECIALTIES, NEC		203
01921	HORSES OR MULES, LIVE VIZ. COLTS, GELDINGS, MARES, PONIES OR STALLIONS, OR FOR MULES, ASSES, BURROS,	0912	FRESH FISH OR WHALE PRODUCTS, OR FRESH UNPACKAGED (UNPROCESSED) FISH EXC. FRESH OR FRESH FROZEN PROCESSED FISH 2036
01000	DONKEYS, JACKS OR JENNIES	09121	FINFISH
01923	HIDES, PELTS OR SKINS, NOT TANNED EXC. CATTLE, GOAT,	09122	SHELLFISH
	HORSE, MULE, SHEEP OR SWINE SEE 20141, MARINE ANIMAL SEE	09123	WHALE PRODUCTS
	SEE ZUITI, MARINE ANIMAL SEE		
	09132	0913	OTHER MARINE PRODUCTS
01928	09132 ANIMAL OR POULTRY MANURE	0913 09131	OTHER MARINE PRODUCTS SHELLS, OYSTER, CRAB, CLAM, ETC.
01929	09132 ANIMAL OR POULTRY MANURE ANIMAL SPECIALTIES, NEC		SHELLS, OYSTER, CRAB, CLAM,
01929 0199	09132 ANIMAL OR POULTRY MANURE ANIMAL SPECIALTIES, NEC FARM PRODUCTS, NEC	09131	SHELLS, OYSTER, CRAB, CLAM, ETC.
01929	09132 ANIMAL OR POULTRY MANURE ANIMAL SPECIALTIES, NEC	09131	SHELLS, OYSTER, CRAB, CLAM, ETC. MARINE ANIMAL SKINS, UNTANNED
01929 0199	O9132 ANIMAL OR POULTRY MANURE ANIMAL SPECIALTIES, NEC FARM PRODUCTS, NEC CHOPPED, GROUND OR PULVERIZED HAY, STRAW OR RELATED	09131	SHELLS, OYSTER, CRAB, CLAM, ETC. MARINE ANIMAL SKINS, UNTANNED EXC. WHALE SEE 09123 MISCELLANEOUS MARINE PRODUCTS, NEC FISH HATCHERIES, FARMS
01929 0199	O9132 ANIMAL OR POULTRY MANURE ANIMAL SPECIALTIES, NEC FARM PRODUCTS, NEC CHOPPED, GROUND OR PULVERIZED HAY, STRAW OR RELATED AGRICULTURAL PRODUCTS EXC.	09131 09132 09139	SHELLS, OYSTER, CRAB, CLAM, ETC. MARINE ANIMAL SKINS, UNTANNED EXC. WHALE SEE 09123 MISCELLANEOUS MARINE PRODUCTS, NEC FISH HATCHERIES, FARMS PRESERVES FISH HATCHERIES, FARMS
01929 0199 01991	ANIMAL OR POULTRY MANURE ANIMAL SPECIALTIES, NEC FARM PRODUCTS, NEC CHOPPED, GROUND OR PULVERIZED HAY, STRAW OR RELATED AGRICULTURAL PRODUCTS EXC. ALFALFA 01992 CHOPPED, GROUND OR PULVERIZED	09131 09132 09139 098	SHELLS, OYSTER, CRAB, CLAM, ETC. MARINE ANIMAL SKINS, UNTANNED EXC. WHALE SEE 09123 MISCELLANEOUS MARINE PRODUCTS, NEC FISH HATCHERIES, FARMS PRESERVES FISH HATCHERIES, FARMS PRESERVES
01929 0199 01991	ANIMAL OR POULTRY MANURE ANIMAL SPECIALTIES, NEC FARM PRODUCTS, NEC CHOPPED, GROUND OR PULVERIZED HAY, STRAW OR RELATED AGRICULTURAL PRODUCTS EXC. ALFALFA 01992 CHOPPED, GROUND OR PULVERIZED ALFALFA	09131 09132 09139 098	SHELLS, OYSTER, CRAB, CLAM, ETC. MARINE ANIMAL SKINS, UNTANNED EXC. WHALE SEE 09123 MISCELLANEOUS MARINE PRODUCTS, NEC FISH HATCHERIES, FARMS PRESERVES FISH HATCHERIES, FARMS
01929 0199 01991 01992 01999	ANIMAL OR POULTRY MANURE ANIMAL SPECIALTIES, NEC FARM PRODUCTS, NEC CHOPPED, GROUND OR PULVERIZED HAY, STRAW OR RELATED AGRICULTURAL PRODUCTS EXC. ALFALFA 01992 CHOPPED, GROUND OR PULVERIZED ALFALFA FARM PRODUCTS, NEC	09131 09132 09139 098	SHELLS, OYSTER, CRAB, CLAM, ETC. MARINE ANIMAL SKINS, UNTANNED EXC. WHALE SEE 09123 MISCELLANEOUS MARINE PRODUCTS, NEC FISH HATCHERIES, FARMS PRESERVES FISH HATCHERIES, FARMS PRESERVES TROPICAL FISH HATCHERIES OR
01929 0199 01991 01992 01999 08	ANIMAL OR POULTRY MANURE ANIMAL SPECIALTIES, NEC FARM PRODUCTS, NEC CHOPPED, GROUND OR PULVERIZED HAY, STRAW OR RELATED AGRICULTURAL PRODUCTS EXC. ALFALFA 01992 CHOPPED, GROUND OR PULVERIZED ALFALFA FARM PRODUCTS, NEC FOREST PRODUCTS	09131 09132 09139 098 0989	SHELLS, OYSTER, CRAB, CLAM, ETC. MARINE ANIMAL SKINS, UNTANNED EXC. WHALE SEE 09123 MISCELLANEOUS MARINE PRODUCTS, NEC FISH HATCHERIES, FARMS PRESERVES FISH HATCHERIES, FARMS PRESERVES TROPICAL FISH HATCHERIES OR FARMS
01929 0199 01991 01992 01999 08 084	ANIMAL OR POULTRY MANURE ANIMAL SPECIALTIES, NEC FARM PRODUCTS, NEC CHOPPED, GROUND OR PULVERIZED HAY, STRAW OR RELATED AGRICULTURAL PRODUCTS EXC. ALFALFA 01992 CHOPPED, GROUND OR PULVERIZED ALFALFA FARM PRODUCTS, NEC FOREST PRODUCTS BARKS OR GUMS, CRUDE	09131 09132 09139 098 0989 09891	SHELLS, OYSTER, CRAB, CLAM, ETC. MARINE ANIMAL SKINS, UNTANNED EXC. WHALE SEE 09123 MISCELLANEOUS MARINE PRODUCTS, NEC FISH HATCHERIES, FARMS PRESERVES FISH HATCHERIES, FARMS PRESERVES TROPICAL FISH HATCHERIES OR FARMS METALLIC ORES



10112	IRON BENEFICIATING-GRADE	106	MANGANESE ORES
	ORES, CRUDE, OR IRON TO PROCESSING OR BENEFI CLATING	1061	MANGANESE ORES
	PLANTS	10611	MANGANESE ORES, CRUDE
10113	IRON CONCENTRATES OR AGGLOMERATES	10612	MANGANESE BENEFICIATING-GRADE ORE, CRUDE
102	COPPER ORES	10613	MANGANESE CONCENTRATES
1021	COPPER ORES		AGGLOMERATES
10211	CRUDE COPPER ORES	107	TUNGSTEN ORES
10212	COPPER CONCENTRATES OR	1071	TUNGSTEN ORES
	PRECIPITATES	10711	CRUDE TUNGSTEN ORES
103	LEAD OR ZINC ORES	10712	TUNGSTEN CONCENTRATES
1031	LEAD ORES	108	CHROMIUM ORES
10311	CRUDE LEAD ORES	1081	CHROMIUM ORES
10312	LEAD CONCENTRATES	10811	CRUDE CHROMIUM ORES
1032	ZINC ORES	10812	CHROMIUM CONCENTRATES
10321	CRUDE ZINC ORES	109	MISCELLANEOUS METAL ORES
10322	ZINC CONCENTRATES	1092	MISCELLANEOUS METAL ORES
1033	LEAD AND ZINC ORES COMBINED	10923	•
10331	CRUDE LEAD AND ZINC ORES		ETC)
10332	LEAD AND ZINC CONCENTRATES	10929	
10332	COMBINED	11	COAL
104	GOLD OR SILVER ORES	111	ANTHRACITE
1041	GOLD ORE	1111	ANTHRACITE
10411	CRUDE GOLD ORE OR TAILINGS	11111	RAW ANTHRACITE
10412	GOLD CONCENTRATES OR PRECIPITATES OR GOLD BULLION	11112	PREPARED ANTHRACITE GROUND OR PULVERIZED OTHER THAN FOR FUEL OR STEAM PURPOSES SEE
1042	SILVER ORE		29919
10421	CRUDE SILVER ORE OR INGS	112	BITUMINOUS COAL OR LIGNITE
10422	SILVER CONCENTRATES OR SILVER	1121	BITUMINOUS COAL
105	MILL BULLION	11211	RAW BITUMINOUS COAL
105 1051	BAUXITE OR OTHER ORES BAUXITE ORES OR OTHER ALUMINUM ORES	11212	PREPARED BITUMINOUS COAL EXC. GROUND OR OTHER THAN FOR FUEL OR STEAM PURPOSES SEE 29919
10511	CRUDE BAUXITE ORES	11219	BITUMINOUS COAL WASTE
10511	CALCINED OR ACTIVATED BAUXITE	1122	LIGNITE
T03T3	ORES	11221	LIGNITE, PREPARED OR RAW EXC.
10514	ALUMINUM ORES EXC. BAUXITE SEE 10511 AND 10513		GROUND OR OTHER THAN FOR FUEL OR STEAM PURPOSES SEE 29919



13	CRUDE PETROLEUM, NATURAL GAS OR GASOLINE	14413	INDUSTRIAL SAND, CRUDE, GROUND OR PULVERIZED ABRASIVE
131	CRUDE PETROLEUM OR NATU RAL GAS		SEE 14916 OR TREATED, OTHER THAN GROUND OR PULVERIZED SEE 32952
1311	CRUDE PETROLEUM	145	CLAY, CERAMIC OR REFRACTORY
13111	CRUDE PETROLEUM		MINERALS
1312	NATURAL GAS	1451	CERAMIC, CLAY OR REFRACTORY MINERALS, CRUDE EXC. GROUND
13121	NATURAL GAS		OR OTHERWISE TREATED SEE 3295
132	NATURAL GASOLINE EXC. LIQUEFIED PETROLEUM SEE 291	14511	BENTONITE, CRUDE EXC. GROUND OR OTHERWISE TREATED SEE 32952
1321	NATURAL GASOLINE EXC. LIQUEFIED PETROLEUM SEE 2912	14512	FIRE CLAY, CRUDE EXC. GROUND
13211	NATURAL GASOLINE EXC. LIQUEFIED PETROLEUM SEE 29121		OR OTHERWISE TREATED SEE 32952
14	NONMETALLIC MINERALS EXC. FUELS	14513	FULLERS EARTH, CRUDE GROUND OR OTHERWISE TREATED SEE 32952
141	DIMENSION STONE, QUARRY	14514	
1411	DIMENSION STONE, QUARRY EXC. DRESSED, POLISHED, SHAPED OR		EXC. GROUND OR OTHERWISE TREATED SEE 32952
14111	OTHERWISE FINISHED SEE 3281 DIMENSION STONE, QUARRY EXC. DRESSED, POLISHED, SHAPED OR	14515	FELDSPAR, CRUDE EXC. GROUND OR OTHERWISE TREATED SEE 32955
	OTHERWISE FINISHED SEE 32811-32819	14516	BRUCITE OR MAGNESITE, CRUDE EXC.GROUND OR OTHERWISE TREATED SEE 32953 OR 32959
142	CRUSHED OR BROKEN STONE OR RIPRAP	14519	CERAMIC OR CLAY NEC, CRUDE
1421	BROKEN OR CRUSHED STONE, OR RIPRAP EXC. GROUND OR	14313	EXC. GROUND OTHERWISE TREATED SEE 32951-32959
	OTHERWISE TREATED SEE 3295	147	CHEMICAL OR FERTILIZER
14211	AGRICULTURAL LIMESTONE, BROKEN OR CRUSHED EXC. GROUND		MINERALS
	OR OTHERWISE TED, SEE 32959	1471	CHEMICAL OR FERTILIZER MINERALS, CRUDE EXC. GROUND
14212	FLUXING LIMESTONE OR STONE, BROKEN OR CRUSHED		OR OTHERWISE TREATED SEE 2871 OR 3275
14219	BROKEN OR CRUSHED STONE OR RIPRAP, NEC EXC. GROUND OR OTHERWISE TED, SEE 32951-32959	14711	BARITE (BARYTES), CRUDE (HEAVY SPAR OR TIFF) GROUND OR OTHERWISE TREATED SEE 32959
144	GRAVEL OR SAND	14712	FLUORSPAR (FLUORITE OR FLORSPAR), CRUDE EXC. GROUND
1441	GRAVEL OR SAND EXC. ABRASIVE SEE 1491		OR OTHERWISE TREATED SEE 32959
14411	SAND (AGGREGATE OR BALLAST) EXC. ABRASIVE SEE 14916	14713	EXC. GROUND OR OTHERWISE
14412	GRAVEL (AGGREGATE OR BALLAST)		TREATED SEE 32959 OR 28121- 28129



14714	APATITE OR PHOSPHATE ROCK, CLAY OR SAND, EXC. GROUND OR OTHERWISE TREATED SEE 28194 OR 28712-28719	14919	NONMETALLIC MINERALS, NEC, LOAM, SOIL OR TOP SOIL, NEC EXC. GROUND OR OTHERWISE TREATED AT OTHER THAN MINE ITE SEE 32951-32959, OR UELS
14715	ROCK SALT, CRUDE, CRUSHED, LUMP OR EXC. SODIUM CHLORIDE (COMMON SALT), SEE 28991		SEE11111-11221 OR see STCC 6001-AJ for full DESCRIPTION
14716	SULPHUR, CRUDE, LIQUID, MOLTEN OR SOLID EXC. GROUND	1492	WATER EXC. CARBONATED OR MINERAL SEE 2086
	OR OTHERWISE TREATED SEE 32959	14921	RAW WATER, FOR CONSTRUCTION OR IRRIGATION PUR POSES
14719	CHEMICAL OR FERTILIZER MINERALS, NEC EXC. OR OTHERWISE TREATED SEE 28711-	14922	WATER, DRINKING EXC. BONATED OR MINERAL SEE 20861
	28719 OR 32951-32959	19	ORDNANCE OR ACCESSORIES
149	MISCELLANEOUS MINERALS EXC. FUELS SEE 111-112 OR 299	191	GUNS, HOWITZERS, RELATED EQUIPMENT OR PARTS, BORE OVER 30 MM (1. 18 INCH) EXC. SMALL
1491	MISCELLANEOUS MINERALS, NEC,CRUDE EXC. GROUND OR		ARMS OR PARTS 30 MM (1. 18 INCH) OR UNDER SEE 195
	OTHERWISE TREATED AT OTHER THAN MINE SITE SEE 3295, OR FUELS SEE 1111-1122 OR 2991	1911	GUNS, HOWITZERS, RELATED EQUIPMENT OR PARTS, BORE OVER 30 MM (1. 18 INCH) EXC. SMALL
14911	ANHYDRITE OR GYPSUM, CRUDE EXC. GROUND OR OTHERWISE TREATED AT OTHER THAN MINE		ARMS OR PARTS 30 MM (1. 18 INCH) OR UNDER SEE 1951
	SITE SEE 32956	19111	GUNS, HOWITZERS, RELATED EQUIPMENT OR PARTS, BORE OVER
14912	MICA, CRUDE EXC. GROUND OR OTHERWISE TREATED SEE 32957		30 MM (1. 18 INCH) EXC. SMALL ARMS OR PARTS 30 MM (1. 18
14913	NATIVE ASPHALT OR BITUMENS		INCH) OR UNDER SEE 19511- 19512
14914	PUMICE OR PUMICITE, EXC. GROUND OR OTHERWISE TREATED SEE 32959	192	AMMUNITION, OVER 30 MM (1. 18 INCH) EXC. FOR SMALL ARMS SEE 196
14915	PYROPHYLLITE, SOAPSTONE OR TALC, CRUDE EXC. GROUND OR OTHERWISE TREATED SEE 32954	1925	GUIDED MISSILES OR SPACE VEHICLES, COMPLETELY ASSEMBLED
14916	NATURAL ABRASIVES, FLOUR OR SIZED GRAINS, OR POWDERS EXC. INDUSTRIAL DIAMOND ABRASIVES SEE 32912, OR SAND SEE 14411-	19251	GUIDED MISSILES OR SPACE VEHICLES, COMPLETELY ASSEMBLED
	14413	1929	AMMUNITION OR RELATED PARTS, NEC EXC. SMALL ARMS SEE 1961
14917	PEAT, NATURAL EXC. OR OTHERWISE TREATED SEE 32959		OR PYROTECHNICS SEE 2899
14918	DIATOMACEOUS OR AL EARTH, CRUDE EXC. GROUND OR	19291	ARTILLERY AMMUNITION OR RELATED PARTS
	OTHERWISE TREATED AT OTHER THAN MINE SITE SEE 32952 OR 32959, OR FULLERS EARTH SEE 14513	19293	MILITARY BOMBS, MINES OR RELATED PARTS



19299	AMMUNITION OR RELATED PARTS, NEC, OR CHEMICAL WARFARE PROJECTILES, DEPTH CHARGES, GRENADES, ROCKETS, OTHER THAN GUIDED MISSILES OR EXC. SMALL	199	MISCELLANEOUS ORDNANCE, ACCESSORIES OR PARTS
		1991	MISCELLANEOUS ORDNANCE, ACCESSORIES OR PARTS
	ARMS SEE STCC 6001-AJ for full DESCRIPTION	19911	MISCELLANEOUS ORDNANCE, ACCESSORIES OR PARTS
193	FULL TRACKED COMBAT CLES OR PARTS	20	FOOD OR KINDRED PRODUCTS
1931	FULL TRACKED COMBAT CLES OR PARTS EXC. WHEELED TACTICAL	201	MEAT, POULTRY OR SMALL GAME, FRESH, CHILLED OR FROZEN
	COMBAT VEHICLES SEE 3711	2011	MEAT, FRESH OR CHILLED EXC. SALTED SEE 20132
19311	MILITARY TANKS OR PARTS EXC. TANK ENGINES SEE 35199	20111	CARCASSES (WHOLE OR PARTS), FABRICATED OR PRIMAL CUTS, OR
19312	MILITARY SELF-PROPELLED COMBAT WEAPONS OR PARTS		BONELESS MEAT, FRESH OR CHILLED
19313	FULL TRACKED COMBAT CLE OR PARTS EXC. TACTICAL COMBAT VEHICLES SEE 37114	20119	MEAT, FRESH OR CHILLED, NEC EXC. SAUSAGE, FRESH SEE 20133
194	MILITARY SIGHTING OR CONTROL	2012	MEAT FRESH-FROZEN
	EQUIPMENT EXC. OPTICAL LENSES OR PRISMS SEE 383	20121	CARCASSES (WHOLE OR PARTS), FABRICATED OR PRIMAL CUTS, OR BONELESS MEAT, FRESH FROZEN
1941	MILITARY SIGHTING OR CONTROL EQUIPMENT EXC. OPTICAL LENSES	20129	MEAT, FRESH FROZEN, NEC
	OR PRISMS SEE 3831	2013	MEAT PRODUCTS
19411	MILITARY SIGHTING OR CONTROL EQUIPMENT EXC. OPTICAL LENSES	20131	LARD
195	OR PRISMS SEE 38311 SMALL ARMS, 30 MM (1. 18 INCH) OR UNDER, OR PARTS	20132	MEATS OR SAUSAGE, CURED, DRIED, PRESERVED, SALTED OR SMOKED
1951	SMALL ARMS, 30 MM (1. 18	20133	SAUSAGE, FRESH
	INCH) OR UNDER, OR PARTS	20134	CANNED MEAT
19511	MACHINE GUNS, 30 MM (1. 18 INCH) OR UNDER, OR PARTS	20139	MEAT PRODUCTS, NEC
19512	SMALL ARMS, NEC, 30 MM (1. 18 INCH) OR UNDER, PARTS, NEC	2014	ANIMAL BY-PRODUCTS, INEDIBLE EXC. FATTY ACIDS 2899 OR FATTY ALCOHOLS SEE 2818
196	SMALL ARMS AMMUNITION, 30 MM OR UNDER (1. 18 INCH OR UNDER)	20141	HIDES, PELTS OR SKINS, NOT TANNED, CATTLE, HORSE, MULE, SHEEP OR SWINE
1961	SMALL ARMS AMMUNITION, 30MM OR UNDER (1. 18 OR UNDER) EXC. BLASTING OR DETONATING CAPS OR SAFETY FUSES SEE 2892	20143	GREASE OR INEDIBLE OR OTHER INEDIBLE ANIMAL OIL MILL PRODUCTS OR FOOTS
19611	OR FIREWORKS SEE 2899 SMALL ARMS AMMUNITION, 30MM	20144	ANIMAL REFUSE, TANKAGE, MEAT MEAL, OR DRIED OR RELATED ANIMAL BY-PRODUCTS
	OR UNDER (1. 18 OR UNDER) EXC. BLASTING OR DETONATING CAPS OR SAFETY FUSES SEE 28921 FIREWORKS SEE 28993	20149	ANIMAL BY-PRODUCTS, INEDIBLE, NEC



2015	DRESSED POULTRY OR BY- PRODUCTS OR SMALL OR BY- PRODUCTS, FRESH OR CHILLED	20261	BULK FLUID MILK, SKIM MILK OR CREAM
20151	DRESSED POULTRY OR SMALL GAME, FRESH OR CHILLED	20262	PACKAGED (GLASS OR FLUID MILK, SKIM MILK OR CREAM
20158	POULTRY OR SMALL GAME BY- PRODUCTS, FRESH OR CHILLED	20264	BUTTERMILK, CHOCOLATE MILK OR OTHER FLAVORED MILK DRINKS
2016	DRESSED POULTRY OR ED	203	CANNED OR PRESERVED FRUITS, VEGETABLES OR SEAFOOD
	PRODUCTS OR SMALL OR RELATED PRODUCTS, FRESH FROZEN	2031	CANNED OR CURED SEA
20161	DRESSED POULTRY OR SMALL GAME, FRESH FROZEN	20311	CANNED FISH OR OTHER FOOD, SEAFOOD CHOWDERS, SOUP OR STEWS OR LIVERS OR ROE EXC.
20168	POULTRY BY-PRODUCTS OR SMALL GAME BY-PRODUCTS, FRESH		DRIED, PICKLED, SALTED OR SEE 20314
2017	FROZEN PROCESSED POULTRY OR SMALL	20314	SMOKED, SALTED, PICKLED OR DRIED FISH
	GAME, OR EGGS	2032	CANNED SPECIALTIES
20171	CANNED POULTRY OR SMALL GAME	20321	CANNED BABY FOODS
20172	EGGS, CANNED, DRIED, FROZEN, LIQUID, ED, DESICCATED OR OTHER WISE PROCESSED	20322	CANNED SOUPS EXC. CANNED SEAFOOD SOUPS SEE 20311, FROZEN SOUPS SEE 20381, OR
202	DAIRY PRODUCTS		FROZEN SEAFOOD SOUPS SEE
2021	CREAMERY BUTTER	00000	20361
20211	CREAMERY BUTTER	20323	CANNED BEAN SPECIALTIES, PORK AND BEANS OR BAKED BEANS
2023	CONDENSED, EVAPORATED DRY MILK	20329	CANNED SPECIALTIES, NEC
20231	DRY MILK PRODUCTS	2033	CANNED FRUITS, JAMS, JELLIES, PRESERVES OR VEGETABLES EXC.
20233	EVAPORATED OR CONDENSED MILK PRODUCTS		SEAFOOD SOUPS SEE 2031 OR 2036, OR BABY FOODS OR SOUPS OTHER THAN SEAFOOD SEE 2032
20234	ICE CREAM MIX OR ICE MIX	20331	CANNED FRUITS
2024	ICE CREAM OR RELATED FROZEN DESSERTS	20332	CANNED VEGETABLES
20241	ICE CREAM OR RELATED FROZEN	20333	CANNED HOMINY OR MUSH ROOMS
	DESSERTS	20334	JUICE, FRUIT OR VEGE TABLE,
2025	CHEESE OR SPECIAL DAIRY PRODUCTS		OTHER THAN FROZEN EXC. CIDER SEE 20996
20251	CHEESE EXC. COTTAGE CHEESE	20336	CATSUP OR OTHER TOMATO SAUCES
	SEE 20252	20338	JAMS, JELLIES OR PRE SERVES
20258	CASEIN PRODUCTS SPECIAL DAIRY PRODUCTS BY-	20339	CANNED FRUITS OR VEGETABLES, NEC, OR NEC
4043Y	PRODUCTS, NEC	2034	DEHYDRATED OR DRIED FRUITS OR
2026	PROCESSED WHOLE MILK, SKIM MILK, CREAM OR FLUID PRODUCTS		VEGETABLES OR SOUP MIX EXC. FIELD DRY RIPE VEGETABLE FOOD SEE 0134



20341	DEHYDRATED OR DRIED FRUITS	20391	MIXED LOADS OF CANNED OR
20342	DEHYDRATED OR DRIED TABLES, OR SOUP MIXES EXC. FIELD DRY	20371	PRESERVED FRUITS, OR VEGETABLES, OF COMMODITIES IN THE GROUP EXCLUSIVELY,
	RIPE TABLE FOOD SEEDS SEE 01341-01349		WITHOUT SEPARATE WEIGHTS
20343	DEHYDRATED OR DRIED POTATOES	204	GRAIN MILL PRODUCTS
	OR PRODUCTS EXC. POTATO CHIPS SEE 20992	2041	FLOUR OR OTHER GRAIN PRODUCTS EXC. RICE SEE 2044 OR PREPARED FLOUR MIXES SEE 2045
2035	PICKLED FRUITS OR BLES, SALAD DRESSINGS, SEASONINGS, OR VEGETABLE SAUCES EXC. CATSUP	20411	WHEAT FLOUR EXC. BLENDED OR PREPARED SEE 20451-20452
	OR TOMATO SAUCES SEE 2033 SPICES SEE 2099	20412	WHEAT BRAN, MIDDLINGS SHORTS
20352	PICKLES OR OTHER PICKLED PRODUCTS	20413	CORN MEAL OR FLOUR EXC. ANIMAL OR POULTRY FEED SEE 20421-20423
20354	SALAD DRESSINGS, MAYON NAISE	20414	RYE FLOUR OR MEAL
	OR SALAD DRESSING TYPE SANDWICH SPREADS	20415	BUCKWHEAT FLOUR OR MEAL
20359	SAUCES OR SEASONINGS, EXC.	20416	OAT MEAL OR FLOUR
	CATSUP OR TOMATO SAUCES SEE 20336 OR ES SEE 20997	20418	GRAIN MILL BY-PRODUCTS EXC.
2036	FRESH OR FROZEN (PACKAGED) FISH OR OTHER SEAFOOD		WHEAT BRAN, MID DLINGS, RED DOG OR SEE 20412
20361	FROZEN PROCESSED (PACKAGED) FISH OR OTHER SEAFOOD	20419	FLOUR OR OTHER GRAIN PRODUCTS, NEC
20362	FRESH PROCESSED (PACKAGED) FISH OR OTHER SEAFOOD	2042	PREPARED FEED, ANIMAL, FISH OR POULTRY, OTHER THAN DOG, CAT OR OTHER PET FOOD, NEC
2037	FROZEN FRUITS, OR FRUIT JUICES		EXC. CHOPPED, GROUND OR HAY, STRAW OR RELATED PRODUCTS SEE 0199
20371	FROZEN FRUITS	20421	PREPARED FEED, ANIMAL, FISH
20372	FROZEN JUICES OR ADES		OR POULTRY, OTHER THAN DOG,
20373	FROZEN VEGETABLES		CAT OR OTHER PET FOOD, NEC EXC. SEE 20423, OR CHOPPED,
20379	FROZEN FRUITS OR VEGETABLES IN MIXED LOADS OR MIXED WITH FROZEN FRUIT JUICES		GROUND OR PULVERIZED STRAW OR RELATED see STCC 6001-AJ FOR FULL DESCRIPTION
2038	FROZEN SPECIALTIES	20423	CANNED FEED, ANIMAL, OR
20381	FROZEN PREPARED FOODS OR SOUPS EXC. SEA FOODS SEE		POULTRY, OTHER THAN DOG, CAT OR OTHER PET FOOD, NEC
	20361	2043	CEREAL PREPARATIONS
2039	MIXED LOADS OF CANNED OR PRESERVED FRUITS, OR VEGETABLES, WITHOUT SEPARATE	20431	COOKED CEREALS, FLAKED, GRANULATED, POPPED, PUFFED, ROLLED, ROASTED OR SHREDDED
	WEIGHTS	20432	CEREALS, UNCOOKED
		2044	MILLED RICE, FLOUR OR MEAL
		20441	RICE, CLEANED



20442	RICE FLOUR, BRAN OR MEAL	2052	BISCUITS, CRACKERS OR PRETZELS
20443	BREWERS RICE MILLED RICE OR BY-PRODUCTS, NEC	20521	BISCUITS, CRACKERS OR PRETZELS
2045	BLENDED OR PREPARED EXC.	20529	DRY BAKERY PRODUCTS, NEC
2043	MILLING FLOUR FROM GRAIN SEE	206	SUGAR, BEET OR CANE
20452	2041 ED, SELF-RISING) PREPARED FLOUR MIXES PANCAKE,	2061	SUGAR MILL PRODUCTS OR BY- PRODUCTS
	CAKE, BISCUIT, PIE CRUST MIXES, ETC.	20611	RAW CANE OR BEET SUGAR
2046	WET CORN MILLING OR SORGHUM GRAIN (MILO) PRODUCTS, VIZ.	20616	SUGAR MOLASSES EXC. BLACKSTRAP SEE 20617
	OIL, STARCH, SUGAR, SYRUP OR SIMILAR PRODUCTS OR BY-	20617	BLACKSTRAP MOLASSES
	PRODUCTS EXC. TABLE SYRUPS OR	20618	BAGASSE
	STARCH BASE DESSERT POWDERS SEE 2099. SEE STCC 6001-AJ FOR FULL DESCRIPTION	20619	SUGAR MILL PRODUCTS OR BY-PRODUCTS, NEC
20461	CORN SYRUP	2062	SUGAR, REFINED, CANE BEET
20462	CORN STARCH	20621	SUGAR, GRANULATED OR POWDERED, SUGAR CUBES OR
20463	CORN SUGAR		TABLETS
20464	DEXTRINE, CORN, TAPIOCA OR OTHER	20622	SUGAR, LIQUID OR SYRUP
20465	CORN OIL	20625	SUGAR REFINING BY-PRODUCTS
		20626	MOLASSES BEET PULP
20466	STARCH (POTATO, WHEAT, RICE, ETC.) EXC. CORN 20462	20629	SUGAR, REFINED, CANE OR BEET, NEC
20467	WET PROCESS CORN OR LAR MILL BYPRODUCTS	207	CONFECTIONERY OR RELATED PRODUCTS
20469	WET PROCESS CORN MILLING OR SIMILAR MILL NEC	2071	CANDY OR OTHER CONFECTIONERY PRODUCTS
2047	DOG, CAT OR OTHER PET FOOD, NEC	20711	CANDY OR CANDY BARS, OR PACKAGED
20471	DOG, CAT OR OTHER PET FOOD, NEC EXC. CANNED 20472	20712	NUTS, COATED, COOKED, ROASTED OR SALTED
20472	CANNED DOG, CAT OR OTHER PET FOOD, NEC	20713	CHOCOLATE OR COCOA PRODUCTS
205	BAKERY PRODUCTS		OR BYPRODUCTS
2051	BREAD OR OTHER BAKERY PRODUCTS EXC. BISCUITS,	20714	CHEWING GUM
	CRACKERS, PRETZELS OR OTHER DRY BAKERY SEE 2052	20719	CONFECTIONERY OR RELATED PRODUCTS, NEC
20511	BREAD OR OTHER BAKERY PRODUCTS EXC. BISCUITS,	208	BEVERAGES OR FLAVORING EXTRACTS
	CRACKERS, PRETZELS OR OTHER DRY BAKERY SEE 20521-20529	2082	MALT LIQUORS



20821	BEER, ALE, PORTER, STOUT OR OTHER FERMENTED MALT LIQUORS, IN BARRELS, BOTTLES, CANS OR KEGS	20914	COTTONSEED CAKE OR MEAL OR BY-PRODUCTS EXC. TON LINTERS OR REGINS SEE 20915 OR FATTY SEE 28994
20823	MALT EXTRACTS OR BREWERS	20915	COTTON LINTERS OR REGINS
2083	SPENT GRAINS MALT	2092	SOYBEAN OIL OR BY-PRODUCTS EXC. EDIBLE COOKING OILS SEE 2096 OR FATTY ACIDS SEE 2899
20831	MALT	20921	SOYBEAN OIL, CRUDE OR REFINED
20832	MALT FLOUR OR SPROUTS		EXC. EDIBLE ING OILS SEE 20961
20839	MALT PRODUCTS OR BY-PRODUCTS, NEC	20923	
2084	WINES, BRANDY OR BRANDY SPIRITS		MEAL OR OTHER BY-PRODUCTS EXC. FATTY ACIDS SEE 28994
20841	WINE, BRANDY OR BRANDY SPIRITS OR FRUIT SPIRITS	2093	NUT OR VEGETABLE OILS OR BY- PRODUCTS EXC. CORN 2046, COTTONSEED SEE 2091, SOYBEAN
2085	DISTILLED, RECTIFIED OR BLENDED LIQUORS EXC. BRANDY OR BRANDY SPIRITS SEE 2084		SEE 2092, EDIBLE COOKING OILS SEE 2096, OILS FOR MEDICINAL USE SEE 2831 OR FATTY see STCC 6001-AJ FOR FULL
20851	DISTILLED, RECTIFIED OR BLENDED LIQUORS EXC. BRANDY, BRANDY SPIRITS FRUIT SPIRITS SEE 20841	20931	DESCRIPTION
20859	BY-PRODUCTS OF LIQUOR		20961
	DISTILLING OR MINERAL WATERS, BOTTLED, CANNED OR IN BULK EXC. DRINKING PLAIN OR SPRING WATERS SEE 1492	20933	NUT OR VEGETABLE OILS EXC. CORN SEE 20465, COTTONSEED SEE 20911, SOYBEAN SEE 20921, LINSEED SEE 20931, EDIBLE
20861	SOFT DRINKS OR MINERAL WATERS, BOTTLED, CANNED OR IN BULK EXC. DRINKING PLAIN OR SPRING WATERS SEE 14921		COOKING OILS SEE 20961, OILS FOR MEDICINAL PURPOSES SEE 28311. SEE STCC 6001-AJ FOR FULL DESCRIPTION
2087	MISCELLANEOUS FLAVORING EXTRACTS, SYRUPS OR COMPOUNDS EXC. CHOCOLATE SYRUPS SEE 2071	20939	NUT OR VEGETABLE OIL CAKE OR MEAL OR OTHER BY-PRODUCTS, NEC EXC. CORN SEE 20469, COTTONSEED SEE 20914, SOYBEAN SEE 20923 OR FATTY ACIDS SEE
20871	MISCELLANEOUS FLAVORING EXTRACTS, SYRUPS OR COMPOUNDS EXC. CHOCOLATE SYRUPS SEE 20713	2094	28994 MARINE FATS OR OILS EXC. OILS FOR MEDICINAL PURPOSES SEE 2831, FATTY ACIDS SEE 2899 OR
209	MISCELLANEOUS FOOD RATIONS OR		FATTY ALCOHOLS SEE 2818
2001	KINDRED PROD UCTS	20941	MARINE OIL MILL PRODUCTS
2091	COTTONSEED OIL OR DUCTS EXC. EDIBLE OILS SEE 2096 OR FATTY ACIDS SEE 2899	20942	MARINE OIL MILL BY-PRODUCTS VIZ. MEAL, SCRAP OR TANKAGE
20911	COTTONSEED OIL, CRUDE OR	2095	ROASTED COFFEE OR COFFEE
	REFINED EXC. EDIBLE ING OILS SEE 20961	20951	ROASTED COFFEE OR COFFEE



2096	MARGARINE, SHORTENING OR TABLE OILS OR OTHER EDIBLE	213	CHEWING OR SMOKING TOBACCO, OR SNUFF
	FATS OR OILS, NEC EXC. CORN OIL SEE 2046	2131	CHEWING OR SMOKING TOBACCO OR SNUFF
20961	SHORTENING OR COOKING OR SALAD OILS EXC. CORN OIL SEE	21311	CHEWING TOBACCO
	20465	21312	SMOKING TOBACCO
20962	MARGARINE	21313	SNUFF
2097	ICE, NATURAL OR MANUFACTURED	214	STEMMED OR REDRIED TOBACCO
20971	ICE, NATURAL OR MANUFACTURED	2141	STEMMED OR REDRIED TOBACCO
2098	MACARONI, SPAGHETTI, VERMICELLI OR NOODLES OR	21411	TOBACCO, STEMMED OR REDRIED
	PRODUCTS THEREOF, DRY EXC.	21419	TOBACCO BY-PRODUCTS, LEAF
	CANNED SEE 2032	22	TEXTILE MILL PRODUCTS
20981	MACARONI, SPAGHETTI, VERMICELLI OR NOODLES OR	221	COTTON BROAD-WOVEN FABRICS
	PRODUCTS THEREOF, DRY EXC. CANNED SEE 20329	2211	COTTON BROAD-WOVEN FABRICS, INCLUDING FINISHED EXC.
2099	MISCELLANEOUS FOOD RATIONS, NEC		CARPETS, MATS OR RUGS SEE 2271-2272 OR TIRE CORD OR FABRICS SEE 2296
20991	DESSERTS (READY TO MIX)	22111	COTTON DUCK OR ALLIED FABRICS
20992	CHIPS (POTATO, CORN, ETC.)	22111	COTTON SHEETINGS, UN-FINISHED
20993	SWEETENING SYRUPS OR MOLASSES	22112	(GRAY GOODS) OR OTHER ALLIED
20994	BAKING POWDER OR YEAST	00112	PRODUCTS
20995	MIXED LOADS OF FOOD OR KINDRED PRODUCTS, SEPARATE	22113	COTTON OR CHIEFLY COTTON BLANKETS
	WEIGHTS, CONSISTING OF COMMODITIES NOT FOUND EXCLUSIVELY IN THE 203 GROUP	22119	COTTON BROAD-WOVEN FABRICS, NEC, FINISHED, OR COTTON BROAD-WOVEN SPECIALTIES EXC.
20996	CIDER OR VINEGAR		CARPETS, MATS OR RUGS SEE 22711 22721, OR TIRE CORD OR
20997	SPICES		FABRICS SEE 22961
20998	TEA OR INSTANT TEA	222	MAN-MADE FIBRE OR SILK BROAD- WOVEN FABRICS
20999	FOOD PREPARATIONS OR BY- PRODUCTS, NEC	2221	MAN-MADE OR GLASS FIBRE BROAD-WOVEN FABRICS, UDING
21	TOBACCO PRODUCTS EXC. INSECTICIDES SEE 28		FINISHED EXC. CARPETS, MATS OR RUGS SEE 2271 OR 2272, OR
211	CIGARETTES		TIRE CORD OR FABRICS SEE 2296
2111	CIGARETTES	22211	MAN-MADE OR GLASS FIBRE BROAD-WOVEN FABRICS EXC.
21111	CIGARETTES EXC.SEE 28311		CARPETS, MATS OR RUGS 22711 OR 22721, OR TIRE CORD OR
212	CIGARS		FABRICS SEE 22961
2121	CIGARS	22213	MAN-MADE FIBRE BLANKETS,
21211	CIGARS		INCLUDING CHIEFLY MAN-MADE FIBRE



2222	SILK-WOVEN FABRICS, IN- CLUDING FINISHED EXC. CARPETS, MATS OR RUGS 2271 OR 2272, OR TIRE CORD OR FABRICS SEE 22961	2279	CARPETS, MATS OR RUGS, NEC, ALL MATERIALS EXC.CORK SEE 2494, HARD SURFACE FLOOR COVERINGS SEE 3992 OR RUBBER SEE 3061
22221	SILK-WOVEN FABRICS, IN- CLUDING FINISHED EXC. CARPETS, MATS OR RUGS 22711 OR 22721, OR TIRE CORD OR FABRICS SEE 22961	22799	CARPETS, MATS OR RUGS, NEC, ALL MATERIALS EXC.ORK SEE 24941, HARD SURFACE FLOOR COVERINGS SEE 39921 OR RUBBER SEE
223	WOOL BROAD-WOVEN FABRICS	228	THREAD OR YARN
2231	WOOL BROAD-WOVEN INCLUDING	2281	YARN
	DYED OR FIN-ISHED EXC. CARPETS, MATS OR RUGS SEE	22811	COTTON YARN
	2271 OR 2272	22813	WOOL THREAD OR YARN
22311	WOOL BROAD-WOVEN INCLUDING DYED OR FINISHED EXC. CARPETS, MATS OR RUGS SEE	22819	YARN, NEC EXC. HEMP, JUTE, LINEN OR RAMIE
00010	22711 OR 22721, OR BLANKETS SEE 22313	2284	THREAD EXC. HEMP, JUTE,LINEN OR RAMIE SEE 2299R WOOL SEE 2281
22313	WOOL OR CHIEFLY WOOL BLANKETS	22841	THREAD EXC. HEMP, JUTE, LINEN
224	NARROW FABRICS, COTTON, SILK OR WOOL, OR GLASS OTHER MAN- MADE FIBRES		OR RAMIE SEE 22999 OR WOOL SEE 22813
2241	NARROW FABRICS, COTTON, SILK	229	MISCELLANEOUS TEXTILEGOODS
	OR WOOL, OR GLASS OTHER MAN- MADE FIBRES	2291	FELT GOODS EXC. FELT SEE 2351 OR 2352, OR WOVEN WOOL FELTS OR WOOL HAIRCLOTH SEE 2231
22411	NARROW FABRICS, COTTON, SILK OR WOOL, OR GLASS OTHER MAN- MADE FIBRES	22911	FELT GOODS EXC. FELT SEE 23511 OR 23521, OR WOVEN WOOL FELTS OR WOOLHAIRCLOTH SEE
225	KNIT FABRICS		22311
2251	KNIT FABRICS	2292	LACE GOODS, INCLUDING DYED OR
	KNIT FABRICS		FINISHED EXC. EMBROIDERIES SEE 2395
227	FLOOR COVERINGS EXC. SEE 249, HARD SURFACE FLOOR COVERINGS SEE 399 OR RUBBER SEE 306	22921	LACE GOODS, INCLUDING DYED OR FINISHED EXC. EMBROIDERIES SEE 23951
2271	WOVEN CARPETS, MATS ORRUGS, TEXTILE YARN	2293	PADDINGS, UPHOLSTERY FILLINGS, BATTING OR DING
22711	WOVEN CARPETS, MATS OR RUGS, TEXTILE YARD		EXC. EXPANDED PLASTICS SEE 3071, FOAM OR SPONGE RUBBER SEE 3061 WOOD EXCELSIOR PADS
2272	TUFTED CARPETS, RUGS ORMATS, TEXTILE FIBRE		OR WRAPPERS SEE 2429
22721	TUFTED CARPETS, RUGS OR MATS, TEXTILE FIBRE	22931	PADDINGS, UPHOLSTERY FILLINGS, BATTING OR DING EXC. EXPANDED PLASTICS SEE 30716, FOAM OR SPONGE RUBBER SEE 30613 OR WOOD EXCELSIOR PADS WRAPPERS SEE 24294



2294	TEXTILE WASTE, PROCESSED OR	22992	JUTE GOODS EXC. BAGS SEE
	RECOVERED FIBRES OR FLOCK EXC. PACKING OR WIPING CLOTHS		23931
22941	RAGS SEE 2299 TEXTILE WASTE, PROCESSED OR	22994	PACKING OR WIPING CLOTHS OR RAGS (PROCESSED TEXTILE WASTES)
22711	RECOVERED FIBRES OR FLOCK EXC. PACKING OR CLOTHS OR RAGS SEE 22994	22995	VEGETABLE FIBRES EXC. COTTON SEE 20915 OR 22999
2295	ARTIFICIAL LEATHER, OILCLOTH	22999	TEXTILE GOODS, NEC
	OR OTHER COATED OR IMPREGNATED FABRICS, INCLUDING FINISHED, SUCH AS	23	APPAREL OR OTHER TEXTILE PRODUCTS OR KNIT APPAREL
	LAMINATED, METALIZED, VARNISHED, WATERPROOFED, WAXED, ETC. EXC. RUBBER-see	231	MENS, YOUTHS OR BOYS CLOTHING OR UNIFORMS LEATHER OR SHEEP LINED, OR RAINCOATS SEE 238
22951	STCCAA FOR FULL DESCRIPTION ARTIFICIAL LEATHER, OILCLOTH OR OTHER COATED OR IMPREGNATED FABRICS,	2311	MENS, YOUTHS OR BOYS CLOTHING OR UNIFORMS LEATHER OR SHEEP LINED SEE 2386 OR RAINCOATS 2385
	INCLUDING FINISHED, SUCH AS LAMINATED, METALIZED, VARNISHED, WATERPROOFED, WAXED, ETC. EXC. RUBBERIZED	23111	MENS, YOUTHS OR BOYS CLOTHING OR UNIFORMS LEATHER OR SHEEP LINED
	SEE 30619. SEE STCC 6001-AJ FOR FULL DESCRIPTION	233	SEE 23861 OR RAINCOATS SEE 23851 WOMENS, MISSES, OR
2296	CORD OR FABRICS, TIRE, FUEL CELL, INDUSTRIAL BELTING OR FOR SIMILAR USES		INFANTS CLOTHING EXC. FUR SEE 237, RAINCOATS SEE 238 OR SURGICAL SEE 384
22961	CORD OR FABRICS, TIRE, FUEL CELL, INDUSTRIAL BELTING OR FOR SIMILAR USES	2331	WOMENS, MISSES, OR INFANTS CLOTHING EXC. FUR SEE 2371, RAINCOATS SEE 2385 OR SURGICAL SEE 3842
2297	WOOL OR MOHAIR, SCOURED, COMBED OR CARBONIZED, OR WOOL OR MOHAIR GREASE, NOILS, NUBS, TOPS OR SLUGS	23311	WOMENS, MISSES, OR INFANTS CLOTHING EXC. FUR SEE 23711, RAINCOATS SEE 23851 OR SURGICAL 38421
22971	WOOL OR MOHAIR, CARBONIZED OR SCOURED	235	CAPS, HATS OR MILLINERY OR HAT BODIES EXC. FUR SEE 237
22972	TOPS, ALL FIBRES, SED, COMBED OR CONVERTED	2351	MILLINERY EXC. BRAIDS OR TRIMMINGS SEE 2396 OR SEE
22973	TEXTILE FIBRES, LAPS, ILS, NUBS, ROVING, OR SLUBS, PREPARED FOR SPINNING, COMBED	23511	2371 MILLINERY EXC. BRAIDS OR
	OR CON VERTED		TRIMMINGS SEE 23961 OR FUR SEE 23711
22974	WOOL OR MOHAIR GREASE	2352	CAPS OR HATS OR HAT BODIES
2298	CORDAGE OR TWINE		EXC. FUR SEE 2371 OR MILLINERY SEE 2351
22981	CORDAGE OR TWINE	23521	CAPS OR HATS OR HAT BODIES
2299	TEXTILE GOODS, NEC		EXC. FUR SEE 23711 MILLINERY SEE 23511
22991	BONDED FIBRE FABRICS FELTS, WOVEN SEE 22311 UNWOVEN SEE 22911	237	FUR GOODS EXC. SHEEP



2371	LINED CLOTHING SEE 238FUR GOODS EXC. SHEEP LINED CLOTHING SEE 2386	23911	WINDOW CURTAINS EXC. SEE 22921
02711		23912	DRAPERIES OR TAPESTRIES
23711	FUR GOODS EXC. SHEEP LINED CLOTHING SEE 23861	2392	TEXTILE HOUSEFURNISHINGS EXC. CURTAINS, DRAPERIES OR
238	MISCELLANEOUS APPAREL OR ACCESSORIES		TAPESTRIES SEE 2391, EMBROIDERED SEE 2395 OR LACE SEE 2292
2381	GLOVES, MITTENS OR LININGS, DRESS OR WORK EXC. ASBESTOS SEE 3292, ALLLEATHER SEE 3151,SEE 3071, RUBBER SEE OR FUR SEE 2371	23921	
23811	DRESS GLOVES, MITTENS OR	23922	SHEETS OR PILLOWCASES EXC. EMBROIDERED SEE 23951
	LININGS EXC. ALL LEATHERSEE 31511, PLASTIC SEE30719 OR FUR SEE 23711	23923	TOWELS OR WASHCLOTHS EMBROIDERED SEE 23951
23812	WORK GLOVES OR MITTENS EXC. ASBESTOS SEE 32929, ALL LEATHER SEE 31511, PLASTIC SEE	23924	TABLECLOTHS OR NAPKINS RELATED ARTICLES ROIDERED SEE 23951 OR LACE SEE 22921
	30719 OR RUBBER SEE 30619	23925	PILLOWS
2384	ROBES OR DRESSING GOWNS EXC. CHILDRENS OR INFANTS SEE 2331	23926	MOPS OR DUSTERS
23841	ROBES OR DRESSING GOWNS EXC. CHILDRENS OR SEE 23311	23927	SLIP COVERS EXC. EMBROIDERED SEE 239511
2385	RAINCOATS OR OTHER WATERPROOF OUTER GARMENTS EXC. OILED	23928	COMFORTERS OR QUILTS EMBROIDERED SEE 23951
	FABRIC SEE 2311 OR VULCANIZED SEE 3061	23929	TEXTILE NEC EXC. EMBROIDERED SEE 23951 OR LACE SEE 22921
23851	RAINCOATS OR OTHER PROOF OUTER GARMENTS OILED FABRIC	2393	TEXTILE BAGS EXC. OR LAUNDRY SEE 2392 OR PLASTIC SEE 2643
	SEE 23111 VULCANIZED RUBBER SEE 30619	23931	TEXTILE BAGS EXC. OR LAUNDRY SEE 23929 OR PLASTIC SEE
2386	LEATHER OR SHEEP LINED CLOTHING EXC. LEATHER GLOVES	2204	26431
	OR MITTENS SEE 3151, FUR GARMENTS SEE 2371	2394	CANVAS PRODUCTS EXC. SEE 2393
23861	LEATHER OR SHEEP LINED	23941	TENTS
23001	CLOTHING EXC. LEATHER GLOVES OR MITTENS SEE 31511, FUR GARMENTS SEE 23711	23942	AWNINGS OR SHADES
		23943	TARPAULINS
2387	APPAREL BELTS	23944	SAILS
23871	APPAREL BELTS	23949	CANVAS PRODUCTS, NEC BAGS SEE 23931
2389	APPAREL, NEC	2395	TEXTILE PRODUCTS, PLEATED,
23891	APPAREL, NEC		QUILTED, DECORATIVE OR
239	MISCELLANEOUS FABRICATED TEXTILE PRODUCTS		NOVELTY STITCHED, OR RUFFLED OR TUCKED
2391	CURTAINS OR DRAPERIES EXC. LACE CURTAINS		



23951	TEXTILE PRODUCTS, OR QUILTED, INCLUDING EMBROIDERED, DECORATIVE OR NOVELTY STITCHED, OR RUFFLED OR TUCKED	24119	PRIMARY FOREST OR WOOD RAW MATERIALS, NEC EXC. FROM SAWMILLS SEE 24211-24299, FROM OR VENEER MILLS SEE 24321, FROM PULP MILLS SEE
2396	APPAREL FINDINGS, TEXTILE, OR RELATED PRODUCTS, OR AUTOMOTIVE MINGS	242	26111 OR see STCC 6001-AJ FOR FULL DESCRIPTION SAWMILL OR PLANING MILL
23961	APPAREL FINDINGS, TEXTILE, OR RELATED PRODUCTS, OR AUTOMOTIVE MINGS	PRODUCTS EXC. BOX BOXES SEE 244, MIL PLYWOOD OR VENEER	PRODUCTS EXC. BOX SHOOKS OR BOXES SEE 244, MILL WORK, PLYWOOD OR VENEER SEE 243 OR TEXTILE MACHINERY WOOD SHAPES
2399	FABRICATED TEXTILE PRODUCTS, NEC	2421	OR TURNINGS SEE 355 LUMBER OR DIMENSION EXC. BOX
23991	AUTOMOBILE SEAT COVERS		SHOOKS OR BOXES SEE 2441, MILLWORK SEE 2431, PLYWOOD OR
23993	SLEEPING BAGS		VENEER SEE 2432 OR TEXTILE
23994	PARACHUTES		MACHINERY WOOD SHAPES OR TURNINGS SEE 3552
23999	FABRICATED TEXTILE PRODUCTS, NEC	24211	LUMBER, ROUGH OR SOFTWOOD CUT STOCK OR FLOORING
24	LUMBER OR WOOD PRODUCTS EXC. FURNITURE SEE 25	24212	SAWED TIES (RAILROAD, MINE, ETC.)
241	PRIMARY FOREST OR WOOD RAW MATERIALS VIZ. LOGS, PILING, POSTS, PULPWOOD, WOOD CHIPS, EXC. FROM SAWMILLS SEE 242, FROM PLYWOOD OR VENEER MILLS	24214	HARDWOOD DIMENSION STOCK OR FURNITURE PARTS OR VEHICLE STOCK
		24215	HARDWOOD FLOORING
	SEE 243, see STCC 6001-AJ FOR FULL DESCRIPTION	24219	LUMBER OR DIMENSION STOCK, NEC
2411	PRIMARY FOREST OR WOOD RAW MATERIALS VIZ. LOGS, PILING, POSTS, PULPWOOD, WOOD CHIPS, ETC.	2429	MISCELLANEOUS SAWMILL OR PLANING MILL PRODUCTS, VIZ. SHINGLES, COOPERAGE STOCK, ETC.
24111	SAWLOGS	24291	
24112	HEWN RAILROAD OR MINE TIES		COOPERAGE STOCK
24113	SHORT LOGS OR WOOD BOLTS	24293	SHAVINGS OR SAWDUST
24114	PULPWOOD LOGS	24294	EXCELSIOR, BALED OR
24115	PULPWOOD OR OTHER WOOD CHIPS	24299	SAWMILL OR PLANING MILL
24116	WOOD POSTS, POLES OR PILING		PRODUCTS, NEC EXC. BOX
24117	FUELWOOD, HOGFUEL OR CORDWOOD		SPRINGS OR BOXES SEE 24416, MILLWORK SEE 24311-24319,
24118	WOOD MINE PROPS OR MINE TIMBERS		PLYWOOD OR VENEER SEE 24321 OR TEXTILE MACHINERY WOOD see STCC 6001-AJ FOR FULL DESCRIPTION
		243	MILLWORK OR WOOD PRODUCTS OR PLYWOOD OR VENEER



2431	MILLWORK OR CABINETWORK, TO BE BUILT IN EXC. COVERED SEE 3442 OR PREFABRICATED	24411	BOXES, CASES, CRATES OR CARRIERS EXC. ANIMAL OR POULTRY
	STRUCTURAL WOOD PRODUCTS SEE 2433	24412	CARRIERS, COOPS OR CRATES, ANIMAL OR
	2439	24413	FRUIT OR VEGETABLE BAS KETS
24311	WINDOW UNITS, WOOD		OR HAMPERS OR TILL BOXES OR BASKETS
24312	WINDOW SASH OR COMBINATION SCREEN AND STORM SASH, WOOD EXC. WINDOW SCREENS, WOOD FRAMED	24414	BASKETS OR HAMPERS EXC. AMBULANCE OR UNDERTAKER SEE 39941, BAIT OR FISH SEE
24313	WINDOW OR DOOR FRAMES OR JAMS, WOOD		39491, FRUIT OR TABLE SEE 24413 OR TOY SEE 39411
24314	DOORS OR SHUTTERS OR UNITS,	24415	COOPERAGE
	WOOD	24416	BOX SHOOKS
24316	WOOD MOULDINGS	24419	WOODEN CONTAINERS, NEC, OR CONTAINER NEC
24319	MILLWORK, NEC, OR CABINETWORK, TO BE BUILT IN EXC. METAL COVERED SEE 34421- 34425 OR ATED STRUCTURAL WOOD	249	MISCELLANEOUS WOOD PRODUCTS EXC. CONTAINERS SEE 244
2432	PRODUCTS SEE 24332-24391 PLYWOOD OR VENEER OR BUILT-UP	2491	TREATED WOOD PRODUCTS, CREOSOTED, OR TREATED WITH OTHER PRESERVATIVES
2432	WOOD EXC. PLY WOOD OR VENEER SEE 2441 OR WOOD BOARD OR HARDBOARD SEE 2499	24911	WOOD PILING, POSTS, OR TIMBERS, ETC., CREOSOTED, OR TREATED WITH OTHER
24321	PLYWOOD OR VENEER OR BUILT-UP WOOD EXC. PLYWOOD OR VENEER CONTAINERS SEE 24411-24414,	24912	PRESERVATIVES
	HARD BOARD SEE 24993 OR WOOD PARTICLE BOARD SEE 24996		CREOSOTED, OR TREATED WITH OTHER PRESERVATIVES
2433	PREFABRICATED WOODEN BUILDINGS OR PANELS OR	24913	LUMBER, CREOSOTED OR TREATED WITH OTHER PRESERVATIVES
	SECTIONS	24914	PLYWOOD, VENEER OR BUILT-UP
24332	PREFABRICATED BUILDINGS, WOOD		WOOD, CREOSOTED OR TREATED WITH OTHER PRESERVATIVES
24333	READY-CUT WOOD BUILDINGS OR PANELS OR SECTIONS PREFABRICATED BUILDINGS	24919	TREATED WOOD PRODUCTS, NEC, CREOSOTED, OR ED WITH OTHER PRESERVATIVES
2434	KITCHEN CABINETS, WOOD	2492	RATTAN, BAMBOO OR WARE EXC.
24341	KITCHEN CABINETS, WOOD	2472	FURNITURE SEE 25, BASKETS OR
2439	STRUCTURAL WOOD NEC		HAMPERS SEE 2441
24391	PREFABRICATED STRUCTURAL MEMBERS OR WOOD	24921	RATTAN, BAMBOO OR WARE EXC. FURNITURE SEE 25, BASKETS OR HAMPERS SEE 24413 OR 24414
244	WOODEN CONTAINERS	2493	LASTS OR RELATED PRODUCTS,
2441	WOODEN CONTAINERS OR BOX		ALL MATERIALS
	SHOOKS	24931	LASTS OR RELATED PRODUCTS, ALL MATERIALS



2494	CORK PRODUCTS	24999	WOOD PRODUCTS, NEC EXC.
24941	CORK PRODUCTS		CONTAINERS SEE 24411-24414 OR 24419
2495	HAND TOOL HANDLES	25	FURNITURE OR FIXTURES
24951	HAND TOOL HANDLES	251	HOUSEHOLD OR OFFICE FURNITURE
2496	SCAFFOLDING EQUIPMENT OR LADDERS		EXC. CONCRETE SEE 327, STONE SEE 328 OR TERRA COTTA SEE 326
24961	SCAFFOLDING EQUIPMENT	2511	BENCHES, CHAIRS, ROCKERS OR
24962	LADDERS OR LADDER PARTS		STOOLS, HOUSEHOLD OR OFFICE EXC. CONCRETE SEE 3271, STONE
2497	WOODEN WARE, NOVELTIES FLATWARE		SEE 3281 OR TERRA COTTA SEE 3269
24971	WOODEN WARE	25111	
24972	WOODEN NOVELTIES OR WARE		STOOLS, HOUSEHOLD OR OFFICE EXC. CONCRETE SEE 32719,
2498	WOOD PRODUCTS, NEC EXC. CONTAINERS SEE 2441		STONE SEE 32819 TERRA COTTA SEE 32699
24981	POLES, RODS OR STAKES, FINISHED	2512	TABLES OR DESKS, HOUSEHOLD OR OFFICE EXC. CONCRETE SEE
24982	BILLBOARDS OR SIGN OR RELATED ARTICLES		3271, STONE 3281 OR TERRA COTTA SEE 3269
24983	SEATS, BATHTUB OR LAUNDRY TUB COVERS, RADIATOR COVERS OR GUARDS, SINK DRAIN OR RELATED ARTICLES	25121	TABLES OR DESKS, HOUSEHOLD OR OFFICE EXC. CONCRETE SEE 32719, STONE SEE 32819 OR TERRA COTTA SEE 32699
24985	BOTTLE STOPPERS, ICE CREAM STICKS, PAINT PAD DLES OR PENCIL SLATS	2513	DAVENPORTS, SOFAS, ES, LOVE SEATS OR SETTEES, HOUSEHOLD OR OFFICE
24987	QUILTING FRAMES OR CURTAIN STRETCHERS	25131	DAVENPORTS, SOFAS, ES, LOVE SEATS OR SETTEES, HOUSEHOLD OR
24988 2499	BOARDS OR TABLES, IRONING WOOD PRODUCTS, NEC EXC.	2514	BUFFETS, SERVERS OR CORNER CLOSETS, HOLD
2499	CONTAINERS SEE 2441	25141	BUFFETS, SERVERS, CHINA OR
24992	SKIDS, PALLETS OR PLATFORMS		CORNER CLOSETS, HOLD
	EXC. METAL SEE 35373	2515	BEDSPRINGS OR FOR ALL PURPOSES
24993	HARDBOARD	05151	
24994	MASTS, SPARS OR OARS, WOODEN, OR RELATED BOAT ACCESSORIES	25151	BED OR BOX SPRINGS, OR MATTRESSES, OR ASSEMBLED SPRINGS OR SPRING CUSHIONS
24995	PIPE, CONDUIT, OR FITTINGS, WOODEN		EXC. AUTO SEATS OR BACKS SEE 25312 OR PADDING OR UPHOLSTERY FILLINGS SEE 22931
24996	WOOD PARTICLE BOARD	25153	CHAIR OR SOFA BEDS, OR STUDIO
24997	FENCING OR GATES, WOOD		COUCHES, OR CONVERTIBLE SOFAS
24998	WOOD REELS OR SPOOLS TEXTILE MACHINERY SPOOLS SEE 35522	2516	BEDS, DRESSERS, CHESTS DRAWERS OR VANITIES, HOUSEHOLD OR OFFICE EXC. HOSPITAL BEDS SEE 2599



25161	BEDS, DRESSERS, CHESTS DRAWERS OR VANITIES, HOUSEHOLD OR OFFICE EXC. HOSPITAL BEDS SEE 25991	25319	PUBLIC BUILDING FURNITURE, NEC EXC. CONCRETE SEE 32719, STONE SEE 32819 OR TERRA COTTA SEE 32699
2517	CABINETS OR CASES, HOLD OR OFFICE EXC. CABINETS SEE 2514, PLAY CASES SEE 2541 OR	254	LOCKERS, PARTITIONS OR SHELVING OR OFFICE OR RE FIXTURES
	2542 OR WOOD KITCHEN CABINETS SEE 2434	2541	WOOD LOCKERS, PARTITIONS OR SHELVING OR OFFICE OR STORE
25171	RADIO, PHONOGRAPH OR TELEVISION CABINETS		FIXTURES EXC. REFRIGERATED CABINETS, CASES OR LOCKERS SEE 3585
25173	FILING CABINETS OR CASES	05411	
25174	KITCHEN CABINETS EXC. WOOD SEE 24341	25411	WOOD LOCKERS, PARTITIONS OR SHELVING OR OFFICE OR STORE FIXTURES EXC. REFRIGERATED
25179	CABINETS, NEC, OR CASES, NEC, HOUSEHOLD OR OFFICE EXC.		CABINETS, CASES OR LOCKERS SEE 35853
	CHINA CABINETS SEE 25141, DISPLAY CASES SEE 25411 OR 25421, OR EN CABINETS SEE 24341 OR 25174	2542	METAL LOCKERS, OR SHELVING OR OFFICE OR STORE FIXTURES EXC. REFRIGERATED CABINETS, CASES OR LOCKERS SEE 3585, OR SAFES
2518	INFANTS OR CHILDRENS FURNITURE		OR VAULTS SEE 3492
25181	INFANTS OR CHILDRENS FURNITURE	OFFICE OR REFRIGERAT	METAL LOCKERS, OR SHELVING OR OFFICE OR STORE FIXTURES EXC. REFRIGERATED CABINETS, CASES OR LOCKERS SEE 35853, OR
2519	HOUSEHOLD OR OFFICE		SAFES OR SEE 34921
	FURNITURE, NEC EXC. SEE 3271, STONE SEE 3281 OR TERRA COTTA SEE 3269	259	MISCELLANEOUS FURNITURE OR FIXTURES EXC. SEE 327, STONE SEE 328 TERRA COTTA SEE 326
25199	HOUSEHOLD OR OFFICE FURNITURE, NEC EXC. SEE 32719, STONE SEE 32819 OR TERRA COTTA SEE 32699	2591	VENETIAN BLINDS, SHADES, AWNINGS, CURTAIN RODS OR ACCESSORIES EXC. CANVAS AWNINGS OR SHADES SEE 2394
253	PUBLIC BUILDING OR ED	25911	VENETIAN BLINDS, SHADES,
	FURNITURE EXC. CONCRETE SEE 327, STONE SEE 328 OR TERRA COTTA SEE 326	23911	AWNINGS, CURTAIN RODS OR ACCESSORIES EXC. CANVAS AWNINGS OR SHADES SEE 23942
2531	PUBLIC BUILDING OR ED FURNITURE EXC. CONCRETE SEE 3271, STONE 3281 OR TERRA COTTA SEE 3269	2599	FURNITURE OR FIXTURES, N.E.C. EXC. CONCRETE SEE 3271, STONE SEE 3281 OR TERRA COTTA SEE 3269
25311	SCHOOL FURNITURE	25991	HOSPITAL BEDS
25312	SEATS FOR PUBLIC CONVEYANCES VIZ. AIRCRAFT, AUTOMOBILE, RAILROAD TRUCK OR SCHOOL BUS	23771	1701 1111 2120
25314	SEATS, AUDITORIUM, BLEACHER, CIRCUS, STADIUM OR THEATRE		



25999	FURNITURE OR FIXTURES, NEC, OR RESTAURANT FURNITURE EXC. TABLE ARM CHAIRS SEE 25311,	2642	ENVELOPES EXC. SEE 2649
		26421	ENVELOPES EXC. SEE 26491
	DENTAL, HOSPITAL, OPERATING ROOM OR OPTICIANS SEE 38412,	2643	PAPER BAGS
	HOSPITAL BEDS SEE 25991,	26431	PAPER BAGS
	CONCRETE SEE 32719, STONE SEE 32819 or TERRA COTTA SEE	2644	WALLPAPER
	32699. SEE STCC 6001-AJ FOR FULL DESCRIPTION	26441	WALLPAPER
26	PULP, PAPER OR ALLIED PRODUCTS	2645	DIE-CUT PAPER OR PAPERBOARD PRODUCTS OR CARDBOARD
261	PULP OR PULP MILL PRODUCTS	26451	OFFICE SUPPLIES
2611	PULP OR PULP MILL PRODUCTS	26452	COATED
26111	PULP	26453	PAPERBOARDCLOSURES, FOR
26112	PULP MILL BY-PRODUCTS		BOTTLES, CANS OR JARS VIZ. CAPS,COVERS, TOPS, ETC.
262	PAPER EXC. BUILDING SEE 266	26459	DIE-CUT PAPER PRODUCTS, NEC, OR PAPERBOARD PRODUCTS OR
2621	PAPER EXC. BUILDING SEE 2661		CARDBOARD, NEC
26211	NEWSPRINT	2646	PRESSED OR MOLDED PULP GOODS
26212	GROUND WOOD PAPER, UN-COATED	26461	BITUMINOUS FIBRE PIPE, SEWER
26213	PRINTING PAPER, COATED UNCOATED, COATED GROUND-WOOD PAPER, GROUNDWOOD PAPER CONTAINING LESS THAN 60		OR DRAINAGE OR CONDUIT OR FITTINGS
		26462	EGG CARTONS, CASES OR RELATED ARTICLES
	PERCENT GROUND-WOOD, COATED OR WRITING PAPER	26469	PRESSED OR MOLDED PULP GOODS, N. E. C.
26214	WRAPPING PAPER,OR COARSE PAPER	2647	SANITARY PAPER PRODUCTS
26217	SPECIAL INDUSTRIAL PAPER OR PAPER CAR LINERS	26471	SANITARY TISSUES OR HEALTH PRODUCTS
26218	SANITARY TISSUE STOCK	26472	SANITARY OR COTTON SANITARY NAPKINS OR TAMPONS
26219	PAPER, NEC EXC. BUILDINGPAPER SEE 26611-26619	2649	MISCELLANEOUS CONVERTED PAPER OR PAPERBOARD UCTS
263	FIBREBOARD, PAPERBOARD PULPBOARD EXC. BUILDING	26491	STATIONERY OR STATIONERY ENVELOPES, TABLETS OR RELATED
2631	INSULATING BOARD SEE		ARTICLES
	266FIBREBOARD, PAPERBOARD PULPBOARD EXC. BUILDING INSULATING BOARD SEE	26492	WRAPPING PRODUCTS (GIFT WRAP, ETC.)
26311	FIBREBOARD,	26495	BUSINESS MACHINE
	PAPERBOARDPULPBOARD EXC. BUILDING INSULATING BOARD SEE 26611-26619	26497	PACKING CUSHIONS, LINERS OR RELATED ARTICLES
264	CONVERTED PAPER OR BOARD PRODUCTS EXC. CONTAINERS OR BOXES SEE 265	26499	CONVERTED PAPER NEC, OR PAPERBOARD PRODUCTS, NEC



265	CONTAINERS OR BOXES, PAPERBOARD, FIBREBOARD	271	
	PULPBOARD	2711	NEWSPAPERS
2651	CONTAINERS OR BOXES,	27111	NEWSPAPERS
	PAPERBOARD, FIBREBOARD PULPBOARD EXC. BUTTER,	272	PERIODICALS
26511	CONTAINERS OR BOXES,	2721	PERIODICALS
	PAPERBOARD, FIBREBOARD	27211	PERIODICALS
	PULPBOARD EXC. BUTTER, FROZEN FOOD, ICE CREAM MARGARINE	273	BOOKS
	BOXES OR CONTAINERS SEE 26542-26549	2731	BOOKS
26514		27311	BOOKS
26514	BASKETS, HAMPERS OR TILL BOXES, PAPERBOARD OR	274	MISCELLANEOUS PRINTED
	FIBREBOARD	2741	MATTER MISCELLANEOUS PRINTED
26515	PALLETS, SKIDS OR PLATFORMS, PAPERBOARD	27411	MATTER CATALOGUES,
2654			DIRECTORIES, BUSINESS SERVICE
2654	SANITARY FOOD CONTAINERS		TIONS OR ADVERTISING MATERIALS
26542	BOTTLES OR CARTONS OR OTHER LIQUID-TIGHT FOOD CONTAINERS	27415	CARDS OR TICKETS EXC.
26543	PAPER, FIBREBOARD, BOARD OR		GREETING CARDS SEE 27711
	PULPBOARD CANS, COVERS, CUPS, PAILS, STRAWS OR TUBS	27417	LABELS, SEALS, TAGS OR WRAPPERS EXC. GOVERNMENT
26545			STAMP SEE 27419 OR ING SEE
26545	PAPER PLATES, DISHES, FORKS, SPOONS OR RELATED ARTICLES		27711
26549	SANITARY FOOD NEC	27419	PRINTED MATTER, NEC, OR BLUEPRINTS, BUILDING PLANS OR
2655	FIBRE CANS, DRUMS OR TUBES OR		COMMERCIAL DESIGNS
	SIMILAR EXC. SANITARY FOOD CONTAINERS SEE 2654	276	MANIFOLD BUSINESS FORMS
26551		2761	MANIFOLD BUSINESS FORMS
26551	FIBRE CANS, DRUMS OR TUBES OR SIMILAR EXC. SANITARY FOOD	27611	MANIFOLD BUSINESS FORMS
	CON TAINERS SEE 26542-26549	277	GREETING CARDS, SEALS, LABELS
266	BUILDING PAPER OR BUILDING		OR TAGS
2661	BOARD	2771	GREETING CARDS, SEALS, LABELS
2001	BUILDING PAPER OR BUILDING BOARD	00011	OR TAGS
26611	INSULATING BOARD	27711	GREETING CARDS, SEALS, LABELS OR TAGS
26612	CONSTRUCTION PAPER	278	BLANKBOOKS, LOOSE LEAF
26613	WALLBOARD EXC. HARDBOARD SEE		BINDERS OR DEVICES
20013	24993	2781	BLANKBOOKS, LOOSE LEAF
26614	INSULATING MATERIAL EXC.		BINDERS OR DEVICES
	INSULATING BOARD SEE	27811	BLANKBOOKS, PADS OR TABLETS
26615	26611 CONSTRUCTION PANELS, PARTITIONS, SIDING OR FORMS	27812	LOOSE LEAF BINDERS OR DEVICES
2661927		279	SERVICE INDUSTRIES FOR PRINTING TRADES
Z0013Z/	BOARD, NEC PRINTED MATTER		INTINITING INADES



2791	SERVICE INDUSTRIES FOR PRINTING TRADES	28139	INDUSTRIAL GASES, NEC, COMPRESSED, SOLID OR
27911	SERVICE INDUSTRIES FOR PRINTING TRADES, INCLUDING ELECTROTYPE, ENGRAVERS, LITHOGRAPHIC ORSTEREOTYPE PLATES, SHELLS, BLOCKS OR BARS		LIQUEFIED EXC. CHEMICAL WARFARE GASES SEE 28188, AMMONIA OR AMMONIA COMPOUNDS SEE 28191 OR 28198, CHLORINE SEE 28128 OR FLUORINE SEE 28100. SEE STCC 6001-AJ FOR FULL DESCRIPTION
28	CHEMICALS OR ALLIED PRODUCTS	2814	CRUDE PRODUCTS FROM COAL TAR,
281	INDUSTRIAL INORGANIC OR ORGANIC CHEMICALS EXC. PESTICIDES SEE 287,DRUGS,		NATURAL GAS OR PETROLEUM EXC. ASPHALT, PITCHES OR TAR SEE 2911
	MEDICINAL CHEMICALS OR MEDICINES SEE 283, NAVAL STORES ORDISTILLATION PRODUCTS see STCC 6001-AJ FOR FULL DESCRIPTION	28141	CRUDE PRODUCTS FROM COAL TAR, NATURAL GAS OR PETROLEUM EXC. ASPHALT, PITCHES OR TAR SEE 29116
2812	POTASSIUM OR SODIUM COMPOUNDS OR OTHER BASIC INORGANIC COMPOUNDS OR CHLORINE	2815	CYCLIC INTERMEDIATES OR DYES OR ORGANIC PIGMENTS (LAKES OR TONERS)
28121	INORGANIC BLEACHING COMPOUNDS EXC. CHLORINE SEE 28128	28151	CYCLIC INTERMEDIATES BENZENE, TOLUENE, NAPHTHALENE, ANTHRACENE, PYRIDINE,
28122	SODIUM ALKALIES		CARBAZOLE OR OTHER CYCLIC CHEMICAL PRODUCTS
28123	SODIUM COMPOUNDS EXC. SODIUM ALKALIES SEE	28152	CYCLIC INTERMEDIATES BENZENE, TOLUENE, NAPHTHALENE,
28124	POTASSIUM ALKALIES		ANTHRACENE, PYRIDINE,
28125	POTASSIUM COMPOUNDS EXC. POTASSIUM ALKALIES SEE 28124		CARBAZOLE OR OTHER CYCLIC CHEMICAL PRODUCTS (SEE ALSO 28151)
28126	BARIUM, CALCIUM, MAGNESIUM OR STRONTIUM COMPOUNDS EXC.	28156	ORGANIC DYES
	BLEACHES SEE 28121 OR 28422		ORGANIC PIGMENTS (LAKES OR TONERS)
28128	CHLORINE	2816	INORGANIC PIGMENTS EXC.
28129	ALKALIES, NEC		BLACKS SEE 2899 OR IC COLOR PIGMENTS SEE 2815
2813	INDUSTRIAL GASES, COMPRESSED, LIQUEFIED OR SOLID EXC. CHEMICAL WARFARE GASES SEE 2818, AMMONIA OR FLUORINE SEE 2819 OR CHLORINE SEE 2812	28161	TITANIUM PIGMENTS
		28162	LEAD PIGMENTS
		28163	ZINC PIGMENTS
28132	ACETYLENE	28169	INORGANIC PIGMENTS, NEC EXC.
28133	CARBON DIOXIDE	20109	BLACKS SEE 28996 OR ORGANIC COLOR PIGMENTS SEE 28158
28134	ELEMENTAL GASES	2818	INDUSTRIAL ORGANIC CHEMICALS, NEC EXC. GRAIN ALCOHOL FOR BEVERAGE PURPOSES SEE 2085, ESSENTIAL OILS OR FATTY ACIDS SEE 2899, ORGANIC DYES SEE 2815, PAINTS ORSEE STCC 6001- AJ FOR FULL DESCRIPTION



28180	MISCELLANEOUS ACYCLIC ORGANIC CHEMICAL (SEE ALSO 28181 AND 28182) EXC. ORGANIC DYES SEE	28194	INDUSTRIAL INORGANIC ACIDS EXC. NITRIC SEE 28192, OR SULPHURIC SEE 28193
28181	28156 MISCELLANEOUS ACYCLIC ORGANIC	28195	COBALT, COPPER, IRON, NICKEL OR ZINC COMPOUNDS
	CHEMICAL EXC. ORGANIC DYES SEE 28156	28196	ALUMINUM COMPOUNDS
28182	MISCELLANEOUS ACYCLIC ORGANIC CHEMICAL EXC. ORGANIC DYES	28197	RADIO-ACTIVE OR NUCLEAR CHEMICALS
	SEE 28156	28198	ANHYDROUS AMMONIA
28183	MISCELLANEOUS CYCLIC CHEMICAL PRODUCTS	28199	INDUSTRIAL INORGANIC CHEMICALS, NEC EXC. MINING,
28184	ALCOHOLS		MILLING OR PREPARING NATURAL BORON, SODIUM OR POTASSIUM
28185	GLYCOLS OR GLYCERINES		COMPOUNDS SEE 14713, OR HOUSEHOLD BLEACHES SEE 28422.
28186	ORGANIC ACIDS OR SALTS EXC. ACID DYES SEE 28151-28158, OR FATTY ACIDS SEE 28994		SEE STCC 6001-AJ FOR FULL DESCRIPTION
28187	MISCELLANEOUS ACYCLIC INORGANIC PRODUCTS (SEE ALSO 28180, 28181, EXC. ORGANIC DYES SEE 28156	282	PLASTIC MATERIALS OR SYNTHETIC FIBRES, RESINS OR RUBBER EXC. GLASS SEE 322, PLASTIC OR RUBBER PRODUCTS SEE 30 OR KNITTING, SPINNING,
28188	CHEMICAL WARFARE GASES		THROWING OR WEAVING FIBRES SEE 22
28189	INDUSTRIAL ORGANIC CALS, NEC EXC. GRAIN ALCOHOL FOR BEVERAGE PURPOSES SEE 28511-28519, PLASTIC MATERIALS, SYNTHETIC (see STCC 6001-	2821	PLASTIC MATERIALS OR SYNTHETIC FIBRES, RESINS, RUBBERS OR IZABLE ELASTOMERS EXC.
2819	AJ FOR FULL DESCRIPTION) INDUSTRIAL INORGANIC CHEMICALS, NEC EXC. MINING, MILLING OR PREPARING NATURAL BORON, SODIUM OR POTASSIUM	28211	PLASTIC MATERIALS OR SYNTHETIC RESINS OR NONVULCANIZABLE ELASTOMERS EXC. FABRICATED PLASTIC PRODUCTS SEE 30711-30719
	COMPOUNDS SEE 1471, OR HOUSEHOLD BLEACHES SEE 2842. SEE STCC 6001-AJ FOR FULL DESCRIPTION.	28212	SYNTHETIC RUBBERS NIZABLE ELASTOMERS) EXC. FABRICATED RUBBER PRODUCTS SEE 30611-30619
28190	INDUSTRIAL INORGANIC CHEMICALS, NEC (SEE ALSO 28199) EXC. MINING, ING OR	28213	SYNTHETIC FIBERS EXC. GLASS SEE 32293
	OTHERWISE PREPARING NATURAL BORON, OR POTASSIUM COMPOUNDS SEE 14713, OR HOUSEHOLD see STCC 6001-AJ FOR FULL DESCRIPTION	283	DRUGS (BIOLOGICAL OR BOTANICAL PRODUCTS) (MEDICINAL CHEMICALS OR PHARMACEUTICAL PREPARATIONS)
28191	AMMONIA OR AMMONIUM COMPOUNDS EXC. ANHYDROUS AMMONIA SEE 28198	2831	DRUGS (BIOLOGICAL OR BOTANICAL PRODUCTS) (MEDICINAL CHEMICALS OR PHARMACEUTICAL PREPARATIONS)
28192	NITRIC ACID	28311	DRUGS FOR HUMAN USE
28193	SULPHURIC ACID	28312	DRUGS FOR VETERINARY USE



284	SOAP OR OTHER CLEANING PREPARATIONS, COSMETICS, PERFUMES OR OTHER TOILET	2851	PAINTS, ENAMELS, LACQUERS, SHELLACS OR VARNISHES, OR ALLIED PRODUCTS EXC. BONE,
2841	SOAP OR OTHER DETERGENTS EXC. SPECIALTY CLEANERS SEE 2842, SHAMPOOS OR SHAVING PRODUCTS SEE 2844 OR SYNTHETIC		CARBON LAMP BLACKS SEE 2899, CAULKING COMPOUNDS SEE 2891, INORGANIC OR see STCC 6001-AJ FOR FULL DESCRIPTION
28411	GYLCERIN SEE 2818 SYNTHETIC ORGANIC DETERGENTS	28511	PAINTS, ENAMELS, LACQUERS, SHELLACS OR VARNINISHES
20411	EXC. SYNTHETIC GLYCERIN SEE 28185	28512	PAINT OILS, SOLVENTS OR THINNERS, PAINT DRYING
28419	SOAP OR OTHER DETERGENTS EXC. SHAMPOOS OR SHAVING PRODUCTS,		INGREDIENTS OR RELATED PRODUCTS
	SEE 28441, SPECIALTY CLEANERS SEE 28422-28423 OR SYNTHETIC	28513	PUTTY
	ORGANIC DETERGENTS SEE 28411	28519	PAINTS, ENAMELS, LACQUERS, SHELLACS OR VARNISHES OR
2842	SPECIALTY CLEANING, POLISHING OR SANITATION PREPARATIONS, OR HOUSEHOLD BLEACHES EXC. SOAP OR DETERGENTS SEE 2841 PESTICIDAL PREPARATIONS SEE 2879		ALLIED NEC, INCLUDING MIXED SHIPMENTS EXC. BONE, CARBON OR LAMP BLACKS 28996, CALKING COMPOUNDS see STCC 6001-AJ FOR FULL DESCRIPTION
20422		286	GUM OR WOOD CHEMICALS
28422	SPECIALTY CLEANING, POLISHING OR SANITATION PREPARATIONS, OR HOUSEHOLD BLEACHES EXC. CIDAL PREPARATIONS SEE 28799	2861	GUM OR WOOD CHEMICALS EXC. SYNTHETIC DYES SEE 2815 OR SYNTHETIC CHEMICALS OR TANNING
28423	WAXES OR POLISHING RATIONS OR RELATED PRODUCTS		MATERIALS SEE 2818
2843	SURFACE ACTIVE OR ING AGENTS, SULFONATED OILS OR ASSISTANTS SURFACE ACTIVE OR ING AGENTS,	28612	GUM OR WOOD CHEMICALS EXC. SYNTHETIC DYES SEE 28151- 28158 OR SYNTHETIC ORGANIC CHEMICALS OR TANNING
20131	SULFONATED OILS OR ASSISTANTS		MATERIALS SEE 28181-28189
2844	COSMETICS, PERFUMES OR OTHER TOILET EXC. ESSENTIAL OILS	287	AGRICULTURAL CHEMICALS
	SEE 2899, OR SYNTHETIC FLA VORING OR PERFUME MATERIALS SEE 2818	2871	FERTILIZERS EXC. MILLED, MINED OR OTHERWISE PREPARED NATURAL BORON, SODIUM OR POTASSIUM COM-
28441	COSMETICS, PERFUMES OR OTHER TOILET EXC. ESSENTIAL OILS SEE 28999, OR SYNTHETIC FLAVORING OR PERFUME MATERIALS SEE 28189	28712	SUPERPHOSPHATE SOLUTION OR NITROGEN FERTILIZER SOLUTION
		28714	MISCELLANEOUS FERTILIZER COMPOUNDS
285	PAINTS, ENAMELS, LACQ UERS, SHELLACS OR VARNISHES, OR ALLIED PRODUCTS EXC. BONE, CARBON LAMP BLACKS, CALKING COMPOUNDS OR PRINTERS SEE	28719	FERTILIZERS, NEC EXC. MILLED, MINED OR OTHERWISE PREPARED NATURAL BORON, SODIUM OR POTASSIUM COMPOUNDS SEE 14713
	289, INORGANIC OR see STCC 6001-AJ FOR FULL DESCRIPTION	2879	MISCELLANEOUS AGRICULTUR AL CHEMICALS



28799	AGRICULTURAL CHEMICALS, NEC, FUNGICIDES, HERBICIDES OR PLANT HORMONES, HOUSEHOLD OR INDUSTRIAL PESTICIDAL	29111	GASOLINE OR JET OR HIGH VOLATILE PETROLEUM FUELS EXC. NATURAL GAS OR LINE SEE 13121 OR 13211
	PREPARATIONS, OR AGRICULTURAL DISINFECTANTS, INSECTICIDES OR see STCC 6001-AJ FOR FULL	29112	KEROSENE EXC. JET FUELS SEE 29111
	DESCRIPTION	29113	DISTILLATE FUEL OIL
289	MISCELLANEOUS CHEMICAL PRODUCTS	29114	PETROLEUM LUBRICATING OR SIMILAR OILS, COMPOUNDS OR DERIVATIVES
2891	ADDRESIVES GENERAL GLASS	29115	PETROLEUM LUBRICATING GREASES
28911	ADHESIVES, CEMENTS, GLUES, SIZES, CALKING COMPOUNDS OR SEALANTS EXC. ASBESTOS CEMENT SEE 32921-32929	29116	ASPHALT PITCHES OR TARS, FROM PETROLEUM, COAL COKE OVEN OR NATURAL GAS OILS OR OTHER LOW VOLATILE PETROLEUM FUELS
2892	EXPLOSIVES EXC. AMMUNITION SEE 1929 OR 1961 FIREWORKS OR SEE 2899	29119	PETROLEUM REFINING PRODUCTS, NEC EXC. LIQUEFIED PETROLEUM
28921	EXPLOSIVES EXC. AMMUNITIONTION SEE 19291-		GASES SEE OR PETROLEUM COKE SEE 29913
	19299, 19611, FIREWORKS OR TECHNICS SEE 28993	2912	LIQUEFIED GASES, COAL OR PETROLEUM
2893	PRINTING INK	29121	LIQUEFIED GASES, COAL OR
28931	PRINTING INK		PETROLEUM
2899	CHEMICALS OR CHEMICAL PREPARATIONS, NEC	295	PAVING OR ROOFING MATERIALS
28991	SALT, COMMON	2951	ASPHALT PAVING BLOCKS OR MIXTURES, INCLUDING CREOSOTED
28993	FIREWORKS OR		WOOD, TAR OR SITION OF ASPHALT OR TAR WITH OTHER
28994	FATTY ACIDS		MATERIALS
28995	WATER TREATING COMPOUNDS	29511	ASPHALT PAVING BLOCKS OR
28996	BLACKS		MIXTURES, INCLUDING SOTED WOOD, TAR OR SITION OF ASPHALT OR TAR WITH OTHER
28997	MISCELLANEOUS CHEMICAL		MATERIALS
	COMPOUNDS (ALSO SEE 28998) EXC. SEALANTS SEE 28911	2952	ASPHALT COATINGS OR FELTS OR ROOFING CEMENTS EXC. PAINT
28998	MISCELLANEOUS CHEMICAL COMPOUNDS (ALSO SEE 28997) EXC. SEALANTS SEE 28911		SEE 2851 OR LINOLEUM OR TILE CEMENT SEE 2891
28999	CHEMICAL PRODUCTS, NEC EXC. SEALANTS SEE 28911	29521	ASPHALT OR TAR SATURATED FELTS, BOARDS OR ROOFING
29	PETROLEUM OR COAL PRODUCTS	29522	ASPHALT OR TAR CEMENTS COATINGS OR ROOFING CEMENTS
291	PRODUCTS OF PETROLEUM		OR PITCHES EXC. LINOLEUM OR TILE CEMENT SEE 28911
2911	REFINING PETROLEUM REFINING PRODUCTS EXC. LIQUEFIED PETROLEUM GASES SEE 2912 PETROLEUM COKE SEE 2991	29523	ASPHALT SHEATHINGS, SHINGLES OR SIDINGS



29529	ASPHALT COATINGS OR FELTS, NEC EXC. PAINT 28511-28519 OR LINOLEUM OR TILE CEMENT SEE 28911	30212	PLASTIC FOOTWEAR, ING FABRIC WITH PLASTIC SOLES
		303	RECLAIMED RUBBER
299	MISCELLANEOUS COAL OR	3031	RECLAIMED RUBBER
	PETROLEUM PRODUCTS	30311	RECLAIMED RUBBER
2991	MISCELLANEOUS COAL OR PETROLEUM PRODUCTS EXC. PETROLEUM REFINERY SEE 2911	304	RUBBER OR PLASTIC HOSE BELTING
29911	COAL OR COKE BRIQUETTES (FUEL	3041	RUBBER OR PLASTIC HOSEBELTING
	BRICKS), INCLUDING ANTHRACITE CULM, BITUMINOUS SLACK, CHARCOAL,	30411	RUBBER OR PLASTIC BELTS OR BELTING
29912		30412	RUBBER OR PLASTIC HOSE
29912	PEAT OR SAWDUST LUBRICANTS OR SIMILAR COMPOUNDS EXC. PETROLEUM REFINERY SEE 29114	306	MISCELLANEOUS FABRICATED RUBBER PRODUCTS
29913	OR 29115 PETROLEUM COKE EXC.	3061	MISCELLANEOUS FABRICATED RUBBER PRODUCTS
	BRIQUETTES SEE 29911	30613	SPONGE OR FOAM RUBBER GOODS
29914	COKE PRODUCED FROM COAL	30614	RUBBER FLOOR OR WALL
29915	DISTILLATE OR RESIDUAL FUEL OIL FROM COAL REFINING	30618	COVERINGS FABRICATED RUBBER PRODUCTS, NEC EXC. ELASTIC
29919	COAL OR PETROLEUM PRODUCTS, NEC EXC. DYES, DYE (CYCLIC) INTERMEDIATES SEE 28151-28158 OR PETROLEUM REFINERY SEE 29111-29119		WEBBING SEE 22411, ELASTIC WEBBING PRODUCTS OR RUBBERIZED FABRIC GARMENTS SEE 23, SYNTHETIC RUBBERS SEE 28212, see STCC 6001-AJ FOR FULL DESCRIPTION
30	RUBBER OR MISCELLANEOUS PLASTICS PRODUCTS	30619	FABRICATED RUBBER PRODUCTS, NEC EXC. ELASTIC WEBBING SEE
301	RUBBER TIRES OR INNER TUBES		22411, ELASTIC WEBBING
3011	RUBBER TIRES OR INNER TUBES		PRODUCTS OR RUBBERIZED FABRIC GARMENTS SEE 23, SYNTHETIC
30111	RUBBER PNEUMATIC TIRES PARTS		RUBBERS SEE 28212, see STCC 6001-AJ FOR FULL DESCRIPTION
30114	RUBBER INNER TUBES	307	MISCELLANEOUS PLASTIC
30115	TREAD RUBBER OR RUBBER TIRE SUNDRIES OR REPAIR MATERIALS		PRODUCTS
30119	RUBBER TIRES OR RELATED	3071	MISCELLANEOUS PLASTIC PRODUCTS EXC. ARTIFICIAL
302	PRODUCTS, NECRUBBER OR PLASTIC FOOTWEAR	30711	LEATHER SEE 2295 OR TIC MATERIALS SEE 2821 PLASTIC DINNERWARE OR HOUSEWARES
3021	RUBBER OR PLASTIC FOOTWEAR, INCLUDING FABRICWITH RUBBER OR PLASTICSOLES	30712	
1	FOOTWEAR, RUBBER OR RUBBER SOLED FABRIC, CANVASWITH RUBBER SOLES, LEATHER WITH VULCANIZED RUBBER SOLES OR PLASTIC WITH RUBBER	30713	INDUSTRIAL (MOLDED) TIC PRODUCTS
		30714	UNSUPPORTED VINYL OR POLYETHYLENE FILM OR SHEETING



30715	UNSUPPORTED PLASTIC OR WALL COVERINGS	314	FOOTWEAR, LEATHER OR OTHER MATERIALS EXC. RUBBER OR
30716	EXPANDED OR FOAMED PLASTICS	21.41	PLASTIC SEE
30717	PLASTIC LAMINATED RODS, SHEETS OR TUBES	3141	FOOTWEAR, LEATHER OR OTHER MATERIALS EXC. RUBBER OR PLASTIC SEE 3021 OR HOUSE SLIPPERS SEE 3142
30718	PLASTIC PACKAGING OR SHIPPING CONTAINERS, BASKETS, BOTTLES, BOXES, CANS, CUPS, DRUMS, JARS, TUBS, TUBES OR TUMBLERSOR CAPS, CLOSURES, IN-SERTS, OR LINERS FOR see STCC 6001-AJ FOR FULL	31411	FOOTWEAR, LEATHER OR OTHER MATERIALS EXC. RUBBER SEE 30211, SEE 30212 OR HOUSE SLIPPERS SEE 31421 HOUSE SLIPPERS, LEATHER OR
	DESCRIPTION		OTHER MATERIALS
30719	MISCELLANEOUS FABRICATEDPLASTIC PRODUCTS,	31421	HOUSE SLIPPERS, LEATHER OR OTHER MATERIALS
	NECEXC. ARTIFICIAL LEATHER SEE 22951, PLASTIC MATERIALS	315	LEATHER GLOVES OR MITTENS
	SEE 28211, FOOTWEAR SEE 30212, TIC BELTING SEE 30411 OR see STCC 6001-AJ FOR FULL DESCRIPTION	3151	LEATHER DRESS OR WORK GLOVES OR MITTENS EXC. ATHLETIC OR SPORTING SEE 3949 OR CLOTH AND COMBINED SEE 2381
3072	MISCELLANEOUS PLASTIC PRODUCTS EXC. ARTIFICIAL LEATHER SEE 2295 OR TIC MATERIALS SEE 2821	31511	LEATHER DRESS OR WORK GLOVES OR MITTENS EXC. ATHLETIC OR SPORTING SEE 3949 OR CLOTH AND COMBINED SEE 23811-23812
30729	MISCELLANEOUS FABRICATED PLASTIC PRODUCTS, NEC EXC. ARTIFICIAL LEATHER SEE 22951, PLASTIC MATERIALS SEE 28211, PLASTICFOOTWEAR SEE 30212,TIC	316	LUGGAGE OR HANDBAGS, LEATHER OR OTHER MATERIALS, OR OTHER PERSONAL LEATHER GOODS EXC. PRECIOUS METAL SEE 391
	BELTING SEE 30411 OR see STCC 6001-AJ FOR FULL DESCRIPTION	3161	LUGGAGE OR HANDBAGS, LEATHER OR OTHER MATERIALS, OR OTHER PERSONAL LEATHER GOODS EXC.
31	DESCRIPTIONLEATHER OR LEATHER PRODUCTS		PRECIOUS METAL SEE 3911
311	LEATHER	31611	LUGGAGE OR HANDBAGS, LEATHER OR OTHER MATERIALS, OR OTHER
3111	LEATHER, FINISHED OR TANNED		PERSONAL LEATHER GOODS EXC. HAT BOXES, PAPER OR
31111	LEATHER, FINISHED OR TANNED		PAPERBOARD SEE 26511 OR
312	INDUSTRIAL LEATHER BELTING	0.1.0	PRECIOUS METAL SEE 39111
3121	INDUSTRIAL LEATHER BELTING	319	LEATHER GOODS, NEC
31211	INDUSTRIAL LEATHER BELTING	3199	LEATHER GOODS, NEC
313	BOOT OR SHOE CUT STOCK FINDINGS, ALL MATERIALS	31999 32	LEATHER GOODS, NEC CLAY, CONCRETE, GLASS OR
3131	BOOT OR SHOE CUT STOCK FINDINGS, ALL MATERIALS	321	STONE PRODUCTS FLAT GLASS
31311	BOOT OR SHOE CUT STOCK	3211	FLAT GLASS
51511	FINDINGS, ALL MATERIALS	32111	SHEET (WINDOW) GLASS
		32112	PLATE GLASS
		J	11111 011100



32113	LAMINATED OR SAFETY	3251	CLAY BRICK OR STRUCTURAL CLAY
32119	FLAT GLASS, NEC		TILE EXC. CERAMIC FLOOR OR WALL TILE SEE 3253, CLAY OR NONCLAY REFRACTORIES SEE 3255, GLASS SEE 3229 OR SAND LIME SEE 3299
322	GLASS OR GLASSWARE, PRESSED OR BLOWN		
3221	GLASS CONTAINERS	32511	
32211	GLASS CONTAINERS, OR GLASS CAPS OR COVERS GLASS BOTTLES SEE 32212		SHALE EXC. CLAY OR NONCLAY REFRACTORIES SEE 32551-32552, GLASS SEE 32295 OR SAND LIME SEE 32999
32212	GLASS BOTTLES	32512	
32219	GLASS CONTAINERS, NEC	32312	SHALE OR CERAMIC, OR FACING
3229	GLASS OR GLASSWARE, OR PRESSED, NEC EXC. ELECTRIC LIGHT BULBS SEE 3641, FLAT GLASS SEE 3211, GLASS CONTAINERS SEE 3221, GLASS WOOL INSULATION PRODUCTS		MOLDING OR TILE OR STRUCTURAL HOLLOW TILE, GLAZED OR NOT GLAZED EXC. CERAMIC FLOOR OR WALL TILE SEE 32531 (SEE STCC 6001-AJ FOR FULL DESCRIPTION)
(MINERAL WOOL) SEE 3296 OR OPTICAL LENSES SEE 3831. SEE STCC 6001-AJ FOR FULL DESCRIPTION	3253	CERAMIC FLOOR OR WALL TILE EXC. DRAIN TILE SEE3259 OR STRUCTURAL CLAY TILE SEE 3251	
32291	ART, KITCHEN, NOVELTY OR TABLE GLASSWARE	32531	PROMENADE OR QUARRY FLOOR OR WALL TILE EXC. DRAIN TILE SEE
32292	LIGHTING GLASSWARE EXC. COMPLETE ELECTRIC LIGHT BULBS		32592 OR STRUCTURAL CLAY TILE SEE 32512
	SEE 36411	3255	REFRACTORIES, CLAY OR NONCLAY
32293	GLASS FIBRE	32551	CLAY REFRACTORIES
32294	GLASS MIRRORS	32552	NONCLAY REFRACTORIESDEAD
32295	GLASS BLOCKS, BRICK, SKYLIGHTS OR RELATED PRODUCTS		BURNED MAGNESIA OR MAGNESITE SEE 32953
32296	ELECTRONIC GLASSWARE COMPLETE ELECTRONIC SEE 36711	3259	MISCELLANEOUS STRUCTURAL CLAY PRODUCTS
32299	GLASS OR GLASSWARE, OR PRESSED, NEC EXC. GLASS SEE	32591	CLAY CONDUIT, CULVERTS, PIPE OR FITTINGS
	32111-32119, GLASS CONTAINERS SEE 32211-32119, GLASS WOOL	32592	CLAY DRAIN TILE
	INSULATION PRODUCTS ERAL WOOL) SEE 32961 OR See STCC	32593	CLAY ARCHITECTURAL TERRA COTTA
204	6001-AJ FOR FULL DESCRIPTION	32594	CLAY ROOFING TILE
324	HYDRAULIC CEMENT	32595	CLAY TILE BEAMS, CHANNELS,
3241	HYDRAULIC CEMENT		DOUBLE TREES, GIRDERS OR JOISTS, REINFORCED
32411	HYDRAULIC CEMENT, NATURAL, PORTLAND OR MASONRY	32599	STRUCTURAL CLAYPRODUCTS, NEC
32412	READY-MIX CEMENT OR CONCRETE, DRY	326	POTTERY OR RELATED PRODUCTS
325	STRUCTURAL CLAY PRODUCTS		



3261	VITREOUS CHINA PLUMBING	32754	GYPSUM WALLBOARD
	FIXTURES OR VITREOUS CHINA OR EARTHENWARE BATHROOM ACCESSORIES OR FITTINGS	32759	GYPSUM PRODUCTS EXC. GYPSUM BUILDING SEE 32751-32753
32611	VITREOUS CHINA PLUMBING	328	CUT STONE OR STONE PROD UCTS
	FIXTURES OR VITREOUS CHINA OR EARTHENWARE BATHROOM	3281	CUT STONE OR STONE PROD UCTS
	ACCESSORIES OR FITTINGS	32811	CUT GRANITE OR GRANITE PRODUCTS
3262	VITREOUS CHINA KITCHEN TABLE ARTICLES OR FINE EARTHENWARE OR WHITEWARE)	32812	CUT LIMESTONE OR LIME STONE PRODUCTS
32621	VITREOUS CHINA KITCHEN TABLE	32813	CUT MARBLE OR MARBLE PRODUCTS
	ARTICLES OR FINE EARTHENWARE OR WHITEWARE)	32814	CUT SLATE, SOAPSTONE, TALC OR RELATED PRODUCTS
3264	PORCELAIN ELECTRICAL SUPPLIES, STEATITE OR OTHER	32819	CLAY STONE OR STONE UCTS, NEC
32641	CERAMIC ELECTRICAL SUPPLIES PORCELAIN ELECTRICAL SUPPLIES, STEATITE OR OTHER	329	ABRASIVES, ASBESTOS UCTS OR MISCELLANEOUS NONMETALLIC MINERAL PRODUCTS
	CERAMIC ELECTRICAL SUPPLIES	3291	ABRASIVE PRODUCTS
3269	MISCELLANEOUS POTTERY PRODUCTS	32911	NONMETALLIC ARTIFICIAL ABRASIVES, FLOUR TIC
32699	POTTERY PRODUCTS, NEC		ABRASIVES), POWDERS OR SIZED GRAINS
327	CONCRETE, GYPSUM, OR PLASTER PRODUCTS	32912	NONMETALLIC BONDED ABRASIVE PRODUCTS, NONMETALLIC COATED
3271	CONCRETE PRODUCTS EXC. READY- MIX CONCRETE SEE 3273		ABRASIVES, OR DIAMOND ABRASIVES
32711	CONCRETE BRICK OR BLOCKS	32914	METAL ABRASIVES OR METAL
32713	CONCRETE PILING, POLES POSTS		SCOURING PADS, SOAP IMPREGNATED
32714	CONCRETE CONDUIT, CULVERTS, DRAINS, PIPE OR TILE	32919	ABRASIVE PRODUCTS, NEC
32715	CONCRETE STRUCTURAL SHAPES, REINFORCED	3292	ASBESTOS PRODUCTS OR ASPHALT FLOOR TILE EXC. ASBESTOS PAPER SEE 2661, OR GASKETS OR
32719	CONCRETE PRODUCTS, NEC		PACKING 3293
3273	READY-MIX CONCRETE, WET	32921	ASBESTOS FRICTION MATERIAL
32731	READY-MIX CONCRETE, WET	32922	ASBESTOS CEMENT PRODUCTS
3274	LIME OR LIME PLASTER	32923	ASPHALT OR VINYL FLOOR TILE EXC. ASPHALTED FELT BASE OR
32741	LIME OR LIME PLASTER		OTHER HARD SURFACE FLOOR
3275	GYPSUM PRODUCTS		COVERINGS SEE 39921 OR CORK TILE SEE 24941
32751	GYPSUM LATH	32924	ASBESTOS INSULATION
32752	GYPSUM PLASTER	32929	ASBESTOS PRODUCTS, NEC EXC.
32753	GYPSUM BUILDING EXC. LATH SEE 32751, PLASTER SEE 32752 OR WALLBOARD SEE 32754		ASBESTOS PAPER SEE 26612, OR GASKETS OR PACKING SEE 32931- 32932



32931 GASKETS, ALL TYPES 32924, GYPSU MINERAL WOOL PAPER SEE 26 3295 NONMETALLIC EARTHS OR MINERALS, GROUND OR TREATED IN ANY OTHER NER EXC. COAL SEE 1111-1122 OR 2991, CRUSHED STONE SEE 1421, DIAMONAGEOUS OR TOO STORM	MINERAL UCTS, ACHE ART GOODS, DS, URNS OR VASES L PRODUCTS, LVANIZED COATING IED PROCESSING ROLLING MILL, OR
32932 PACKING, ALL TYPES 3295 NONMETALLIC EARTHS OR MINERALS, GROUND OR TREATED IN ANY OTHER NER EXC. COAL SEE 1111-1122 OR 2991, CRUSHED STONE SEE 1421, DIAMONA CROUSE OR TOO STORE A STORE AS A ST	MINERAL UCTS, ACHE ART GOODS, DS, URNS OR VASES L PRODUCTS, LVANIZED COATING IED PROCESSING ROLLING MILL, OR TON PLANT
3295 NONMETALLIC EARTHS OR MINERALS, GROUND OR TREATED IN ANY OTHER NER EXC. COAL SEE 1111-1122 OR 2991, CRUSHED STONE SEE 1421, 33 PRIMARY META	MINERAL UCTS, ACHE ART GOODS, DS, URNS OR VASES L PRODUCTS, LVANIZED COATING IED PROCESSING ROLLING MILL, OR ION PLANT
MINERALS, GROUND OR TREATED IN ANY OTHER NER EXC. COAL SEE 1111-1122 OR 2991, CRUSHED STONE SEE 1421,	ACHE ART GOODS, DS, URNS OR VASES L PRODUCTS, LVANIZED COATING LED PROCESSING ROLLING MILL, OR TON PLANT
DIATOMAGEOUG OD 700 CTCC	LVANIZED COATING LED PROCESSING ROLLING MILL, OR TON PLANT
6001-AJ FOR FULL description OR OTHER ALL	ION PLANT
JOOGE LOOSE	ION PLANT
32952 LIGHT WEIGHT AGGREGATES, OTHER REDUCT CLAYS OR SLAGS, GROUND PRODUCTS, GA	OR OTHER ALLIED EE 34994
14010 OD DIAMONACHOUG OD GOO	ALLIZING FURNACE PRODUCTS EXC. E BREEZE OR
32953 MAGNESITE OR MAGNESIA, 33111 PIG IRON	
CALCINED, DEAD BURNED OR 33112 FURNACE SLAG	EXC. GROUND OR EATED SEE 32952
,	PLANT PRODUCTS
OR CIRERWISE IREALED	E, OPEN HEARTH, OR COKE OVEN
32955 FELDSPAR, GROUND OR OTH PRODUCTS, NE ERWISE TREATED PITCHES OR A	C XC. ASPHALT, RS SEE 29116,
32956 GROUND UNCALCINED GYPSITE OR 28, METALLIC ANHYDRITE	S, OR CHEMICALS ORES SEE10
32957 MICA, GROUND OR TREATED 3312 PRIMARY IRON PRODUCTS, IN	
LEAD), BLENDED, GROUND,	RODUCTS EXC. LLIED PROCESSING OVEN PRODUCTS
32959 NONMETALLIC MINERALS OR EARTHS, GROUND OR IN ANY OTHER MANNER EXC. COAL SEE 33121 STEEL INGOT SHAPES	OR SEMI-FINISHED
11111-11222, CRUSHED STONE 33122 IRON OR STEE SEE 14211-14219 OR SAND SEE	L PLATES
	L SHEET OR STRIP
3296 MINERAL WOOL EXC. ASBESTOS 33124 IRON OR STEE INSULATION SEE 3292 OR SHAPES OR RO	
32961 MINERAL WOOL EXC. ASBESTOS STEEL MILL P	HAPES OR PILING, RODUCTS
INSULATION SEE 32924 OR TEXTILE GLASS FIBRES SEE 33126 IRON OR STEE 32293 FITTINGS	L PIPE, OR
3299 MISCELLANEOUS MINERAL 33127 TIN MILL PROPRODUCTS	DUCTS



33128	RAILWAY TRACK MATERIAL VIZ. RAILS, JOINT BARS, TIE PLATES OR RELATED PRODUCTS	33312	COPPER MATTE, SPEISS, FLUE DUST OR RESIDUES, ETC.
22122		3332	PRIMARY LEAD SMELTER PRODUCTS
33129	PRIMARY IRON OR STEEL PRODUCTS, N.E.C.	33321	LEAD PIG, SLAB, INGOTS BULLION EXC. SOLDER, BITT OR
3313	ELECTROMETALLURGICAL PRODUCTS EXC. COPPER	33322	TYPE METAL SEE 33567 LEAD MATTE, SPEISS, FLUE
33131	FERROMANGANESE	33322	DUST, DROSS, SLAG, SKIMMINGS, ETC.
33132	FERROCHROME	3333	
33133	FERROSILICON		
33134	ADDITIVE ALLOYS EXC. COPPER	33331	ZINC SMELTER PRODUCTS, VIZ. SPELTER, PIG SLAB INGOTS
33135	ELECTROMETALLURGICAL PRODUCTS, NEC EXC. ALUMINUM, MAGNESIUM OR COPPER	33332	ZINC DROSS, RESIDUES, ASHES, ETC.
33139	FERROALLOYS, NEC	3334	PRIMARY ALUMINUM SMELTER PRODUCTS
3315	STEEL WIRE, NAILS OR SPIKES, INCLUDING GALVANIZED EXC. COATING OR OTHER ALLIED	33341	PRIMARY ALUMINUM BLOOMS, PIG, SLAB OR INGOTS
	PROCESSING SEE 34994	33342	ALUMINUM RESIDUES, ETC.
33151	NONINSULATED FERROUS ROPE, CABLE OR STRAND	3339	MISCELLANEOUS PRIMARY NONFERROUS METAL PRODUCTS, VIZ. ANODES, DES, BILLETS,
33152	STEEL NAILS, STAPLES, TACKS, BRADS OR SPIKES EXC. RAILWAY		BLOOMS, IG, SLAB OR INGOTS
	SPIKES SEE 33128	33391	MAGNESIUM PIG, SLAB OR INGOTS
33155	STEEL WIRE EXC. NEOUS FABRICATED WIRE PRODUCTS SEE	33392	MANGANESE PIG, SLAB OR INGOTS
	34812-34819	33393	MOLYBDENUM PIG, SLAB OR INGOTS
332	IRON OR STEEL CASTINGS, INCLUDING GALVANIZED COATING	33394	NICKEL PIG, SLAB OR INGOTS
	OR OTHER ALLIED	33395	TIN OR TIN BASE ALLOY PIG, SLAB OR INGOTS EXC. SOLDER,
3321	PROCESSING SEE 34994 IRON OR STEEL CASTINGS,		BABBITT OR TYPE METAL SEE 33567
	INCLUDING GALVANIZED COATING OR OTHER ALLIED PROCESSING	33396	TITANIUM PIG, SLAB OR INGOTS
	SEE 34994	33398	MISCELLANEOUS NONFERROUS
33211	IRON OR STEEL CAST PIPE OR FITTINGS		METAL RESIDUES, SOLDER, BABBITT OR TYPE METAL RESIDUES
33219	IRON OR STEEL CASTINGS, NEC	33399	PRIMARY NONFERROUS METAL
333	NONFERROUS METAL PRIMARY SMELTER PRODUCT VIZ. SLAB,		INGOTS, PIG OR SLAB, NEC
3331	INGOT, PIG, ETC., OR RESIDUES PRIMARY COPPER SMELTER	335	NONFERROUS METAL BASIC SHAPES EXC. COATING OR OTHER ALLIED PROCESSING SEE 34994
3331	PRODUCTS		BRASS, BRONZE OR COPPER BASIC
33311	PRIMARY COPPER OR COPPER BASE ALLOY PIG, SLAB OR INGOTS, ETC.	3351	OR OTHER COPPER BASE ALLOY SHAPES EXC. COATING OR OTHER ALLIED PROCESSING SEE 34994



33511	COPPER, BRASS OR BRONZE OR OTHER COPPER BASE ALLOY RODS OR BARS	33569	NONFERROUS METAL BASIC SHAPES, NEC EXC. INCLUDED IN PRIMARY IN DUSTRIES SEE 33398
33512	,,	3357	NONFERROUS METAL OR
	OTHER COPPER BASE ALLOY PLATE, SHEET OR STRIP		LATED WIRE EXC. COATING
33513	COPPER, BRASS, BRONZE OR		OR OTHER ALLIED PROCESS
	OTHER COPPER BASE ALLOY PIPE OR TUBE		ING SEE 34994
33519	COPPER, BRASS, BRONZE OR OTHER COPPER BASE ALLOY	33571	ALUMINUM OR ALUMINUM ALLOY WIRE, CABLE OR STRAND, BARE
	SHAPES, NEC	33572	COPPER OR COPPER BASE ALLOY WIRE, STRAND OR CABLE, BARE
3352	ALUMINUM OR ALUMINUM ALLOY BASIC SHAPES EXC. COATING OR OTHER ALLIED PROCESSING SEE 34994 OR ALUMINUM FOIL OR FOIL STOCK SEE 34992	33573	NONFERROUS METAL OR NONFERROUS METAL BASE ALLOY WIRE, BARE EXC. ALUMINUM SEE 33571 OR COPPER SEE 33572
33521	ALUMINUM OR ALUMINUM ALLOY PLATE OR SHEET	33574	WIRE OR CABLE, ENAMELED OR COVERED, ALL TYPES
33523	ALUMINUM OR ALUMINUM ALLOY RODS OR BARS	336	NONFERROUS METAL OR NONFERROUS METAL BASE ALLOY CASTINGS EXC. COATING OR
33524	ALUMINUM OR ALUMINUM ALLOY PIPE OR TUBE		OTHER ALLIED PROCESSING SEE 34994
33529	ALUMINUM OR ALUMINUM ALLOY BASIC SHAPES, NEC EXC. ALUMINUM FOIL OR FOIL STOCK	3361	ALUMINUM OR ALUMINUM ALLOY CASTINGS EXC. ING OR OTHER ALLIED PRO-
3356	SEE 34992 MISCELLANEOUS NONFERROUS METAL BASIC SHAPES, VIZ.	33612	CESSING SEE 34994 ALUMINUM OR ALUMINUM ALLOY CASTINGS EXC. ING UTENSILS SEE 36311
	BARS, PIPE, PLATES, SHEET, STRIP OR TUBING EXC. COATING OR OTHER ALLIED PROCESSING SEE 34994	3362	BRASS, BRONZE, COPPER OR OTHER COPPER BASE ALLOY CASTINGS EXC. COATING OR OTHER ALLIED PROCESSING SEE
33561	MAGNESIUM OR MAGNESIUM BASE ALLOY BASIC SHAPES		34994
33562	LEAD OR LEAD BASE ALLOY BASIC SHAPES EXC. SOLDER, BABBITT	33621	BRASS, BRONZE, COPPER OR OTHER COPPER BASE ALLOY CASTINGS
	OR TYPE METAL SEE 33567	3369	MISCELLANEOUS NONFERROUS
33563	NICKEL OR NICKEL BASE ALLOY BASIC SHAPES		METAL CASTINGS EXC. ING OR OTHER ALLIED PROCESSING SEE 34994
33564	ZINC OR ZINC BASE ALLOY BASIC SHAPES	33691	MAGNESIUM OR MAGNESIUM BASE ALLOY CASTINGS
33565	TITANIUM BASIC SHAPES	33692	ZINC OR ZINC BASE ALLOY
33566	WELDING RODS, BARS OR WIRE		CASTINGS
33567	SOLDER, BABBITT OR TYPE METAL SHAPES	33693	LEAD, LEAD BASE ALLOY, BABBITT OR WHITE METAL CASTINGS



33699	NONFERROUS METAL CASTINGS, N.E.C.	34232	EDGE TOOLS
339	MISCELLANEOUS PRIMARY METAL	34233	FILES, RASPS OR FILE ACCESSORIES
	PRODUCTS EXC. ING OR OTHER ALLIED PRO-CESSING SEE 34994	34234	SHOVELS, SPADES, OR SCRAPERS
3391	IRON OR STEEL FORGINGSEXC. COATING OR OTHERALLIED PROCESSING SEE 34994	34235	HEAVY FORGED TOOLS VIZ. SLEDGES, PICKS, PICK MATTOCKS, MAULS, OR BARS
33911	IRON OR STEEL FORGINGS	34236	AGRICULTURAL HAND TOOLS OR PARTS VIZ. FORKS, HOES,
3392	NONFERROUS METAL EXC. COATING OR OTHER ALLIED PROCESSING SEE 34994		HUSKERS, RAKES, ROLLERS, WEEDERS, ETC. EXC. EDGED TOOLS SEE 34232, WHEELED TRANSPORTATION EQUIPMENT SEE
33921	NONFERROUS METAL		3799
3399	PRIMARY METAL PRODUCTS, NEC EXC. COATING OR ALLIED PROCESSING SEE 34994	34239	HAND TOOLS, NEC EXC. SAWS OR SAW BLADES SEE 34251 OR MACHINE TOOLS SEE 35412 OR 35421
33991	METAL POWDER, FLAKES ORPASTE	2425	
33992	NONFERROUS METAL NAILS, BRADS, SPIKES OR STAPLES	3425	
33999	PRIMARY METAL PRODUCTS, NEC	34251	HAND SAWS OR BLADES OR SAW ACCESSORIES
34	FABRICATED METAL EXC. ORDNANCE SEE 19, MACHINERY SEE	3428	BUILDERS OR CABINET WARE OR FIREPLACE EQUIPMENT
35 OR 36,OR TRANSPORTATION	35 OR 36,OR TRANSPORTATION EOUIP-MENT SEE 37	34281	DOOR OR WINDOW HARDWARE
341	METAL CANS	34282	FIREPLACE EQUIPMENT, DAMPERS, IRONS OR FIRE SCREENS,
3411	METAL CANS		HARDWARE
34111	METAL CANS, INCLUDINGMIXED WITH CAN BOTTOMS TOPS	34283	HINGES, HASPS OR BUTTS EXCEPT CABINET SEE 34264
342	CUTLERY, HAND TOOLS ORGENERAL HARDWARE	34284	CABINET HARDWARE, HINGES OR LOCKS
3421	CUTLERY, OTHER THANTRICAL	34285	·
34211	KITCHEN OR TABLE CUTLERY OR RELATED CUTTING ANCES, OTHER		FASTENERS OR SHELF HARDWARE OR HANGERS EXC. OR WINDOW SEE 34281
	THAN ELEC-TRICAL	34289	BUILDERS HARDWARE, NEC
34213	SCISSORS OR SHEARS, THAN ELECTRICAL	3429	MISCELLANEOUS HARDWARE EXC. BUILDERS SEE 3428
34215	RAZOR BLADES OR RAZORS, OTHER THAN ELECTRICAL	34291	TRANSPORTATION EQUIPMENT HARDWARE
34219	CUTLERY, NEC, OTHER THAN ELECTRICAL	34292	FURNITURE HARDWARE OR HARDWARE FOR OFFICE OR
3423	EDGE OR HAND TOOLS EXC. HAND SAWS OR SAW BLADES SEE 3425		HOUSEHOLD FURNITURE
	OR MACHINE SEE 3541 OR 3542	34293	VACUUM OR INSULATED BOTTLES, JUGS OR CHESTS
34231	MECHANICS HAND SERVICE TOOLS OR LIGHT FORGED HAMMERS		



34294	HOSE FITTINGS, NOZZLES, COUPLINGS OR REELS	34412	FABRICATED STRUCTURAL METAL PRODUCTS EXC. IRON OR STEEL SEE 34411
34298	HARDWARE, NEC	2440	
34299	HARDWARE, NEC	3442	METAL OR METAL COVERED DOORS, SASH, FRAMES, MOLDING OR TRIM
343	PLUMBING FIXTURES OR HEATING APPARATUS EXC. ELECTRIC SEE 36	34421	METAL DOORS OR DOOR FRAMES EXC. SCREEN AND STORM DOORS SEE 34425
3431	METAL SANITARY WARE, INCLUDING ENAMELED EXC. VITREOUS SANITARY WARE SEE 3261	34422	METAL WINDOW FRAMES OR SASH EXC. STORM SASH OR SCREEN AND STORM SASH 34425
34311	CAST IRON SANITARY WARE, INCLUDING ENAMELED	34423	METAL MOLDING OR TRIM OR STORE FRONTS EXC. MOTOR VEHICLE BODY TRIM SEE 34613
34312	METAL SANITARY WARE, OTHER THAN CAST IRON, INCLUDING ENAMELED	34425	METAL DOOR OR WINDOW SCREENS, SCREEN OR STORM DOORS, STORM WINDOWS, COMBINATION SCREEN
3432	PLUMBING FIXTURE OR TRIM (BRASS GOODS)		AND STORM DOORS OR WINDOWS, OR METAL WEATHER STRIP
34321	PLUMBING FIXTURE OR TRIM VIZ. BATH, SHOW ER, SINK OR	3443	FABRICATED PLATE (BOILER SHOP PRODUCTS)
	LAVATORYFITTINGS, LAVATORY LEGS, STRAINERS, ETC. (BRASS GOODS)	34431	HEAT EXCHANGERS OR STEAM CONDENSERS
3433	HEATING EQUIPMENT, OTHER THAN ELECTRICAL	34432	FABRICATED STEEL PLATE FOR PIPE, PENSTOCKS, TUNNEL LININGS, ETC.
34331	OIL BURNERS, RESIDENTIAL OR INDUSTRIAL	34433	STEEL POWER BOILERS, PARTS OR ATTACHMENTS
34332	WARM AIR FURNACES EXC. FLOOR OR WALL SEE 34339	34434	GAS CYLINDERS (PRESSURE TANKS)
34333	CAST IRON HEATING BOILERS, RADIATORS OR TORS	34435	METAL TANKS EXC. PRESSURE SEE 34434
34334	DOMESTIC HEATING STOVES, OTHER THAN ELECTRICAL	34439	FABRICATED PLATE PRODUCTS, NEC
34335	STEEL HEATING BOILERS	3444	SHEET METAL PRODUCTS
34336	PARTS FOR NONELECTRIC HEATING EQUIPMENT		CONTAINERS, SUCH AS BOXES, KEGS, PAILS, ETS, CRATES, ETC. SEE 34615
34339	HEATING EQUIPMENT, NEC, OTHER THAN ELECTRICAL	34441	SHEET METAL ROOFING, CEILING OR SIDING
344	FABRICATED STRUCTURAL METAL PRODUCTS	34442	SHEET METAL CULVERTS, FLUMES, IRRIGATION PIPE OR SIMILAR
3441	FABRICATED STRUCTURAL METAL PRODUCTS		ARTICLES
34411	FABRICATED STRUCTURAL IRON OR	34443	SHEET METAL CORNICES, SKYLIGHTS OR ROOF VENTILATORS
	STEEL PRODUCTS	34444	SHEET METAL STOVE, FURNACE OR CHIMNEY PIPE, ELBOWS, DUCTS OR



34445	SHEET METAL ROOF EQUIPMENT	34614	METAL CLOSURES VIZ. CAPS, COVERS, BOTTOMS TOPS
34446	SHEET METAL OR METAL COVERED BINS, VATS OR TUBS	34615	METAL BOXES, BASKETS,
34447	SHEET METAL AWNINGS OR CANOPIES		BUCKETS, PAILS OR CRATES EXC. SHIPPING SEE 34912-34919 OR 34997
34449	SHEET METAL PRODUCTS,	34616	DISPENSERS, HOLDERS OR
3446	ARCHITECTURAL OR TAL METAL WORK		CONTAINERS, NAPKIN, TISSUE OR TOWEL, ETC.
34461	ORNAMENTAL METAL WORK, LAMP	34619	METAL STAMPINGS, NEC
	POSTS, LATTICEWORK, GRILLWORK, ETC.	348	MISCELLANEOUS FABRICATED WIRE PRODUCTS EXC. STEEL WIRE SEE 3315
34462	SCAFFOLDING, LADDERS OR RELATED ARTICLES	2.4.0.1	
34464	STAIRS, STAIRCASES,	3481	MISCELLANEOUS FABRICATED WIRE PRODUCTS
	BALCONIES, FIRE ESCAPES,	34812	WIRE SPRINGS
34469	RAILINGS, PORTABLE GANGWAYS, PLATFORMS, STAIRWAYS, ETC. ARCHITECTURAL METAL NEC	34813	WIRE FENCING OR FENCE POSTS OR GATES OR FITTINGS
		34814	WIRE CLOTH OR OTHER WIRE
3449	MISCELLANEOUS METAL WORK		PRODUCTS
34492	PREFABRICATED OR METAL BUILDINGS OR PARTS	34815	WIRE CHAIN
34499	METAL CONSTRUCTION MATERIALS,		BARBED OR TWISTED WIRE
	N. E. C.	34817	WELDED WIRE FABRIC OR MESH
345	BOLTS, NUTS, SCREWS, RIVETS, WASHERS OR OTHER INDUSTRIAL	34819	FABRICATED WIRE NEC
	FASTENERS	349	MISCELLANEOUS FABRICATED METAL PRODUCTS
3452	BOLTS, NUTS, SCREWS, RIVETS, WASHERS OR OTHER INDUSTRIAL FASTENERS	3491	METAL SHIPPING VIZ. BARRELS, CANS, DRUMS, KEGS, PAILS, ETC.
34521	BOLTS, NUTS, SCREWS, RIVETS OR WASHERS EXC. TOGGLE OR EXPANSION SEE 34529	34912	STEEL SHIPPING VIZ. BARRELS, CANS, DRUMS, KEGS, PAILS, ETC.
34529	INDUSTRIAL FASTENERS, VIZ. DOWELS, COTTER EXPANSION OR	34913	METAL SHIPPING REELS
346	TOGGLE BOLTS, ETC. METAL STAMPINGS	34919	METAL SHIPPING CONTAINERS, NEC. VIZ. BARRELS, CANS,
3461	METAL STAMPINGS		DRUMS, KEGS, ETC.
34611	VITREOUS ENAMELED METAL	3492	METALS SAFES OR VAULTS
	PRODUCTS VIZ. COOKING KITCHEN UTENSILS, REFRIGERATOR PARTS,	34921	METAL SAFES OR VAULTS
	WASHING MACHINE PARTS, ETC.	3493	STEEL SPRINGS EXC. WIRE SPRINGS SEE 3481
34612	STAMPED OR SPUN COOKING OR KITCHEN HOLD UTENSILS	34931	STEEL SPRINGS EXC. WIRE SPRINGS SEE 34812
34613	AUTOMOBILE STAMPINGS		



3494	VALVES OR PIPE FITTINGS OR FABRICATED PIPE OR PIPE FITTINGS EXC. PLUMBERS BRASS GOODS OR FITTINGS SEE 3432	35199	INTERNAL COMBUSTION ENGINES, NEC EXC. MISSILE OR SPACE VEHICLE SEE 37221-37222, MOTOR VEHICLE SEE 37144
34941	METAL VALVES FOR PIPING, PLUMBING OR HEATING SYSTEMS	352	FARM MACHINERY OR EQUIPMENT
34942		3522	FARM MACHINERY OR EQUIPMENT
34942	METAL FITTINGS FOR SYSTEMS OR METAL UNIONS	35222	WHEEL TRACTORS, PARTS OR ATTACHMENTS EXC. GARDEN OR
34943	METAL PIPE COILS		LAWN EQUIPMENT SEE 35241 OR CONTRACTORS OFF-HIGHWAY
34944	FABRICATED PIPE OR PIPE FITTINGS		TRACTORS SEE 35311
3499	FABRICATED METAL PRODUCTS, NEC	35223	PLANTING, SEEDING OR FERTILIZING MACHINERY OR PARTS
34991	METAL COLLAPSIBLE TUBES, INCLUDING TOOTHPASTE, COSMETICS, ETC.	35224	PLOWS, LISTERS, HARROWS, ROLLERS, PULVERIZERS, STALK CUTTERS OR PARTS
34992	METAL FOIL OR LEAF, OR PRODUCTS THEREFROM EXC. FOIL SANITARY FOOD CONTAINERS SEE	35225	HARVESTING OR HAY ERY OR PARTS
	34996	35227	MACHINES FOR PREPARING CROPS FOR MARKET OR FOR USE
34993	METAL FURNITURE PARTS	35228	
34994	COATING, ANODIZING, COLORING, ELECTROPLATING, ENGRAVING,	33226	BARN, BARNYARD OR POULTRY EQUIPMENT
	PLATING OR POLISHING, ETC., OF METALS OR METAL PRODUCTS EXC. GALVANIZING SEE 33	35229	FARM MACHINERY OR EQUIPMENT, NEC
34996	FOIL SANITARY FOOD CONTAINERS	3524	GARDEN TRACTORS, LAWN OR GARDEN EQUIPMENT OR SNOW
34997	METAL SHIPPING CONTAINERS,		BLOWERS
34991	BOXES OR RACKS EXC. BARRELS, CANS, DRUMS, KEGS, PAILS OR REELS SEE 34912-34919	35241	GARDEN TRACTORS, LAWN OR GARDEN EQUIPMENT OR SNOW BLOWERS
34998	FABRICATED METAL PRODUCTS, NEC	353	CONSTRUCTION, MINING OR MATERIALS HANDLING MACHINERY
34999	FABRICATED METAL PRODUCTS,	2521	OR EQUIPMENT
2.5	NEC	3531	CONSTRUCTION MACHINERY EQUIPMENT
35	MACHINERY EXC. SEE 36	35311	CONTRACTORS OFF-HIGHWAY WHEEL
351	ENGINES OR TURBINES		TRACTORS OR TRACTORS
3511	STEAM ENGINES, TURBINES, TURBINE GENERATOR SETS, OR PARTS		MACHINERY, EQUIPMENT OR PARTS, VIZ. LOCOMOTIVE
35112	STEAM ENGINES, TURBINES, TURBINE GENERATOR SETS, OR		CRANES, RAIL LAYERS, BALLAST SPREADERS, ETC.
0.51.0	PARTS	35313	TRACKLAYING ATTACHMENTS OR PARTS OR CONTRACTORS OFF-
3519	MISCELLANEOUS INTERNAL COMBUSTION ENGINES	HIGHWAY WHEEL OR TRAC	HIGHWAY WHEEL OR TRACKED TRACTOR ATTACHMENTS OR PARTS
35195	OUTBOARD MOTORS OR PARTS		



35314	POWER CRANES, DRAGLINES, SHOVELS, TRACTORSHOVEL LOADERS OR PARTS	35371	INDUSTRIAL TRUCKS, TRACTORS, TRAILERS STACKERS, OR PARTS
35316	MIXERS, PAVER OR RELATED EQUIPMENT	35373	INDUSTRIAL PALLETS, FORMS OR SKIDS, METAL EXC. WOOD AND IRON COMBINED SEE 24992
35318	SCRAPERS, GRADERS, ROLLERS OR OFF-HIGHWAY TRUCKS, TRAILERS OR WAGONS	354	METALWORKING MACHINERY EQUIPMENT
35319	CONSTRUCTION MACHINERY EQUIPMENT, NEC	3541	MACHINE TOOLS, METAL CUTTING TYPES
3532	MINING MACHINERY, EQUIPMENT	35412	MACHINE TOOLS, METAL CUTTING TYPES, OR PARTS
3332	OR PARTS EXC. OIL FIELD MACHINERY OR MENT SEE 3533	3542	MACHINE TOOLS, METAL FORMING TYPES
35321	UNDERGROUND MINING MACHINERY, EQUIPMENT OR PARTS	35421	MACHINE TOOLS, METAL FORMING TYPES, OR PARTS
35322	CRUSHING, PULVERIZING OR SCREENING PLANTS OR	3544	SPECIAL DIES, TOOLS, DIE SETS, JIGS OR FIXTURES
35329	MINING MACHINERY, EQUIPMENT OR PARTS, NEC EXC. OIL FIELD MACHINERY, EQUIPMENT OR PARTS SEE 35331-35339	35441	SPECIAL DIES, TOOLS, DIE SETS, JIGS OR DIE OR FIXTURES, OR INDUSTRIAL MOLDS OR PATTERNS
3533	OIL FIELD MACHINERY OR EQUIPMENT	3545	MACHINE TOOL ACCESSORIES OR MEASURING DEVICES
35331	GAS OR OIL FIELD OR PRODUCTION MACHINERY, EQUIPMENT OR PARTS	35451	MACHINE TOOL ACCESSORIES OR MEASURING DEVICES
35339	GAS OR OIL FIELD MACHINERY OR TOOLS, NEC	3548	METALWORKING MACHINERY EXC. MACHINE TOOLS SEE 3541 OR 3542
3534	ELEVATORS OR MOVING STAIRWAYS OR PARTS	35481	ROLLING MILL MACHINERY EQUIPMENT
35341	ELEVATORS, MOVING STAIRWAYS, EQUIPMENT OR PARTS	35484	AUTOMOTIVE MAINTENANCE EQUIPMENT OR AUTOMOBILE LIFTS
3535	CONVEYORS, CONVEYING EQUIPMENT OR PARTS	35489	OR RUNWAYS METALWORKING MACHINERY, NEC
35351	CONVEYORS, CONVEYING EQUIPMENT OR PARTS EXC. FARM		EXC. MACHINE TOOLS SEE 35412 OR 35421
	ELEVATORS SEE 35229 OR HOISTS SEE 35361	355	SPECIAL INDUSTRY MACHINERY EXC. METAL WORKING MACHINERY SEE 3548
3536	HOISTS, INDUSTRIAL OR MONORAIL SYSTEMS	3551	FOOD PRODUCTS MACHINERY
35361	HOISTS	35511	DAIRY OR MILK PRODUCT PLANT
35362	OVERHEAD TRAVELING OR MONORAIL SYSTEMS	35512	MACHINERY OR MENT BAKERY MACHINERY OR EQUIPMENT
3537	INDUSTRIAL TRUCKS, TRACTORS,	35513	MEAT OR POULTRY PACKING PLANT
J	TRAILERS OR STACKERS	200T2	MACHINERY



35514	FRUIT OR VEGETABLE CANNING OR PACKING	3561	INDUSTRIAL PUMPS OR ING EQUIPMENT OR AIR OR GAS COMPRESSORS
35515	BOTTLING MACHINERY EXC. DAIRY SEE 35511	35611	INDUSTRIAL PUMPS, EQUIPMENT
35516	FLOUR MILL OR GRAIN MILL MACHINERY	35614	OR PARTS AIR OR GAS COMPRESSORS PARTS
35519	FOOD PRODUCTS MACHINERY, NEC		EXC. REFRIGERATION COMPRESSORS OR PARTS SEE
3552	TEXTILE MACHINERY, ATTACHMENTS OR PARTS	35619	35854 INDUSTRIAL PUMPS, EQUIPMENT
35522	TEXTILE MACHINERY, ATTACHMENTS OR PARTS		OR AIR OR GAS COMPRESSORS OR PARTS,
3553	WOODWORKING MACHINERY	3562	BALL OR ROLLER BEARINGS
35531	WOODWORKING MACHINERY	35621	BALL OR ROLLER BEARINGS, COMPLETE OR MOUNTED, OR PARTS
3554	PAPER INDUSTRIES MACHINERY	3564	EXHAUST BLOWERS OR LATING
35541	PAPER INDUSTRIES MACHINERY,		FANS OR FILTERS
2555	PARTS OR	35641	INDUSTRIAL FANS OR BLOWERS
3555	PRINTING TRADES OR EQUIPMENT	35642	DUST COLLECTION OR AIR
35552	PRINTING TRADES OR EQUIPMENT EXC. PRINTERS MATRICES OR		PURIFICATION EQUIPMENT AIR WASHERS OR FILTERS
	PLATES SEE 27911	3566	MECHANICAL POWER TRANSMISSION
3559	MISCELLANEOUS SPECIAL INDUSTRY MACHINERY		EQUIPMENT EXC. BALL OR ROLLER BEARINGS SEE 3562
35591	CHEMICAL MACHINERY OR	35661	PLAIN BEARINGS
	EQUIPMENT VIZ. CHEMICAL MANUFACTURING INDUSTRIES ONLY	35669	MECHANICAL EQUIPMENT, VIZ. FOR POWER TRANSMISSION ONLY
35592	FOUNDRY MACHINERY OR EQUIPMENT EXC. METAL FURNACES SEE 35671 OR DUSTRIAL MOLDS	3567	INDUSTRIAL PROCESS FURNACES OR OVENS
	OR PATTERNS SEE 35441	35671	INDUSTRIAL PROCESS FURNACES
35594	PLASTIC OR RUBBER MACHINERY		OR OVENS
	OR EQUIPMENT EXC. INDUSTRIAL MOLDS OR PATTERNS SEE 35441	3569	MISCELLANEOUS GENERAL INDUSTRIAL MACHINERY OR
35595	PETROLEUM REFINERY MACHINERY OR EOUIPMENT		EQUIPMENT
25506	~	35691	MISCELLANEOUS GENERAL MACHINERY OR EQUIPMENT, NEC,
35596	COTTON GINNING MACHINERY OR EQUIPMENT		OR PACKAGING OR WRAPPING MACHINES EXC. FOOD SEE 35511-
35597	CLAY WORKING MACHINERY VIZ. BRICK, TILE OR CERAMICS		35119, FILTERS, STRAINERS, HYDRAULIC JACKS,
35599	SPECIAL INDUSTRY MACHINERY, NEC		CENTRIFUGALS (SEE STCC 6001-AJ FOR FULL DESCRIPTION)
356	GENERAL INDUSTRIAL MACHINERY OR EQUIPMENT	357	OFFICE, COMPUTING OR ACCOUNTING MACHINES
	~	3572	TYPEWRITERS OR PARTS
		35721	TYPEWRITERS OR PARTS



3573	ELECTRONIC DATA PROCESSING MACHINES OR ASSOCIATED	35857	AIR CONDITIONING, OR DEHUMIDIFYING EQUIPMENT
	EQUIPMENT EXC. WRITERS OR PARTS SEE	35859	REFRIGERATORS OR REFRIGERATION MACHINERY, NEC
35731	ELECTRONIC DATA PROCESSING MACHINES OR ASSOCIATED EQUIPMENT EXC. TYPEWRITERS OR PARTS SEE 3572	3589	MISCELLANEOUS SERVICE INDUSTRY MACHINES OR INDUSTRIAL VACUUM CLEANERS
3574	ACCOUNTING OR MACHINES OR CASH REGISTERS	35891	COMMERCIAL COOKING OR FOOD WARMING EQUIPMENT
35741	ACCOUNTING OR MACHINES OR CASH REGIS TERS	35892	COMMERCIAL OR INDUSTRIAL VACUUM CLEANERS, PARTS ATTACHMENTS
3576	SCALES OR BALANCES EXC. LABORATORY SEE 3811	35899	SERVICE INDUSTRY MACHINES, NEC, WATER SOFTENERS,
35761	SCALES OR BALANCES EXC. LABORATORY SEE 38113		PURIFIERS, FLOOR WAXING, POLISHING OR SCRUBBING
3579	MISCELLANEOUS OFFICE MACHINES		MACHINES, CARPET SWEEPERS, MACHINES, ETC.
35791	ADDRESSING, DICTATING OR DUPLICATING MACHINES	359	MISCELLANEOUS MACHINERY OR PARTS EXC. ELECTRICAL SEE 36
35799	OFFICE MACHINES, NEC	3592	CARBURETORS, PISTONS, RINGS
358	SERVICE INDUSTRY		OR VALVES
3581	AUTOMATIC MERCHANDISING MACHINES (COIN OPERATED ONLY)	35921	CARBURETORS, PISTONS OR PISTON RINGS
35811	AUTOMATIC MERCHANDISING MACHINES (COIN OPERATED ONLY)	35922	INTAKE OR EXHAUST INTERNAL COMBUSTION ENGINE
3582	COMMERCIAL LAUNDRY, DRY CLEANING OR PRESSING MACHINES	3599	MISCELLANEOUS MACHINERY OR PARTS EXC. ELECTRICAL SEE 36 OR CARBURETORS, PISTONS,
35821	COMMERCIAL LAUNDRY MENT OR PRESSES		RINGS OR VALVES SEE 3592
35822	COMMERCIAL DRY CLEANING EQUIPMENT OR CLOTHES PRESSES	35993	FLEXIBLE METAL HOSE OR TUBING EXC. FLEXIBLE CONDUIT SEE 36442
3585	REFRIGERATORS OR REFRIGERATION MACHINERY OR COMPLETE AIR UNITS EXC.	MACHINES OR EQUIPME	AMUSEMENT OR CARNIVAL MACHINES OR EQUIPMENT EXC. COIN OPERATED SEE 39992
	HOUSEHOLD REFRIGERATORS SEE 3632	35999	MACHINERY OR PARTS, NEC EXC. ELECTRICAL SEE 36
35851	HEAT TRANSFER EQUIPMENT		CARBURETORS, PISTONS, RINGS
35853	COMMERCIAL REFRIGERATION EQUIPMENT	36	OR VALVES SEE 13592 ELECTRICAL MACHINERY,
35854	COMPRESSORS OR UNITS, ALL REFRIGERANTS	361	EQUIPMENT OR SUPPLIES ELECTRICAL TRANSMISSION OR
35855	CONDENSING UNITS, ALL		DISTRIBUTION
	REFRIGERANTS	3611	ELECTRICAL MEASURING INSTRUMENTS OR TEST EQUIPMENT
35856	ICE MAKING MACHINERY OR EQUIPMENT		~



36111	ELECTRICAL METERS, WATT-HOUR, AMPERE-HOUR, DEMAND OR OTHER	36215	MOTOR GENERATOR SETS, ELECTRIC
36112	ING METERS OR PARTS TEST EQUIPMENT FOR TESTING ELECTRICAL OR RADIO COMMUNICATION CIRCUITS, OR	36216	PARTS OR SUPPLIES FOR MOTORS, GENERATORS OR MOTOR GENERATOR SETS LAND TRANSPORTATION SEE 36213
	MOTORS	36219	MOTORS OR GENERATORS,
36113	INDICATING, MEASURING OR RECORDING INSTRUMENTS	3622	INDUSTRIAL CONTROLS OR PARTS
	(ELECTRICAL QUALITIES OR CHARACTERISTICS)	36221	INDUSTRIAL CONTROLS OR PARTS
3612	POWER, DISTRIBUTION OR	3623	WELDING APPARATUS
	SPECIALTY TRANSFORMERS EXC. RADIO OR VOICE FREQUENCY CHOKES, COILS OR TRANSFORMERS SEE 3679 OR RESISTOR WELDING	36231	ARC OR RESISTANCE MACHINES, COMPONENTS OR ACCESSORIES EXC. ELEC TRODES SEE 36232
	TRANSFORMERS SEE 3623	36232	ARC WELDING ELECTRODES EXC. CARBON ELECTRODES SEE 36241
36121	TRANSFORMERS OR PARTS OR FLUORESCENT BALLASTS	3624	CARBON OR GRAPHITE PRODUCTS FOR ELECTRICAL APPLICATION,
36123	POWER REGULATORSERS OR REACTORS	26041	OR CARBON ELECTRODES
36129	POWER, DISTRIBUTION OR SPECIALTY TRANSFORMERS, NEC	36241	CARBON OR GRAPHITE PRODUCTS FOR ELECTRICAL APPLICATION, OR CARBON ELECTRODES
	EXC. RADIO OR VOICE FREQUENCY CHOKES, COILS OR TRANSFORMERS SEE OR RESISTOR WELDING	3629	MISCELLANEOUS ELECTRICAL INDUSTRIAL APPARATUS
3613	TRANSFORMERS SEE 36231 SWITCHGEAR OR APPARATUS EXC. CURRENT CARRYING WIRING	36291	CAPACITORS FOR USE EXC. FOR ELECTRONIC APPLICATION SEE 36791
	DEVICES SEE 3643 OR INDUSTRIAL CONTROLS SEE 3622	36292	RECTIFYING APPARATUS OR PARTS
36131	SWITCHGEAR OR APPARATUS OR POWER SWITCHGEAR ASSEMBLIES	36299	ELECTRICAL INDUSTRIAL APPARATUS, NEC
	OR OTHER SWITCHING OR RUPTING DEVICES	363	HOUSEHOLD APPLIANCES
36132	CIRCUIT BREAKERS, FUSES OR FUSE EQUIPMENT	3631	HOUSEHOLD COOKING EQUIPMENT, ALL TYPES EXC. SMALL COOKING APPLIANCES SEE 3634
362	ELECTRICAL INDUSTRIAL APPARATUS	36311	HOUSEHOLD RANGES, OVENS OR SURFACE COOKING MENT, OR PARTS, ALL
3621	MOTORS OR GENERATORS	2622	•
36211	MOTORS	3632	HOUSEHOLD REFRIGERATORS OR HOME OR FARM ALL TYPES
36212	GENERATORS EXC. FOR LAND TRANSPORTATION SEE 36213	36321	HOUSEHOLD REFRIGERATORS OR HOME OR FARM ALL TYPES
36213	LAND TRANSPORTATION MOTORS, GENERATORS OR CONTROL	3633	HOUSEHOLD LAUNDRY EQUIPMENT
	EQUIPMENT OR PARTS	36331	HOUSEHOLD WASHING MACHINES OR
36214	PRIME MOVER GENERATOR SETS EXC. STEAM OR HYDRAULIC TURBINE SEE 35112		DRYERS OR WASHER-DRYER OR PARTS



36332	OTHER HOUSEHOLD LAUNDRY EQUIPMENT, IRONING MACHINES,	36411	ELECTRIC LAMPS (BULBS ONLY) OR SEALED BEAM LAMPS
	WRINGERS, OR PARTS	3642	LIGHTING FIXTURES
3634	ELECTRIC HOUSEWARES OR FANS	36421	ELECTRIC FIXTURES,
36341	ELECTRIC FANS EXC. ATTIC FANS, OR COMMERCIAL OR INDUSTRIAL EXHAUST OR VENTILATING FANS OR ERS SEE		RESIDENTIAL, COMMERCIAL, INSTITUTIONAL OR INDUSTRIAL TYPE
26242	35641	36424	VEHICULAR LIGHTING MENT, ELECTRICAL
36343	SMALL ELECTRIC COOKING HEATING APPLIANCES EXC. WATER HEATERS SEE 36392	36425	OUTDOOR, AREA OR FLOOD LIGHTING EQUIPMENT, ALL TYPES
36346	SMALL HOUSEHOLD ELECTRIC APPLIANCES, ATTACHMENTS OR PARTS EXC. COOKING OR HEATING APPLIANCES SEE 36343 OR FANS SEE 36341	36429	LIGHTING FIXTURES OR PARTS, NEC, FLASHLIGHTS, LANTERNS, MINERS LIGHTS, EMERGENCY WARNING MERCURY OR SODIUM VAPOR LIGHTING OR RELATED EQUIPMENT
36347	PERSONAL ELECTRIC APPLIANCES, ATTACHMENTS OR PARTS, VIZ. DRY SHAVERS, MANICURE SETS,	3643	CURRENT CARRYING WIRE DEVICES OR LIGHTNING
	PORTABLE HAIRDRIERS, RAZORS, BRUSHES, ETC.	36432	CONVENIENCE OR POWER OUTLETS OR SOCKETS
36349	ELECTRIC HOUSEWARES, ELECTRIC CAN OPENERS, KNIFE SHARPENERS, VAPORIZERS, ETC.	36433	SWITCHES EXC. KNIFE, TIME, SOLENOID OR TIVE SEE 36131
3635	HOUSEHOLD VACUUM	36434	LIGHTNING RODS
36351	HOUSEHOLD VACUUM CLEANERS, PARTS OR	36434 36435	OVERHEAD TROLLEY LINE MATERIAL EXC. POLES, OR CABLE, POLE LINE WARE,
	HOUSEHOLD VACUUM CLEANERS, PARTS OR SEWING MACHINES OR PARTS EXC. CASES OR CABINETS SEPARATELY		OVERHEAD TROLLEY LINE MATERIAL EXC. POLES, OR
36351	HOUSEHOLD VACUUM CLEANERS, PARTS OR SEWING MACHINES OR PARTS EXC.		OVERHEAD TROLLEY LINE MATERIAL EXC. POLES, OR CABLE, POLE LINE WARE, EXPANSION SHELLS PLUGS FOR
36351 3636	HOUSEHOLD VACUUM CLEANERS, PARTS OR SEWING MACHINES OR PARTS EXC. CASES OR CABINETS SEPARATELY SEE 2517	36435	OVERHEAD TROLLEY LINE MATERIAL EXC. POLES, OR CABLE, POLE LINE WARE, EXPANSION SHELLS PLUGS FOR ROOF BOLTING MINES SEE 36441 CURRENT CARRYING WIRE
36351 3636	HOUSEHOLD VACUUM CLEANERS, PARTS OR SEWING MACHINES OR PARTS EXC. CASES OR CABINETS SEPARATELY SEE 2517 SEWING MACHINES OR PARTS EXC. CASES OR CABINETS SEPARATELY SEE 25179 MISCELLANEOUS HOUSEHOLD	36435	OVERHEAD TROLLEY LINE MATERIAL EXC. POLES, OR CABLE, POLE LINE WARE, EXPANSION SHELLS PLUGS FOR ROOF BOLTING MINES SEE 36441 CURRENT CARRYING WIRE DEVICES, NEC NONCURRENT CARRYING WIRING
36351 3636 36361	HOUSEHOLD VACUUM CLEANERS, PARTS OR SEWING MACHINES OR PARTS EXC. CASES OR CABINETS SEPARATELY SEE 2517 SEWING MACHINES OR PARTS EXC. CASES OR CABINETS SEPARATELY SEE 25179	36435 36439 3644	OVERHEAD TROLLEY LINE MATERIAL EXC. POLES, OR CABLE, POLE LINE WARE, EXPANSION SHELLS PLUGS FOR ROOF BOLTING MINES SEE 36441 CURRENT CARRYING WIRE DEVICES, NEC NONCURRENT CARRYING WIRING DEVICES
36351 3636 36361 3639	HOUSEHOLD VACUUM CLEANERS, PARTS OR SEWING MACHINES OR PARTS EXC. CASES OR CABINETS SEPARATELY SEE 2517 SEWING MACHINES OR PARTS EXC. CASES OR CABINETS SEPARATELY SEE 25179 MISCELLANEOUS HOUSEHOLD APPLIANCES	36435 36439 3644 36441	OVERHEAD TROLLEY LINE MATERIAL EXC. POLES, OR CABLE, POLE LINE WARE, EXPANSION SHELLS PLUGS FOR ROOF BOLTING MINES SEE 36441 CURRENT CARRYING WIRE DEVICES, NEC NONCURRENT CARRYING WIRING DEVICES POLE LINE OR HARDWARE ELECTRIC OR FLEXIBLE CONDUITS
36351 3636 36361 3639 36392	HOUSEHOLD VACUUM CLEANERS, PARTS OR SEWING MACHINES OR PARTS EXC. CASES OR CABINETS SEPARATELY SEE 2517 SEWING MACHINES OR PARTS EXC. CASES OR CABINETS SEPARATELY SEE 25179 MISCELLANEOUS HOUSEHOLD APPLIANCES WATER HEATERS, ALL TYPES HOUSEHOLD DISHWASHING MACHINES HOUSEHOLD APPLIANCES, NEC, FLOOR WAXING OR POLISHING MACHINES, FOOD DISPOSERS OR OTHER HOUSEHOLD SERVICE	36435 36439 3644 36441 36442 36449	OVERHEAD TROLLEY LINE MATERIAL EXC. POLES, OR CABLE, POLE LINE WARE, EXPANSION SHELLS PLUGS FOR ROOF BOLTING MINES SEE 36441 CURRENT CARRYING WIRE DEVICES, NEC NONCURRENT CARRYING WIRING DEVICES POLE LINE OR HARDWARE ELECTRIC OR FLEXIBLE CONDUITS OR CONDUIT FITTINGS NONCURRENT CARRYING WIRING DEVICES, NEC RADIO OR TELEVISION RECEIVING SETS EXC. COMMUNICATION TYPES SEE 366
36351 3636 36361 3639 36392 36393	HOUSEHOLD VACUUM CLEANERS, PARTS OR SEWING MACHINES OR PARTS EXC. CASES OR CABINETS SEPARATELY SEE 2517 SEWING MACHINES OR PARTS EXC. CASES OR CABINETS SEPARATELY SEE 25179 MISCELLANEOUS HOUSEHOLD APPLIANCES WATER HEATERS, ALL TYPES HOUSEHOLD DISHWASHING MACHINES HOUSEHOLD APPLIANCES, NEC, FLOOR WAXING OR POLISHING MACHINES, FOOD DISPOSERS OR OTHER HOUSEHOLD SERVICE MACHINES ELECTRIC LIGHTING OR	36435 36439 3644 36441 36442 36449	OVERHEAD TROLLEY LINE MATERIAL EXC. POLES, OR CABLE, POLE LINE WARE, EXPANSION SHELLS PLUGS FOR ROOF BOLTING MINES SEE 36441 CURRENT CARRYING WIRE DEVICES, NEC NONCURRENT CARRYING WIRING DEVICES POLE LINE OR HARDWARE ELECTRIC OR FLEXIBLE CONDUITS OR CONDUIT FITTINGS NONCURRENT CARRYING WIRING DEVICES, NEC RADIO OR TELEVISION RECEIVING SETS EXC. COMMUNICATION TYPES
36351 3636 36361 3639 36392 36393 36399	HOUSEHOLD VACUUM CLEANERS, PARTS OR SEWING MACHINES OR PARTS EXC. CASES OR CABINETS SEPARATELY SEE 2517 SEWING MACHINES OR PARTS EXC. CASES OR CABINETS SEPARATELY SEE 25179 MISCELLANEOUS HOUSEHOLD APPLIANCES WATER HEATERS, ALL TYPES HOUSEHOLD DISHWASHING MACHINES HOUSEHOLD APPLIANCES, NEC, FLOOR WAXING OR POLISHING MACHINES, FOOD DISPOSERS OR OTHER HOUSEHOLD SERVICE MACHINES	36435 36439 3644 36441 36442 36449	OVERHEAD TROLLEY LINE MATERIAL EXC. POLES, OR CABLE, POLE LINE WARE, EXPANSION SHELLS PLUGS FOR ROOF BOLTING MINES SEE 36441 CURRENT CARRYING WIRE DEVICES, NEC NONCURRENT CARRYING WIRING DEVICES POLE LINE OR HARDWARE ELECTRIC OR FLEXIBLE CONDUITS OR CONDUIT FITTINGS NONCURRENT CARRYING WIRING DEVICES, NEC RADIO OR TELEVISION RECEIVING SETS EXC. COMMUNICATION TYPES SEE 366 RADIO OR TELEVISION RECEIVING SETS EXC. COMMUNICATION TYPES



36512	HOUSEHOLD TELEVISION RECEIVERS OR TELEVISION COMBINATIONS	36931	RADIOGRAPHIC X-RAY, ROSCOPIC X-RAY, TIC X-RAY OR OTHER X-RAY APPARATUS, OR X-RAY
3652	PHONOGRAPH RECORDS	3694	ELECTRICAL EQUIPMENT FOR INTERNAL COMBUSTION ENGINES
36521	PHONOGRAPH RECORDS, RECORD BLANKS OR RECORDED TAPES	36941	ELECTRICAL EQUIPMENT FOR
366	COMMUNICATION EQUIPMENT	3699	INTERNAL COMBUSTION ENGINES ELECTRICAL MACHINERY,
3661	TELEPHONE OR TELEGRAPH EQUIPMENT	3077	EQUIPMENT OR SUPPLIES, NEC
36611	TELEPHONE SWITCHING OR SWITCHBOARD EQUIPMENT	36999	ELECTRICAL MACHINERY, EQUIPMENT OR SUPPLIES, NEC, OR LAMP BULB COMPONENTS, EXC.
36612	TELEPHONE OR TELEGRAPH EQUIPMENT EXC. SWITCHING OR SWITCHBOARD EQUIPMENT SEE	37	GLASS BLANKS SEE 32292 TRANSPORTATION EQUIPMENT
	36611	371	MOTOR VEHICLES OR EQUIPMENT
3662	RADIO OR TELEVISION SMITTING EQUIPMENT OR APPARATUS, OR	3711	MOTOR VEHICLES
	SIGNALING OR DETECTION EQUIPMENT APPARATUS	37111	MOTOR PASSENGER OR AIR CARS, ASSEMBLED
36621	RADIO, TELEVISON TRANSMITTING, SIGNALING OR	37112	MOTOR TRUCKS OR TRUCK TRACTORS, ASSEMBLED
	DETECTION EQUIPMENT OR APPARATUS	37113	MOTOR COACHES, TROLLEY BUSSES OR FIRE VEHICLES, ASSEMBLED
367	ELECTRONIC COMPONENTS OR ACCESSORIES		EXC. CHEMICAL FIRE ING EQUIPMENT OR PARTS SEE 39991
3671	ELECTRONIC TUBES EXC. X-RAY TUBES SEE 3693	37114	MOTOR COMBAT VEHICLES EXC. TRACKED SEE 9313
36711	ELECTRONIC TUBES EXC. X-RAY TUBES SEE 36931	37115	MOTOR PASSENGER CARS OR CAR CHASSIS, KNOCKED
3674	SOLID STATE DEVICES	37116	MOTOR BUSSES, TRUCKS, MOTOR COACHES, FIRE DE PARTMENT
36741	SOLID STATE DEVICES, DIODES, TORS OR CELLS		VEHICLES OR TRUCK TRACTORS, OR CHAS SIS, KNOCKED DOWN
3679	MISCELLANEOUS ELECTRONIC	37119	MOTOR VEHICLES, NEC, OR GOLF CARTS
36791	MISCELLANEOUS ELECTRONIC COMPONENTS OR	3712	PASSENGER MOTOR CAR BODIES
369	MISCELLANEOUS ELECTRICAL	37121	PASSENGER MOTOR CAR BODIES
	MACHINERY, EQUIPMENT OR SUPPLIES	3713	MOTOR BUS OR TRUCK
3691	STORAGE BATTERIES OR PLATES	37131	MOTOR TRUCK BODIES
36911	STORAGE BATTERIES OR PLATES	37132	MOTOR BUS BODIES
3692	PRIMARY BATTERIES (DRY WET)	3714	MOTOR VEHICLE PARTS OR ACCESSORIES
36921	PRIMARY BATTERIES (DRY WET)	37142	MOTOR VEHICLE
3693	RADIOGRAPHIC X-RAY, ROSCOPIC X-RAY, TIC X-RAY OR OTHER X-RAY APPARATUS, OR X-RAY	37142	MOTOR VEHICLE FRAMES



37144	MOTOR CAR INTERNAL COMBUSTION ENGINES OR PARTS EXC. AIRCRAFT OR MISSILE ENGINES OR PARTS SEE 37221-37222 OR	37324	CAR FLOATS, PONTOON OR PORTABLE BRIDGES
		37329	SHIPS, BOATS OR PARTS, NEC
	OTHER MOTOR VEHICLE INTERNAL COMBUSTION ENGINES OR see	374	RAILROAD EQUIPMENT
	STCC 6001-AJ FOR FULL	3741	LOCOMOTIVES OR PARTS
	DESCRIPTION	37411	LOCOMOTIVES OR TENDERS
37145	MOTOR VEHICLE BRAKES OR PARTS	37413	PARTS FOR LOCOMOTIVES, ALL
37146	MOTOR VEHICLE STEERING GEARS OR PARTS		TYPES
37147	MOTOR VEHICLE BODY PARTS	3742	RAILROAD OR STREET CARS EXC. RAILWAY MAINTENANCE
37148	MOTOR VEHICLE WHEELS OR PARTS		MACHINERY, EQUIPMENT OR PARTS SEE 3531
37149	MOTOR VEHICLE OR PARTS, NEC,	37421	
	INCLUDING MIXED LOADS	37422	FREIGHT TRAIN CARS
3715	TRUCK TRAILERS		
37151	TRUCK TRAILERS	37423	STREET CARS OR SELF-PROPELLED RAILROAD CARS
372	AIRCRAFT OR PARTS	37424	MAINTENANCE OR REPAIR CARS
3721	AIRCRAFT EXC. GUIDED MISSILES, ASSEMBLED, SEE 1925		VIZ. WEED BURNERS, INSPECTION, ETC.
37211	COMPLETE MILITARY AIRCRAFT	37426	RAILROAD CAR WHEELS
37213	COMPLETE COMMERCIAL, PERSONAL OR UTILITY TYPE TRANSPORT AIRCRAFT (PASSENGER OR CARGO)	37428	PARTS OR ACCESSORIES FOR RAILROAD OR STREET CARS EXC. WHEELS SEE 37426
3722	AIRCRAFT, MISSILE OR SPACE VEHICLE ENGINES OR PARTS	37429	PARTS OR ACCESSORIES FOR RAILROAD OR STREET CARS EXC. WHEELS SEE 37426
37221	AIRCRAFT ENGINES OR	375	MOTORCYCLES, BICYCLES OR
37222	MISSILE OR SPACE VEHICLE ENGINES OR PARTS	373	PARTS
3723	AIRCRAFT PROPELLERS OR	3751	MOTORCYCLES, BICYCLES OR PARTS EXC. VELOCIPEDES,
3723	PROPELLER PARTS		TRICYCLES OR PARTS SEE 3943
37231	AIRCRAFT PROPELLERS OR PARTS	37511	MOTORBIKES, MOTORCYCLES,
3729	MISCELLANEOUS AIRCRAFT PARTS OR EQUIPMENT, NEC		MOTORSCOOTERS OR BODIES, CHASSIS OR SIDE CARS
37299	AIRCRAFT PARTS, NEC, OR	37512	BICYCLES
	AUXILIARY EQUIPMENT, NEC	37513	PARTS OR ACCESSORIES, BICYCLE, MOTORBIKE,
373	SHIPS OR BOATS		MOTORCYCLE OR MOTORSCOOTER
3732	SHIPS OR BOATS	376	GUIDED MISSILE OR SPACE
37321	INBOARD MOTOR BOATS		VEHICLE PARTS, NEC, OR AUXILIARY EQUIPMENT
37322	OUTBOARD MOTOR BOATS	3769	GUIDED MISSILE OR SPACE
37323	NONPROPELLED SHIPS ES OR DREDGES)	• .	VEHICLE PARTS, NEC, OR AUXILIARY EQUIPMENT



37691	GUIDED MISSILE OR SPACE VEHICLE PARTS, NEC, OR	38213	WEATHER MEASURING MENTS OR GAUGES
379	AUXILIARY EQUIPMENT MISCELLANEOUS TION EQUIPMENT	38219	MECHANICAL MEASURING OR CONTROLLING INSTRUMENTS, NEC
3791	TRAILER COACHES	3822	AUTOMATIC TEMPERATURE
37911	TRAILER COACHES, HOUSING TYPE		CONTROLS
37912	TRAVEL TRAILERS OR CAMPERS	38221	AUTOMATIC TEMPERATURE CONTROLS
3799	TRANSPORTATION NEC	383	OPTICAL INSTRUMENTS OR LENSES
37992	HORSE-DRAWN OR SIMILAR VEHICLES EXC. SLEIGHS OR	3831	OPTICAL INSTRUMENTS OR LENSES
	SLEDS SEE 37995	38311	OPTICAL INSTRUMENTS, LENSES,
37993	HAND CARTS, WAGONS, WHEELBARROWS, OR PARTS		RANGE OR HEIGHT FINDERS EXC. SIGHT OR FIRE CONTROL EQUIPMENT SEE 19411
37994	HORSE-DRAWN OR SIMILAR VEHICLE PARTS EXC. OR SLED PARTS SEE 37995	384	SURGICAL, MEDICAL OR DENTAL INSTRUMENTS OR SUPPLIES
37995	SLEIGHS, SLEDS OR PARTS, HORSE-DRAWN	3841	SURGICAL OR MEDICAL INSTRUMENTS OR APPARATUS
37999	TRANSPORTATION PARTS OR ACCESSORIES, EXC. INDUSTRIAL	38411	SURGICAL OR MEDICAL INSTRUMENTS OR APPARATUS
	TRUCKS, TRACTORS, TRAILERS OR STACKERS OR PARTS SEE 35371 OR 35372	38412	HOSPITAL, DENTAL, OPTICIANS OR OPERATING ROOM FURNITURE EXC. HOSPITAL BEDS SEE 25991
38	INSTRUMENTS, GOODS, OPTICAL GOODS, WATCHES OR CLOCKS	3842	ORTHOPEDIC, PROSTHETIC
381	ENGINEERING, LABORATORY OR SCIENTIFIC		SURGICAL SUPPLIES OR APPLIANCES
3811	ENGINEERING, LABORATORY OR SCIENTIFIC	38421	ORTHOPEDIC, PROSTHETIC SURGICAL SUPPLIES OR APPLIANCES
38111	AIRCRAFT FLIGHT, OR NAVIGATIONAL INSTRUMENTS, OR	3843	DENTAL EQUIPMENT OR SUPPLIES
20110	AUTOMATIC PILOTS	38431	DENTAL INSTRUMENTS, SUPPLIES OR EQUIPMENT
38112	SURVEYING OR DRAFTING INSTRUMENTS	385	OPHTHALMIC OR OPTICIANS GOODS
38113	LABORATORY OR SCIENTIFIC	3851	OPHTHALMIC OR OPTICIANS GOODS
	INSTRUMENTS, OR RY FURNITURE	38511	SPECTACLES, EYEGLASSES,
38119	ENGINEERING, LABORATORY OR SCIENTIFIC INSTRUMENTS, NEC		SUNGLASSES OR RELATED OPHTHALMIC OR OPTICIANS GOODS
382	MEASURING, CONTROLLING INDICATING INSTRUMENTS		EXC. OPTICAL INSTRUMENTS OR LENSES SEE 38311
3821	MECHANICAL MEASURING OR CONTROLLING INSTRUMENTS EXC.	386	PHOTOGRAPHIC EQUIPMENT SUPPLIES
	AUTOMATIC TEMPERATURE CONTROLS SEE 3822	3861	PHOTOGRAPHIC EQUIPMENTSUPPLIES
38212	GAS, WATER OR OTHER LIQUID METERS OR RECORDING DEVICES		



38612	PHOTOGRAPHIC	39421	DOLLS OR STUFFED TOY ANIMALS
	DEVELOPING, PHOTOCOPY, MICROFILMING, BLUEPRINTING, VAN DYKEWHITE PRINTING EQUIPMENT	3943	CHILDRENS VEHICLES OR PARTS, NEC EXC. BICYCLES OR MOTORCYCLES, OR PARTS SEE 3751
38613	STILL OR MOTION PICTURE EQUIPMENT, FILMOR PARTS	39431	BABY OR DOLL CARRIAGES, STROLLERS OR WALKERS
38615	PHOTOGRAPHIC SENSITIZED FILM, PLATES,IC PAPER OR CLOTH	39439	CHILDRENS VEHICLES OR PARTS, NEC EXC. BICYCLES OR
38618	PREPARED PHOTOGRAPHIC CHEMICALS		MOTORCYCLES, OR PARTS SEE 37511-37513
38619	PHOTOGRAPHIC EQUIPMENTSUPPLIES, NEC	3949 39491	SPORTING OR ATHLETIC GOODS FISHING TACKLE, EQUIPMENT OR
387	WATCHES, CLOCKS, CLOCK-WORK OPERATED DEVICES, PARTS	39492	PARTS
3871	WATCHES, CLOCKS, CLOCK-WORK OPERATED DEVICES, PARTS	39492	BILLIARD OR POOL TABLES, PLAYING SUPPLIES, BALLS, CUE OR PARTS
38711	WATCHES, CLOCKS, CLOCK-WORK OPERATED DEVICES, PARTS	39493	BOWLING ALLEYS, BALLS, SUPPLIES, OR PARTS
39	MISCELLANEOUS PRODUCTS	39494	GOLF CLUBS, BALLS, MENT, SUPPLIES OR PARTS
391	MANUFACTURINGJEWELRY, SILVERWARE ORPLATED WARE	39496	TENNIS, BADMINTON, BASEBALL,
3914	SILVERWARE OR PLATED		CRICKET, SOFTBALL, FOOTBALL, BASKETBALL, SOCCER OR HOCKEY EQUIPMENT, SUPPLIES, PARTS, BALLS
39141	SILVERWARE, PLATED WARE, STAINLESS STEEL WARE OR		
393	FLATWARE MUSICAL INSTRUMENTS OR PARTS	39497	PLAYGROUND OR GYMNASIUM EQUIPMENT OR PARTS
3931	MUSICAL INSTRUMENTS OR PARTS	39499	SPORTING OR ATHLETIC GOODS OR
39311	PIANOS	395	PARTS, NEC
39312	ORGANS	395	PENS, PENCILS, OR OTHER OFFICE MATERIALS, OR ARTISTS
39313	PIANO OR ORGAN PARTS	3951	MATERIALS DENG OR DAREG
39319	MUSICAL INSTRUMENTS, ACCESSORIES OR PARTS	3951	PENS OR PARTS PENS OR PARTS
	INSTRUMENT BENCHES SEE 25112 OR INSTRUMENT SEE 31611	3952	PENCILS, CRAYONS, OR ARTISTS MATERIALS
394	TOYS, AMUSEMENT, OR ATHLETIC GOODS	39521	PENCILS OR CRAYONS
3941	GAMES OR TOYS EXC. DOLLS OR	39522	ARTISTS MATERIALS
	STUFFED TOY ANIMALS SEE 3942, CHILDRENS CLES SEE 3943	3953	MARKING DEVICES
39411	GAMES OR TOYS EXC. DOLLS OR	39531	MARKING DEVICES
	STUFFED TOY ANIMALS SEE	3955	CARBON PAPER OR INKED RIBBONS
	39421, CHILDRENS VEHICLES SEE 39431-39439	39551	CARBON OR STENCIL PAPER OR INK RIBBONS
3942	DOLLS OR STUFFED TOY ANIMALS		



396	COSTUME JEWELRY, NOVELTIES OR NOTIONS	39934	NONELECTRIC ROAD OR FIC SIGNS
3961		3994	MORTICIANS GOODS
3901	COSTUME JEWELRY OR TIES EXC. PRECIOUS METAL SEE 3911	39941	MORTICIANS GOODS
39611	COSTUME JEWELRY OR TIES EXC.	3996	MATCHES
	PRECIOUS METAL SEE 39111	39961	MATCHES
3962	FEATHERS, PLUMES OR FICIAL OR DECORATIVE FLOWERS OR FRUITS	3997	FURS, DRESSED OR DYED
	EXC. GLASS SEE 3229	39971	FURS, DRESSED OR DYED
39621	FEATHERS, PLUMES OR	3999	MANUFACTURED PRODUCTS, NEC
	ARTIFICIAL, DECORATIVE OR PRESERVED FLOWERS OR FRUITS EXC. GLASS SEE 32299,	39991	CHEMICAL FIRE ING EQUIPMENT OR PARTS
	DECORATIVE EVERGREENS, HOLLY OR MISTLETOE, OR FERNS, OR LIVE see STCC 6001-AJ FOR	39992	COIN OPERATED AMUSEMENT OR SERVICE MACHINES
	FULL DESCRIPTION	39993	BEAUTY OR BARBER SHOP FURNITURE OR EQUIPMENT
3963	BUTTONS	39994	HAIR WORK, VIZ. BRAIDS, NETS,
39631	BUTTONS OR PARTS EXC. PRECIOUS OR METALS OR	39994	SWITCHES, TOUPEES, WIGS, ETC.
	PRECIOUS OR SEMI-PRECIOUS STONES	39995	TOBACCO PIPES, CIGARETTE HOLDERS, ACCESSORIES OR PARTS
3964	NEEDLES, PINS, HOOKS, EYES OR SIMILAR NOTIONS	39996	CHRISTMAS TREE OR DECORATIONS EXC. CHRISTMAS TREE BULBS OR
39641	ZIPPERS OR SLIDE FASTENERS		SETS SEE 36999
39642	NEEDLES, PINS, FASTENERS OR SIMILAR NOTIONS EXC. SLIDE	39998	MISCELLANEOUS MANUFACTURED PRODUCTS, NEC
	FASTENERS SEE 39641	39999	MISCELLANEOUS MANUFACTURED PRODUCTS, NEC
399	MISCELLANEOUS MANUFACTURED PRODUCTS	40	WASTE OR SCRAP MATERIALS NOT IDENTIFIED BY PRODUCING INDUSTRY
3991	BROOMS OR BRUSHES FOR CARPET		
	SWEEPERS, VACUUM CLEANERS OR OTHER ROTARY MACHINES, OR	401	ASHES
	PAINT ROLLERS	4011	ASHES
39911	BROOMS OR BRUSHES FOR CARPET	40112	ASHES
	SWEEPERS, VACUUM CLEANERS OR OTHER ROTARY MACHINES, OR	402	WASTE OR SCRAP EXC. SEE 401
	PAINT ROLLERS	4021	METAL SCRAP, WASTES OR
3992	COVERINGS, FACING OR FLOORING	4021	TAILINGS
39921	COVERINGS, FACING OR FLOORING	40211	IRON OR STEEL SCRAP, WASTES
3993	SIGNS OR ADVERTISING DISPLAYS		OR TAILINGS
39931	LUMINOUS TUBING OR BULB SIGNS	40212	BRASS, BRONZE, COPPER OR ALLOY SCRAP, TAILINGS OR
39932	NONELECTRIC ADVERTISING SIGNS, DISPLAYS OR TIES EXC. ROAD OR SIGNS SEE 39934 OR PAPER OR PAPERBOARD DISPLAYS OR NOVELTIES SEE 26499	40213	WASTES LEAD, ZINC OR ALLOY SCRAP, TAILINGS OR



40214	ALUMINUM OR ALLOY SCRAP, TAILINGS OR WASTES	41114	ARTICLES, USED EXC. REPAIR OR RECONDITIONING SEE 41115,
40219	NONFERROUS METAL OR SCRAP, TAILINGS OR WASTES, NEC		RETURNED PTY SEE 42111 OR 142112 OR REMELTING SEE 402 1 OR 4029
4022	TEXTILE WASTE, SCRAP OR SWEEPINGS	41115	ARTICLES, USED, RETURNED FOR REPAIR OR RECONDITIONING
40221	TEXTILE WASTE, SCRAP OR SWEEPINGS	41116	HOUSEHOLD GOODS OR EMIGRANT MOVABLES
4023	WOOD SCRAP OR WASTE	41117	MILITARY IMPEDIMENTA
40231	WOOD SCRAP OR WASTE	41118	USED VEHICLES
4024	PAPER WASTE OR SCRAP	41119	MISCELLANEOUS FREIGHT
40241	PAPER WASTE OR SCRAP		SHIPMENTS, NEC
4025	CHEMICAL OR PETROLEUM WASTE, INCLUDING SPENT	412	SPECIAL COMMODITIES NOT TAKEN IN REGULAR FREIGHT SERVICE
40251	CHEMICAL OR PETROLEUM WASTE, INCLUDING SPENT	4121	SPECIAL COMMODITIES NOT TAKEN IN REGULAR FREIGHT SERVICE
4026	RUBBER OR PLASTIC SCRAP OR WASTE	41211	SPECIAL COMMODITIES NOT TAKEN IN REGULAR FREIGHT SERVICE
40261	RUBBER OR PLASTIC SCRAP OR WASTE	42	CONTAINERS, CARRIERS OR DEVICES, SHIPPING, RETURNED EMPTY
4027	STONE, CLAY OR GLASS WASTE OR SCRAP	421	NONREVENUE MOVEMENT OF CONTAINERS, CARRIERS OR
40271	STONE, CLAY OR GLASS WASTE OR SCRAP	DEVICES, SH	DEVICES, SHIPPING, RETURNING IN REVERSE OF ROUTE USED IN
4028	LEATHER WASTE OR SCRAP		LOADED MOVEMENT, AND SO CERTI- FIED
40281	LEATHER WASTE OR SCRAP	4211	NONREVENUE MOVEMENT OF
4029	MISCELLANEOUS WASTE OR SCRAP		CONTAINERS, CARRIERS OR DEVICES, SHIPPING, RETURNING
40291	WASTE OR SCRAP, NEC		IN REVERSE OF ROUTE USED IN
41	MISCELLANEOUS FREIGHT SHIPMENTS		LOADED MOVEMENT, AND SO CERTIFIED
411	MISCELLANEOUS FREIGHT SHIPMENTS	42111	NONREVENUE MOVEMENT OF CONTAINERS, BAGS, BARRELS, BOTTLES, BOXES, CRATES,
4111	MISCELLANEOUS FREIGHT SHIPMENTS		CORES, DRUMS, KEGS, REELS, TUBES, OR CARRIERS, NEC, EMPTY, RETURNING IN REVERSE
41111	OUTFITS OR KITS		OF see STCC 6001-AJ FOR FULL
41112	USED PLANT OR OFFICE EQUIPMENT, RECORDS OR SUPPLIES	42112	DESCRIPTION NONREVENUE MOVEMENT OF SHIPPING DEVICES, CONSISTING
41113	RAILWAY CARS, OTHER THAN NEW		OF BLOCKING, BOLSTERS, CRADLES, PALLETS, RACKS, SKIDS, EMPTY, RETURNING IN REVERSE OF ROUTE USED IN see STCC 6001-AJ FOR FULL DESCRIPTION



42113	NONREVENUE REJECTED SHIPMENTS	451	SHIPPER ASSOCIATION OR SIMILAR TRAFFIC
422	TRAILERS, RETURNED EMPTY	4511	SHIPPER ASSOCIATION OR
4221	TRAILERS, RETURNED EMPTY	4311	SIMILAR TRAFFIC
42211	TRAILERS, SEMI-TRAILERS, OR CONTAINERS, RETURNED EMPTY	45111	SHIPPER ASSOCIATION OR SIMILAR TRAFFIC
423	REVENUE MOVEMENT OF CONTAINERS, CARRIERS OR	46	MISCELLANEOUS MIXED SHIPMENTS
	DEVICES, SHIPPING, RETURNING IN REVERSE OF ROUTE USED IN LOADED MOVEMENT, AND SO CERTIFIED	461	MISCELLANEOUS MIXED SHIPMENTS EXC. FORWARDER SEE 441, OR SHIPPER ASSOCIATION SEE 451
4231	REVENUE MOVEMENT OF CONTAINERS, CARRIERS OR	4611	MISCELLANEOUS MIXED MENTS, NEC EXC. SEE 4411, OR SHIPPER ASSOCIATION SEE 4511
	DEVICES, SHIPPING, RETURNING IN REVERSE OF ROUTE USED IN LOADED MOVEMENT, AND SO CERTIFIED	46111	ALL FREIGHT RATE SHIP MENTS, NEC, OR TRAILER-ON-FLAT-CAR (TOFC) SHIPMENTS EXC. WHERE IDENTIFIED BY COMMODITY
42311	REVENUE MOVEMENT OF CONTAINERS, BAGS, BARRELS, BOTTLES, BOXES, CRATES, CORES, DRUMS, KEGS, REELS,		RETURNING IN REVERSE OF ROUTE USED IN LOADED see STCC 6001-AJ FOR FULL DESCRIPTION
	TUBES, OR CARRIERS, NEC, EMPTY, RETURNING IN REVERSE OF ROUTE see STCC 6001-AJ FOR FULL DESCRIPTION	462	MIXED SHIPMENTS, 2 OR MORE MAJOR GROUPS VIZ. COMMODITIES REPRESENTING TWO OR MORE MAJOR STCC GROUPS, WHERE IT IS IMPOSSIBLE TO DETERMINE
42312	REVENUE MOVEMENT OF PIPING DEVICES, CONSISTING OF BLOCKING, BOLSTERS, CRADLES, PALLETS, RACKS, SKIDS, ETC.,		PREDOMINANT GROUP, FOR see STCC 6001-AJ FOR FULL DESCRIPTION
	EMPTY,	4621	MIXED SHIPMENTS, 2 OR MORE MAJOR GROUPS VIZ. COMMODITIES
43	MAIL, EXPRESS OR OTHER CONTRACT TRAFFIC		REPRESENTING TWO OR MORE MAJOR STCC GROUPS, WHERE IT
431	MAIL AND EXPRESS TRAFFIC		IS IM- POSSIBLE TO DETERMINE PREDOMINANT GROUP, FOR see
4311	MAIL AND EXPRESS TRAFFIC		STCC 6001-AJ FOR FULL DESCRIPTION
43111	MAIL	46211	MIXED SHIPMENTS, 2 OR MORE
43115	EXPRESS	10211	MAJOR GROUPS VIZ. COMMODITIES
432	OTHER CONTRACT TRAFFIC		REPRESENTING TWO OR MORE MAJ OR STCC GROUPS, WHERE IT IS
4321	OTHER CONTRACT TRAFFIC		IMPOSSIBLE TO DETERMINE THE PREDOMINANT GROUP, FOR
43211	TRAILER TRAIN CONTRACT TRAFFIC		EXAMPLE, FURNITURE, MAJOR 25 AND BICYCLES, MAJOR 37,
44	FREIGHT FORWARDER		MIXED. SEE STCC 6001-AJ FOR FULL DESCRIPTION
441	FREIGHT FORWARDER	47	SMALL PACKAGED FREIGHT
4411	FREIGHT FORWARDER		SHIPMENTS
44111	FREIGHT FORWARDER	471	SMALL PACKAGED FREIGHT SHIPMENTS
45	SHIPPER ASSOCIATION OR SIMILAR TRAFFIC		



4711	SMALL PACKAGED FREIGHT SHIPMENTS	48103	WASTE FLAMMABLE LIQUIDS, MISCELLANEOUS
47111	SMALL PACKAGED FREIGHT SHIPMENTS VIZ. LESS THAN CARLOAD, TRUCKLOAD, ETC.	48105	WASTE FLAMMABLE LIQUIDS, MISCELLANEOUS
48		4813	WASTE COMBUSTIBLE
40	WASTE HAZARDOUS OR WASTE HAZARDOUS SUBSTANCES	48131	WASTE COMBUSTIBLE
4804	WASTE NONFLAMMABLE COMPRESSED	4815	WASTE COMBUSTIBLE
	GASES	48151	WASTE COMBUSTIBLE
48041	WASTE NONFLAMMABLE COMPRESSED GASES	48152	WASTE COMBUSTIBLE
48045	WASTE NONFLAMMABLE COMPRESSED	48153	WASTE COMBUSTIBLE
	GASES	48155	WASTE COMBUSTIBLE
4805	WASTE FLAMMABLE COMPRESSED GASES	4816	WASTE FLAMMABLE SOLIDS
48057	WASTE FLAMMABLE COMPRESSED GASES	48161	WASTE FLAMMABLE SOLIDS SPONTANEOUSLY OR DANGEROUS WHEN WET
48058	WASTE FLAMMABLE COMPRESSED GASES	48162	WASTE FLAMMABLE SOLIDS SPONTANEOUSLY OR DANGEROUS WHEN WET
4806	WASTE FLAMMABLE LIQUIDS	48163	
48066	WASTE FLAMMABLE LIQUIDS THERMALLY UNSTABLE AND CORROSIVE	40103	SPONTANEOUSLY OR DANGEROUS WHEN WET
4807	WASTE FLAMMABLE LIQUIDS	48164	WASTE FLAMMABLE SOLIDS SPONTANEOUSLY OR DANGEROUS
48072	WASTE FLAMMABLE LIQUIDS POLYMERIZABLE	48166	WHEN WET
48074	WASTE FLAMMABLE LIQUIDS POISONOUS	40100	WASTE FLAMMABLE SOLIDS SPONTANEOUSLY OR DANGEROUS WHEN WET
48078	WASTE FLAMMABLE LIQUIDS CORROSIVE, BASIC	48167	WASTE FLAMMABLE SOLIDS SPONTANEOUSLY OR DANGEROUS WHEN WET
4808	WASTE FLAMMABLE LIQUIDS	4817	WASTE FLAMMABLE SOLIDS
48081	WASTE FLAMMABLE LIQUIDS	48171	WASTE FLAMMABLE SOLIDS
48082	WASTE FLAMMABLE LIQUIDS	101,1	SPONTANEOUSLY OR DANGEROUS
4809	WASTE FLAMMABLE LIQUIDS	40153	WHEN WET
48091	WASTE FLAMMABLE LIQUIDS	48173	WASTE FLAMMABLE SOLIDS SPONTANEOUSLY OR DANGEROUS
48092	WASTE FLAMMABLE LIQUIDS		WHEN WET
48093	WASTE FLAMMABLE LIQUIDS	4818	WASTE OXIDIZING
4810	WASTE FLAMMABLE LIQUIDS,	48181	WASTE OXIDIZING
40505	MISCELLANEOUS	48183	WASTE OXIDIZING
48101	WASTE FLAMMABLE LIQUIDS, MISCELLANEOUS	48185	WASTE OXIDIZING
48102	WASTE FLAMMABLE LIQUIDS,	48187	WASTE OXIDIZING
	MISCELLANEOUS	4821	WASTE POISONOUS



48212	WASTE POISONOUS	48333	WASTE CORROSIVE
48214	WASTE POISONOUS	4834	WASTE CORROSIVE
48215	WASTE POISONOUS	48342	WASTE CORROSIVE
4823	WASTE POISONOUS	4835	WASTE CORROSIVE
48231	WASTE POISONOUS	48350	WASTE CORROSIVE
48232	WASTE POISONOUS	48352	WASTE CORROSIVE
48233	WASTE POISONOUS	48355	WASTE CORROSIVE
48234	WASTE POISONOUS	48356	WASTE CORROSIVE
48235	WASTE POISONOUS	4836	WASTE CORROSIVE
4825	WASTE INFECTIOUS SUBSTANCES	48360	WASTE CORROSIVE
48259	WASTE INFECTIOUS SUBSTANCES	48363	WASTE CORROSIVE
4826	WASTE RADIOACTIVE MATERIALS	48365	WASTE CORROSIVE
48262	WASTE RADIOACTIVE MATERIALS	4840	WASTE MISCELLANEOUS HAZARDOUS
48263	WASTE RADIOACTIVE MATERIALS	40402	MATERIALS
4827	WASTE RADIOACTIVE MATERIALS	48403	WASTE MISCELLANEOUS HAZARDOUS MATERIALS
48272	WASTE RADIOACTIVE MATERIALS	4841	WASTE MISCELLANEOUS HAZARDOUS
48274	WASTE RADIOACTIVE MATERIALS		MATERIALS
48277	WASTE RADIOACTIVE MATER- IALS, EMPTY CONTAINERS	48411	WASTE MISCELLANEOUS HAZARDOUS MATERIALS
4828	WASTE RADIOACTIVE MATERIALS	48412	WASTE MISCELLANEOUS HAZARDOUS MATERIALS
48281	WASTE RADIOACTIVE MATERIALS	4844	WASTE MISCELLANEOUS HAZARDOUS
48282	WASTE RADIOACTIVE MATERIALS	1011	MATERIALS
4829	WASTE RADIOACTIVE MATERIALS	48441	WASTE MISCELLANEOUS HAZARDOUS
48292	WASTE RADIOACTIVE MATERIALS	40442	MATERIALS
4830	WASTE CORROSIVE	48443	WASTE MISCELLANEOUS HAZARDOUS MATERIALS
48300	WASTE CORROSIVE MATERI- ALS, ACIDIC, POISONOUS	4845	WASTE MISCELLANEOUS HAZARDOUS MATERIALS
48302	WASTE CORROSIVE MATERIALS, ACIDIC	48455	WASTE MISCELLANEOUS HAZARDOUS MATERIALS
4831	WASTE CORROSIVE	48457	WASTE MISCELLANEOUS HAZARDOUS
48313	WASTE CORROSIVE		MATERIALS
48314	WASTE CORROSIVE	4850	WASTE MIXED FREIGHT
48317	WASTE CORROSIVE	48501	WASTE MIXED FREIGHT
4832	WASTE CORROSIVE	4860	WASTE MISCELLANEOUS HAZARDOUS MATERIALS
48323	WASTE CORROSIVE	48601	WASTE MISCELLANEOUS HAZARDOUS
4833	WASTE CORROSIVE		MATERIALS
48330	WASTE CORROSIVE		



48606	WASTE MISCELLANEOUS : MATERIALS	HAZARDOUS	48638	WASTE MISCELLANEOUS HAZARDOUS MATERIALS
4861	WASTE MISCELLANEOUS : MATERIALS	HAZARDOUS	4866	WASTE MISCELLANEOUS HAZARDOUS MATERIALS
48611	WASTE MISCELLANEOUS : MATERIALS	HAZARDOUS	48661	WASTE MISCELLANEOUS HAZARDOUS MATERIALS
48613	WASTE MISCELLANEOUS : MATERIALS	HAZARDOUS	48663	WASTE MISCELLANEOUS HAZARDOUS MATERIALS
48616	WASTE MISCELLANEOUS : MATERIALS	HAZARDOUS	48666	WASTE MISCELLANEOUS HAZARDOUS MATERIALS
4862	WASTE MISCELLANEOUS : MATERIALS	HAZARDOUS	48667	WASTE MISCELLANEOUS HAZARDOUS MATERIALS
48621	WASTE MISCELLANEOUS : MATERIALS	HAZARDOUS	48669	WASTE MISCELLANEOUS HAZARDOUS MATERIALS
48623	WASTE MISCELLANEOUS	HAZARDOUS	4871	WASTE STREAM FLAMMABLE
40605	MATERIALS		48712	WASTE STREAM FLAMMABLE
48625	WASTE MISCELLANEOUS : MATERIALS	HAZARDOUS	40717	LIQUIDS
48626	WASTE MISCELLANEOUS HAZAF		48717	WASTE STREAM COMBUSTIBLE LIQUIDS
	MATERIALS		4875	WASTE STREAM OTHER REGULATED
4863	WASTE MISCELLANEOUS : MATERIALS	HAZARDOUS	48755	WASTE STREAM OTHER REGULATED MATERIALS
48631	WASTE MISCELLANEOUS : MATERIALS	HAZARDOUS	48756	WASTE STREAM OTHER REGU LATED
48633	WASTE MISCELLANEOUS : MATERIALS	HAZARDOUS		
48637	WASTE MISCELLANEOUS	HAZARDOUS		



165

Surface Transportation Board Car Types

Table 4-9. STB Car Types

Schedule 710 Line Number	Description	Car Type Code
36	Plain Box Cars 40'	B1 B2
37	Plain Box Cars 50' and longer	B3_0 -7, B4_0-7, B5, B6, B7, B8
38	Equipped Box Cars	All Code A except A_5_
39	Plain Gondola Cars	All Code G and J_1, J_2, J _3, and J_4
40	Equipped Gondola Cars	All Code E
41	Covered Hopper Cars	All Code C1,2,3,4
42	Open Top Hopper Cars–General Service	All Code H
43	Open Top Hopper Cars-Special Service	All Code K, J_0
44	Refrigerator Cars–Mechanical	R_5_, R_6_, R_7_, R_8, and R_9_
45	Refrigerator Cars-Non-Mechanical	R_0_, R_1_, and R_2_
46	Flat Cars TOFC/COFC	All Code P and Q and S except Q8
47	Flat Cars-Multi-Level	All Code V
48	Flat Cars-General Service	F10_, F20_, and F30_
49	Flat Cars-Other	F_1_, F_2_, F_3_, F_4_, F_5_, F_6_, F_8_, and F40_
50	Tank Cars-Under 22,000 Gallons	T_0, T_1, T_2, T_3, T_4, and T_5
51	Tanks Cars-22,000 Gallons And Over	T6, T7, T8, and T9
52	All Other Freight Cars	All Code L, Q8, A_5_ andF_7_
54	Caboose	Code M930



Umler Field Descriptions—Data Layout Detail

Table 4-10. Umler Field Descriptions-Data Layout Detail

Description	Field Length	Format	Equipment Type
1) AAR Equipment Type Code	4	A	All

Alphanumeric, report the Equipment Type Code (see Exhibit D, Section IX) that corresponds to the car's Mechanical Designation and special attributes.

For articulated/multi-units, when the Equipment Type Code requires a load limit (Data No. 61), the Equipment Type Code must correspond to the total load limit of the unit.

Note: For reporting articulated/multi-units, see Section VII.

2) Cubic Feet Capacity-Actual	5	N	All
-------------------------------	---	---	-----

Numeric actual, i.e., drawing dimension, inside volume of car in cubic feet—end to end, side to side, and from floor to carline.

• Box: Minimum 02000 to 11000 Maximum

Note: If automobile box cars equipped with loading racks and can be loaded with other commodities, report a cubic capacity reduced the amount corresponding to the overall depth of the racks when raised in a stored position against roof of car.)

Gondola, Converted Hopper & Hopper: Minimum

00400 to 08500 Maximum

Note: For covered hoppers this field must agree with Equipment Type Code.)

• Stock: Minimum 01000 to 10000 Maximum

• Refrigerator: Minimum 01400 to 06700 Maximum

Note: For ARTICULATED/MULTI-UNIT SETS, report the sum of the units' cubic capacity. If total cubic capacity of the units is greater than 99999, report 99999. (For ARTICULATION see Section VII).

3) Zeros (Formerly UM	ILER Nominal Capacity)	3	N	All
Note: Report zeros. If blanks are reported they will be output as zeros.				

4) Tare Weight (00) 4 N All

Do NOT report an average tare weight for car series (except advance registration).

Numeric, the actual light weight (tare) in hundreds of pounds for each car. If ARTICULATED, report in hundreds of pounds the sum of the lightweight, for the total number of units of the consist. Rounding instructions, e.g., actual 17550 report as 0175; actual 17551 report as 0176.

Note: When reporting new cars (except advance registration) and cars that have been reweighed, the Weighing Road (Data No. 46) and Weighing Date (Data No, 47) must be reported.

• Box: Minimum 0160 to 1600 Maximum

• Gondola: Minimum 0300 to 1100 Maximum

• Covered Hopper and Hopper: Minimum 0230 to 1200

Maximum

Stock: Minimum 0300 to 1200 Maximum

• Refrigerator: Minimum 0160 to 1400 Maximum



Description	Field Length	Format	Equipment Type
5) Outside Dimensions—Length	5	N	All

Numeric distance over pulling faces of couplers in normal positions. For ARTICULATED/MULTI-UNIT sets report the maximum coupled length of the set. (For ARTICULATION see Section VII). *- Must be between 2 and 16 feet greater than inside length. Feet in Pos. 20-22, inches in Pos. 23-24. Round fraction to the higher inch, e.g., 05 1/4" = 06.

Minimum 03000 to 09811 Maximum

ondola:

Exception: GT ore jenny (Equipment Type Code J_00)

overed Hopper and Hopper:

Exception: HMA ore jenny (Equipment Type Code K_8_):

Minimum 02500 to 09500 Maximum

Minimum 02400 to 05111 Maximum

Minimum 02000 to 08011 Maximum

Minimum 02000 to 05111 Maximum

S

tock (A_5_):

Minimum 03800 to 09611 Maximum

efrigerator: Minimum 03000 to 09811 Maximum

- **Note 1:** Articulated/Multi-Unit sets in excess of 1,000 feet, report 99911.
- **Note2:** Cars having a Gross Rail Load (GRL) of 286,000 lbs. must have minimum outside length greater than 41' 11".
- **Note 3:** The edit criteria for Articulated/Multi-Unit sets for the outside length is equal to or greater than the number of articulated units x the minimum edit parameter for the equipment type. Ex: $Box-5 \times 03000 = 15000$.

	6) Outside Dimensions/Upper Eaves Width	4	N	All
--	---	---	---	-----

Numeric, measurement over top of eaves at side of car.

Must: (1) not exceed the outside extreme width, (2) not be greater than lower eaves width if lower eaves width is reported, (3) agree relationally with height from rail to upper eaves for clearance code reported (See Exhibit F, Section IX to cross check these two fields). Feet in Pos. 37-38, inches in Pos. 39-40. Round fraction to the higher inch, e.g., 05 \(\frac{1}{4} \) " = 06.

If clearance is A	Minimum—04 00 to Maximum—10 10
If clearance is B	Minimum—04 00 to Maximum—10 08
If clearance is C	Minimum—04 00 to Maximum—10 08
If clearance is E	Minimum—04 00 to Maximum—10 08
If clearance is F	Minimum—04 00 to Maximum—10 08
If clearance exceeds plates B, C, E, F (Code G)	Minimum—04 00 to Maximum—10 11

For ARTICULATED/MULTI-UNIT SETS, report the dimension of the largest UNIT in the set. (For ARTICULATION see Section VII).



Description	Field Length	Format	Equipment Type
7) Upper Eaves—Height	4	N	All

Numeric, measurement is from rail to top of eaves at side of car.

Must: (1) not exceed extreme height, (2) not be less than the lower eaves height, if lower eaves height is reported, (3) agree relationally with upper eaves width for clearance code reported (See Exhibit F, Section IX to cross check these two fields). Feet in Pos. 41-42, inches in Pos. 43-44. Round fraction to the higher inch, e.g., $05 \frac{1}{4}$ " = 06.

• Box, Stock, Refrigerator:

If clearance is A	Minimum—08 00 to Maximum—15 01
If clearance is B	Minimum—08 00 to Maximum—15 01
If clearance is C	Minimum—08 00 to Maximum—15 06
If clearance is E	Minimum—08 00 to Maximum—15 09
If clearance is F	Minimum—08 00 to Maximum—17 00
If clearance exceeds plates B, C, E, F (Code G)	Minimum—08 00 to Maximum—17 11

• Gondola, Covered Hopper & Hopper:

Gondold, Covered Hopper & Hopper.	
If clearance is A	Minimum—02 00 to Maximum—15 01
If clearance is B	Minimum—02 00 to Maximum—15 01
If clearance is C	Minimum—02 00 to Maximum—15 06
If clearance is E	Minimum—02 00 to Maximum—15 09
If clearance is F	Minimum—02 00 to Maximum—17 00
If clearance exceeds plates B, C, E, F (Code G)	Minimum—02 00 to Maximum—17 11

For ARTICULATED/MULTI-UNIT SETS, report the dimension of the largest UNIT in the set. (For ARTICULATION see Section VII).

8) Outside Dimensions-Extreme Height	4	N	All	
--------------------------------------	---	---	-----	--

Numeric, height from top of rail to extreme projection height, Feet in Pos. 33-34, inches in Pos. 35-36. Round fraction to the higher inch, e.g., $05 \frac{1}{4}$ " = 06.

If clearance is B	Minimum—02 00 to Maximum—15 01
If clearance is C	Minimum—02 00 to Maximum—15 06
If clearance is E	Minimum—02 00 to Maximum—15 09
If clearance is F	Minimum—02 00 to Maximum—17 00
If clearance exceeds plates B, C, E, F (Code G)	Minimum—02 00 to Maximum—18 01

For ARTICULATED/MULTI-UNIT SETS, report the dimension of the largest UNIT in the set. (For ARTICULATION see Section VII).



Description	Field Length	Format	Equipment Type
9) Bearing & Brake Shoe Type	1	A	All

Alphabetic code indicating the type of journal bearings and brake shoes.

- (A) Plain bearings and composition brake shoes
- (B) Roller bearings and composition brake shoes
- (C) Plain bearings and cast iron brake shoes
- (D) Roller bearings and cast iron brake shoes
- (E) Roller bearings, composition brake shoes and constant contact side bearings
- (F) Roller bearings, cast iron brake shoes and constant contact side bearings
- (G) Roller bearings, composition brake shoes and empty/load brake system
- (H) Roller bearings, composition brake shoes, constant contact side bearings and empty/load brake system
- (I) Roller bearings, cast iron brake shoes and empty/load brake system
- (J) Roller bearings, cast iron brake shoes, constant contact side bearings and empty/load brake system
- (K) Roller bearings, composition brake shoes and designed for high speed train operations
- (L) Roller bearings, composition brake shoes, empty/load brake system and designed for high speed train operations
- **Note 1:** Cars having plain bearing codes A or C will be edited to ensure compliance with AAR interchange Rules. The code A or C may be present in the record if the transportation codes are equal to XJ.
- **Note 2:** Cars built/rebuilt on 1/1/1993 and subsequent with bearing codes A or C reported will be flagged in error.

10) Axles	1	A	All
-----------	---	---	-----

Report the applicable alphanumeric code indicating the number of axles per car.

Note 1: Mandatory for cars with 286,000 - pound total weight on rail.

Note 2: For ARTICULATED/MULTI-UNIT SETS, axles reported must be equal to or greater than: (2 x nbr. artic. Units) + 2.

Uni	t A	Un	it D	Uni	it C	Uni	t B
2	1	1	1	1	1	1	2

(For ARTICULATION see Section VII).

Axle Code	Axles per Car						
2	2	C	13	K	21	S	29
4	4	D	14	L	22	T	30
6	6	E	15	M	23	U	31
8	8	F	16	N	24	V	32
9	9	G	17	O	25	W	33
0	10	Н	18	P	26	X	34
A	11	I	19	Q	27	Y	35
В	12	J	20	R	28	Z	36 or more



Description	Field Length	Format	Equipment Type
11) Draft Gear/Coupler	2	N	All

Numeric, report the code indicating the type of draft gear and coupler.

- 55 Solid drawbar on both ends.
- Articulated connector at intermediate connection.
- 57 Standard Draft Gear with solid drawbar rotary at the other end.
- Solid drawbar one end with solid drawbar rotary at the other end.
- 59 Solid drawbar one end with draft gear rotary other end.
- Solid drawbar one end E, F or E/F coupler.
- Standard Draft Gear (24-5/8" pocket) with E, F or E/F bottom shelf coupler.
- 67 Hydraulic Draft Gear (3.25" to 6" stroke) with E, F or E/F bottom shelf coupler.
- Standard Draft Gear (24-5/8" pocket) with E, F or E/F double (top and bottom) shelf coupler.
- Hydraulic Draft Gear (3.25" to 6" stroke) with E, F or E/F double (top and bottom) shelf coupler.
- Standard Draft Gear (24-5/8" pocket) with E or E/F coupler.
- Hydraulic Draft Gear (3.25" to 6" stroke) with E or E/F coupler.
- Hydraulic Draft Gear (3.25" to 6" stroke) with single rotary coupler at the B end.
- 95 Standard Draft Gear (24-5/8" pocket) with single rotary coupler at the B end.
- 96 Standard Draft Gear (24-5/8" pocket) with two rotary couplers.
- 97 Hydraulic Draft Gear (3.25" to 6" stroke) with two rotary couplers.
- 98 Hydraulic Draft Gear (3.25" to 6" stroke) with one rotary coupler at the A end.
- 99 Standard Draft Gear (24-5/8" pocket) with one rotary coupler at the A end.

Car equipped with sliding center sills or cushioned draft gear, report the inches of travel from normal position to maximum position to maximum extension for one end of car.

Inches of Travel Minimum 05 to 36 Maximum

- **Note 1:** Equipment with rotary couplers, codes 57 through 59 and 95 through 99 must have the codes FROTARY or EROTARY reported accordingly in Coupler A-End and Coupler B-End (Data Nos. 41 and 42).
- Note 2: See Exhibit L, Relational Fields, Section IX.

AAR Equipment Type

The following 18 pages have been extracted from the UMLER Specification Manual and the UMLER Data Specification Manual. The entire set of UMLER specification manuals are available on the Railinc.com web site.

https://www.railinc.com/rportal/alf_docs/UmlerReference/UmlerDataSpecs.pdf



U.S. Census Bureau

Census Bureau Regions and Divisions with State FIPS Codes

Region I: Northeast

Division I: New England

Connecticut (09)
Maine (23)
Massachusetts (25)
New Hampshire (33)
Rhode Island (44)
Vermont (50)

Division 2: Middle Atlantic

New Jersey (34) New York (36) Pennsylvania (42)

Region 2: Midwest*

Division 3: East North Central

Indiana (18) Illinois (17) Michigan (26) Ohio (39) Wisconsin (55)

Division 4: West North Central

Iowa (19) Kansas (20) Minnesota (27) Missouri (29)

Nebraska (31) North Dakota (38) South Dakota (46)

Region 3: South

Division 5: South Atlantic

Delaware (10)
District of Columbia (11)
Florida (12)
Georgia (13)
Maryland (24)
North Carolina (37)
South Carolina (45)
Virginia (51)
West Virginia (54)

Division 6: East South Central

Alabama (01) Kentucky (21) Mississippi (28) Tennessee (47)

Division 7: West South Central

Arkansas (05) Louisiana (22) Oklahoma (40) Texas (48)

Region 4: West

Division 8: Mountain

 Arizona (04)
 Montana (30)

 Colorado (08)
 Utah (49)

 Idaho (16)
 Nevada (32)

 New Mexico (35)
 Wyoming (56)

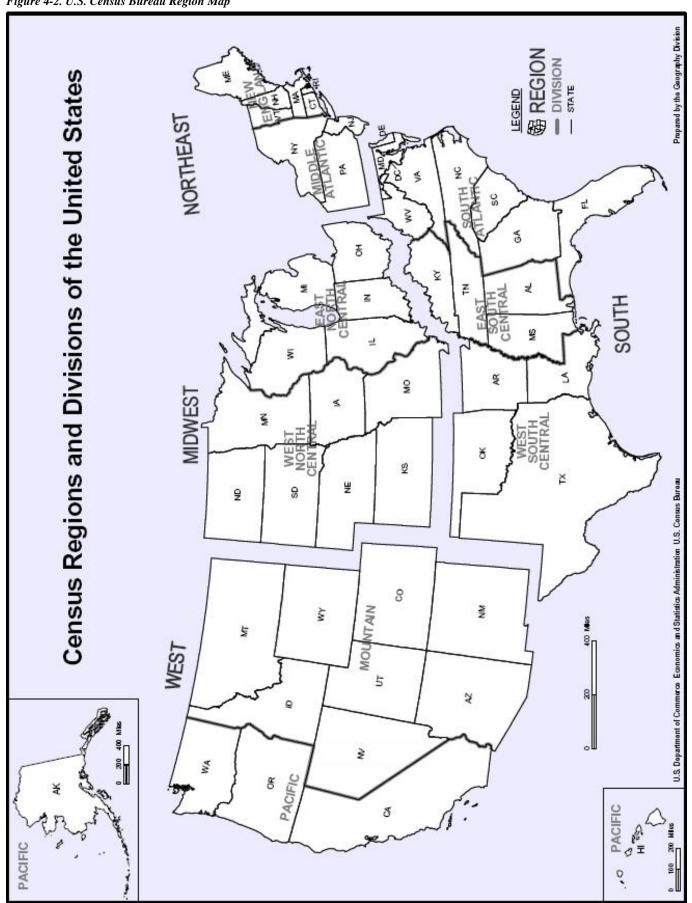
Division 9: Pacific

Alaska (02) California (06) Hawaii (15) Oregon (41) Washington (53)

*Prior to June 1984, the Midwest Region was designated as the North Central Region.



Figure 4-2. U.S. Census Bureau Region Map





CS54 Group Codes

- 1. Railroads in the *Weekly Railroad Traffic* report originated approximately 89 percent of U.S. freight carloads, and 98 percent of intermodal units, during 2006. When the U.S. operations of the Canadian railroads are included, the figures increase to 96 percent and 100 percent. The Canadian railroads in the Weekly Railroad Traffic report accounted for 91 percent of Canadian traffic in 2002.
- 2. U.S Class I railroads are those earning revenues of at least 359.6 million in 2007, as defined bt the Surface Transportation Board.
- 3. Individual week comparisons to the prior year are made to the week which ended 52 weeks earlier.
- 4. Revisions to the traffic data may be submitted by reporting railroads through the end of the following calendar year. When a railroad is unable to submit its traffic figures for the current week, the AAR repeats the figures from the prior year. These figures are replaced with carrier-reported figures as soon as possible, and cumulative figures and weekly data for the previous year incorporate these changes.
- 5. The following commodity groups are used for reporting carload traffic in Part A:

1.	Grain	STCC 0113 and 01144—includes grains (wheat, corn, oats, sorghum, etc.) and soybeans.
2.	Farm Products, Ex.	STCC 01, except 0113 and 01144—includes all farm products except grains and
	Grain	soybeans.
3.	Metallic Ores	STCC 10—includes all metallic ores, such as iron, copper, lead, zinc, gold, silver,
		bauxite or aluminum, manganese, tungsten, and chromium ores.
4.	Coal	STCC 11—includes anthracite, bituminous, and lignite coal.
5.	Crushed Stone, Sand and Gravel	STCC 142 and 144—includes crushed or broken stone or riprap and sand or gravel.
6.	Nonmetallic Minerals	STCC 14, except 142 and 144—includes nonmetallic minerals (clay, phosphate rock,
		rock salt, etc.), except fuel, and crushed stone, sand and gravel.
7.	Grain Mill Products	STCC 204 and 20923—includes flour, prepared feed, cereal preparations, milled rice,
		wet corn milling or sorghum products, soybean cake, and other milled grains.
8.	Food and Kindred	STCC 20, except 204 and 20923—includes all food and feed products, except grain mill
	Products	products.
9.	Primary Forest	STCC 241—includes primary forest or wood raw materials, except sawmill products.
	Products	
10.	Lumber and Wood	STCC 24, except 241—includes all lumber and wood products, except furniture, and
	Products	primary forest products.
11.	Pulp, Paper, and Allied	STCC 26—includes all products from pulp mills, paper, paperboard or fiberboard,
	Products	containers or boxes, and building paper or board.
12.	Chemicals	STCC 28 and 49—includes all chemicals and allied products, and hazardous materials.
13.	Petroleum Products	STCC 291—includes all products of petroleum refining, such as gasoline, jet or high volatile fuels, kerosene, distillate fuel oil, lubricating oils and greases, asphalt pitches or tars, residual fuel oils, and liquefied gases.
14.	Stone, Clay and Glass	STCC 32—includes all types of glass products, hydraulic cement, structural clay
	Products	products, pottery or related products, concrete, gypsum or plaster products, cut stone or
		stone products, and abrasives or asbestos products.
15.	Coke	STCC 29911, 29913 and 29914—includes coal or coke briquettes, petroleum coke, and
		coke produced from coal.
16.	Metals and Products	STCC 33 and 34—includes primary metal products, including galvanized, and fabricated metal products, except ordnance materials, machinery and transportation equipment.
17.	Motor Vehicles and	STCC 371—includes motor vehicles, passenger car bodies, motor bus or truck bodies,
	Equipment	motor vehicle parts and accessories, and truck trailers.
18.	Waste and Scrap	STCC 40 and 48—includes all waste and scrap materials and hazardous wastes.
	Materials	
19.	All Other Carloads	All carload and less than carload traffic not identified above, excluding intermodal
		traffic.



Appendix A

THE CARLOAD WAYBILL STATISTICS: USEFULNESS FOR ECONOMIC ANALYSIS*



INTRODUCTION

In recent years, before major reductions in governmental economic regulation of the railroad and motor carrier industries, a wide variety of transportation-related data bases were publicly available. These data bases encompassed annual reports, traffic flow samples, financial reports, equipment utilization studies and many other types of data and analyses generated from the government mandated data provided by private sector firms. The combination of deregulation, governmental budget cuts, and the Federal Paperwork Reduction Act of 1980 have reduced or eliminated the availability of the timely and expansive data bases which prevailed before 1980. For example, the Commodity Transportation Survey of the 1977 Census of Transportation was not fully redone until the 1993 Commodity Flow Survey. Concurrently, 1980 marked the last year where the inland water carriers and non-class I railroads were required to file annual reports with the Interstate Commerce Commission (ICC)¹. Publications by private sector firms such as TRINCS and Transportation Facts and Trends have either been reduced in scope or eliminated due, in part, to a lack of information. With the advent of deregulation, collection of data for many regulatory purposes was no longer necessary. Although in recent years the government has generally reduced data reporting requirements, the railroad Waybill Sample has actually been expanded. Beginning in mid-1981, the railroad industry, in return for the ability to provide this traffic sample on computer tape, was required to provide additional information.

The history of the Waybill Sample dates to the late 1800's, when data for specific shippers' freight movements were collected and analyzed for proceedings before the ICC. The first all commodity annual Waybill Sample was conducted in 1939, but it was not until 1946 that the continuous sample was initiated. Since that time, the continuous sample has undergone significant changes in submission methods and sampling rates. Although generally referred to as the "one percent" Waybill Sample, the overall sampling rate today is close to three percent.³

Waybill data have been used by shippers, consultants, railroads, and various federal and state governmental agencies in a wide array of cases before the ICC (now the STB), state regulatory bodies, and the courts. Aside from these judicial or regulatory uses, the Waybill Sample is utilized as a tool for market research and analysis. The Waybill is also used in the annual calculation of the statutorily-mandated Cost Recovery Percentage⁴ and as the basis for the Productivity Adjustment Factor for the Rail Cost Adjustment Factor.⁵ In addition, the Waybill has been used to: develop the multi-level (auto flatcar) reload program, perform market-share analyses, equipment utilization studies, car cycle analyses, and hazardous material flow and risk cost assessment as well as to evaluate other rail data bases such as the TeleRail Automated Information Network (TRAIN II) and the Freight Commodity Statistics (FCS).

While the STB provides a precise set of instructions for the sampling and reporting of the Waybill Sample, there exists a flexibility in the billing methods authorized in the Official Railway Accounting Rules which can produce subtle nuances in the sample data. One example is the rebilling of interline received or bridge traffic as local traffic. This rebilling tends to understate the actual length of haul for the movement. Unless these nuances in the Waybill Sample are fully understood, the use of these data and the ensuing conclusions from their analysis may be flawed. The remainder of this paper addresses several major waybill data concepts which, in some recent applications, appear to have been discounted or ignored, and provides guidelines for their interpretation.

MAJOR WAYBILL ISSUES

Waybill Sampling Rate

While intended to be a "one percent" sample, in reality the Waybill Sample was closer to an 0.7 to 0.9 percent sample of waybills during the years 1946 to 1980 (see Table 1). Since adoption of Ex Parte No. 385 dual sampling procedures in 1981, the exact sampling rate has been a function not only of the waybill



submission method used, but also the billing method chosen by the railroad. If the railroad chose the "hardcopy" method of reporting, the sampling rate would range between one and twenty percent. If the railroad chose the Machine-Readable-Input (MRI) submission method, the sampling rate would vary between 2.5 and 50 percent.

The billing method is also a determinant of sample size. As a railroad may bill local (or rebill interline received) multiple car movements as a series of single car moves, the sampling rate may be reduced. The reduction in the sampling rate will have no impact upon the quality of the population estimate, since the exact sampling rate for each record (population of the stratum from which the sample was drawn, divided by the sample count) is used. If the road, by virtue of its billing procedures, increases the population of a stratum, a larger sample will be drawn. Nevertheless, the proper population estimate can still be computed. Single car billing of multiple carload movements may alter calculated individual Waybill movement costs (as these single-car waybills will not receive multiple car costing adjustments).

While the "hardcopy" Waybill Sample is heavily comprised of single car waybills which produce a sampling rate of a little over 1.1 percent, the MRI roads collectively report a sample of nearly 3 percent (see Tables 2 and 3). As the percentage of MRI waybills increases, the overall Waybill sampling rate also increases.

Hardcopy to MRI conversion has had several positive effects upon the Waybill Sample, aside from the reduction in reporting costs borne by the railroad industry. Generally speaking, MRI waybills are more error free due to internal editing of the data by the railroads before the sample is submitted to the STB. Another effect of this MRI conversion has been a denser and more representative sample. In addition, the number of waybills in each year's sample was increased, due mainly to the more intensive sampling rates of the MRI waybills. During the period 1980 to 1995, the Waybill Sample size increased by nearly 175 percent, to over 495,000 waybills. Concurrently, the incidence of multiple car waybill reporting grew dramatically (see Figure 1).

The impact of the improved sample is also evident in the Waybill-to-FCS comparison. While the Waybill had fallen short in the past, it now exceeds the FCS total car loading and tonnage figures by a logical magnitude (see Figure 2). Due to this historical shortcoming, it was common practice to expand the 1972 to 1980 Samples by first multiplying them by 100 (the theoretical inverse of the "1 percent" Waybill sampling rate) and then create a second "FCS expansion" factor by comparing the expanded car loading, tonnage, and revenue figures from the Sample with those reported in the FCS data base by the Class I carriers. With the introduction of the MRI Sample, calculation of the FCS expansion factor was no longer necessary.

Another benefit of the new sampling methodology was the inclusion of data on each observation in the Sample which enables calculation of the exact sampling rate for each waybill movement. Comparison of the population count (from which the Sample was chosen) and the total number of records in each strata enable the user of the Sample to calculate the specific sampling rate rather than using the theoretical sampling rate which might lead to non-sampling bias when investigating small subsamples of the data.

Multiple Car Reporting

As illustrated in Figure 1, multiple car movements were often reported on a "per car" basis prior to imposition of Ex Parte 385. This was due to the ICC's desire to obtain data (during the period of extensive railroad regulation) on a prorated per-car basis to more easily facilitate regulatory oversight. Prior to 1980, it was uncommon for two or more cars to be shown as billed on the one waybill in the Sample. Consequently, due to the changes in sampling methodology explained here and in the previous section, Sample data from 1972 through 1980 are not strictly comparable, in regards to shipment sizes, with data collected after 1981 under Ex Parte 385.



Reported Revenues

The ICC states: "The Waybill Sample is a source of reliable and comprehensive information on rail carload freight traffic flows and characteristics." Although the Sample is employed in a variety of planning studies, regulatory oversight is the prime purpose behind its collection. Both the Cost Recovery Percentage, required under Section 202 of the Staggers Act, and the output measure employed in the productivity adjustment to the Rail Cost Adjustment Factor, required under Ex Parte 290, are calculated from the Sample.

Within regulatory proceedings, while the ICC and STB have repeatedly allowed access to confidential Sample data, they have made it clear that the data's confidentiality must be maintained. While the ICC established a "Public Use" file, a truncated version of the Master Waybill Sample that excludes fields showing railroad, detailed equipment ownership, and detailed geographic information, they reaffirmed the necessity to retain any and all information which is confidential. Been focused on railroad rate changes. In many of these analyses, revenue data from the STB's Waybill Sample have been employed. While significant changes occurred in the Sample in 1986 with respect to the reported revenue field, these events have not been generally reflected in recent literature. 9

In response to railroad industry concerns regarding the potential release of sensitive contract rate information at a time when the ICC desired continued accuracy in revenue related data, the ICC altered its method of contract revenue data collection. Beginning with the 1986 Sample, railroads were allowed to disguise their contract revenues through factoring them by a scalar value at the three digit STCC level. Carriers employing this contract revenue masking technique provide the STB with a table indicating that all waybills with a "calculated rate flag" have their revenues scaled up or down by the table factor corresponding to the waybill three digit STCC.

These contract revenue factor tables are highly confidential -- known only between the reporting railroad and the STB. Moreover, these data are utilized by the STB only for internal analyses. These factored values are never provided to the Sample contractor and are not reflected in reported revenues in either the Master or Public Use files. While carriers are not required to universally employ the contract confidentiality factor, it has been estimated that about two-thirds of all waybills in the Sample make use of this confidentiality mechanism. Hence, failure to understand the nature of revenues reported in the Sample may lead to erroneous conclusions.

In essence, the calculated rate flag method of data security allows railroads to mask contract revenues, while allowing the STB to internally utilize the most accurate contract rate data available in its calculation of the Cost Recovery Percentage and the Productivity Adjustment Factor to the Rail Cost Adjustment Factor. As a result, and based on one author's experience in working with railroads on reported revenues for contract traffic, revenue data derived from Sample files since 1986 are generally overstated due to use of this confidentiality mechanism. Coupled with rounded mileages, revenue per ton-mile figures for the period 1986 to date are not strictly comparable with those obtained from the period 1982-1985.¹¹

Reported revenues can lead to serious shortcomings in analyses that process individual waybill records, as in shipment specific mode-choice models. As shown in Table 4, nearly identical movements of rail grain traffic can show very different implied rates. In the single-line, unit-train sample records of STCC 01137 from Oklahoma City BEA to Houston BEA shown in the table, revenues per car mile range from over \$3.00 to less than 10 cents. 12 The wide range of revenues for this traffic cannot be explained away by possibilities of differences in cost structures across railroads carrying the traffic, private car ownership for some of the moves, rate seasonality, or additional services performed for some of the moves -- the lower range revenues are not sufficient to cover crew, locomotive, and fuel costs. Although the movements shown in the table were selected from the Public Use File, freight revenue and carloads values from this version of the sample are identical to those of the corresponding records in the Master File. Only the



short-line rail distance differs across the two files - the Public Use File rounds to the nearest 10 miles while the Master File rounds to the nearest mile.

Mode-choice models that include freight rates as a factor affecting the choice, and use individual waybill record reported revenues as a rate proxy for the rail shipment, may get unrealistic results in mode selection, especially when the alternative mode's rate is calculated by formula. In models where that is the case, rail rates for the records described above would have the variability described above, while the alternative mode rate, calculated by formula, would have little or no variability.

One such mode-choice model is the Truck-Rail, Rail-Truck Diversion Model developed by Transmode Consultants, Inc. for the U.S. Department of Transportation (USDOT). This model can be used to estimate diversion from rail to truck using waybill sample records as inputs. As originally developed, the model estimates diversion by reading in selected fields from the Waybill Sample, selecting a rail rate proxy (reported revenue for carload traffic, calculated by a rate algorithm for intermodal), computing a truck rate proxy for the shipment, and computing both rail and truck non-transport logistics cost for each mode are calculated as the sum of the freight charges and the non-transport logistics cost. The mode with the lowest total logistics cost is chosen as the winning mode.

The 1994 users manual for this model suggests ways to calibrate the model if there is diversion in the base case, that is, if traffic diverts to truck under existing truck costs. The suggestions, however deal only with the rail movements that appear over-priced to the point of diverting, not recognizing that there is also a rate problem with the under-priced traffic which was retained in the base case. The failure to adjust rates on the under-priced traffic along with the over-priced traffic could lead to scenario results that under-state diversion. Since its original development, USDOT has recognized that revenues on some traffic are understated and has calibrated the model to account for understated revenues on those waybill records as well as the original calibration for records with overstated revenues.

Billed Versus Actual Weight

Freight weight statistics from the Waybill are based on billed rather than actual lading weights. Carloads may be weighed for a variety of reasons: for example, to ensure that minimum tariff weights are met, that equipment is not overloaded, and that the shipper receives a full load. However, in an increasing number of cases, weighing today is not required as other methods (i.e., shipment conditions) are available to ensure the requirements for proper rate application have been made. Consequently, the STB has not required that actual weights be provided on all waybills as mandatory. While the absolute incidence of reporting actual weights fell from 23.9 percent of the waybills in the 1984 Sample to 17.4 percent in the 1994 Sample, the number of useable responses actually fell to slightly less than 14 percent of the 1994 Sample. While the overall difference between billed and actual weights may be small, there does exist statistically significant variation among many individual commodities (see Table 5). Consequently, the use of billed weights in certain types of waybill analysis can lead to biased conclusions for a variety of reasons. For one, tariff weight structures may change without a corresponding alteration in actual weight.

What is at issue is the degree to which Waybill Sample data may be utilized and still accurately reflect aggregate industry-wide activity. While it is clear that differences between actual and billed weight are minor, it is unwise to extrapolate weight related calculations to multiple decimal point levels of precision. Overall, failure to recognize issues related to billed versus actual weights may result in analysis measuring changes in billing methods and price application across time rather than the topic originally focused upon.



Freight Mandatory Rule 11

With the cancellation of joint rates and the desire to receive quicker revenue settlements and remain competitive, railroads are increasingly making use of this accounting rule which allows them to rebill deregulated traffic. Apart from the rebill designation on the waybill, these waybills appear to be "local" movements. Use of rebilling can be illustrated in the high portion of waybill movements which appear to originate or terminate in the state of Illinois. Over the years, Illinois appeared to originate and terminate more carloads than the west coast states of California, Oregon, and Washington combined. In actuality, many of these movements involved long-distance traffic which was rebilled in Chicago. However, estimates of true commodity length of haul may be understated. As transcontinental shipments are often billed as two or more separate waybills, the Waybill Sample will not indicate a true representation of mini-bridge movements, although it will provide accurate estimates of import or export traffic.

Freight Mandatory Rule 11 rebilling has the effect of overstating tonnage and units (car loads and intermodal boxes) and understating the length of haul in the Waybill Sample. Each rebilled waybill record in the sample double counts the tonnage and units of the originating waybill. Although the total distance moved by rebilled traffic is captured in full, length-of-haul statistics are understated by showing a single shipment as two, shorter-haul, shipments. Ton-mile statistics from the sample, however, are not affected by rebilled traffic.

In order to determine the extent to which rebilling affects Waybill summary statistics, a methodology for determining what traffic in the sample is rebilled must be devised. To this end, we extended a methodology used by Manalytics, Inc. in a 1991 study on rubber-tired interchange. Preliminary analysis using this methodology indicate that rebilling of intermodal units increased from 351,000 units in 1984 to 1,146,000 in 1994 (see Table 6). Over the same period, rebilled carload tonnage increased from five million tons in 1984 to forty-five million tons in 1994 (see Table 7).

The implications of rebilled traffic in the Waybill Samples must be considered when using them for analyses. For example, preliminary analysis of intermodal traffic from waybill samples for 1984 and 1994 indicates that the number of intermodal units moving 500 miles or less, increased by 1,006,000 units between the two years. After adjusting for apparent rebilling, however, the volume increase in this mileage block falls to 607,000 units. The same analysis shows that before adjusting for rebilling, the number of intermodal units moving 2,500 miles and over, decreased by 42,000 units between 1984 and 1994. When adjusted for rebilling, the data indicate an increase in volume for this mileage block of 273,000 units (see Table 8).

Without recognizing, and adjusting for, an increase in rebilled traffic over time, growth and modal share analyses will be biased, overstating growth and modal share in shorter lengths of haul and in total and understating growth and modal share in longer lengths of haul. (Modal shares measured in boxes or tonnage will be misstated whether classified by length-of-haul or in total. Measured in ton-miles, modal share will be misstated when classified by length-of-haul, but not in total.) Conversely, should railroad billing practices change due to mergers or changes in interline billing agreements and the trend in rebilling reversed, growth for shorter lengths of haul and in total would be understated and growth for longer lengths of haul would be overstated. Analyses that do not address the issue of rebilled traffic in the Waybill Sample are likely to lead to erroneous conclusions.

Adjustment for Intermodal Carloadings

Intermodal traffic records captured in the Waybill Sample contain the number of intermodal units (boxes) and the number of cars for the waybills sampled. Because much of intermodal traffic is billed at single unit prices, some 90 percent of the intermodal records in the 1992 Sample were one box/one car combinations, even where the car contained multiple platforms. Because of the one-to-one box-to-car



billing demographics of intermodal traffic, the Waybill Sample overstates the number of intermodal cars moved during the sample period. Given the high incidence of one box/one car billing for intermodal traffic, analysis of the Waybill Sample to determine intermodal car utilization or intermodal car costing will be inaccurate. In order to address the overstatement of intermodal cars in the sample, a logical adjustment should be made for restating the number of intermodal cars in the sample before analysis is undertaken.

One methodology to adjust the number of intermodal cars in the sample was developed as part of a long term planning project for the Association of American Railroad's Research and Test Department. This methodology, applied to the 1992 Waybill Sample, adjusted the number of intermodal carloads by using the Universal Machine Language Equipment Register (UMLER) car-type in the Waybill record and applying the number of platforms from the UMLER Specification Manual. The number of cars on the waybill were adjusted to reflect the assignment of boxes to platforms rather than to cars. The adjustment assumed a platform utilization factor provided by the Research and Test Department and was applied only to the one box/one car intermodal records from the sample. The number of platforms assigned to each intermodal car was based on the UMLER car-type specification of the waybill record. For records with UMLER car-type 'P' (conventional intermodal cars) or 'Q' (lighter weight, low profile intermodal cars) showing more than one platform, an 80 percent platform utilization rate was assumed. Records with UMLER car-type 'S' (double stack cars) were assigned an 88 percent platform utilization rate.

The effect of the adjustment methodology was to reduce 'P' cars in the Sample by 30 percent, 'Q' cars by 60 percent and 'S' cars by 70 percent. ¹⁷ Overall, intermodal carloads in the Sample were reduced by 43 percent. With the adjustment, statistics for number of boxes per car went from 1.07 to 1.53 for UMLER 'P' cars, from 1.01 to 2.53 for UMLER 'O' cars and from 1.34 to 4.54 for UMLER 'S' cars (see table 9).

To test the validity of the adjustment process, sample data for unadjusted and adjusted car-miles were compared with data reported in railroad 1992 R-1 reports to the ICC. Table 10 shows how the intermodal car count adjustment affected the number of carloads in the sample and how the adjusted numbers compare with data reported in the R-1 annual reports. Before adjustment, intermodal car-miles accounted for 42 percent of total car-miles in the sample. After adjustment, intermodal car-miles accounted for 28 percent of total car-miles. The percentage of intermodal car-miles reported by Class I railroads in R-1 annual reports to the ICC for 1992 was 26 percent of total car-miles.

CONCLUSIONS

Collected for regulatory purposes by the ICC (now the STB), the Carload Waybill Sample receives broad application of use in rate cases, development of costing systems, productivity studies, market dominance and merger studies, and deregulatory evaluations. In addition, the sample is often used as a tool for studies of rail traffic demographics. Due to flexibility in billing methods and reporting procedures for contract rates, results of these secondary type of analyses can be misleading if the analyst does not recognize the effects that reporting procedures may have on the data integrity of the fields being analyzed.

Waybill samples have been collected for nearly a century. Since 1946, a continuous sample of all carload traffic has been taken on an annual basis. Beginning in 1981, the Waybill sampling methodology was modified to improve the sample's quality with respect to the regulatory purposes for which it is collected. In addition to providing more expansive and higher quality data, the improvements from Ex Parte No. 385 allowed both the rail industry and the ICC (and STB) to reduce costs associated with this data collection process.

Although the Waybill Sample contains a plethora of rail demographic data, care must exercised in its use beyond the primary reason for its collection. When properly interpreted, the data can be helpful in detailing the current rail industry and general trends in the industry when compared across years.¹⁸



However, due to variations in billing and submission methods which may occur across years, studies requiring extreme precision and consistency, such as those related to productivity analyses, do not lend themselves to use of the Waybill Statistics. Common areas of misunderstanding in applying the sample to analyses include: the effects of calculated rate flag reporting on freight revenue analysis; the effects of Freight Mandatory Rule 11 rebilling on volume and flow analyses; and the effects of intermodal billing practices on carload volumes of intermodal traffic.

TABLE 1
ESTIMATED CARLOAD WAYBILL SAMPLING RATES

YEAR	SAMPLING RATE (In Percent)
1972 - 1980	0.72 - 0.90
1981	1.8
1982	2.3
1983	2.46
1984	2.81
1985	2.88
1986	2.95
1987	2.93
1988	2.91
1989	2.95
1990	2.95
1991	2.94
1992	2.92
1993	2.90
1994	2.83

Source: STB Waybill Samples for Involved Years.

HARDCOPY SAMPLING STRATA

TABLE 2

NUMBER OF			
CARLOADS	ENDING	SAMPLING	SAMPLE
LISTED ON THE	WAYBILL SERIAL	RATE	PERCENT
WAYBILL	NUMBER		
1 - 5	01 or just "1"	1 of 100	1.0%
6 - 25	1	1 of 10	10.0%
26 or greater	1 or 7	1 of 5	20.0%

Source: Hardcopy Sample submission (OPAD-1) form.



TABLE 3
MRI SAMPLING STRATA

# OF CARLOADS ON WAYBILL	SAMPLING RATE	SAMPLE PERCENT
1 - 2	1 in 40 waybills	2.50%
3 - 15	1 in 12 waybills	8.33%
16 - 60	1 in 4 waybills	25.0%
60 - 100	1 in 3 waybills	33.3%
101 and greater	1 in 2 waybills	50.0%

Source: MRI Sample submission (OPAD-2) form.

TABLE 4

1988 UNIT TRAIN RECORDS (50+ CARLOADS) OF STCC 01137 630 Mile Movement From Oklahoma City BEA To Houston BEA

			Revenue
Freight		Tons Per	Per
Revenue	Carloads	Car	Carmile
\$ 257,656	120	100	\$ 3.41
\$ 257,410	120	100	\$ 3.40
\$ 175,308	120	95	\$ 2.32
\$ 82,127	65	100	\$ 2.01
			 62.00: 1
24 records with	h revenue per carmile		
\$ 135,571	120	100	\$ 1.79
	120	100	\$ 1.79
\$ 129,602 \$ 127,910	120	100	\$ 1.71
\$ 127,910	120	100	\$ 1.69
\$ 127,830 \$ 123,029	119	100	\$ 1.69 \$ 1.64
	120		
\$ 123,428	120	100 100	\$ 1.63
\$ 121,729			\$ 1.61
\$ 113,673	120	100	\$ 1.50
\$ 106,517	120	100	\$ 1.41
\$ 106,688	120	100	\$ 1.41
\$ 109,479	124	100	\$ 1.40
\$ 105,718	120	100	\$ 1.40
\$ 105,427	120	100	\$ 1.39
\$ 104,614	120	100	\$ 1.38
\$ 103,863	120	100	\$ 1.37
\$ 96,334	120	95	\$ 1.27
\$ 182,948	230	100	\$ 1.26
\$ 93,850	120	100	\$ 1.24
\$ 92,750	120	95	\$ 1.23
\$ 89,535	120	100	\$ 1.18
\$ 84,611	120	100	\$ 1.12
\$ 84,106	120	100	\$ 1.11
\$ 81,470	120	100	\$ 1.08
\$ 57,876	120	100	\$ 0.77
\$ 54,713	120	100	\$ 0.72
\$ 5,579	120	100	\$ 0.07
\$ 1,976 \$ 0	120	100	\$ 0.03
\$ 0	120	100	\$ 0.00

Source: 1988 ICC Public Use Wavbill Sample



TABLE 5
BILLED VERSUS ACTUAL TONNAGE PER CARLOAD TERMINATED

STC CODE	ACTUAL WEIGHT (1984)	BILLED WEIGHT (1984)	SIGNIFICANT DIFFERENCE (1984)	ACTUAL WEIGHT (1994)	BILLED WEIGHT (1994)	SIGNIFICANT DIFFERENCE (1994)
01	82.24	83.36	0.05	67.13	73.39	0.01
10	81.60	81.78		74.57	76.37	0.01
11	91.44	92.43	0.01	93.87	99.76	0.01
13	59.08	59.08		48.94	82.30	0.01
14	88.32	90.08	0.01	83.05	88.46	0.01
20	57.70	59.33	0.01	58.10	61.52	0.01
24	59.78	64.19	0.01	59.31	69.63	0.01
26	51.13	53.88	0.01	52.32	58.33	0.01
28	79.76	83.09	0.01	79.56	85.38	0.01
29	60.82	68.29	0.01	57.47	70.98	0.01
32	76.75	79.57	0.01	67.79	76.02	0.01
33	74.19	75.09		75.12	78.75	0.01
37	21.51	23.04	0.01	22.88	23.03	
40	57.77	59.43	0.05	60.59	63.06	0.01
42	10.70	10.87		7.69	8.23	0.05
49	69.29	72.72	0.01	55.50	59.90	0.01
ALL	61.00	62.62	0.01	49.34	53.07	0.01

Source: STB Carload Waybill Samples for 1984 and 1994.

WAYBILL SAMPLE INTERMODAL TRAFFIC:

Year	Waybill Sample Total Tonnage	Potential Rebill Tonnage	Rebill Percent of Total	Waybill Sample Total Units	Potential Rebill Units	Rebill Percent of Total
1984	65,709,569	5,884,253	8.95%	4,380,059	350,540	8.00%

TABLE 6

SAMPLE TONNAGE AND UNIT TOTALS - POTENTIAL REBILLED VOLUMES

1986 71,753,167 9,051,980 12.62% 4,865,057 542,094 11.14% 1988 84,867,760 7,771,731 9.16% 5,770,674 531,444 9.21% 1990 92,203,975 7,756,192 8.41% 6,112,315 504,848 8.26% 1992 107,379,069 9,956,560 9.27% 7,207,637 772,039 10.71% 131,588,149 17,395,251 13.22% 8,812,037 13.00% 1,145,686

SOURCE: STB Waybill Sample for selected years.



TABLE 7

WAYBILL SAMPLE CARLOAD TRAFFIC:
SAMPLE TONNAGE AND CAR TOTALS AND POTENTIAL REBILLED VOLUMES

Year	Waybill Sample Total Tonnage	Potential Rebill Tonnage	Rebill Percent of Total	Waybill Sample Total Cars	Potential Rebill Cars	Rebill Percent of Total
1984	1,434,453,461	4,786,593	0.33%	18,189,281	64,297	0.35%
1986	1,405,012,392	18,093,804	1.29%	17,373,740	208,971	1.20%
1988	1,580,679,998	20,799,542	1.32%	19,153,156	238,110	1.24%
1990	1,579,341,368	19,219,260	1.22%	18,896,039	238,516	1.26%
1992	1,543,389,810	26,051,117	1.69%	18,418,596	487,499	2.65%
1994	1,650,150,770	44,518,645	2.70%	19,632,555	761,552	3.88%

SOURCE: STB WAYBILL SAMPLE FOR SELECTED YEARS

TABLE 8

INTERMODAL UNITS BY LENGTH OF HAUL: UNADJUSTED AND ADJUSTED FOR REBILLING

LENGTH OF HAUL BLOCK	UN- ADJUSTE D	REBILL DOUBL E COUNT	LINKE D REBIL	ADJUSTE D	UN- ADJUSTE D	REBILL DOUBLE COUNT (-)	LINKED REBILL (+)	ADJUSTE D	UN- ADJUSTED 1984-1994 CHANGE	ADJUSTED 1984-1994 CHANGE
0-500	634,611	98,560	0	536,051	1,640,812	501,446	3,200	1,142,566	1,006,201	606,515
500-1000	1,377,278	274,540	5,600	1,108,338	2,312,735	790,736	52,960	1,574,959	935,457	466,621
1000-1500	624,747	112,800	44,960	556,907	1,193,780	225,160	176,000	1,144,620	569,033	587,713
1500-2000	387,380	34,400	75,200	428,180	1,220,854	230,230	118,696	1,109,320	833,474	681,140
2000-2500	871,030	152,940	13,600	731,690	2,000,518	465,400	218,166	1,753,284	1,129,488	1,021,594
2500-UP	485,013	27,840	211,180	668,353	443,338	78,400	576,664	941,602	(41,675)	273,249
TOTAL	4,380,059	701,080	350,540	4,029,519	8,812,037	2,291,372	1,145,686	7,666,351	4,431,978	3,636,832

SOURCE: ICC WAYBILL SAMPLE FOR SELECTED YEARS



TABLE 9

INTERMODAL BOXES PER CAR UNADJUSTED CARS AND ADJUSTED CARS

UMLER CARTYPE	INTERMODAL BOXES	UNADJUSTED CARS	UNADJUSTED BOXES PER	ADJUSTED CARS	ADJUSTED BOXES PER
P	4,420,129	4,130,822	1.07	2,893,948	1.53
Q	1,097,246	1,088,202	1.01	433,417	2.53
S	1,681,982	1,255,178	1.34	370,727	4.54
ALL P,Q,S	7,199,357	6,474,202	1.11	3,698,092	1.95

SOURCE: 1992 ICC WAYBILL SAMPLE AND UMLER SPECIFICATION MANUAL

TABLE 10

RAIL CARMILES BY CAR TYPE COMPARISON OF UNADJUSTED WAYBILL WITH ADJUSTED WAYBILL AND ANALYSIS OF CLASS I RAILROADS DATA (in thousands)

CAR TYPE	UN- ADJUSTED WAYBILL SAMPLE CARMILES	% OF TOTAL	ADJUSTED WAYBILL SAMPLE CARMILES	% OF TOTAL	ANALYSIS OF CLASS I's LOADED CARMILES	% OF TOTAL
AUTOFLAT	950,645	4.76%	950,645	5.88%	971,583	7.58%
BOXCAR	1,717,094	8.60%	1,717,094	10.61%	1,644,445	12.83%
G.S. FLAT	11,762	0.06%	11,762	0.07%	15,774	0.12%
GONDOLA	2,206,144	11.05%	2,206,144	13.64%	1,095,624	8.55%
HOPPER	4,460,889	22.34%	4,460,889	27.57%	3,845,404	30.00%
OTHER	42,244	0.21%	42,244	0.26%	173,108	1.35%
OTHER FLAT	456,279	2.29%	456,279	2.82%	363,241	2.83%
REFRIG.	489,242	2.45%	489,242	3.02%	513,134	4.00%
TANKER	1,171,885	5.87%	1,171,885	7.24%	892,059	6.96%
CARLESS	91,688	0.46%	91,688	0.57%	NOT SEPARATEL	Y LISTED
STACK	1,938,716	9.71%	633,906	3.92%	INCLUDED IN TO	FC/COFC
TOFC/COFC	6,428,937	32.20%	3,947,637	24.40%	3,302,350	25.77%
TOTAL	19,965,525	100.00%	16,179,414	100.00%	12,816,722	100.00%

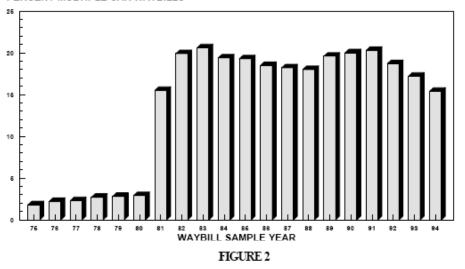
SOURCE: 1992 ICC WAYBILL SAMPLE AND '1992 ANALYSIS OF CLASS I RAILROADS'



FIGURE 1

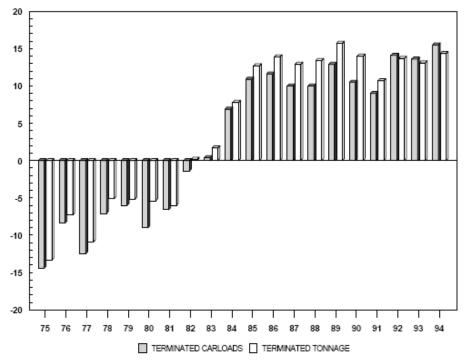
DECREASED USE OF SINGLE CAR BILLING HAS INCREASED THE INCIDENCE OF MULTIPLE CAR WAYBILLS SINCE 1980

PERCENT MULTIPLE CAR WAYBILLS



THE WAYBILL SAMPLE ACCURATELY REFLECTS RAILROAD ACTIVITY

WAYBILL DEVIATION (PERCENT) FROM THE FCS





REFERENCES

- Association of American Railroads, "Analysis of Class I Railroads 1992". Babcock, M.W., "Potential Impact of Railroad Deregulation in the Kansas Wheat Market", J. Econ. 7(1981); 93-98.
- Babcock, M.W., L.O. Sorenson, M.H. Chow, and K.A. Klindworth, "Impact of the Staggers Act on Agriculture: A Kansas Case Study", Proceedings of the Transp. Res. Forum, 26(1985); 364-372.
- Chow, M.H., "Interrail Competition in Rail Grain Rates on the Central Plains", Proceedings of the Transp. Res. Forum, 27(1986); 164-171. Fuller, S.W., L. Makus, and M. Taylor, "Effects of Railroad Deregulation on Export Grain Rates", N. Cent. J. Agr. Econ, 5(1983); 51-63.
- Fuller, S.W., D. Bessler, J. MacDonald, and M. Wohlgenant, "Effects of Deregulation on Export-Grain Rail Rates in the Plains and Corn Belt", Proceedings of the Transp. Res. Forum, 28(1987); 160-167.
- Fuller, S.W., F. J. Ruppel, and D.A. Bessler, "Effect of Contract Disclosure on Price: Railroad Grain Contracting in the Plains", W. J. of Ag. Econ, 15(2)(1990); 265-271.
- MacDonald, J.M., "Competition and Rail Rates for the Shipment of Corn, Soybeans, and Wheat", Rand J. Econ, 18(1)(1987); 151-163.
- Manalytics, Inc., "Rubber-Tired Interchange: Report to the Association of American Railroads", July 26, 1991.
- Satterthwaite, F.W., "An Approximate Distribution of Estimates of Variance Components," Biometrics Bulletin, No. 2, (1946), 110-114.
- Transmode Consultants, Inc., "Truck-Rail, Rail-Truck Diversion Model: Users Manual", prepared for the U.S. Department of Transportation, December 1994.
- Wolfe, K. E., "The Carload Waybill Statistics: A Content Analysis", Proceedings of the Transp. Res. Forum, 27(1986); 244-256.
- Wolfe, K. E., "The Interstate Commerce Commission's Public Use Waybill File: Concerns For Mis-Interpretation", Journal of the Transp. Res. Forum, 32(1)(1991); 263-265.



ENDNOTES

- * The views expressed in this paper are solely those of the authors and may not reflect the views of the Association of American Railroads or its members.
- 1. The Surface Transportation Board assumed responsibility for collection of the Waybill Sample from the Interstate Commerce Commission on January 1, 1996.
- 2. The last TRINCS was published in 1984 and contained 1983 data.
- 3. For an extensive discussion of the Waybill Sample, see Wolfe (1986).
- 4. Section 202 of the Staggers Act.
- 5. The Waybill is employed to create a revenue weighted output index. Refer to Ex Parte 290 (Sub-No. 4) Railroad Cost Recovery Procedures Productivity Adjustment; served March 24, 1989, decided March 22, 1989.
- 6. Estimated from comparisons between Freight Commodity Statistics and expanded Waybill Sample data (for Class I carriers only) for involved years.
- 7. ICC, Ex Parte 385 (Sub-No. 3) p. 1. Service date, January 31, 1990.
- 8. Refer to Babcock (1981), Babcock et. al. (1985), Chow (1986), Fuller et. al. (1983, 1987), and MacDonald (1987)
- 9. For example, Fuller et. al. (1990) made use of 1983 to 1988 data (p. 267)
- 10. ICC, Ex Parte 385 (Sub-No. 2). Service date, January 8, 1986. The same procedure applies to line haul, miscellaneous, and transit revenues.
- 11. The Sample's collection methodology was substantially altered in July of 1981. Data from before that time tended to exclude multiple car movements. Masking of contract rates through confidential scalar factors began in 1986. Refer to Wolfe (1986, 1991).
- 12. There are more extreme ranges of grain movement revenue-per-car-mile by origin-destination pair, with spreads exceeding \$10.00, in waybill samples than presented in the table. The traffic included in the table was selected because of the volume of traffic it represents, over 13,000 carloads.
- 13. Shipment conditions are standardized terminology employed to ensure that the circumstances required in the rate have been met (e.g., the movement took place in a particular type of car, owned by a particular party, interchanged at a particular gateway, etc.). In lieu of physically weighing the car, shipment conditions referring to loading a car "full visible capacity" are often employed to ensure proper rate application.
- 14. To facilitate a better comparison across years, multiple platform cars were excluded from this analysis. While only accounting for 56 instances (out of over 80,000) in the 1984 Sample where both actual and billed weights were provided, they accounted for 16,734 instances (out of 82,769) in the 1994 Sample. Exclusion was necessary as several carriers either bill or rebill intermodal movements on the basis of one unit per car. Consequently, comparison of per "car" weights between waybills employing articulated intermodal equipment and those using other equipment (or billing practices) would lead to incorrect (downwardly biased) conclusions.



- 15. Results reported in Table 5 indicate where differences in group means were statistically significant at least at the .05 level (i.e., group means were statistically different at either the .01 or .05 level).
- 16. The methodology developed for this study involved matching waybill records moving within a 10 day spread of each other in the same intermodal box, of the same general commodity description and weight, which appeared to be a single movement which had been rebilled at a common interchange point. For this paper, the methodology has been extended to include carload traffic.
- 17. It should be noted that a number of intermodal records in the Sample have been assigned "dummy" car marks in lieu of the identifying mark for the car that the shipment actually moved on. In the 1992 Sample, 24% of the intermodal records showed one of four cars (TTX 000105, TTWX 971346, SOU 050100, TTWX 972800). All of these cars are 'P' cars with a first numeric between 5 and 8, and are thus assigned two platforms in the adjustment methodology.
- 18. Waybills collected during the period 1972 through 1981 are not strictly comparable with ones collected since Ex Parte No. 385 due to the under-reporting of multiple car shipments from the earlier years.

